form 10-300 July 1969)		S DEPÄRTMENT OF FIONAL PARK SERV		5	Rhode Island	d	
	NATIONAL REG	USTER OF BIS	TORIC PLACES	1	סטאדץ: Bristol		
		Y - NOMINAT		· }	FCR NPS USI		••••••
		,		-	ENTRY NUMBER	DA'T	Ē
	(Type all entries	s — complete app	licable sections)	<u> </u>			
I. MAME							
соммон: Мат	ren United Me	thodist Chur	ch		``		
AND/OR	HISTORIC: rst Nethodist		· · · · · · · · · · · · · · · · · · ·				
2. LOCATIC		·					
STREET	AND NUMBER:	*			, , , , , , , , , , , , , , , , , , ,		
	Church Street	· · · · · · · · · · · · · · · · · · ·			·		
CITY OR War	LOMN: LOMN:						•
STATE	· · · · · · · · · · · · · · · · · · ·		CODE CO	UNTY:	······································	c (DDE
Rho	de Island, 02	885	1:1	Brist	ol	0	01
3. CLASSIF	IC/ TION	1	<u> </u>		<u> </u>	T LODGE	<u></u>
	CATEGORY (Chock One)		OWNERSHIP		STATIJS	ACCESSIBI	
Distri	7	[] Public	Public Acquisition:		X Occupied	Yes:	`
Site	Structure	X Private	In Process		Uneccupied	A Restricted	
	Doject	🗋 Both	📋 Being Con	sidered	K Preservation work	Unrestrict	100
			` 		in progress		
PRESEN	TUSE (Check One or N	lore as Appropriate)		i	· · ·		
[] Agric		-] Park] Transportation	Comments []]	
Com i	netrial 110	dustrial [
1] Private Residence X Reliaious	L] Other (Specity)	······	
Equal Contractions	ational M	ilitary 🖸	_ Private Residence X Religious _ Scientific		Uther (Specify)		
Educ Ente	ntional M rtainment M	ilitary 🖸	Religious	. — —— ———	Uther (Specity)		
A OWNER	rational M rtainment M OF PROPERTY S NAME:	ilitary [useum [Religious	. — — — — — — — — — — — — — — — — — — —	Uther (Specily)		
A OWNER'S OWNER'S Met	rational IM rtainment IM DF:PROPERTY SNAME: Chodist Episco	ilitary [useum [Religious		Uther (Specily)		
C Educ Ente A OWNER OWNER Mot	rational M rtainment M DF-PROPERTY NAME: Chodist Episco AND NUMBER:	ilitary E useum E pal Church	Religious		Uther (Specily)		
C Educ Ente A OWNER OWNER Mot	rational M rtainment M DFIEROPERTY S NAME: thodist Episcor AND NUMBER: Church Street	ilitary E useum E pal Church	Religious	STATE:			
Educ Ente d::::::::::::::::::::::::::::::::::::	rational M rtainment M DFIEROPERTY S NAME: thodist Episcor AND NUMBER: Church Street	ilitary E useum E pal Church	Religious	STATE:	e Island, 028		
A OWNER OWNER OWNER OWNER Met STREET 27 CITY OR War 5 LOCATIO	Town: Town: The Content of the test of test	ilitary [uscum [pal. Church	Religious	STATE:			
Educ Ente Ente OWNER OWNER OWNER STREET 27 CITY OR VAI STREAT COURTH	ational M rtainment M DFPROPERTY SNAME: Chodist Episco AND NUMBER: Church Street Town: Tren DN OF LEGAL DESC OUSE, REGISTRY OF	ilitary [uscum [pa]. Church [RIPTION] DEEDS. ETC:	Religious	STATE:			
Educ Educ Ente Ente OWNER Met STREET 27 CITY OR War S. LOCATIC COURTH War	Town: Town: The Content of the test of test	ilitary [uscum [pa]. Church [RIPTION] DEEDS. ETC:	Religious	STATE:			
Educ Educ Ente Ente OWNER OWNER Met STREET 27 CITY OR War STREET War STREET Mai	AND NUMBER: DN AGE: Church Street Town: Tren DN OF LEGAL DESC OUSE, REGISTRY OF Tren Town Hall AND NUMBER: In Street	ilitary [uscum [pa]. Church [RIPTION] DEEDS. ETC:	Religious	STATE:			
A OWMER OWMER OWMER OWMER Met STREET 27 CITY ON War STREET War STREET Kaj CITY OR	rational M rtainment M DFEROPERTY S NAME: thodist Episco AND NUMBER: Church Street Town: Tren DN OF LEGAL DESC OUSE, REGISTRY OF Tren Town Hall AND NUMBER: In Street Town:	ilitary [uscum [pa]. Church [RIPTION] DEEDS. ETC:	Religious	STATE: Rhode	e Island, 028	35 liti	
A OWMER OWMER OWMER OWMER Met STREET 27 CITY ON War STREET War STREET Kaj CITY OR	AND NUMBER: DN AGE: Church Street Town: Tren DN OF LEGAL DESC OUSE, REGISTRY OF Tren Town Hall AND NUMBER: In Street	ilitary [uscum [pa]. Church [RIPTION] DEEDS. ETC:	Religious	STATE: Rhode		35 liti	
Educ Educ Ente OWNER OWNER OWNER STREET 27 CITY OR War STREET Mai STREET Mai STREET Mai STREET Mai	Town: The Number: Church Street Town: To	ilitary (2) oscum (2) pal Church CRIPTION DEEDS, ETC:	Religious	STATE: Rhode	e Island, 028	35 liti	
CITY OR COURTH War STREET STREET COURTH War STREET Kaj CITY OR CITY CITY OR CITY OR CITY OR CITY OR CITY OR CITY CITY OR CITY CITY CITY OR CITY CITY CITY CITY CITY CITY CITY CITY	ENTATION IN EXIST	ilitary (2) oscum (2) pal. Church CRIPTION DEEDS. ETC: TING. SURVEYS	X Religious Scientific	STATE: Rhode	e Island, 028	35 liti	
CITY OR War STREET CITY OR STREET CITY OR War STREET Maj CITY OR War STREET Maj CITY OR War STREET Maj CITY OR War STREET STREET STREET STREET	entional M reational M Present M DFEROPERTY S NAME: Chodist Episco AND NUMBER: Church Street Town: Tren DN OF LECAL DESC OUSE, RECISTRY OF Tren Town Hall AND NUMBER: IN Street Town: Tren ENTATION IN EXIS F SURVEY: ALEWIDE SURVEY	ilitary (2) oscum (2) pal. Church CRIPTION DEEDS. ETC: TING. SURVEYS	X Religious Scientific Scientific Buildings	STATE Rhode	e Island, 028/	35 11	
CITY OR COURTH War STREET Kaj CITY OR STREET Kaj CITY OR STREET Kaj CITY OR STREET Kaj CITY OR CITY OR Kaj CITY OR K	entional M reational M reationment M DFEROPERTY S NAME: Chodist Episco AND NUMBER: Church Street Town: Tren DN OF LEGAL DESC OUSE, REGISTRY OF Tren Town Hall AND NUMBER: In Street Town: Tren ENTATION IN EXIS F SURVEY: Itewide Survey SURVEY:	ilitary (2) pal Church CRIPTION DEEDS. ETC: THIG SURVEYS of Historic	X Religious Scientific	STATE: Rhode	e Island, 028/	35 liti	
CITY OR COURTH War COURTH COURTH War COURTH CO	entional M rtainment M DFEROPERTY S NAME: chodist Episco AND NUMBER: Church Street Town: Tren DN OF LEGAL DESC OUSE, REGISTRY OF TOWN: Tren Town Hall AND NUMBER: IN Street Town: Tren ENTATION IN EXIST F SURVEY: TOWNEY:	ilitary (2) pal Church CRIPTION DEEDS. ETC: THIG SURVEYS Cf Historic ECORDS:	X Religious Scientific Buildings Federal	STATE: Rhod	e Island, 028/	35 11	
COUNTER COUNT	entional M reational M reationment M DFEROPERTY S NAME: Chodist Episco AND NUMBER: Church Street Town: Tren DN OF LEGAL DESC OUSE, REGISTRY OF Tren Town Hall AND NUMBER: In Street Town: Tren ENTATION IN EXIS F SURVEY: Itewide Survey SURVEY:	ilitary (2) pal Church CRIPTION DEEDS. ETC: THIG SURVEYS Cf Historic ECORDS:	X Religious Scientific Buildings Federal	STATE: Rhod	e Island, 028/	35 11	
COUNTRACT COUNT	entional M rtainment M DEPROPERTY SNAME: chodist Episcov AND NUMBER: Church Street Town: Tren DN OF LEGAL DESC OUSE, RECISTRY OF Tren Town Hall AND NUMBER: In Street Town: Tren ENTATION IN EXIS F SURVEY: AND NUMBER: IN ENTATION IN EXIS F SURVEY: ORY FOR SURVEY RE ORY FOR SURVEY RE CONTACT SURVEY SURVEY SURVEY SURVEY SURVEY SURVEY SURVEY SURVEY SURVE	ilitary (2) pal Church TRIPTION DEEDS. ETC: TING SURVEYS of Historic ECORDS: torical Press	X Religious Scientific <u>Buildings</u> Federal ervation Comm	STATE: Rhod	e Island, 028/	35 11	

C

7. DESCRIPTION					
·····	3V.		(Check One)		
CONDITION		 	Deteriorate	d 🗌 Ruins	Unexposed
	. · [X Altered	Unaltered	· [·		🖄 Original Site
	ESENT AND OBIGIN	 <u> </u>			WE WIGHT SHE

The present United (or First) Methodist Church fronting south on Church Street in Warren, Rhode Island, was built in 18h4, the second church building on the site. The structure is a long (62' by 78') gable-roofed, two-story building with a full two-story Greek Revival portico and a steeple and spire built up of modified Georgian elements. The view of the building as seen from the Town Common is dramatic; adjacent eighteenth-century and Victorian buildings combine to establish it in an important historic environment.

Exterior:

Four colossal hand-hewn wooden Doric columns set upon $h_2^{\pm 1}$ -square granite bases rise 32' to support a wide plain architrave with a narrow dentil-band below a plain frieze which supports a plain cornice framing the pediment. Four panelled pilasters divide the façade wall into bays, each of which contains a single 9-over-9-sashed window on the ground level and a two-story compound 9-over-9 window above, all with heavy, molded lintels. This pattern of wall pilasters and fenestration is continued on the sides of the church. Flush boards are used for the front wall cover; the sides are clapboarded.

The main front entrance is not original. The original flat-beaded enframement containing massive, eight-panelled double doors was replaced in 1958 by the present doorway of smaller scale, carrying a brokenscrolled pediment and containing scaller doors beneath a transom. (An additional entrance on the church's east side was closed in 1869.) On the north end of the church building, the sanctuary projects 6', with no windows except a small round-headed one at the northwest corner, near a plain rear entrance to the vestry.

The steeple, of retardataire Georgian form has three square, graduated stages leading to an octagonal cupola-base for the small spire with a simple arrow weatherwane; the spire's termination is 130' from the ground. The steeple's first level is a horizontally-rusticated square indented at its angles, with narrow triple openings on each side. It contains a great bronze bell placed there by the town in 1855, at an original cost of \$ 700.00, to enable the clock to sound the hours. This bell was originally rocked by a great wooden wheel, to swing the striker inside; today the bell is hit by a metal hammer operated by a rope pull. A widely-projecting cornice originally carrying acroteria (now removed) crowns this stage of the steeple.

The steeple's second level has panelled corner pilasters and low projecting panels containing acroteria motifs on each side, below the four clock-faces, which are painted black and have their original gold numerals. Inside, naturally, is the clock room, where in 1848 the town placed iron clock-works (inoperative now and awaiting repair) with 300pound weights.

(See Continuation Sheet.)

S

m

ITT

Z

S

23.

C

 \cap

-1

O

Ζ.

Form 10-300a (July 1969)

UNITED STATES DEPARTMENT OF THE INTERIOR NATIONAL PARK SERVICE

NATIONAL REGISTER OF HISTORIC PLACES

INVENTORY - NOMINATION FORM

• ·	
Rhode Island	
OUNTY	
Bristol	
FOR NPS USE ONL	.Y
ENTRY NUMBER	DATE
	1

(Continuation Sheet) -1

(Number all entries)

7. Description.

The smaller third level of the steeple repeats that of the clock level and is pierced by 6-over-6 windows of battered shape with heavy architraves. Upon this stage rises the delicate octagonal cupola, with panelled pilasters and eight windows, which supports the panelled, woodsheathed spire and the weathervane with its gilded arrow.

During renovations in 1970 the acroteria upon the cornice of the bell tower (and these may have originally been a repeated adornment at the upper levels of the steeple) were removed due to deterioration and have not been replaced.

Interior.

The church auditorium is reached by stairs at either side of a large, high front hall which contains a balcony and a catwalk from it to the bell_rope. Staircases have massive turned newel posts and rectangular wood balusters that continue across the balcony. Walls are plastered down to a wainscot of horizontal flush boards.

The auditorium, designed to seat 500, is nearly square, measuring 60'-6" wide and 65'-6" deep. The pew plan is laid out with a wide center aisle and side aisles; the original box pews are still in place. The side balconies have plain fronts of recessed panelling and are each supported by four round wooden columns with Doric capitals. The original choir loft or rear balcony is now closed off by a solid wall.

An 187h stereoscopic photograph of the altar wall is of great interest, showing that area before the present organ was installed in 1907. This shows painted <u>trempe-l'ceil</u> decoration representing two great Ionic columns set in front of a pilastered wall; these columns support an entablature with frieze and dentils below a banelled ceiling. The painted perspective creates an illusion of great depth in what is actually a very shallow platform. This old view also shows details painted on the pilaster capitals on each side of the platform, a Greek-key frieze around the panelled ceiling and a band of dentils on the continuous entablature--all seen today without this ornamentation. Church records suggest that all these elaborations may have been added in 1869.

Today, two colossal free-standing fluted lonic columns stand at the rear of the auditorium, slightly forward (north) of the choir balcony and the curving vestibule wall; they support the main cornice of the auditorium at that end of the building. The now-vanished painted columns may have been intended to echo these.

Original colors of the auditorium, of its elaborately painted trompe-l'oeil pulpit area and its ornamental ceiling are unknown. In the refurbishing of 1951 the now coved, originally compartmented, ceiling was painted a pale blue-green. The walls are soft beige. Stronger

(See Continuation Steet 2.)

Form 10-300a (July 1969)

UNITED STATES DEPARTMENT OF THE INTERIOR NATIONAL PARK SERVICE

NATIONAL REGISTER OF HISTORIC PLACES

INVENTORY - NOMINATION FORM

STATE		
Rhode	Island	
COUNTY		
Bristo	51	
FO	R NPS USE ON	LY
ENTRY	NUMBER	DATE
· · · · · · · · · · · · · · · · · · ·		

GP 0 901.082

(Continuation Sheet)-2.

(Number all entries) 7. Description.

colors are introduced through use of dark red velvet window drapery, scarlet carpeting and dark red pew cushions. The box pews are a soft grey-green and have their original carved, curvilinear mahogany arm-rests.

Repair to the interior of the steeple has been extensive. All the main vertical members here have either been replaced or repaired. Elsewhere, horizontal metal cross-pieces have been added where required; iron brackets have been used; and some of the great 12"x12" wood beams and rafters have been replaced. In the church attic, the original wood pegs tying rafters and braces together are, however, still performing their function in many places.

PERIOD	Check One or More as A	ppropriate)			
	Pre-Columbian	[] 16th Century		18th Century	20th Century
	15th Century	17th Century		💢 19th Century	· .
SPECIE	IC DATE(S) (If Applicable	and Known)			
AREAS	OF SIGNIFICANCE (Chec.	k One or More as Appropriate)		
	Abor iginal	🔏 Education	Ò	Political	Urban Planning
	Prehistoric	Engineering	X	Religion/Phi-	Other (Specify)
	🔲 Historic	🔲 Industry 💦 🕴	'?'	losophy	
	Agriculture	Invention		Science	-
	Architecture	Landscape		Sculpture	•
••	🗂 Art	Architecture		Social/Human-	
		' 📋 Literature		itarian	
. ,.	Communications	Military 1		Theater	· · · · · · · · · · · · · · · · · · ·
	Conservation		ίm	Transportation	

Historically, the Warren church is the first Methodist church in Rhode Island and the third in New England.

The present church building of 18hh stands on land given by John Luther in 179h and on the site of the first church building, dedicated on September 2h of that same year. The story of Methodism in Warren began in 1789 when the Reverend Daniel Smith, an associate of the Reverend Jesse Lee, a noted pioneer of Methodism, held the first meeting in Kickamuit, now East Warren. By 1793, the Reverend Philip Wager had been appointed first minister of Warren Church. By 18hh his little church had been outgrown, and in that year-during a period of great commercial prosperity in Warren, generated by sea trade, ship-building and whaling-the congregation decided to arect a larger building.

This building is an excellent example of the vernacular architecture (here in the Greek Revival style) which is an important part of our American heritage. Not only is the church an outstanding architectural landmark, but it is located in the heart of Warren's historic waterfront area, where enough of the town's early building remains to warrant designation as an historic area. A full survey of the whole area is now being completed for the Rhode Island Historical Preservation Commission.

This handsome church, opening onto the Town Common, facing Church Street quietly lined with small-scale houses dating from the 1740's to the 1880's, is an irreplaceable element in this close-knit historic neighborhood.

EINSTRUCTIO

• لنا

10

Z

DEF CORNE NW NE SE SW APPRO LIST A STATE STATE STATE	NING A RECT R LAT Dogrees Min 0 0 0 0 0 0 0 0 0 0 0 0 0	AND LONGITU ANGLE LOC ITUDE utes Seconds	IDE COORDINAT ATING THE PRO LONGITU Degrees Minutes o o ; o ; o ; o ; o ; o ; o ; o ; o ;	PERTY IDE s Seconds		LATITUDE Degrees Minutes S	econds 19 N	POINT OF A N TEN ACRE LON Degrees Mi 71 °	GITUDE	Seconds
DEF CORNE NW NE SE SW APPRO LIST A STATE STATE STATE	LATITUDE A INING A RECT Dogrees Min o o o e XIMATE ACR. LL STATES A	ANGLE LOC ANGLE LOC ITUDE utes Seconds	ATING THE PRO LONGITU Degrees Minutes 0 0 0 0 0 0 0 0 0 0 0 0 0 0 0 0 0 0 0	PERTY IDE s Seconds ERTY: J, TES OVER CODE CODE	R essi iL Al	DEFINING THE COFL LATITUDE Degrees Minutes S L1 0 L3 : S than one act PPING STATE OR COL COUNTY:	econds 19 N	POINT OF A N TEN ACRE LON Degrees Mi 71 °	GITUDE	Seconds 02 W code
CORNE NW NE SE SW APPRO LIST A STATE STATE STATE	NING A RECT R LAT Dogrees Min 0 0 0 0 0 0 0 0 0 0 0 0 0	ANGLE LOC ITUDE utes Seconds	ATING THE PRO LONGITU Degrees Minutes 0 0 0 0 0 0 0 0 0 0 0 0 0 0 0 0 0 0 0	PERTY IDE s Seconds ERTY: J, TES OVER CODE CODE	R essi iL Al	OF L LATITUDE Degrees Minutes S L1 0 L3 S than one act PPING STATE OR COU COUNTY COUNTY:	econds 19 N 1- 1	N TEN ACRE LON Degroes Mi 71 °	GITUDE GITUDE inutes S 17'	Seconds O2 W CODE
NW NE SE SW APPRO LIST A STATE STATE STATE STATE	Degrees Min o o v XIMATE ACRI LL STATES A	utes Seconds	Degrees Minutes o o o MINATED PROPERT	S Seconds	es; LLAI	Degrees Minutes S L1 º L3 : s than one act eping state or cou county:	49 N 15 T	Degrees Mi 71 °	inutes \$ 1.7 '	Seconds 02 W code
NE SE SW APPRO LIST A STATE STATE STATE STATE	CONTRACTOR ACTION	EAGE OF NON	O O O MINATED PROPERT	CODE		LI • L3 s than one act pping state or cou county county:	49 N 15 T	71 • 1	17 '	O2 W
NE SE SW APPRO LIST A STATE STATE STATE STATE	· · · · · · · · · · · · · · · · · · ·		S FOR PROPERT	CODE CODE CODE		S THAN ONE ACT PPING STATE OR COL COUNTY COUNTY:	i. re	10		CODE
SE SW APPRO LISTA STATE STATE STATE STATE	· · · · · · · · · · · · · · · · · · ·		S FOR PROPERT	CODE CODE CODE		EPING STATE OR COL COUNTY COUNTY:	re			CODE
SW APPRO LIST A STATE STATE STATE STATE	· · · · · · · · · · · · · · · · · · ·		S FOR PROPERT	CODE CODE CODE		EPING STATE OR COL COUNTY COUNTY:		UNDARIES		CODE
STATE STATE STATE	· · · · · · · · · · · · · · · · · · ·		S FOR PROPERT	CODE CODE CODE		EPING STATE OR COL COUNTY COUNTY:		UNDARIES		CODE
STATE STATE STATE	· · · · · · · · · · · · · · · · · · ·	ND COUNTIE	2	CODE		COUNTY:				CODE
STATE STATE STATE				CODE		COUNTY:				CODE
STATE STATE	:			CODE		COUNTY:		· •• 7		3
STATE	:					· .				CODE
STATE	:	· · · ·	· · · · ·			· .				CODE
I. EOR			·	CODE	-					
I. EOR			•	CODE						CODE
NAME.	UDDEDADE				7	COUNTY:			-	005
	1ZATION		n, Assistan rical Prese	·			, 	DATE Marc	h 29,	1971
	T AND NUMBE		the Cremont						5 5	t: .:
			th Street		Is	TATE				CODE
	ovidence		rthi at she	·		Rhode Island	1, 029	03	. : :	1.14
12.5TA	LE LIAISON	OFFICER	ERTIFICATION	i.	۳įĽ	NATIONAL			CATION	
1	<u></u>		• •							
Ast	he designate	d State Liais	son Officer for t	he Na-	1					
			Act of 1966 (Put			I hereby certify the National Register.			cluded 1	
5			is property for i			Kational Register.		•		
1			certify that it ha						·/·. ·	ч. т.,
			iteria and proce rvice. The reco							. <u> </u>
			nomination is:			Chief, Office of A	rcheolog	y and Histor	riç Pres	ervatio
	National	•		1 🔲 .	,.	the model was			S. 14 . 14	
	-	· ·	<u>م</u>			Date				
нт_			· .							•
Nan			· · ·	<u> </u>	-	ATTEST:	5. S.	· • • · ·	. 1 .	, ^{**}
				•						
Tit	e				-			an a tha a T		-
						Keeper	of The l	National Reg	gister	

.orm 10-300a (July 1969)

UNITED STATES DEPARTMENT OF THE INTERIOR NATIONAL PARK SERVICE

Rhode Island

NATIONAL REGISTER OF HISTORIC PLACES

INVENTORY - NOMINATION FORM

(Continuation Sheet) -4

COUNTY		
	Bristol	
	FOR NPS USE ONLY	

DATE

ENTRY NUMBER

(Number all ontries)

8. Significance.

The house was built in 1858 by the Methodist Church as a parsonage and has remained as such to the present. It has suffered no remodeling and all of the exterior detail has been preserved intact. As it still serves its original purpose and maintains its original appearance, the parsonage is a fine vernacular example of the Italian Villa style.

This is one of the few instances in the history of vernacular building where the names of the men who were responsible for the design and execution of the building are known. A building contract between the Building Committee of the Methodist Church and the carpenter survives. Ezra Millard Martin (1818-1900) of Warren agreed to construct the building following the plans and detailed drawings of "Hoar and Drown". Lewis Thomas Hoar (1810-1881) was Martin's partner in a local lumber business and the Drown referred to was Wither Henry Francis (1818-1899) or Joshua Champlin (1821-1907), brothers and both carpenters in Warren. None of these men were architects. They were born in and spent their lives in the immediate area and the parsonage reflects their provincialism and lack of professional training. Their version of the Italian Villa has been modified in accordance with their knowledge and capabilities. They did succeed in capturing the basic qualities of the style and showed their individuality in the truly splendid brackets beneath the cornices.

The parsonage is as fine an example of vernacular architecture in the Italian Villa style as the church is in the Greek Revival. Moreover, the parsonage survives unaltered. The church and parsonage are considered one property and together form an integral part of Warren's historic waterfront district.

9. Major Bibliographical References.

Building Contract Between the Building Committee of the Methodist Episcopal Church of Warren and Ezra M. Martin, January 27, 1858. The New-England Mercantile Union Business Directory, 1849.

The Warren Directory, 1876, 1881.

Record of Deaths, Town of Warren,

10. Geographical Data: Same as on original nomination.

11. Form Prepared by: Mrs. Richard P. Sullivan, Grants Administrator Rhode Island Historical Preservation Commission John Brown House, 52 Power Street Providence, Rhode Island 02906

January 22, 1973

Code: 44

* This involvement on the part of Lewis Hoar as both a lumber dealer and drafferman or designer uses a typical combinistion for the period. Form 10-300a (July 1969)

UNITED STATES DEPARTMENT OF THE INTERIOR NATIONAL PARK SERVICE

Rnode Island

COUNTY

NATIONAL REGISTER OF HISTORIC PLACES

INVENTORY - NOMINATION FORM

(Continuation Sheet) -3

	FOR NPS USE ON	1 Y
<u> </u>		<u> </u>

1..

Name. Common: Warren United Methodist Church--Addition of Parsonage to Original Nomination And/or Historic: First Methodist Church

2. Location: Same as on original nomination

3. Classification: Same as on original nomination.

4. Owner of Property: Same as on original nomination.

5. Location of Legal Description: Same as on original nomination.


6. Representation in Existing Surveys: Same as on original nomination.

7. Description.

Condition: Excellent, Unaltered, Original Site


The Methodist Parsonage is to the west of the Church. The main part of the building is 25'6" by 33', the rear projection 19' by 17', and the east projection 5' by 17'. These combine to form the precise rectilinear masses of the Italian Villa style. The parsonage has a pos-story veranda extending from the east projection to the front of the building, is a full two stories in height throughout, and the front of the building, foundation is of slate stone cemented and grooved on the outside to imitate granite, the walls are wooden clapboards over frame construction, the single chimney is of brick, and the front steps are of granite.

The exterior detail is typical of the Italian Villa style and the 1858 date of construction. The entrance, situated in the corner created by the east projection, is framed by sidelights and a cornice supported by four scrolled brackets. A heavy cornice supported or two scholled brackets of the type above the doorway crowns each window wille corojectang sill with a pair of curved brackets beneath further explasions the overing. By far the most outstanding element of the architectury is the corately scrolled brackets beneath the main cornice with a small of the list appearing on the porch. The S-scroll design from which stylized as a syncefully extend is the greatest achievement of the carpen wats only att. ".. designer's originality. # On-the-veranda-the-columns-convertions and the bungue transition-to-the-square, -moulded optimized or and her and the second second second embellish the cornerboards and basebeards. Irrade the person of the lost noteworthy feature is the staircase with its vigorously turned, a compared to the staircase with its vigorously turned, and the staircase with its vigorously tu mahogany newel post and turned balusters. Otherwise the detail is the fish are simple and type of efforts period and style.



* On the verse of the two of terms of and the proarches, have a more a first and the arches and the first and the second of the transfer of

з 97 Д



	r I	INITED STATES DEPARTMENT OF TH NATIONAL PARK SERVICE		Rhode Island	
	NAT	IONAL REGISTER OF HISTO	RIC PLACES	Bristol	
	Р	ROPERTY PHOTOGRAPH F	ORM	FOR NPS USE ON	LY
	(Type	all entries - attach to or enclose	with photostanh)	ENTRY NUMBER	DATE
1-300-30000			with photograph)		
	IAME .				
L 1		ren United Methodist Chu			
		c: First Methodist Church	1		
	OCATION				
	STREET AND NUN				~
-		Church Street			
ľ	CITY OR TOWN: War	ren			
	state: Rho	le Island, 02885	CODE COUNTY:	ristol	CODE
2000	HOTO REFERE	NOF	· · · · ·		
20000	HUIU REFERE	NCE .)			
ŀ	PHOTO CREDIT:	A. R. Medley			
5	PHOTO CREDIT: DATE OF PHOTO	A. R. Medley November 10, 1970			
5	PHOTO CREDIT: DATE OF PHOTO	A. R. Medley November 10, 1970	, Barrington, 1	Rhode Island, 02806	
4	PHOTO CREDIT: DATE OF PHOTO NEGATIVE FILED DENTIFICATIO	A. R. Medley November 10, 1970 At: A. R. Medley, 30 Hawthorne Avenue	, Barrington, 1	Rhode Island, 02806	
4	PHOTO CREDIT: DATE OF PHOTO NEGATIVE FILED DENTIFICATIO	A. R. Medley November 10, 1970 At: A. R. Medley, 30 Hawthorne Avenue	, Barrington, S	Rhode Island, 02806	
4.	PHOTO CREDIT: DATE OF PHOTO NEGATIVE FILED DENTIFICATIO DESCRIBE VIEW	A. R. Medley November 10, 1970 At: A. R. Medley, 30 Hawthorne Avenue	, Barrington,	Rhode Island, 02806	
4	PHOTO CREDIT: DATE OF PHOTO NEGATIVE FILED DENTIFICATIO DESCRIBE VIEW	A. R. Medley November 10, 1970 At: A. R. Medley, 30 Hawthorne Avenue	, Barrington, 1	Rhode Island, 02806	
4.	PHOTO CREDIT: DATE OF PHOTO NEGATIVE FILED DENTIFICATIO DESCRIBE VIEW	A. R. Medley November 10, 1970 At: A. R. Medley, 30 Hawthorne Avenue	, Barrington, 1	Rhode Island, 02806	
4.	PHOTO CREDIT: DATE OF PHOTO NEGATIVE FILED DENTIFICATIO DESCRIBE VIEW	A. R. Medley November 10, 1970 At: A. R. Medley, 30 Hawthorne Avenue	, Barrington, 1	Rhode Island, 02806	

Eldridge, Photographer. the state was able to be deal of the and a second of the second of the second THE OWNER AND TH Warren, Be F œ

	UNITED STATES DEPARTMEN NATIONAL PARK			Rhode Isla	and	100
	NATIONAL REGISTER OF	HISTORIC PLAC	ES	Bristol		
	PROPERTY PHOTOGRA	PH FORM	l l	FOR NPS	USE ONLY	1
	(Type all entries - attach to or e	nclose with photog	taph)	ENTRY NUME	BER	DATE
1. NAME						
соммо	N: Warren United Methodist	Church		· · · · · · · · · · · · · · · · · · ·		
	RHISTORIC: First Methodist					
2. LOCAT	ION			line and the second		
STREE	27 Church Street					
CITY C	R TOWN: Warren			2		
CITY C	Warren	CODE CO	Bris	stol		cor
STATE	Warren		80 87	stol		
STATE	Warren Rhode Island, 02885 REFERENCE ,	44	Bris		ecords	
STATE 3. PHOTO PHOTO DATE	Warren Rhode Island, 02885 REFERENCE CREDIT: A. G. Eldridge, in DF PHOTO: 187h; copy negati	Warren United	Bris		ecords	
STATE 3. PHOTO PHOTO DATE	Warren Rhode Island, 02885 REFERENCE CREDIT: A. G. Eldridge, in DF PHOTO: 1874; copy negati IVE FILED Af: Rhode Island His	Warren United ve, 1971	Bris Method	list Church r		
STATE STATE PHOTO DATE O NEGAT	Warren Rhode Island, 02885 REFERENCE CREDIT: A. G. Eldridge, in DF PHOTO: 1874; copy negati IVE FILED Af: Rhode Island Hi: 52 Power Street	Warren United ve, 1971	Bris Method	list Church r		
STATE STATE PHOTO DATE O NEGAT 4. IDENT	Warren Rhode Island, 02885 REFERENCE CREDIT: A. G. Eldridge, in DF PHOTO: 1874; copy negati IVE FILED Af: Rhode Island His	Warren United ve, 1971	Bris Method	list Church r		



FORM 10-301 A (6/72)

UNITED STATES DEPARTMENT OF THE INTERIOR NATIONAL PARK SERVICE NATIONAL REGISTER OF HISTORIC PLACES PROPERTY PHOTOGRAPH FORM

(Type all entries - attach to or enclose with photograph)

1. NAME		
COMMON	AND/OR HISTORIC	NUMERIC CODE (Assigned by NPS,
Warren United Methodist	First Methodist Church	
2. LOCATION		
Rhode Island	COUNTY Bristol	Warren
27 Church Street (Parsonag	e)	
3. PHOTO REFERENCE		
PHOTO CREDIT	DATE	NEGATIVE FILED AT
Elizabeth Warren	November 1969	Elizabeth Warren
4. IDENTIFICATION		
DESCRIBE VIEW, DIRECTION, ETC.		

DESCRIBE VIEW, DIRECTION, ETC.

View of parsonage from the southeast.



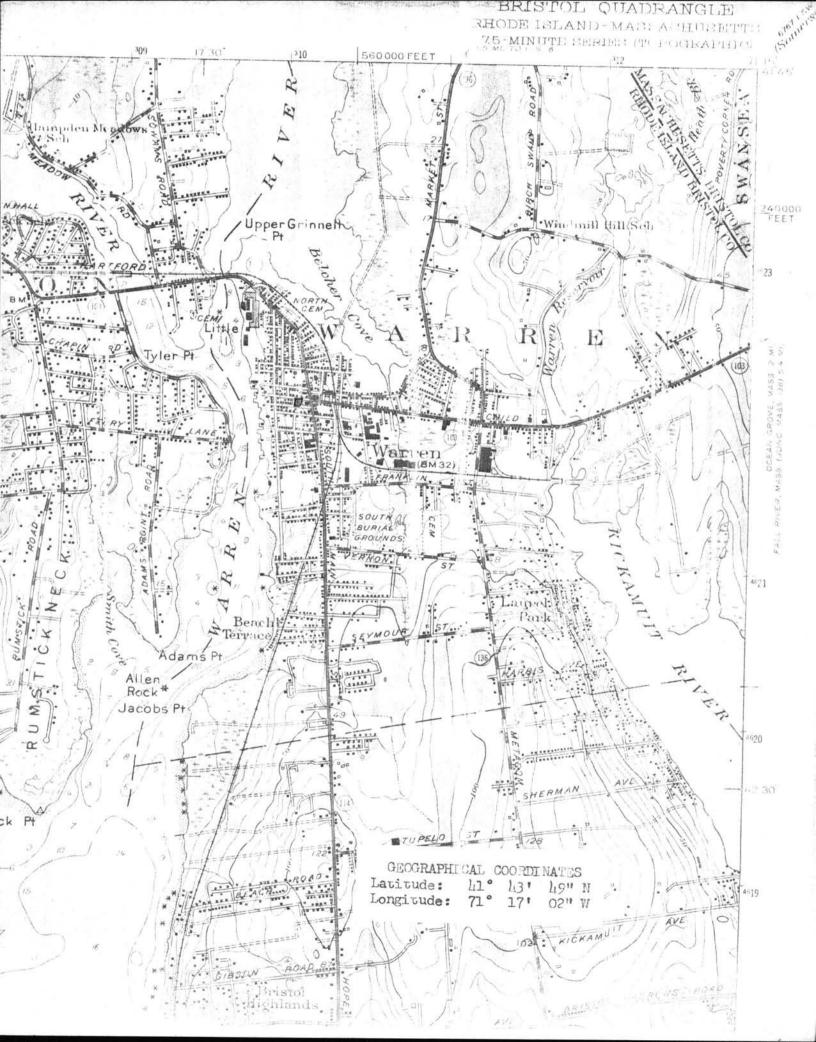
FORM 10-301 A (6/72)

UNITED STATES DEPARTMENT OF THE INTERIOR NATIONAL PARK SERVICE NATIONAL REGISTER OF HISTORIC PLACES PROPERTY PHOTOGRAPH FORM

(Type all entries - attach to or enclose with photograph)

COMMON	AND/OR HISTORIC	NUMERIC CODE (Assigned by NPS)	
Warren United Methodist Church	First Methodist Church		
2. LOCATION		A	
Rhode Island	Bristol	Warren	
27 Church Street, (Parson	age)		
27 Church Street, (Parson 3. PHOTO REFERENCE PHOTO CREDIT	age)	NEGATIVE FILED AT	
3. PHOTO REFERENCE		NEGATIVE FILED AT Elizabeth Warren	
3. PHOTO REFERENCE PHOTO CREDIT	DATE		

Detail of porch and roof cornices. View from the east.



Form 10-301 (July 1969)	UNITED STATES DEPARTMENT OF THE INTERIOR NATIONAL PARK SERVICE		Rhode Island			
NATIONAL REGISTER OF HISTORIC PLACES				COUNTY Bristol		
2	PROPERTY MAP FORM			FOR NPS USE ONLY		
				ENTRY NUMBER	DATE	
(Type all entries - attach to or enclose with map)				DATE		
1. NAME		and a state of the	100 m 100 m	1	1994 (S	
COMMON:	Warren United Methodist	Church		· · ·	*****	
AND/OR	HISTORIC: First Methodist Ch	urch				
2. LOCATIO						
STREET	27 Church Street			ł v		
CITY OR	warren				8	
STATE:	Rhode Island, 02885	CODE 44	сочиту	ristol	CODE	
3. MAP REF	ERENCE					
SOURCE:	U. S. Geological Survey					
SCALE:	1: 24,000			*		
DATE:	1955					
4. REQUIRE	MENTS					
1. P 2. N	CLUDED ON ALL MAPS roperty broundaries where required. orth arrow. atitude and longitude reference.			• 1 		

and the second