TIONAL REGISTER OF HISTORIC PLACES INVENTORY -- NOMINATION FORM

10.741

FOR NPS USE ONLY

RECEIVED

....

DATE ENTERED

	ITTPE ALL ENTRIES	COMPLETE APPLIC	ABLE SEC	CTIONS	· · ·
NAME		\$		1. S. A. A.	
HISTORIC					
	Smithville/Nor	th Scituate*	(*pre	ferred name	e)
AND/OR COMMON			-	,	
<u> </u>	North Scituate	Village Histo	oric Dis	strict	
LOCATION	1.				
STREET & NUMBER	Danielson Pike		11e Ro:	ıd,	
·	Silk Lane, Inst	titute Lane		TFOR PUBLICATION	
CITY, TOWN	Coituato	•		ongressional distri	
STATE	<u>Scituate</u>		<u> </u>		CODE
STATE	Rhode Island	44		idence	00.7
CLASSIFIC	ATION			•	
CATEGORY	OWNERSHIP	STATUS	:	PRESI	ENTUSE
				AGRICULTURE	
-BUILDING(S)					
	BOTH	WORK IN PROGRESS		X.EDUCATIONAL	X PRIVATE RESIDEN
SITE	PUBLIC ACQUISITION	ACCESSIBLE			XRELIGIOUS
OBJECT	_IN PROCESS	YES: RESTRICTED			
		X YES: UNRESTRICTED			TRANSPORTATIO
	THOUNG CONSIDENCE				
OWNER OI	FPROPERTY	NO		MILITARY	ОТНЕЯ:
NAME	F PROPERTY tiple Ownership (s				
NAME Mu1 STREET & NUMBER				list)	
NAME Mul					
NAME Mu1 STREET & NUMBER CITY, TOWN	tiple Ownership (s	see enclosed c		list)	
NAME Mu1 STREET & NUMBER CITY, TOWN		see enclosed c		list)	
NAME Mu1 STREET & NUMBER CITY, TOWN	tiple Ownership (s	see enclosed c		list)	
NAME Mu1 STREET & NUMBER CITY, TOWN LOCATION COURTHOUSE.	tiple Ownership (s JOF LEGAL DESCI ETC Town Clerk's	sec enclosed of vicinity of RIPTION Office		list)	
NAME Mu1 STREET & NUMBER CITY, TOWN LOCATION COURTHOUSE REGISTRY OF DEEDS;	tiple Ownership (s	sec enclosed of vicinity of RIPTION Office		list)	
NAME Mu1 STREET & NUMBER CITY, TOWN LOCATION COURTHOUSE REGISTRY OF DEEDS; STREET & NUMBER	tiple Ownership (s JOF LEGAL DESCI ETC Town Clerk's	sec enclosed c	owners	list) STATE	
NAME Mu1 STREET & NUMBER CITY, TOWN LOCATION COURTHOUSE. REGISTRY OF DEEDS; STREET & NUMBER	tiple Ownership (s NOF LEGAL DESCI Town Clerk's Danielson Pil	sec enclosed of vicinity of RIPTION Office	owners	STATE STATE	
NAME Mu1 STREET & NUMBER CITY, TOWN LOCATION COURTHOUSE REGISTRY OF DEEDS STREET & NUMBER CITY, TOWN CITY, TOWN	tiple Ownership (s I OF LEGAL DESCH Town Clerk's Danielson Pil North Scituat ITATION IN EXIST minary Survey of (sec enclosed of vicinity of RIPTION Office ce te TING SURVEY Cultural and	owners Rhode S	state state state state	
NAME Mu1 STREET & NUMBER CITY. TOWN LOCATION COURTHOUSE. REGISTRY OF DEEDS: STREET & NUMBER / CITY. TOWN / REPRESEN TITLE Pre1i H DATE	tiple Ownership (s I OF LEGAL DESCH TOWN Clerk's Danielson Pil North Scituat ITATION IN EXIST minary Survey of C istoric Resources	vicinity of RIPTION Office C VICINITY OF C C C C C C C C C C C C C C C C C C C	Rhode S node Is	state state state state state state state state	OTHER:
NAME Mu1 STREET & NUMBER CITY, TOWN LOCATION COURTHOUSE REGISTRY OF DEEDS; STREET & NUMBER CITY, TOWN REPRESEN TITLE Preli H DATE In proc	tiple Ownership (s I OF LEGAL DESCH Town Clerk's Danielson Pil North Scituat ITATION IN EXIST minary Survey of (vicinity of RIPTION Office C VICINITY OF C C C C C C C C C C C C C C C C C C C	Rhode S node Is	state state state state	OTHER:
NAME Mu1 STREET & NUMBER CITY. TOWN LOCATION COURTHOUSE REGISTRY OF DEEDS; STREET & NUMBER / CITY. TOWN REPRESEN TITLE Preli H DATE In proc DEPOSITORY FOR	tiple Ownership (s I OF LEGAL DESCH Town Clerk's Danielson Pil North Scituat ITATION IN EXIST minary Survey of C istoric Resources ess 1979	vicinity of Vicinity of RIPTION Office Ke TING SURVEY Cultural and , Scituate, RI FEDERAL	Rhode S L X-STATE	STATE STATE STATE STATE STATE STATE STATE STATE STATE STATE STATE STATE STATE STATE STATE STATE STATE STATE STATE	OTHER:
NAME Mu1 STREET & NUMBER CITY. TOWN LOCATION COURTHOUSE REGISTRY OF DEEDS; STREET & NUMBER / CITY. TOWN REPRESEN TITLE Preli H DATE In proc DEPOSITORY FOR	tiple Ownership (s NOF LEGAL DESCI Town Clerk's Danielson Pil North Scituat ITATION IN EXIST minary Survey of C istoric Resources	vicinity of Vicinity of RIPTION Office Ke TING SURVEY Cultural and , Scituate, RI FEDERAL	Rhode S L X-STATE	STATE STATE STATE STATE STATE STATE STATE STATE STATE STATE STATE STATE STATE STATE STATE STATE STATE STATE STATE	OTHER:

X.EXCELLENT	CHECK ONE	CHECK ONE	NDITION	COND
	XORIGINAL SITE	UNALTERED	DETERIORATED	LEXCELLENT
GOODRUINSXALTEREDMOVED_DATE_	 MOVED DATE	XALTERED	TUINS .	_GOOD

DESCRIBE THE PRESENT AND ORIGINAL (IF KNOWN) PHYSICAL APPEARANCE

The village of North Scituate is located at the junction of Danielson Pike (U.S. Route 6) and West Greenville Road (Rhode Island Route 116) in the northeastern corner of Scituate, Rhode Island. From Danielson Pike, the main street, the village spreads to the north. It is bounded on the north, west, and south by land owned by the City of Providence as part of the Scituate Reservoir watershed, much of which is planted in dense pine forest. The western village boundary is further defined by the Scituate Reservoir, a physical and visual barrier. The northern, eastern and southern boundaries primarily follow lot lines of the significant properties.

Approximately 110 well-maintained vernacular structures are situated along the tree-lined streets of the North Scituate Village Historic District. The majority of these one- to two-and-one-half story structures date from the nineteenth and early twentieth centuries with some eighteenth-century and mid-twentieth-century buildings dispersed among them. Included in the district are commercial, residential, ecclesiastical, and municipal buildings as well as two nineteenth-century cemeteries: the Glenford Cemetery (Rhode Island Historical Cemetery, Scituate #31) and the Smithville Cemetery (Rhode Island Historical Cemetery, Scituate #24).

The stretch of Danielson Pike from the Scituate Reservoir to and including the corner of West Greenville Road is a commercial area and the civic center of the village (see photos 1-7). Here the buildings are set fairly close together and close to the street, forming a united streetscape characterized by white picket fences outlining many of the individual properties. Although this is a commercial center, the land use is mixed, and residential buildings outnumber commercial structures two to one.

East of West Greenville Road, the buildings along Danielson Pike are more spread out and for the most part were built at a later date than those structures found in the center of town (see photo #8).* The district continues to the east until the area changes noticeably where mid-twentieth-century construction and commercial activity overwhelm the earlier buildings, and the atmosphere of a nineteenth-century village gives way to twentieth-century suburban development.

North of Danielson Pike, West Greenville Road is visually accented by the Congregational Church (map #6 and photo #14). Currently listed on the National Register of Historic Places, this church was designed

*Despite this, these buildings retain the quality of the older architecture by maintaining the same scale and exhibiting many similar details.

(See Continuation Sheet 1)

NATIONAL REGISTER OF HISTORIC PLACES INVENTORY -- NOMINATION FORM



CONTINUATION SHEET		ĺ
--------------------	--	---

FornāNo. 10-30¶ia (Hev-10,7(4) 4

ITEM NUMBER 7 PAGE

by Clark Sayles and built in 1831 by the Smithville Society. The Free Will Baptist Church (map #70 and photo #10) as well as several prominent residential buildings including the home of former Lieutenant Governor Isaac Saunders (map #65 and photo #11) are located nearby. A small Greek Revival residence (map #1, photo #17), marks the edge of the district on the north, just south of the corner of West Greenville Road and Hartford Pike. Along Hartford Pike to the north and east of this building are several mid-twentieth-century structures none of which are architecturally significant. These, with the pine forests of the City of Providence north of Hartford Pike, create the district's northern boundary.

South of Danielson Pike, more pine woods combined with some twentiethcentury development in the eastern section of North Scituate abruptly change the character of the area and create the southern boundary of the district.

Connecting West Greenville Road to Danielson Pike are two small lanes: Silk Lane which lies to the west of West Greenville Road and Institute Lane which lies to its east. The buildings on Silk Lane are residential and were built primarily in the Greek Revival and Victorian styles (see photo #13). The picket fences which created the cohesion of the main street are also present here repeating their visual continuity (see photos #12 and 13).

Institute Lane is the site of the present North Scituate School (map #98) and the Smithville Seminary, subsequently called Lapham Institute(map #101), for which the lane was named. The Smithville Seminary, entered on the National Register of Historic Places in March, 1978, was designed by Russell Warren and built in 1839. Partially burned in the early twentieth century and now in poor repair and obscured by overgrown evergreens, this Greek Revival structure was once an impressive visual landmark of North Scituate and played an important part in the village's historical and architectural development. South of the Smithville Seminary, Institute Lane becomes residential, lined with modest late nineteenth- and early twentieth-century.residences which blend in well with those located along Danielson Pike.

(See Continuation Sheet 2)

NATIONAL REGISTER OF HISTORIC PLACES INVENTORY -- NOMINATION FORM

Form No. 10⁴d* (Hev¹ 10-74)



CONTINUATION SHEET	2	ITEM NUMBER	7	PAGE	3	۰.,	


Buildings and sites contributing to the character of the district:

- 1. Daniel A. Harris House (ca. 1840): A 1¹/₂-story 5-bay gable-roofed shingled and clapboarded Greek Revival residence. This structure, owned by Harris during the 1840s, has a central recessed entrance accented with simple sidelights. See photo #17.
- 2. <u>Scituate Animal Hospital</u> (mid 20th c.): A 1-story end-gable-roofed clapboarded building used for both residential and commercial purposes.
- 3. <u>Bowen House</u> (late 18th c.): A large 2½-story 7-bay gable-roofed clapboarded structure with a pedimented entrance. This former residence was moved to its present site in the early twentieth century at the time of the construction of the Scituate Reservoir. Originally located on the western side of West Greenville Road, this building was the home of Elisha Bowen, Scituate's first tanner, who came to Scituate during the eighteenth century and ran a shop (no longer extant) on the banks of Moswansicut River. Mr. Bowen was a Quaker minister and an important figure in the Quaker Meeting (formerly located on Hartford Pike in North Scituate). His son, Stephen P. Bowen, an auctioneer who served as Town Councilman, also lived here.
- 4. <u>House</u> (mid 20th c.): A small 1½-story 3-bay gable-roofed shingled residence with attached garage.
- 5. North Scituate Academy, now North Scituate Community House (ca. 1826): A 1-story hip-roofed clapboarded former schoolhouse with paneled corner pilasters and a front corner entrance porch with paneled square columns. It has a 2-level hip-roofed belfry enclosed with pilasters and arched louvers. All renovations of and additions to this structure have been done with respect to the original character. A fine noteworthy interior detail of this building is a design in wood on the ceiling representing the planetary system. Built by "The Central Society for the Establishment of a School" on land donated for that purpose by Elisha Bowen, the building was used as a schoolhouse until the early twentieth century. See photo #16.

(See Continuation Sheet 3)

NATIONAL REGISTER OF HISTORIC PLACES INVENTORY -- NOMINATION FORM

Form No. 10-300a (Hev .10-74)



CONTINUATION SHEET 3 ITEM NUMBER 7 PAGE

- * <u>Smithville Cemetery, Rhode Island Historical Cemetery, Scituate #24</u>: The Smithville Cemetery was laid out west of the Congregational Church and surveyed on April 20, 1847. The northern part, a donation of Daniel O. Bates, was added in 1862.
- 6, Congregational Church (1831): A 1-story 3-bay gable-roofed clapboarded Federal style structure with quoins, designed by Clark Sayles. The two front entrances of the building are each adorned with a fluted Doric pilaster order and a wooden fan above this. The fan motif is repeated above the triple-hung windows on the north, east, and south sides of the building. The three-level steeple has quoins, an open octagonal belfry, and an octagonal The Congregational Church was built by the Smithville spire. Society, Baptists and Congregationalists who shared the pulpit on alternating Sundays. After one year the congregation split; the Baptists left and started the Free Will Baptist Church. The church building was entered on the National Register of Historic Places in 1974. See photo #14.
- 6a. Owen Soldiers Monument (1913): This monument, sculpted of Westerly, Rhode Island granite by Edwin G. King, portrays a light artilleryman of the Civil War standing beside his gun and is dedicated to those men from Scituate who lost their lives during the Civil War. Contributed by Benjamin T. Owen, a stone cutter born in Scituate, the monument was placed on this lot of land contributed for the purpose by the Congregational Church Society on "Old Home Day," August 20, 1913. See photo #15.
- 7. James Kelley House (early 19th c.): A 1½-story gable-roofed clapboarded residence with a central entrance adorned with simple 4-paned sidelights. James Kelley, a laborer from Ireland, owned this structure in the 1860s.
- 8. <u>Daniel O. Bates House</u> (ca. 1833): A 2½-story 5-bay gable-roofed clapboarded Greek Revival residence with paneled corner pilasters. The central entrance is decorated with paneled pilasters and simple sidelights. Bates, a carpenter and builder, lived in this house in the 1860s.

(See Continuation Sheet 4)

Horm No. 50-390a

© UNITED STATES DEPARTMENT OF THE INTERIOR NATIONAL PARK SERVICE

NATIONAL REGISTER OF HISTORIC PLACES INVENTORY -- NOMINATION FORM



CONT	INUATION SHEET	4	ITEM NUMBER	7	PAGE	5	
9.	Teah Wood He	uso (mid 10	th c.): A 1 ¹ / ₂	- stor	N. GROCE	- gable - r	
9.	clapboarded simple doorw Corinthian c by Wood duri	structure w ays are ento olumns and ng the mid- by the late	ith paneled co ered through a turned balusto nineteenth cen -nineteenth co	orner a fro ers. ntury	pilast nt porc This t , begar	ters. The sers. The sers. The series of the	ne two handsome , owned hall
10.	residence si	ted end to ' balusters a	A 2-story 2 the road. The and jigsaw bra	e fro	nt porc	h has tu	irned .
11.	residence, si The two porcl	ted end to the hes on the s): A 1½-story e road, built f south side of re added in th	Eor M the	rs. Sus buildin	an E, Pe g (one o	ckham. of which
12.	shingled stru by George F. tury and used Peckham purch moved it to t	acture. It Hopkins, a d as a stab hased the st its present barn, the b	A 2-story gal was moved to mail carrier, le for his hou tructure and w site, just no puilding was n tury.	Silk , in cses. vithi orth	Lane (the mid In 18 n the n of its	site of -ninetee 88 Mrs. ext ten previous	Map #11) enth cen- Susan E. years position.
13.	clapboarded trance direct emphasized by pedestals and	residence wi tly below th 7 a broad pe 1 simple bal	ca. 1845): A ith paneled co ne small cente edimented port lusters. Anot the southern	rner er-fr ico ther	pilast ont cro with Do porch,	ers. Th ss gable ric colu now encl	e en- is mns on osed.
11	Tomomich II I	I I					• -

14. Jeremiah H. Harris House (early 19th c.): A small 2-story gableroofed clapboarded residence with pedimented entrance porch and 1-story ell at south. This south wing was bought in Georgiaville by Harris, a shoemaker and the owner during the 1860s, and moved by him to its present site. House purchased from "Jerry"Harris by George Hopkins, mail carrier.

(See Continuation Sheet 5)

FormNo _50-300a (Bes:510-74)

NATIONAL REGISTER OF HISTORIC PLACES INVENTORY -- NOMINATION FORM



CON	TINUATION SHEET	5	ITEM NUMBER	7	PAGE	6
15.	Rhodes Hopkin shingled stru a two-family	cture: Bui	lt by Hopkin	s, tl	tory 5-1 his bui	bay gable-roofed lding was used as
16.	style store b	uilt on the run by War ere. It wa	site of an ren S. Ballo s run by Wil	early u. liam	y-ninet In 1895 A. Ran	, the post office dall who also
17.		the road.	This residen	ce ha	as a sma	hingle structure, all pedimented the door.

- 18. Warren S. Ballou House (ca. 1840): A large 2½-story 5-bay gableroofed clapboarded Greek Revival residence. The cornerboards are paneled as are the window surrounds and the pilasters located on either side of the central recessed entrance. Ballou, who built this structure, ran the general store as well as a furniture shop, both formerly located to the east of this house.
- 19. Town Clerk's Office (ca. 1840): Originally two large 2½-story gable-roofed clapboarded Greek Revival houses, connected in the mid twentieth century. Both apparently built by Uriah R. Colwell, who, during the mid nineteenth century served as Town Clerk and as president of the Scituate National Bank, these buildings passed through the hands of Noyes Wade, a farmer, and Daniel A. Clarke, a merchant whose Main Street store was Daniel A. Clarke and Sons. In January 1923, the eastern structure was remodeled to contain the Town Clerk's Office, which is still located here along with the Tax Assessor's Office and School Department Offices. The buildings were connected at a later date. See photo #1.
- 21. <u>House</u> (ca. 1820): A 1-story gable-roofed shingled Federal style residence. It has a recessed entrance with four delicate cononnettes and simple sidelights and was built either by Otis Potter or his father, Jonathan Potter.

(See Continuation Sheet 6)

NATIONAL REGISTER OF HISTORIC PLACES INVENTORY -- NOMINATION FORM

For-n No. 10-300à เหตุร 10774)




CONT	FINUATION SHEET	6	ITEM NUMBER	7	PAGE	7	
22.	Engine house structure, si used as an eng and now conta	gine house	the road. The by North Scit	nis l tuate	huildin	a was origin	1 1 1 1
23.	House (ca. 184 The central en on either side another entran was used by Ge remodeled in t	of it, an ice into th orge L. Ho	a bracketed d a small ope e east wing c pkins, a blac	hood n si of th ksmi	l above ide por ne build ith as	and a bay w ch leads to ding. The t	vindow
24.	House (ca. 179 clapboarded Fe phasizing its to its present the time of th	central en site from	e residence w trance. Erne the northern	ith st E sid	panelec dwards le of Da	l pilasters moved the b	em-
25.	Andrew Angell boarded Greek gable end to t a triangular w Andrew Angell, until his deat	he street. indow in the prosper	ructure with The buildin he closed gab	an L g ha le o	-shaped s corne f the s	l plan, site er pilasters street facad	d and e

- * <u>Glenford Cemetery, Rhode Island Historical Cemetery, Scituate #31:</u> The Glenford Cemetery was laid out by Andrew Angell and surveyed in 1872.
- 26. <u>House</u> (ca. 1900): A small 1-story frame structure. Orginally an outbuilding, it was remodeled into a residence in the twentieth century.
- 27. <u>Alfred K. Brayton House</u> (ca. 1860): A 1½-story cross-gable-roofed clapboarded residence with an L-shaped plan. The 1-story porch which runs along the north and east sides of the building has Doric columns, turned balusters, and broad projecting pediments emphasizing its two entrances. The structure was built by Alfred K. Brayton.

(See Continuation Sheet 7)

Form No. 10-200a (Hev. 10-74)

NATIONAL REGISTER OF HISTORIC PLACES INVENTORY -- NOMINATION FORM



CONTINUATION SHEET	7	ITEM NUMBER	7	PAGE	8	
				,		· · · · ·

- 28. <u>Albert W. Harris House</u> (ca. 1860): A 1½-story cross-gable-roofed shingled building with an L-shaped plan. The structure was poorly remodeled with a 1-story addition on its street facade. It was owned during the 1860s and 1870s by Harris, the proprietor of the Elmdale Mill which was formerly located northwest of North Scituate village.
- 30. <u>Harris Store/Masonic Temple</u> (ca. 1855): A 2-story gabled-roofed clapboarded structure sited end to the street. A composite arched window in the gable peak and cornice brackets recall the Italianate style in vogue at mid century. Built by Albert W. Harris, it was used as a store until 1924 when the building was remodeled for use as a Masonic Temple which it remains today. See photo #3.
- 31. <u>Charles Chandler House</u> (ca. 1830): a 2-story 5-bay hip-roofed clapboarded residence with Doric corner pilasters and dentils at the cornice line. An Italianate style tower, added to the southwest corner of the structure, is thought to have been used as a water tower. Built by Charles Chandler, this residence has passed through the hands of many prestigious members of the North Scituate community: Uriah Colwell, Town Clerk; Jonah Titus, lawyer; Reverned Thomas L. Ellis; Benedict Lapham; and Nehemiah Randall, partner in Daniel A. Clarke and Sons. See photo #4.
- 31a. <u>Store</u> (mid 19th c.): A 1-story end-gable clapboarded and shingled structure with a false parapet and flat-roofed porch. Originally an outbuilding, it was remodeled in the early twentieth century and is used today as a small store.
- 32. Advent Church/Faith Church (ca. 1845): A 1-story end-gabled clapboarded structure which was remodeled in 1927 with the addition of a tower at the northeast corner. A small hip-roofed ell has also been added at the southeast corner. Originally a small tin worker's shop, probably built by Wilmarth N. Aldrich, the building was purchased in 1867 and, apparently, moved to a lot donated to the Second Adventists by Benedict Lapham at that time. The bell in the church belfry was taken from a mission in New Mexico during the Mexican War. It was originally installed in the belfry of the "New Mill," North Scituate, but was moved to the Advent Church when the "New Mill" was demolished. The building remained

(See Continuation Sheet 8)

Form No. 10-3@0å (Bev: 10-34)

NATIONAL REGISTER OF HISTORIC PLACES INVENTORY -- NOMINATION FORM



CONTINUATION SHEET 8 ITEM NUMBER 7 PAGE 0

in the hands of the Adventists until the 1960s when they moved to a new, larger building outside of the village. It is now Faith Church. See photo #5.

- 33. House (early 19th c.): A small 1½-story 3-bay gable-roofed clapboarded structure with a one-story set-back ell at the west and an L-shaped plan. It was probably built by Charles L. Hawkins. See photo #5.
- 34. House (ca. 1'840): A 1½-story gable-roofed shingled Greek Revival structure with a set-back one-story ell and open Victorian porch at the east. During the second half of the nineteenth century a Victorian entrance hood with heavy sawn pendant brackets was added to the front entrance. The building was owned by John P. Smith during the mid-nineteenth century. See photo #5.
- 35. <u>House</u> (ca. 1845): A 1¹/₂-story 7-bay gable-roofed clapboarded Greek Revival structure with paneled corner pilasters and a recessed entrance articulated by paneled pilasters and multi-paned sidelights.
- 36. Daniel C. Tourtellot House (ca. 1835): A 2-story-plus-attic 3-bay gable-roofed clapboarded Greek Revival residence, set gable end to the road. A triple window adorns the closed gable on the front facade. The large but simple two story porch on the east side of the rear wing of this structure adds to its architectural interest. The house was owned by Daniel C. Tourtellot, a merchant, during the 1860s and 1870.
- 37. <u>George A. Atwood House</u> (ca. 1890): A 2½-story cross-gable-roofed clapboarded and shingled, vernacular Queen Anne style residence. The clapboards, decorative shingles in the closed gables, modillions along the eaves, and two one-story porches with turned supports and balusters give this building its textural quality and irregular massing, hallmarks of the Queen Anne style. It was built by Atwood, a broker and one-time president of the Scituate National Bank. See photo #6.
 - 38. <u>St. Joseph's Church</u> (1938-40): A 2-story gable-roofed red brick structure with a cross-shaped plan and a cupola centered over the crossing. Built after St. Alphonsus, Scituate's first

(See Continuation Sheet 9)

NATIONAL REGISTER OF HISTORIC PLACES INVENTORY -- NOMINATION FORM

Form No. 10-3200a (Rev. 10-74)

CON	TINUATION SHEET 9 ITEM NUMBER 7 PAGE 10
	Catholic church, was demolished at the time of the Scituate Reservoir's construction, St. Joseph's is today Scituate's only Catholic church. The rectory at the rear of the church was built in 1972 to replace one that was destroyed in 1963.
40.	Store (ca. 1920): A 1-story flat-roofed frame store building with a brick facade.
41.	House (ca. 1915): A $2\frac{1}{2}$ -story gable-roofed shingled "double-decker" with a two-story front porch, sited end to the road. It is a two-family residence.
42.	Shippee House (ca. 1924): A 2½-story 3-bay gable-roofed clap- boarded structure with a front entrance porch with paired Doric columns. It was built for Miss Mabel Shippee.
43.	House (early 20th c.): A 1-story 3-bay cross-gable frame structure with a small fanlight on its western facade. This building occupies the site of Dr. Charles H. Fisher's office during the second half of the nineteenth century. Shortly after the turn of the twentieth century, the North Scituate library was located here.
44.	Jonah Titus House (ca. 1840): A large 2½-story gable-roofed frame Greek Revival structure with a 2½-story ell, set back at west, paired interior chimneys, and fluted Greek columns supporting a projecting entrance porch. Although this structure has been covered with aluminum siding, it retains much of its original integrity. It was built by Jonah Titus, Scituate's first resident lawyer, and then it passed to the hands of Dr. Charles H. Fisher, one-time president of the Medical Association of Rhode Island, a member of the state legislature, and a president of the Scituate National Bank.
45.	House (mid-19th c.): A $1\frac{1}{2}$ -story 3-bay gable-roofed frame struc- ture with heavy gable-roofed dormers. This residence was probably moved to its present site during the early twentieth century.
46.	House (ca. 1860): A 1 ¹ ₂ -story 5-bay cross-gable-roofed frame strucutre. Its simple central entrance has a pedimented hood.

(See Continuation Sheet 10)

FOR NPS USE ONLY

RECEIVED

DATE ENTERED

NATIONAL REGISTER OF HISTORIC PLACES INVENTORY -- NOMINATION FORM

Form No. 10-300a (Hev 10-74)



CON	TINUATION SHEET	10	ITEM NUM	BER 7	PAGE	11	· · ·
47.	House (late style struct rear. Panel paned sideli which breaks articulating house was ow by Russell S	ed cornerbo ghts and a out around them, are ned during	wide and 2 pards, a ce paneled su d the secon the buildi the second	deep wi ntral en rround, d floor ng's pri balf of	th a 1- itrance and a c window	story ell defined by ornice mol caps subtl	at the five- ding y
48.	House (ca. 1 structure wi street facad entrance has	e. Modilli	lons decora	otricall	v nloco	d an ite -	_ 1 1 1
49.	Robert Thorn clapboarded closed gable was added in two family ro smith, who 1	of the str the early sidence.	eet facade twentieth (It was bui	re with . A two century It by Po	a tripl -story when th	e window i entrance p e house be	n the orch
50.	House (ca. 18 residence wit columns and t sides of the side. As ear present struc	turned balu building, tly as 1838	sters winds and a one-s a dwelling	A one-s around story bay appeare	tory po: the souver the souver the souver the souver the source of the s	rch with Do uth and wes v adorns in	oric st ts east

- present structure has the appearance of a later date. Albert Hubbard, who worked as a clerk for the Scituate Manufacturing Company as a cashier at the Scituate National Bank, and later as Town Clerk and President of the bank, lived here.
- 51. House (early 19th c.): A 2-story-plus-attic cross-gable-roofed clapboarded structure with quoins, and modillions decorating the eaves. A two-story projecting pedimented portico with colossal fluted columns on brick bases further emphasizes the central entrance which is itself surrounded by four fluted pilasters and four-paned sidelights. Inappropriate multi-paned bay windows have been added on the front. It was probably built by Russell Smith, a prosperous farmer.

(See Continuation Sheet 11)

orm'No. 10-360a ---Hev. (10-74)

NATIONAL REGISTER OF HISTORIC PLACES INVENTORY -- NOMINATION FORM



CONTINUATION SHEET	11	ITEM NUMBER	7	PAGE	12	
--------------------	----	-------------	---	------	----	--

- 54. <u>Store</u> (ca. 1785; ca. 1840): A 1-story gable-roofed clapboarded and shingled former dwelling and a 1½-story end-gable clapboarded store building. These two structures were connected about ten years ago and the dwelling was remodeled with store front windows. The dwelling was probably first owned by Robert Potter and in the mid nineteenth century was owned by Russell Smith who built the store building. See photo #2.
- 56. <u>Store</u> (early 20th c.): A 1-story gable-roofed frame store building with a triple window in its street-facing gable end.
- 57. Ernest M. Spencer House (ca. 1900): A large 2½-story cross-gableroofed clapboarded two-family residence with an L-shaped plan. Along its west side there is a one-story porch with turned supports and balusters. The building was built by Ernest M. Spencer.
- 58. House (ca. 1835): A 1½-story 5-bay gable-roofed clapboarded Greek Revival structure with paneled window and door moldings and simple corner pilasters. It was probably built by Otis Potter and was owned successively during the nineteenth century by William B. Kimball and Mrs. William R. Brown.
- 59. House (19th c.): A 2-story 3-bay cross-gambrel-roofed clapboarded and shingled residence which was moved to this site at the time of the Scituate Reservoir's construction.
- 60. <u>House</u> (19th c.): A 2-story gable-roofed clapboarded and shingled structure. This building was originally a barn and was converted to a two-family residence in the early twentieth century.
- 61. <u>McLallen House</u> (ca. 1920): A 1¹/₂-story gabled-roofed clapboarded residence sited gable end to the road, built for Mrs. Mabel W. S. McLallen.
- 62. John P. Smith House (ca. 1834): A 2½-story 5-bay gable-roof clapboarded Greek Revival structure. The building has simple corner pilasters, bracketed eaves, and a simple central entrance with four-paned sidelights. A fine picket fence edges the road in front. It was owned by Smith during the mid-nineteenth century. See photo #13.

(See Continuation Sheet 12)

Form No. 10-300a

NATIONAL REGISTER OF HISTORIC PLACES INVENTORY -- NOMINATION FORM




						·
CONTINUATION SHEET	12	ITEM NUMBER	7	PAGE	13.	

- 63. <u>George H. Plympton House</u> (ca. 1928): A 1½-story 3-bay jerkinheaded-gable-roofed shingled bungalow. It was built by George H. Plympton, a wholesale beef dealer. See photo #12.
- 64. North Scituate Public Library (1924): A 1-story 3-bay hip-roofed brick Colonial Revival structure. The projecting pedimented entrance has free-standing Doric columns, and the windows have stone sills and lintels, each with a keystone. It was built to replace the temporary library building which had been converted from Dr. Fisher's office in 1906-07 to house North Scituate's collection of books.
- 65. Isaac Saunders House (ca. 1825): A 2½-story gable-roofed clapboarded structure with paneled corner pilasters and a set-back ell at the south. The recessed central entrance has paneled pilasters and a multi-paned transom and sidelights. Picket fence and shrubbery screen the front along road. During the nineteenth century it was the home of former Lieutenant Governor Isaac Saunders. Mr. Saunders, who operated the Saundersville Mills with his uncle, Thomas Harkness, held several prominent positions in North Scituate. He served as president of the Scituate National Bank, Justice of the Peace, and president of the Town Council. See photo #11.
- 66. <u>House</u> (ca. 1920): A 2-story hip-roofed, clapboarded and shingled structure with a two-story porch on its south facade. Located to the west of the Henry Smith House, this structure is not visible from the street.
- 67. <u>Henry Smith House</u> (ca. 1840): A 1½-story gable-roofed clapboarded Greek Revival cottage with paneled corner pilasters. The front porch which was added at a later date has Doric columns and simple balusters. This structure was probably built by Henry Smith. See photo #9.
- 68. <u>Harry W. Smith House</u> (ca. 1910): A 2-story-plus-attic 3-bay hip-roofed clapboarded Colonial Revival residence with two large entrance porches and a bay window. A stained-glass window decorates the north side of the house, and the roof is topped with a balustrade. It was built by Harry W. Smith. See photo #9.

(See Continuation Sheet 13)

Form No 10-3007 -

NATIONAL REGISTER OF HISTORIC PLACES INVENTORY -- NOMINATION FORM



•	CONTINUATION SHEET	13	, i	TEM NUMBER	7	PAGE	· 1 4
-							

- 69. <u>Brush Greenhouses</u> (ca. 1950): A 1-story gable-roofed wood and glass structure with a cross-shaped plan. This small commercial greenhouse has a central projecting gabled entrance. See photo #10.
- 70. <u>Free Will Baptist Church</u> (1866): A 1-story clapboarded church building sited gable end to the road, with two large 2-story gable-roofed rear additions dating from the twentieth century. It has a closed belfry and simple stained-glass windows, important original elements which have been retained. The street facade of the building was remodeled in the early twentieth century with quoins and a palladian window. The Free Will Baptists, who organized as a branch of the Smithfield Free Will Baptist Church after their split from the Congregational Church in the early 1830s, built this structure to replace their 1830s church building which burned in 1865. See photo #10.
- 71. <u>House</u> (ca. 1918): A 2¹/₂-story clapboarded two-family residence sited gable end to the road, with a two-story bay window and a one-story entrance porch. It was built for Susan S. Aldrich.
- 72. <u>Albert E. Wood House</u> (ca. 1905): A 1½-story 2-bay clapboarded Queen Anne structure sited gable end to the road. The side and front entrance porches are pedimented and use turned wooden elements as supports and balusters. It was built by Albert E. Wood.
- 73. William G. Smith House (ca. 1825): A 2½-story 5-bay gable-roofed clapboarded structure with a large two-story porch on its west side. The building's central entrance has multi-paned sidelights and a paneled surround, and its cornerboards are also paneled. William G. Smith, who resided here through the second half of the nineteenth century, was the grandson of Stephen Smith, North Scituate's founder. See photo #7.
- 74. <u>House and Store (19th c.)</u>: A 2-story gable-roofed clapboarded structure with 2-story cross-gable structure at east end and a full basement on its south side. It was partially remodeled in the mid-twentieth century to accommodate a dairy store. See photo #7.

(See Continuation Sheet 14)

NATIONAL REGISTER OF HISTORIC PLACES INVENTORY -- NOMINATION FORM



					•
co	NTINUATION SHEET	14	ITEM NUMBER	7 PAGE	15
76.	H <u>ouse (</u> ca. 191 Its small, pe	5): A l-st dimented ga	ory 3-bay gabl ble-end entran	e-roofed shi ce porch has	ngled bungalow. been enclosed.
78.	House (ca. 192	5): A $1\frac{1}{2}$ -s e-sided but		lowroofed fr	
79.	House (ca. 192 shingled and c entrance.	0): A 2-st lapboarded	ory-plus-attic residence with	3-bay gambr a pedimente	el-roofed d projecting
80.	Free Baptist Pa clapboarded and the two entrand Will Baptist Cl	ces of this	$\gamma_{11} = 1/(1) \gamma_{12}$	tront nomel	-gambrel-roofed es emphasize by the Free
81.	House (ca. 1930 Revival resider central entranc	ICC. A LUNE	PTTE decorates	the french [1
84.	<u>House</u> (ca. 1900 family residenc)) · A 11/2-st	Ory cross-gamb	мо1 на Г. I	1
85.	House (ca. 1920 enclosed entran): A l½sto ice porch.	ery hip-roofed	shingled bur	ngalow with an
86.	House (ca. 1900 The dwelling ha balusters, and	s a rioni n	01°CD W1TD T11975	roofed frame ed supports,	e structure. simple
87.	<u>House</u> (ca. 1900 This structure): A l½-st was built f	ory end-gable- rom the same p	roofed clapt lan as #86.	oarded residence.
88.	House (ca. 1870 dwelling. The runs across the side addition.	front of t	he original bu		
89.	Perry House (ca bungalow. The of large stones				
			(S	ee Continuat	ion Sheet 15)

No. 10-300a

OI. (Hev 10-74) ·

NATIONAL REGISTER OF HISTORIC PLACES **INVENTORY -- NOMINATION FORM**

CON	TINUATION SHEET	15	ITEM NUMB	ER 7	PAGE	16	···.
	contrast of m the best exam Scituate vill	ple of the	This resid bungalow s	lence, bu tyle of	uilt by archite	Alfred P ecture in	erry, is North
90.	House (ca. 19 structure wit	000): A 1½- Th a front p	story 2-ba orch with	y end-ga Doric co	able-roc plumns.	ofed ċlap	boarded
91.	<u>Store</u> (ca. 19 end to the ro building has siding. The character of	ad. Much r a wall cove front facad	emodeled o r of compo e of the b	n its so sition s uilding.	outhern shingles . howeve	side, th and alu r. retain	is small
92.	<u>George J. Edd</u> shingled Vict and several o sited end to	ne story ad	ing which	has a sn	iall ent	s-gable- rance po Eddy, an	rch
94.	House (ca. 19 clustered col window adds a	umns suppor	ting the f	ront por	ch roof	. An or	low with iel .
95.	<u>House</u> (ca. 19 residence. I window on its	t nas a fro	nt porch w	s-gable- ith Dori	roofed c colum	clapboard ns and a	led bay
96.	House (ca. 19 sited end to to create an a	the road.	its tront	entrance	shing1 porch	ed struct has been	ure, enclosed
97.	House (ca. 19 a small enclos	10): A 2-s sed entrance	tory hip-ro e porch.	pofed cl	apboarḍ	ed buildi	ng with
98.	North Scituate structure whice flat roof and beneath the pe designed by Cu of the Greek H its surroundin	two with ga ediment of t unningham As Revival and	of three d able roofs the central sociates. Colonial s	fistinct The end portion The st	sectio: ntrance n of th	ns, one w is locat is buildi	ith a ed ng
			(7				

(See Continuation Sheet 16)

FOR NPS USE ONLY

DATE ENTERED

RECEIVED

NATIONAL REGISTER OF HISTORIC PLACES INVENTORY -- NOMINATION FORM



CONTINUATION SHEET 16'

ITEM NUMBER

NUMBER 7 PAGE

- 17
- 99. <u>House</u> (ca. 1955): A 1-story gable-roofed shingled residence which is situated in the center portion of the block to the east of building #69.
- 101. Smithville Seminary (1839): A 3-story 3-bay gable-roofed Greek Revival structure with paneled corner pilasters. On the building's east facade, the gable projects creating a front porch. Colossal Ionic columns support this projection, and a small Ionic capital decorated a small window centered in the projecting pediment. The building once consisted of three temple-like sections with connecting components, but the two large flanking wings were destroyed by fire in the twentieth century. Russell Warren designed this school building for the Free Will Baptists of Rhode Island who felt that there was the need for an institute of learning between a common school and a college. In debt from its start because of high construction costs, the school passed into the hands of Hosea Quimby after ten years. He continued to operate it until 1854 when the property was purchased by Samuel P. Coburn and William Colegrove. Purchased by Benedict Lapham in 1863, it was returned to the direction of the Baptists and renamed the Lapham Institute. The school closed in 1875, and for the next 25 years was used only occasionally.


The Pentecostal Collegiate Institute was the next school to be located here, from 1901 to 1919. William Holland then bought the building and opened the Watchman Industrial School and Camp. Although the structure is still in the hands of the Holland family, and Watchman Industrial School and Camp, the school has been closed since the early 1970s. The building is currently listed on the National Register of Historic Places.

- 102. <u>Clifford Hopkins House</u> (ca. 1915): A small 1-story end-gable-roofed shingled residence with a heavy bracketed entrance hood. The building was owned by Clifford Hopkins, a woodchopper.
- 103. <u>House</u> (ca. 1855): A 2-story gable-roofed clapboarded house, with an early twentieth-century entrance porch on its gable-end street facade. This building was formerly a two-family residence.
- 104. House (ca. 1910): A l¹₂-story gable-roofed clapboarded structure sited gable-end to the road. The simple front porch has square columns and decorative paneling. Nels A. Tyring, a farmer, lived here during the early twentieth century.

(See Continuation Sheet 17)

Forgin No. 10-300a ⊸ Hey: 10-74)

NATIONAL REGISTER OF HISTORIC PLACES INVENTORY -- NOMINATION FORM



CONT	FINUATION SHEET	17	ITEM NUMBER	7	PAGE	18	
106.	sited gable- supports whi decorated wi	end to the ch winds ar th jigsaw b	s-story gable- road. This h ound its east prackets. Som of the struc	ouse and e dec	has a south corativ	porch with sides and	turned
107.	House (ca. 1) with a front jigsaw brack	porch with	-story gable- turned suppo	roofé rts a	ed clap und bal	boarded re usters and	sidence
	by five-paned	boarded res d sidelight	A simple 1½-s idence. The s. The struc h, during the	front ture	: entra was oco	nce is acc cupied by	entuated Richard
109.	clapboarded (jreek Reviv	e (ca. 1840): al structure.	The	centra	al entranc	e is

- recessed and the doorway is highlighted by four-paned sidelights and a paneled surround. The window moldings are also paneled. This residence was owned by Elder Reuben Allen, a pastor of the Free Will Baptist Church, during the mid-nineteenth century.
- 110. House (ca. 1920): A 1-story gable-roofed shingled bungalow. Its roof has a wide overhang which is supported by stick-like brackets. This building marks the eastern boundary of the historic district.

Form No 10-300a

NATIONAL REGISTER OF HISTORIC PLACES INVENTORY -- NOMINATION FORM



19

CONTINUATION SHEET

18

ITEM NUMBER 7 PAGE

Nonconforming intrustions detracting from the integrity of the district

- 20. North Scituate Fire Department (1951): A 2-story flat-roofed brick building which is located at the western boundary of the Historic District.
- 29. House (mid 20th c.): A 1-story end-gable-roofed shingled residence. It is located to the south of building #28 and is not visible from the street.
- 39. <u>Q & M Scituate Service Center</u> (mid 20th c.): A 1-story flat-roofed metal and concrete structure. This is the location of Stephen Smith's 18th century tavern.
- 52. Office (mid 20th c.): A 1-story cross-gable-roofed concrete block structure with an L-shaped plan. This office building is located in the interior of the block and is not visible from the street.
- 53. <u>Post Office</u> (mid-20th c.): A 1-story flat-roofed concrete block structure. It is occupied by the United States Post Office and also by a pharmacy.
- 55. <u>New England Telephone Building</u> (mid 20th c.): A 1-story flat-roofed masonry structure.
- 75. <u>Industrial National Bank Building</u> (mid 20th c.): A small, squarish 1-story hipped-roofed brick and concrete block structure.
- 77. House (mid 20th c.): A 2-story gable-roofed shingled residence with a slight overhang between the first and second stories.
- 82.&
- 83. <u>Houses</u> (1950s): Two 1-story gable-roofed shingled residences with decorative cut stone on some exterior wall areas. Built by Leroy Remington, formerly the Scituate Town Clerk, the houses are reached by a narrow private road built for this purpose.
- 93. Shed (mid 20th c.): A 1-story hip-roofed masonry structure. This storage shed is set back from the road.

100. Building (ca. 1969): A 1-story hip-roofed shingled structure.

lo 1℃-30℃; 0√74) .≠

NATIONAL REGISTER OF HISTORIC PLACES INVENTORY -- NOMINATION FORM



CONTINUATION SHEET 19 ITEM NUMBER 7 PAGE 20

105. <u>Store (mid 20th c.)</u>: A 1-story end-gable-roofed wooden and masonry store building.

.

			• · · · · ·	· · ·
PERIOD 	AR ARCHEOLOGY-PREHISTORIC ARCHEOLOGY-HISTORIC AGRICULTURE XARCHITECTURE ART XCOMMERCE COMMUNICATIONS	EAS OF SIGNIFICANCE CH COMMUNITY PLANNING CONSERVATION ECONOMICS X_EDUCATION ENGINEERING EXPLORATION/SETTLEMENT INDUSTRY INVENTION	IECK AND JUSTIFY BELOW LANDSCAPE ARCHITECTURE LAW LITERATURE MILITARY MUSIC PHILOSOPHY POLITICS/GOVERNMENT	X_RELIGION SCIENCE SCULPTURE SOCIAL/HUMANITARIAN THEATER TRANSPORTATION OTHER (SPECIFY)
SPECIFIC DATE	ES	BUILDER/ARCH		······

North Scituate Village Historic District is significant within Rhode Island for its fine range of rural vernacular architecture and its intact village ambience; its individually noteworthy buildings--North Scituate Academy (1326), the Congregational Church (1831), and the Smithville Seminary (1839), the last two by acknowledged Rhode Island masters Clark Sayles and Russell Warren; and for its role as a local center for commercial, educational, and religious activities in the nineteenth and early twentieth centuries.

Although there are several eighteenth-century structures extant and a good representation of bungalows and other simple early twentiethcentury house forms, the greatest concentration of buildings dates from the nineteenth century. This concentration includes, notably, many fine two-and-a-half-story Greek Revival residences. These, and other residences in simple Federal and Victorian styles, the small-scale commercial establishments, and the ubiquitous wood picket fences and substantial trees gives the village its imageability and strong sense of place and time. The nineteenth-century ambience effectively dominates both newer mid-twentieth century residential and commercial buildings and the twentieth century appearance and use of Danielson Pike (Route 6).

North Scituate, also known as "Smithville" until the turn of the twentieth century, began to develop as a village about the middle of the eighteenth century when Stephen Smith built a tavern at the corner of the roads presently known as Danielson Pike and West Greenville Road.* Small-scale, saw and grist mills were in operation nearby from the first decades of the eighteenth century, but the building of the tavern in the 1760s indicated and reinforced the importance of North Scituate "Four Corners" as a logical stopping place for farmers, drovers, peddlers, and other east-west travellers journeying between the rich farmlands of Connecticut and the port of Providence on the Rhode Island coast. The tavern at the "Four Corners" also attracted a more local trade, fed by

*On the site of present map #39 and #40, and no longer extant.

(See Continuation Sheet 20)

orm-No 10-300a-Rev 10-74)

NATIONAL REGISTER OF HISTORIC PLACES INVENTORY -- NOMINATION FORM

CONTINUATION SHEET	. 20	ITEM NUMBER	8	PAGE	2	. 6
		,				

FOR NPS USE ONLY 373

RECEIVED

DATE ENTERED


the road to Danielson and by the north-south road connecting North Scituate with other small rural villages in Scituate and in neighboring towns. Other social gathering places, including Phillip's or Miners' Tavern (formerly located on the site of present map #38), and scattered private residences were built near Smith's Tavern as the century progressed.

Not until the early nineteenth century, however, did the village blossom. The development of the Rhode Island and Connecticut Turnpike, also known as the Hartford Turnpike since it was laid out to link Providence and Hartford, following incorporation of the Turnpike Society in 1803, and the development, following 1813, of the Foster and Scituate Turnpike, running from the Hartford Turnpike near the south end of Moswansicut Pond through Scituate and Foster to Danielson, Connecticut, had a major impact on the village. The Hartford Pike ran immediately north of the village and the Foster and Scituate Pike, soon and still called the Danielson Pike, ran directly through the village following the existing road at that point.

The development of cotton mills in the area also contributed to the substantial growth in the village. One of the first textile operations was the small stone cotton spinning mill, Pond Factory, built by Benjamin Aborn in 1810 near Moswansicut Pond just north of the village. In the 1820s, when weaving as well as spinning was mechanized, small spinning mills like Pond Factory could not easily be adapted to accommodate the new looms and the number of workers needed to run them. In 1826, Benjamin Aborn, with Thomas Brown, Richard Jackson, and John L. Hughes, built a second mill to manufacture print cloth. Located approximately three-quarters of a mile south of the Pond Factory on Moswansicut River, it became known as the New Pond Factory of the "New Mill." The enterprise was incorporated in January, 1834, as the Scituate Manufacturing Company. A western part of North Scituate--no longer extant--developed around the Scituate Manufacturing Company and its activities. The success of the company and the large labor force needed to run it created a demand for housing nearby and a number of small frame dwellings were built along the road leading from the turnpike to the mill. These structures, along with the mill itself, were demolished when the Scituate Reservoir was built in the second and third decades of the twentieth century.

(See Continuation Sheet 21)

NATIONAL REGISTER OF HISTORIC PLACES **INVENTORY -- NOMINATION FORM**



CONTINUATION SHEET

Form No. 10-3GOa :Hev 10:74)

ITEM NUMBER

21

PAGE

A less successful nineteenth-century textile venture was begun in October, 1836, when George W. Tyler received a charter from the Rhode Island General Assembly to incorporate the Scituate Silk Company. Tyler build an access road to the company's property north of Danielson Pike, and along it he planted mulberry trees to be used in the production of Unfortunately the Scituate Silk Company failed before it had silk. actually produced any silk and the property was sold. Today, all that remains of this abortive venture is Silk Lane, a permanent part of the village street pattern.

As a result of turnpikes and textiles, as well as of general population growth throughout Rhode Island, North Scituate's taverns and scattered houses, by the middle of the nineteenth century had knitted themselves together into a solid community, with much commercial and civic activity interspersed. The Warren S. Ballou Store (site of present map #16), the Albert W. Harris Store (map #30), and the Russell Smith Store (map #54) were all in operation as was the Citizens Union Bank, later called the Scituate National Bank (site of present map #38), incorporated in 1832.

Other civic institutions were also in place by mid-century. Educational facilities included the North Scituate Academy (map #5) built in 1826 by the Central Society for the Establishment of a School (incorporated in October, 1825) and Smithville Seminary (map #101) built in 1839 for the Free Will Baptists of Rhode Island. The Academy was used as a school until the 1920s. Smithville Seminary, known after 1863 as Lapham Institute, closed in 1875 primarily due to lack of funds and inaccessibility.

Among the churches built during the prosperous and expansive decades of the first half of the nineteenth century was the Congregational Church of 1831 (map #6), designed and built by Clark Sayles for the nonsectarian "Smithville Society" composed of Baptists and Congregationalists and gathered in April 1830. A split between the two segments of the congregation occurred after a year and the Free Will Baptist Church formed and erected its own edifice in 1833. This burned in 1865 and was replaced in 1866 with a new church, still in use, on West Greenville Road (map #70). In the 1860s, the Millerites or Second Adventists were given a building on Danielson Pike, formerly used as a tin worker's shop, to use as their place of worship (map #32).

(See Continuation Sheet 22)

NATIONAL REGISTER OF HISTORIC PLACES INVENTORY -- NOMINATION FORM

Ferm No. 10 €00a⊁ (Hev. 10-74)

•					-	-	
CONTINUATION SHEET	22	ITEM NUMBER	8	PAGE	4		

FOR NPS USE ONLY

RECEIVED

DATE ENTERED

By the post-Civil War years, urbanization and industrialization of such cities as Providence and Pawtucket coupled with the decline of the turnpikes, largely as a result of the rise of the railroad, had substantially slowed the development of North Scituate and turned it into something of a rural backwater, a relatively unimportant if picturesque stopping point and postal station on the stage coach route to Connecticut. The establishment of the Providence and Danielson Electric Railroad in the opening years of the twentieth century improved the accessibility of North Scituate. Better transportation encouraged some residential out-migration from urban areas. The numerous early twentieth-century small-scale bungalows and vaguely Colonial Revival residences, most concentrated east of the Four Corners along Danielson reflect the arrival of these new residents. Smithville Seminary/Lapham Institute was revived in 1901 as the Pentecostal Collegiate Institute and so functioned until 1919. Thereafter and until 1970, the property was used by the Watchman Industrial School and Camp, a school and training program dedicated to the needs of black children, many of them from urban areas.

Another event with major impact on the village was the decision by the City of Providence in 1915 to locate their new reservoir in Scituate. Fifteen thousand acres of land in Scituate were condemned and many small villages were razed, forcing families and businesses to relocate. The western section of North Scituate Village was included in the condemned area. The Scituate Manufacturing Company mill complex and tenement houses as well as other private residences were abandoned and razed. Although almost half the village was thus demolished and the Providence and Danielson Railroad line was permanently torn up, the eastern part of the village, where Stephen Smith had founded his tavern and where the commercial and civic center had always been located, remained intact Clerk was moved from condemned property in the doomed village of Richmond, to property in North Scituate owned by Daniel A. Clarke, Jr. (map #19) which had been bought for that purpose. This officially located the town seat in North Scituate where it remains today.

Construction of the Scituate Reservoir occasioned a need for additional housing, both for the people who had been forced to relocate and also for those who came to work on the Reservoir. This caused another spurt of growth in North Scituate. Several condemned buildings were salvaged and moved to back yards or empty lots in the unendangered part of the village (map #24 and #4). Some new construction also ocurred, strengthening the presence of early twentieth century architecture in the village

(See Continuation Sheet 23)

orm No. 10-304(a riev: 10-74)

NATIONAL REGISTER OF HISTORIC PLACES INVENTORY -- NOMINATION FORM



	· .						
CONTINUATION SHEET	23	ITEM NUMBER	8	PAGE	5	-	
				· · · · · · · · · · · · · · · · · · ·			

Also constructed in the village at this time were new civic buildings, which reinforced North Scituate's new prominence in the town as a whole. A four-room brick school house, North Scituate Elementary School, was built on West Greenville Road near the corner of Institute Lane; it served the community until destroyed by fire in 1965. Across West Greenville Road, another brick structure, the North Scituate Public Library (map #64) was built in 1924; it remains a viable part of the village today. In 1938-1940 St. Joseph's Church was built on the site of the former Phillip's Tavern (map #38). The church was built for the Catholic population of Scituate, many of whose antecedents had come to the area during the nineteenth century to work in the mills. St. Joseph's filled the void left when St. Alphonsus, Scituate's first Catholic church established in Rockland in 1905, was destroyed during construction of the Reservoir.

After completion of the Reservoir in 1927 and the termination of most jobs related to it, many residents of North Scituate were left to find jobs elsewhere. The development of the automobile and the State of Rhode Island's road paving program helped to increase accessibility to urban areas like Providence, and many residents took jobs in these other communities. As a result, North Scituate's self-sufficiency slowly diminished; by the middle of the twentieth century, the village had become, for the most part, a home for commuters. This trend was intensified with highway building programs and suburbanization of the 1950s and 1960s.

At present North Scituate is a quiet, well maintained community. Although the village has become primarily residential in character, a few small shops still occupy those buildings which were traditionally used as stores. Such civic institutions as the post office (map #53) and the fire department (map #20), which have been located in the village since the mid nineteenth century are still present, albeit in twentieth-century housing. Likewise many educational and religious functions are still centered here. Danielson Pike remains a busy road, but mostly for local traffic; Hartford Pike, just north of the village, has been upgraded and takes the burden of east-west through traffic, which used to come through the village. If the proposed Interstate Route 84 is built, it may serve to reinforce the residential uses of the village but, perhaps, at the expense of local business. Today North Scituate Village Historic District remains a relatively quiet community center and retains almost all of the elements which, in combination, create its rural nineteenth century village ambience and its prime preservation value.


FOR NPS USE ONLY RECEIVED DATE ENTERED

NATIONAL REGISTER OF HISTORIC PLACES INVENTORY -- NOMINATION FORM

CONTINUATION SHEET	24	TITEM NUMBER	9	PAGE 2	
					•
Beaman, Charles C. Phenix, Rhode Is Boss, Ruth. "Histo North Scituate P	land: Capi ry of Sciti	ron & Campbe ate." Scit	+11, 1	ate, Rhode Island. 877. Rhode Island, 1937.	
	Schools and	l Highways."	' Sci	tuate, Rhode Island,	
Burgess; Gideon A.	The Owen S	Soldiers Mor	nument	, North Scituate,	. <i>'</i>
Rhode Island. R "Controversy Over L					
6 February 1921,			<u> 10</u>	vidence Journai,	
Daughters of the Am Scituate, Rhode North Scituate P	Island." S	Scituate, Rh			
	of Celebra rsary of ye	tions in Co Founding c	of Scit	ration of ye Two tuate, Rhode I. Historical	
"Early Rhode Island	Homes are	Auctioned C	ff."	Providence Journal,	
7 May 1926, p.12 "It Happened in Sci 1 May 1975.		eenville (R	hode 1	Island) <u>Observer</u> ,	
"North Scituate Adv	entists Pla	n to Remode	1_Hous	se of Worship."	
Providence Journ "North Scituate Spr Journal, 7 Decem	uces Up for	[.] Start of N	lew Era	. 14. a." <u>Providence</u>	
"North Scituate Tak 1907, p. 6.	es to Readi	ng." <u>Provi</u>	dence	Journal, 3 February	
Scituate, Rhode Isl "Scituate's First C Journal, 11 Febr	atholic Chu uary 1939,	rch will be p. 14.	Dedic	cated." <u>Providence</u>	
1913, p. 14.	n Old Home	Day." <u>Prov</u>	idence	<u>Journal</u> , 21 August	
Walker, Cyrus. "A	lsland, 190	Scituate, R 0-1912. To	hode 1 wn Cle	sland." Manuscript, erk's Office, Scituat	te,
Articles and Books	Including S	cituate			
Bayles, Richard M. J Volume II. New	History of York: W. W	Providence . Preston a	County nd Co.	, Rhode Island. , 1891.	•

(See Continuation Sheet 25)

NATIONAL REGISTER OF HISTORIC PLACES INVENTORY -- NOMINATION FORM



CONTINUATION SHEET 25 ITÉM NUMBER 9 PAGE 3 Bicknell, Thomas W. <u>History of Rhode Island and Providence</u> <u>Plantations</u>. Volume-III. New York: The American Historical Society, Inc., 1920. Champlin, Richard L. "The Silk Craze in Rhode Island." Newport History 42 (Fall 1969): part 4. Downing, Antoinette F. Early Homes of Rhode Island. Richmond: Garrett and Massie, Inc., 1937. Field, Edward. <u>State of Rhode Island and Providence Plantations</u> <u>at the End of the Century: A History</u>. Volume I. Boston and Syracuse: The Mason Publishing Co., 1902. Greene, Welcome A. The Providence Plantations for Two Hundred and Fifty Years. Providence: J. A. & R. A. Reid, Publishers and Printers, 1886. History of the State of Rhode Island. Philadelphia: Hoag, Wade & Co., 1878. Munro, Wilfred H. <u>Picturesque Rhode Island</u>. Providence: J. A. & R. A. Reid, Publishers, 1881. Tallman, Mariana M. Pleasant Places in Rhode Island and How to Reach Them. Providence: The Providence Journal Company, 1894 Maps 1851 Map of Providence County. Providence: Henry F. Walling. Map of the State of Rhode Island and Providence Plantations. 1855 Boston: Henry F. Walling. Map of the State of Rhode Island and Providence Plantations. 1862 New York: Henry F. Walling. Atlas of the State of Rhode Island and Providence Plantations. Philadelphia: D. G. Beers & Co. 1870 New Topographical Atlas of Surveys, Providence County, 1895 Rhode Island. Philadelphia: Everts and Richards. "Land Claims, Scituate Reservoir" City of Providence. 1917 Town Clerk's Office, Scituate, Rhode Island.

Interviews

Wieselquist, Marion. Silk Lane, North Scituate, R.I. Interview, 9 August 1978.

MAJOR BIBLIOGRAPHICAL REFERENCES

Articles and Books on Scituate

American studies Class, Scituate Jr./Sr. High School. <u>A History of</u> Scituate, R.I. Providence: Spaulding Co., Inc., 1977.

معلقي بالمراجع المعيني والمع

	-	(See Continua	tion Sheet 24)
UTM REFERENCES	ALDATA PROPERTY	cres	
$\begin{array}{c c} \text{zone} & \text{easting} \\ \text{c} & 1 & 9 \\ \end{array} \begin{array}{c c} 2 & 8 & 6 \\ \end{array}$	$\frac{1}{50}$ $\frac{463}{3980}$	ZONE EASTING	110 416 314 61510 NORTHING 710 416 313 91710
VERBAL BOUNDARY		E 1 9 2 8 4 6	
the boundary of contours of the where Hartford 1 the boundary liv	the Historic Distr eastern edge of th Pike (R.I. Route 10 pe turns east and f	e Scituate Reserver 1) intersects the ollows Route 101	to the junction of
West Croonville	Road (R I Route L	161. thence (See	LONI, SNEEL 20)
LIST ALL STATE	S AND COUNTIES FOR PROPER	TIES OVERLAPPING STATE UI	CUONTY BOUNDARIES
STATE	. CODE	COUNTY	CODE
STATE	CODE	COUNTY	CODE
ORGANIZATION	Island Historical Prese	ervation Commission	April 1979
STREET & NUMBER	*		теlephone 1 - 277 - 2678
STREET & NUMBER 150 BC CITY OR TOWN	nefit Street	.40	
STREET & NUMBER 150 BC CITY OR TOWN Provid	nefit Street ence	40 Rh	state ode Island
STREET & NUMBER 150 BC CITY OR TOWN Provid Provid	nefit Street ence DRIC PRESERVATIO	40 Rh	1-277-2678 state ode Island IFICATION
STREET & NUMBER 150 BC CITY OR TOWN Provid 12 STATE HISTO TH NATIONAL	nefit Street ence PRIC PRESERVATIC E EVALUATED SIGNIFICANCE O STA	40 Rh ON OFFICER CERT F THIS PROPERTY WITHIN TH ATEX_	1-277-2678 state ode Island IFICATION E STATE IS: LOCAL
STREET & NUMBER 150 BC CITY OR TOWN Provid 12 STATE HISTO TH NATIONAL As the designated State H hereby nominate this prop criteria and procedures set	nefit Street ence PRIC PRESER VATIC E EVALUATED SIGNIFICANCE O STA istoric Preservation Officer for the perty for inclusion in the National t forth by the National Park Servic	40 Rhi DN OFFICER CERT F THIS PROPERTY WITHIN TH TE X National Historic Preservation A Register and certify that it has e.	1-277-2678 state ode Island IFICATION E STATE IS: LOCAL Act of 1966 (Public Law 89-665). I s been evaluated according to the
STREET & NUMBER 150 BC CITY OR TOWN Provid 22 STATE HISTC TH NATIONAL As the designated State H hereby nominate this prop criteria and procedures set STATE HISTORIC PRESERV TITLE	nefit Street ence PRIC PRESERVATIC E EVALUATED SIGNIFICANCE O STA istoric Preservation Officer for the perty for inclusion in the National t forth by the National Park Servic ATION OFFICER SIGNATURE	40 Rho DN OFFICER CERT F THIS PROPERTY WITHIN TH ATE National Historic Preservation A Register and certify that it has e	I-277-2678 STATE ode Island IFICATION E STATE IS: LOCAL Act of 1966 (Public Law 89-665). I s been evaluated according to the DATE
STREET & NUMBER 150 BC CITY OR TOWN Provid 22 STATE HISTO TH NATIONAL As the designated State H hereby nominate this prop criteria and procedures set STATE HISTORIC PRESERV TITLE State His EDB NPS USE ONLY	nefit Street ence PRIC PRESERVATIC E EVALUATED SIGNIFICANCE O STA istoric Preservation Officer for the perty for inclusion in the National t forth by the National Park Servic ATION OFFICER SIGNATURE	40 Rho DN OFFICER CERT F THIS PROPERTY WITHIN TH TE_X National Historic Preservation A Register and certify that it has e. Officer	I-277-2678 state ode Island IFICATION E STATE IS: LOCAL Act of 1966 (Public Law 89-665). 1 is been evaluated according to the DATE May 10, 1979
STREET & NUMBER 150 BC CITY OR TOWN Provid 22 STATE HISTO TH NATIONAL As the designated State H hereby nominate this prop criteria and procedures set STATE HISTORIC PRESERV TITLE State His EDB NPS USE ONLY	nefit Street ence PRIC PRESERVATIC E EVALUATED SIGNIFICANCE O STA istoric Preservation Officer for the perty for inclusion in the National t forth by the National Park Servic ATION OFFICER SIGNATURE	40 Rho DN OFFICER CERT F THIS PROPERTY WITHIN TH TE_X National Historic Preservation A Register and certify that it has e. Officer	I-277-2678 state ode Island IFICATION E STATE IS: LOCAL Act of 1966 (Public Law 89-665). I is been evaluated according to the DATE May 10, 1979
STREET & NUMBER 150 BC CITY OR TOWN Provid 2 STATE HISTC TH NATIONAL As the designated State H hereby nominate this prop criteria and procedures set STATE HISTORIC PRESERV TITLE State His FOR NPS USE ONLY I HEREBY CERTIFY TH	nefit Street ence PRIC PRESERVATIC E EVALUATED SIGNIFICANCE O STA istoric Preservation Officer for the perty for inclusion in the National t forth by the National Park Servic ATION OFFICER SIGNATURE toric Preservation AT THIS PROPERTY IS INCLUDE	40 Rho DN OFFICER CERT F THIS PROPERTY WITHIN TH ATE X National Historic Preservation A Register and certify that it has e Officer D IN THE NATIONAL REGISTE	1-277-2678 state ode Island IFICATION E STATE IS: LOCAL Act of 1966 (Public Law 89-665). 1 is been evaluated according to the DATE May 10, 1979 B
STREET & NUMBER 150 BC CITY OR TOWN Provid 12 STATE HISTO TH NATIONAL As the designated State H hereby nominate this prop criteria and procedures set STATE HISTORIC PRESERV TITLE State His FOR NPS USE ONLY I HEREBY CERTIFY TH DIRECTOR, OFFICE OF	nefit Street ence PRIC PRESERVATIC E EVALUATED SIGNIFICANCE O STA istoric Preservation Officer for the perty for inclusion in the National t forth by the National Park Servic ATION OFFICER SIGNATURE toric Preservation AT THIS PROPERTY IS INCLUDE ARCHEOLOGY AND HISTORIC	40 Rho DN OFFICER CERT F THIS PROPERTY WITHIN TH ATE X National Historic Preservation A Register and certify that it has e Officer D IN THE NATIONAL REGISTE	1-277-2678 state ode Island IFICATION E STATE IS: LOCAL Act of 1966 (Public Law 89-665). 1 is been evaluated according to the DATE May 10, 1979 R DATE

1 14

Form No. 10-300a (Hev. 10-74)

UNITED STATES DEPARTMENT OF THE INTERIOR-NATIONAL PARK SERVICE

NATIONAL REGISTER OF HISTORIC PLACES INVENTORY -- NOMINATION FORM

CONTINUATION SHEET 26

ITEM NUMBER 10

PAGE 2

FOR NPS USE ONLY

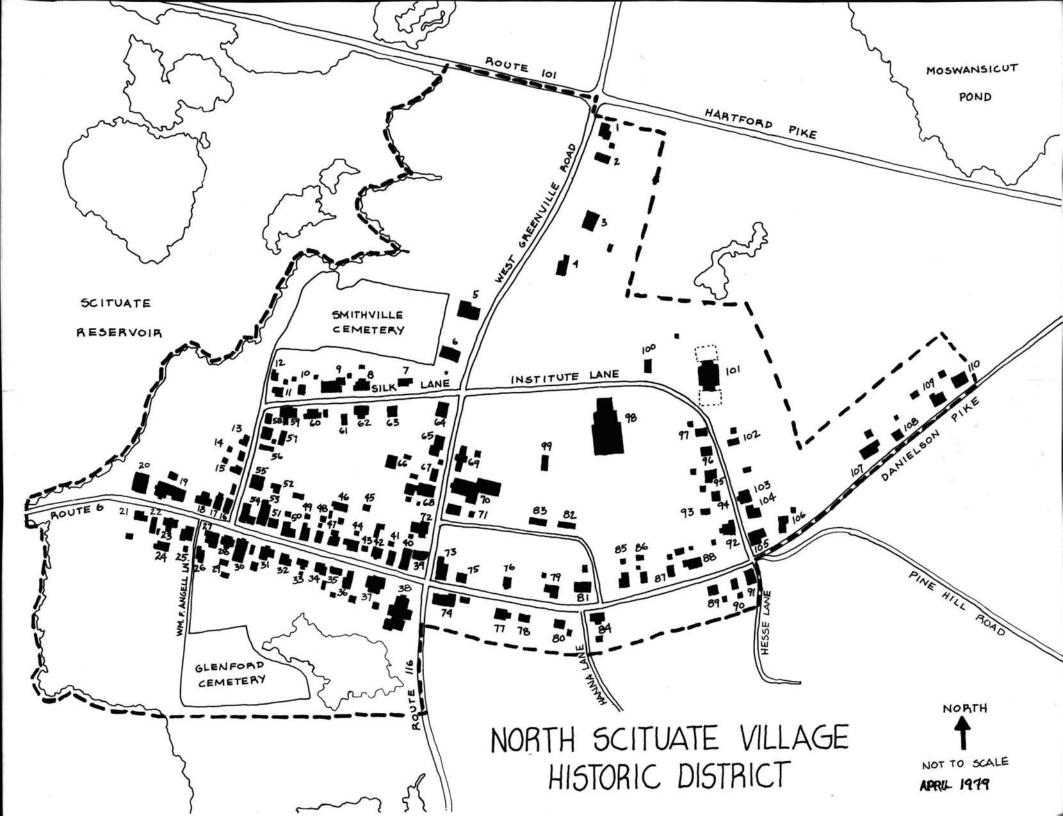
DATE ENTERED

RECEIVED

across to the east side of West Greenville Road, thence south along the edge of the road to the northwest corner of Plat 16, Lot 10. The line follows easterly the north bound of Lot 10, following in the same direction the south bounds of Plat 16, Lot 72

and Plat 16, Lot 9, a distance of $196\pm$; thence in the same line approximately 33 feet to meet the east bound of Plat 16, Lot 11; thence south along that bound to the southeastern corner of Lot 11. At that corner the boundary line turns east and then south, following the northern and eastern property lines of Plat 16, Lot 34, and then runs south along the eastern bounds of Plat 16, Lots 62, 35, and 36 to the northwest corner of Plat 16, Lot 7. From this point the district boundary runs east along the northern lot lines of Plat 16, Lots 7, 76, 77, and 6 to the northeast corner of Lot 6, thence north to the northwest corner of Plat 16, Lot 5. The boundary line follows the northern and eastern property lines of Lot 5 to Danielson Pike (U.S. Route 6) and then runs west along Danielson Pike to the junction of Hesse Lane.

At this junction, the district boundary turns south and then west along the eastern and southern bounds of Plat 39, Lot 10 and continues west along the southern edge of Plat 39, Lot 11. The boundary line follows the contours of Lot 11 which runs south 150', west 157', and then north 120' to a point in the southern boundary of Plat 39, Lot 12. Here, the district line turns and runs west and then north along the southern and western edges of Lot 12 to a point 20' south of Danielson Pike and continues west from this point along a line 20' south and parallel to the Pike to the northeast corner of Plat 39, Lot 20. Following the eastern and southern bounds of Lot 20, the boundary line runs south and then west to the southwest corner of Plat 39, Lot 21 on the west side of Hanna Lane. It proceeds west along the southern bounds of Plat 39, Lots 21 and 25 to West Greenville Road and then turns south running along the road to a point parallel to the southeastern corner of Glenford Cemetery. Running west from here, the district boundary runs in a straight line to the southeastern corner of Glenford Cemetery, along its southern boundary, and then continues west to the Scituate Reservoir. Turning north at the Reservoir's edge, the boundary line follows the natural contours of the water's edge to the Horseshoe Dam on Route 6.





Present Town Clerk's Office (map #19) Danielson Pike North Scituate Village Historic District Scituate, Rhode Island

414

Photographer: Pamela Aldrich June 1978 Negative: Rhode Island Historical Preservation Commission

View looking northwest, showing south facade.

Photo #1



Store (c. 1840) and house (c. 1780) (map #54) Danielson Pike at Silk Lane North Scituate Village Historic District Scituate, Rhode Island

254

Photographer: Pamela Aldrich June 1978 Negative: Rhode Island Historical Preservation Commission

View looking northeast, showing west and south facades.

Photo #2

語を伝えることで



Albert W. Harris Store / Present Masonic Temple (map # 30) Danielson Pike North Scituate Village Historic District Scituate, Rhode Island

Photographer: Pamela Aldrich June 1978 Negative: Rhode Island Historical Preservation Commission

View looking southwest.



Charles Chandler House (c. 1830, map #31) Danielson Pike North Scituate Village Historic District Scituate, Rhode Island

Photographer: Pamela Aldrich June 1978 Negative: Rhode Island Historical Preservation Commission

View looking southeast, showing Federal and Italianate sections of the house.



General view southeast along Danielson Pike North Scituate Village Historic District Scituate, Rhode Island

Photographer: Pamela Aldrich September 1978 Negative: Rhode Island Historical Preservation Commission

View showing, left to right, House (c. 1840, map #34), house (early nineteenth century, map # 33), and Advent Church (c. 1840, remodeled 1927, map #32).



George A. Atwood House (c. 1890, map #37) Danielson Pike North Scituate Village Historic District Scituate, Rhode Island

Photographer: Pamela Aldrich June 1978 Negative: Rhode Island Historical Preservation Commission

View looking southeast.

の目的です。



View south at the"Four Corners" from West Greenville Road North Scituate Village Historic District Scituate, Rhode Island

Photographer: Pamela Aldrich June 1978 Negative: Rhode Island Historical Preservation Commission

View showing the flank of William G. Smith House (c. 1825, map #73) and map #74 beyond.



House (c. 1870, map # 88) Danielson Pike North Scituate Village Historic District Scituate, Rhode Island

Photographer: Pamela Aldrich June 1978 Negative: Rhode Island Historical Preservation Commission

View looking northeast, showing typical porch and awnings.

Photo #8

诀



West side of West Greenville Road North Scituate Village Historic District Scituate, Rhode Island

11.

うちょう うちょうちょう ちょうちょう おうたいとう ひょうかい あいます

Photographer: Pamela Aldrich September 1978 Negative: Rhode Island Historical Preservation Commission

View looking north northwest, showing Harry W. Smith House and carriage house (c. 1910, map # 68) in foreground, Henry Smith House (c. 1840, map #67) in background.



East side of West Greenville Road North Scituate Village Historic District Scituate, Rhode Island

Photographer: Pamela Aldrich September 1978 Negative: Rhode Island Historical Preservation Commission

View looking south southeast showing Brush Greenhouses in foreground (map #69) and Free Will Baptist Church (map #70) beyond it.

Photo #10

11.1



Isaac Saunders House (c. 1825, map #65) West Greenville Road North Scituate Village Historic District Scituate, Rhode Island

Photographer: Pamela Aldrich June 1978 Negative: Rhode Island Historical Preservation Commission

Looking west, showing east facade and typical picket fence.



George H. Plympton House (c. 1928, map #63) Silk Lane North Scituate Village Historic District Scituate, Rhode Island

Photographer: Pamela Aldrich June 1978 Negative: Rhode Island Historical Preservation Commission


View looking southwest, showing north facade and east flank of typical bungalow.



John P. Smith House (c. 1834, map # 62) Silk Lane North Scituate Village Historic District Scituate, Rhode Island

Photographer: Pamela Aldrich June 1978 Negative: Rhode Island Historical Preservation Commission

View looking southwest, showing north facade and east flank.



Congregational Church (1831, map #6) West Greenville Road North Scituate Village Historic District Scituate, Rhode Island

Photographer: Pamela Aldrich June 1978 Negative: Rhode Island Historical Preservation Commission

View looking southwest, showing north and east facades.

Photo #14

5



Owen Soldiers Monument (1913, map #6A) West Greenville Road and Silk Lane North Scituate Village Historic District Scituate, Rhode Island

Photographer: Pamela Aldrich July 1978 Negative: Rhode Island Historical Preservation Commission

Looking west, showing east side of the monument.



North Scituate Academy / North Scituate Community House (c. 1826, map #5) West Greenville Road North Scituate Village Historic District Scituate, Rhode Island

Photographer: Pamela Aldrich July 1978 Negative: Rhode Island Historical Preservation Commission

View from the east southeast showing corner entry porch and belfry, edge of Smithville Cemetery in background.



Daniel A. Harris House (c. 1840, map #1) West Greenville Road North Scituate Village Historic District Scituate, Rhode Island

Photographer: Pamela Aldrich June 1978 Negative: Rhode Island Historical Preservation Commission

View looking southeast, showing north and west facades.

のないないないであるというないできた。これになっていたのであるというないであるというないであるというないです。

