National Register of Historic Places Registration Form

This form is for use in nominating or requesting determinations of eligibility for individual properties or districts. See instructions in *Guidelines* for Completing National Register Forms (National Register Bulletin 16). Complete each item by marking "x" in the appropriate box or by entering the requested information. If an item does not apply to the property being documented, enter "N/A" for "not applicable." For functions, styles, materials, and areas of significance, enter only the categories and subcategories listed in the instructions. For additional space use continuation sheets (Form 10-900a). Type all entries.

(i ditti io dodd), i ppo dii dittiinida.			
Name of Property			
historic name Chemical Build	ding, Fields Point Sewa	age Treat	ment Plant
	Building		
2. Location		· · · · · ·	
street & number Ernest Stree:	t (east end. at Fields	Point)	n/a not for publication
city, town Providence			n / a vicinity
	RI county Providence	code	007 zip code 02905
			M. M
3. Classification			***************************************
	Category of Property	Number of R	esources within Property
private [x building(s)	Contributing	Noncontributing
public-local	district	1	buildings
x public-State	site		sites
public-Federal	structure		structures
	object		objects
·		1	0 Total
Nome of related multiple property listings			
Name of related multiple property listing: Historic and Architectur	ral Resources of Prove		ontributing resources previously
idence. 1636-present (Se	ewage Treatment, 1895-1	IISTED IN THE F	National Register0
4. State/Federal Agency Certificati	on		
As the designated authority under the	National Historic Preservation Act of 1	966, as amend	led, I hereby certify that this
x nomination request for determine	nation of eligibility meets the document	ation standards	for registering properties in the
National Register of Historic Places ar	nd meets the procedural and profession	nat requiremen	ts set forth in 36 CFR Part 60.
In my opinion, the property x meets	does not meet the National Registe	er criteria. 🔲 S	See continuation sheet.
	•		
Signature of certifying official			Date
State or Federal agency and bureau			
In my opinion, the property L meets	does not meet the National Registe	er criteria. 🔲 S	ee continuation sheet.
Signature of commenting or other official			Date
State or Federal agency and bureau			
5. National Park Service Certification	on		
, hereby, certify that this property is:	-		
entered in the National Register.			
See continuation sheet.		, d	
determined eligible for the National	······································	7	•
Register. See continuation sheet.			
determined not eligible for the			<u> </u>
National Register.			
National Register.			
National Register.	·	,	
National Register.			
National Register. removed from the National Register.	Signature of the K	Conor	Date of Action

Historic Functions (enter categories from instructions)	Current Functions (enter categories from instructions)		
GOVERNMENT: Public Works	GOVERNMENT: Public Works		
7. Description Architectural Classification	Materials (enter categories from instructions)		
(enter categories from instructions)	congrata		
	toundation COILCIELE		
LATE VICTORIAN: Other: Industria1	foundation <u>concrete</u> walls <u>brick</u>		
	walls brick roof asphalt		

Describe present and historic physical appearance.

The Chemical Building (also known as the Blower Building) is located toward the western edge of the Field Point sewage treatment plant operated by the Narragansett Bay Commission in Providence. It is a 2 1/2 story structure with exterior dimensions of approximately 103' by 38'. Foundations and floorware of concrete, exterior walls are of red brick. The gable roof and its wooden monitor are clad with composition shingling.

The structure of the long north and south exterior walls consists of brick piers that rise to level of the corbelled cornice. On the interior, brick "knees" corbelled out from the tops of these piers support exposed wooden roof trusses. On the exterior, these piers divide each elevation into 9 symmetrically arranged vertical bays. The wall surfaces between piers are pierced by large window openings with bluestone sills. Those of the second story on both elevations have broad segmental arches and paired circular openings in each bay, originally fitted with 1/1 sash and"sidelights". On the north, this story is marked by three small segmental-arched openings in each bay, all of which have been filled in. Centered in the north elevation is a three-level gable-roofed projecting pavilion or "porch", with tall, round-arched entrance, corner pilasters, and corbelled cornice. On the west gable end, which features a corbelled cornice with partial returns, is a square, hipped-roofed brick unit of one room, above which is a large, filled-in window opening. The east gable end, which nearly abuts the adjacent incinerator building, retains a corbelled cornice, but its windows have been filled in.

The interior of the building is essentially one large room, open to the roof trusses, in which are located five air compressors or "blowers". A metal catwalk is located at second story level along the east and north walls.

The Chemical Building, completed in 1901, has experienced a variety of alterations. Ground story windows on the north side have been filled in. Several of the round-arched openings in the south elevation have been enlarged and either filled in or fitted with overhead roll doors. Windows in the east and west gable ends have been modified to contain large louvers. On the north side,

X See continuation sheet:

National Register of Historic Places Continuation Sheet

Castian		7	D	7.1
Section	number		Page	

the original grade level has been substantially lowered, thereby exposing several feet of the concrete foundation on this side.

The interior was originally divided into three levels: a concrete ground level, a second level with wood floor carried on cast-iron columns and steel I-beams, and a "loft" level, carried on the lower chord of the roof trusses, consisting of a wooden T-shaped catwalk that extended longitudinally (east to west), the "stem" being a short segment leading into the "porch" on the north side. The removal of these levels occurred in 1930-34, when the building's function was completely changed as a result of the conversion of Fields Point from the chemical precipitation to activated sludge process.

National Register of Historic Places Continuation Sheet

Section number 8 Page 8.1

a precipitate, carrying suspended and colloidal matter, which was settled out in tanks. Thus, the Chemical Building represented the first step in the process as used at Fields Point. Its functions were to receive and store the lime and ferrous sulfate, mix appropriate portions of each together, and, via drains, introduce the chemicals into the raw sewage entering an open "mixing channel" at the east end of the 88-inch main from the Ernest Street Pumping Station.

In the building, the ground floor, which included a tool room at the east end, was furnished with concrete mixing vats and steel mixing tanks, in the latter of which compressed air was used to reduce the chemicals to solution. The chemicals (prior to mixing) were stored on the second level in large wooden bins approximately 10 feet high.

The chemicals were brought in rail cars to the freight porch on the north side of the building. At the time, the grade level on this side was about 7 feet above that on the south: thus the chemicals could be wheeled directly from the cars into the building for immediate use. If they were not to be so used, the chemicals were hoisted through a trap door in the upper level of the porch (corresponding to the third level of the building proper) and deposited in the storage bins from the catwalk.

Eighty-six years after the Chemical Building was put into service, its original floor levels (despite removal of the upper levels) can still be identified, indicated by the pattern of fenestration, and the exterior design intent of the building remains readily appreciable. The freight porch also remains, with its tall round-arched unloading entry, and the (now blind) oculi that once illuminated its upper level. The wooden roof trusses also remain. The use of this material rather than steel (the latter was used in the nearby Sludge Press House, erected at the same time) appears to be directly related to the building's original use: wood was not subject to corrosion or other deterioration from the presence of the chemicals. The small unit at the west end of the building, originally called the "weir room", is believed to have been associated with the conduits or drains through which the mixed chemicals were introduced into the sewage.

National Register of Historic Places Continuation Sheet

Section number 10 Page 10.1

Verbal Boundary Description:

The boundaries conform to the exterior dimensions or footprint of the Chemical Building, with overall measurements of 115' x 44'.

Boundary Justification:

Due to the extensive renovation and new construction at Fields Point, both after 1935 and in process today, features adjacent to or in the vicinity of the Chemical Building which in the past could be associated with this resource and contribute to its significance have been completely removed or altered beyond reasonable recognition of their original character. While Fields Point continues to perform, in a broad sense, its historic function, the built environment in which the Chemical Building achieved significance no longer exists. Restriction of the boundary to the outer edges of the structure permits inclusion of all significant elements, and excludes no features which contribute to the importance of the resource.

CHEMICAL HOUSE

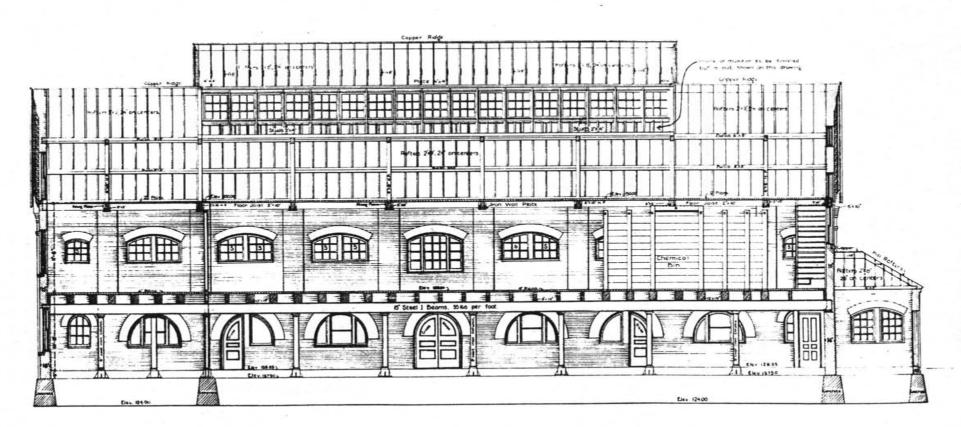
FOR

Sewage Disposal Plant

Fields Point, Providence R.I.

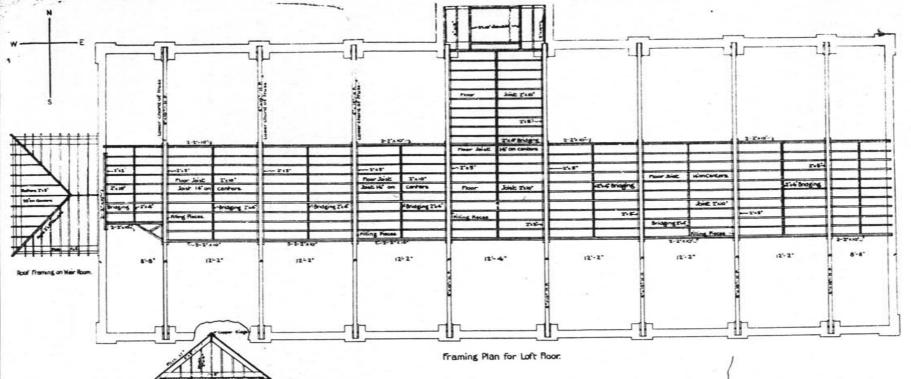
Scale & inch per fcot

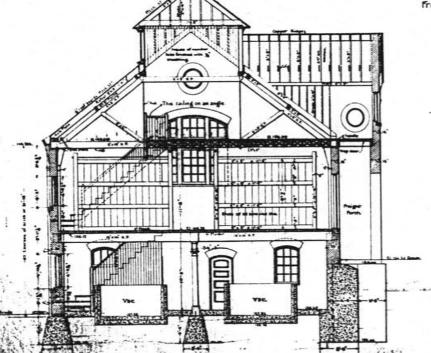
Olist. Chappe aging

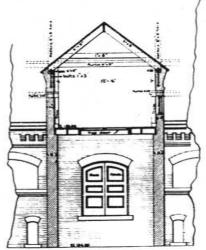


Longitudinal Sectional Elevation.

FP 140







Section thro Freight Porch.

CHEMICAL HOUSE

OR

Sewage Disposal Plant

at

Fields Point, Providence R.I.

Scale & inch per foot.

Otis 7. Chaple city Engine

PP 144

8. Statement of Significance	· · · · · · · · · · · · · · · · · · ·	
Certifying official has considered the significance of this property anationally sta	in relation to other properties: tewide X locally	
Applicable National Register Criteria 📈 A 🔲 B 🔲 C	D	
Criteria Considerations (Exceptions)	D E F G	
Areas of Significance (enter categories from instructions) Community Planning and Development	Period of Significance Significant 1900-1935 1900	
	Cultural Affiliation N/A	
Significant Person N/A	Architect/Builder Office of the City Engineer, Providence	


State significance of property, and justify criteria, criteria considerations, and areas and periods of significance noted above.

The Chemical Building at Fields Point is significant in the area of Community Planning and Development under Criterion A for its association with the historical development of sewage treatment facilities in Providence. It represents a property type associated with the historic context Historic and Architectural Resources of Providence, 1636-present (The Making of a Metropolis, 1865-1945; Public Works and Utilities: Sewage Treatment, 1895-1935). This property type consists of buildings and structures designed and built to function in the processing and treatment of sewage, constructed under city auspices between 1895 and 1935. The Chemical Building conforms to this property type definition, having been built in 1900-1901 as an integral component of Providence's then-new sewage treatment plant at Fields Point, which was put into service in April, 1901. The building's associational importance is two-fold: it is one of two remaining structures that date from the original construction of the facility, and it is the only one that can be directly associated with the chemical precipitation process that was used to treat sewage here from 1901 until the conversion of the plant to the activated sludge process in 1930-34. Although the original process was discontinued, and the building correspondingly remodeled for a new use, it retains (despite several detracting treatments to windows) much of its original exterior architectural character, as well as several features that specifically recall its original function. As such the Chemical Building retains a sufficient level of integrity, in terms of location, design, materials and workmanship to convey the association for which it is important.

As the name suggests, chemical precipitation was a process by which chemicals (in this case lime and ferrous sulfate) were added to raw sewage to facilitate deposition of solids by forming

X See continuation sheet

9. Major Bibliographical References	
•	
	· · · · · · · · · · · · · · · · · · ·
	ual Reports for 1899, 1900, 1901. on, Drawing Files, FP-139 through
FP-146; FP-382 through FP	
Hardenbergh, W.H. Sewerage and	Sewage Treatment (second edition).
International Textbook Co	
· ·	
	· · · · · · · · · · · · · · · · · · ·
· ·	
	See continuation sheet
Previous documentation on file (NPS):	
preliminary determination of individual listing (36 CFR 67)	Primary location of additional data:
has been requested	State historic preservation office y Other State agency
previously listed in the National Register previously determined eligible by the National Register	Federal agency
designated a National Historic Landmark	Local government
recorded by Historic American Buildings	University
Survey #	Other
recorded by Historic American Engineering	Specify repository:
Record #	<u> Narrangansett Bay Commission</u>
0. Geographical Data	
creage of property less than one acre	
JTM References	
11 9 3 0 1 3 8 0 4 6 2 9 5 2 0	B L L L L L L L L L L L L L L L L L L L
Zone Easting Northing	Zone Easting Northing
	See continuation sheet
e de la companya de l	See containation sneet
erbal Boundary Description	
	· · · · · · · · · · · · · · · · · · ·
	X See continuation sheet
	X 366 COMMINGATION SHOOT
oundary Justification	
	•
	¥ ,
	X See continuation sheet
	See Communion sheet
1. Form Prepared By	EX See Community Sheet
name/title Martha H. Bowers Architectura	l Historian
11. Form Prepared By name/title Martha H. Bowers, Architectura organization Louis Berger & Associates, In	1 Historian
name/title Martha H. Bowers, Architectura	l Historian



CHEMICAL (BLOWER) BUILDING, FIELDS POINT
PROVIDENCE, RI

PHOTO: MH BOWERS

JULY 1987


NEG. AT: LODIS BERGER & ASSOC, INC.

EAST ORANGE, NJ

DIEW: LODKING NORTHEAST



CHELLICAL (BLOWER) BUILDING, FELDS POINS, PRODIDENCE RI THOTO: M.H. BOWERS JULY 1987 DEG. AT: LOWIS BERGER & ASSOC, INC. EAST BRANGE, NJ VIEW: LOOKING SOUTHEAST



CHEMICAL (BLOWER) BUILDING, FIELDS POINT PROVIDENCE, RI PNOTO: M.H. BOWERS JULY 1987 NEG. AT: LOVIS BERGER & ASSOC, INC. EAST ORANGE, NJ

CATWALK ON SECOND LEVEL

#3

