Form 10-300 '(Rev. 6-72)

UNITED STATES DEPARTMENT OF THE INTERIOR NATIONAL PARK SERVICE

### NATIONAL REGISTER OF HISTORIC PLACES INVENTORY - NOMINATION FORM

Rhode Island

COUNTY

Providence

FOR NPS USE ONLY

1.	(Type all entries com				
فسننط	NAME Icommon:				
	Custom House Histo	oric District		•	•
	AND/OR HISTORIC:				
2.	LOCATION  ISTREET AND NUMBER:				<del> </del>
	See Con	tinuation Sheet			
	Providence		Edward Bea	ard - 2	
	Rhode Island	000 44	<u> </u>	rovidence	007
3.	CLASSIFICATION .			<del></del>	1
•	CATEGORY (Check One)	OWNERSHIP		· STATUS	TO THE PUBLIC
	☐ District ☐ Building ☐ Pub ☐ Site ☐ Structure ☐ Priv ☐ Object ☐ Both	rate In	pisition: Process ring Considered		Yes:  Restricted  Vorrestricted  No
•	PRESENT USE (Check One or More as A	ppropriate)			
•	☐ Agricultural ☐ Government ☐ Commercial ☐ Industrial ☐ Educational ☐ Military ☐ Entertainment ☐ Museum	Pork Private Re Religious Scientific		Trunsportation Other (Specity)	Comments
4.	OWNER OF PROPERTY			· · · · · · · · · · · · · · · · · · ·	
		s_multiple			
	STREET AND NUMBER:				
			STATE:		CODE
	CITY OR TOWN:				
(5.		N			
5.	LOCATION OF LEGAL DESCRIPTIO	/N			
5.	LOCATION OF LEGAL DESCRIPTION COURTHOUSE, REGISTRY OF DEEDS. I	ETC:			
5.	LOCATION OF LEGAL DESCRIPTION OF DEEDS, INCOME Providence City STREET AND NUMBER:	ty Hall			
5.	LOCATION OF LEGAL DESCRIPTION OF DEEDS, INCOME Providence City STREET AND NUMBER:	ETC:			CODE
5.	LOCATION OF LEGAL DESCRIPTION OF LEGAL DESCRIPTION OF DEEDS. IT PROVIDENCE CITY OF DEEDS. IT PROVIDENCE CITY OF DEEDS. IT PROVIDENCE AND NUMBER:	ty Hall	ts STATE:	ode Island	
<b>.</b>	LOCATION OF LEGAL DESCRIPTION OF LEGAL DESCRIPTION OF LEGAL DESCRIPTION OF DEEDS. IT PROVIDENCE CITY OF TOWN:  Providence and Washington of Legal Description of Management of Legal Description of Le	ty Hall ashington Stree	ts STATE:	ode Island	CODE
<b>.</b>	LOCATION OF LEGAL DESCRIPTION OF LEGAL DESCRIPTION OF LEGAL DESCRIPTION OF DEEDS. IT IS THE PROVIDENCE OF STREET AND NUMBER:  DOTTANCE and Was CITY OF TOWN:  Providence  REPRESENTATION IN EXISTING SURTIFIE OF SURVEY:	ty Hall ashington Stree	ts STATE Rh		COCE 44
	LOCATION OF LEGAL DESCRIPTION COURTHOUSE, REGISTRY OF DEEDS, IN PROVIDENCE CITY OF TOWN:  Providence and Water Court of Town:  Providence  REPRESENTATION IN EXISTING SUITILE OF SURVEY:  Interface - Riode Island	ty Hall ashington Stree RVEYS	ts STATE Rh	onmission Sur	COCE 44
	LOCATION OF LEGAL DESCRIPTION COURTHOUSE, REGISTRY OF DEEDS, IN PROVIDENCE CITY OF TOWN:  DORRANCE AND NUMBER:  DORRANCE AND WAS CITY OF TOWN:  Providence  REPRESENTATION IN EXISTING SURTILE OF SURVEY:  Interface - Rhode Island DATE OF SURVEY: In progress DEPOSITORY FOR SURVEY RECONDS:	ty Hall  ashington Stree  RVEYS  d Historical Pr  s	ts STATE Rh  eservation C ral (2) State	Onmission Sur □ County □	code: 44 vey
	LOCATION OF LEGAL DESCRIPTION COURTHOUSE, REGISTRY OF DEEDS, IN PROVIDENCE CITY OF TOWN:  DOTTANCE and Was CITY OF TOWN:  Providence  REPRESENTATION IN EXISTING SURVEY:  Interface - Rhode Island DATE OF SURVEY:  DEPOSITORY FOR SURVEY RECORDS:  Rhode Island	ty Hall  ashington Stree  RVEYS  d Historical Pr	ts STATE Rh  eservation C ral (2) State	Onmission Sur □ County □	code: 44 vey
,	LOCATION OF LEGAL DESCRIPTION COURTHOUSE, REGISTRY OF DEEDS, IN PROVIDENCE CITY OF TOWN:  DORRANCE AND NUMBER:  Providence  REPRESENTATION IN EXISTING SURTIFIED OF SURVEY:  Interface - Rhode Island DATE OF SURVEY: In progress DEPOSITORY FOR SURVEY RECONDS:  Rhode Island STREET AND NUMBER:	ty Hall  ashington Stree  RVEYS  d Historical Pr  s	ts STATE Rh  eservation C ral (2) State	Onmission Sur □ County □	code: 44 vey
• • • • • • • • • • • • • • • • • • •	LOCATION OF LEGAL DESCRIPTION COURTHOUSE, REGISTRY OF DEEDS, IN PROVIDENCE CITY OF TOWN:  DOTTANCE and Was CITY OF TOWN:  Providence  REPRESENTATION IN EXISTING SURVEY:  Interface - Rhode Island DATE OF SURVEY:  DEPOSITORY FOR SURVEY RECORDS:  Rhode Island	ty Hall  ashington Stree  RVEYS  d Historical Pr  s	ts STATE Rh eservation Cral (2 State reservation	Onmission Sur □ County □	code: 44 vey

7. DESCRIPTION					<u></u>		
	. [			(Check One)			
	Excellent	Good	Foir	Deteriorated	Ruins	Ünexposed	٠
CONDITION		(Check O	ne)		(Che	rck One)	
	☑ Alte	red (	Unaltered	ŀ	Moved	Original Site	
	4						

Eight compactly-grouped late nineteenth and early twentieth century office buildings along Weybosset and Custom House Streets in downtown Providence form the nucleus of the Custom House Historic District.

The Custom House (#1 on the site plan) designed by Ammi B. Young and erected in 1857, a severe grey granite Renaissance Revival style structure, is the focal point of this core area. It is already on the National Register. The bounds of the district encompass eight buildings and six parking areas adjacent to the core area, protecting that core area and bringing within the district several noteworthy buildings (see site plan). Thus, the Custom House Historic District incorporates the city's most famous commercial building, the Greek Revival style Arcade of 1828 (#2, and also on the Register).

Due to the irregular street pattern of the area, the arrangement of the buildings within the proposed district is exciting. They form terminal elements at the end of narrow side streets and are brought into ever-changing view as one walks along the curving east end of Weybosset Street. The Turks Head Building (#9) functions as both a terminal and transitional element -- closing a Vista and, by its curving face, directing the eye around to new vistas down two principal thoroughfares.

· With the exception of the Arcade, the Bank of North America Building (#3), built about 1855, is the oldest building in the proposed district. It is a narrow four story brownstone-faced brick structure designed by Thomas Tefft, an important local architect. The facade, articulated in the manner of a Florentine Renaissance palace, originally had a heavily rusticated first story which contrasted with the smooth upper stories and gave the building desirable mass at the base. the ground floor, belt courses at the level of the window sills punctuate the smooth surfaces; quoined corners and a heavy, modillioned cornice above a frieze containing the legend "Bank of North America" provide further contrast and interest. The ground floor was remodelled in 1906 by Frederick Field when the present iron columns and large plate glass windows were installed. The three upper stories, although intact, are now obscured by fire escapes and the brownstone has been painted a buff color. Despite these alterations, the Bank of North America. Building is still an imposing structure.

The Blackstone Block (#4), a brick four story office building built c.1861, is the work of James C. Bucklin, a Providence builder-architect. Handled in a vernacular version of the Renaissance Revival style, the design may have been based on a drawing by Tefft with whom Bucklin was closely associated. Brownstone belt courses and rusticated window caps trim the facade. The cornice, lighter than that of the Bank of North America, has simple brackets instead of the classical modillions of the earlier building. The multi-paned windows of the ground floor, though not original, produce an effect sufficiently dense visually to avoid the awkward bareness of the Bank's remodelled store front.

SIGNIFICANCE	•		
PERIOD (Check One or More a	s Appropriate)		,
☐ Pre-Columbian!	16th Century	18th Century	🔀 20th Century 🕟
☐ 15th Century	17th Century	[8] 19th Century	
SPECIFIC DATEIS) (If Applica	ible and Known)		
AREAS OF SIGNIFICANCE (C	heck One or More as Appropri	late)	•
Abor iginal	☐ Education	. Dolitical	Urban Planning
Prehistoric	Engineering	Religion/Phi-	Other (Specify)
Historic	Industry	losophy	Social History
☐ Agriculture	Invention	Science	
	Landscape	Sculpture	
Art .	Architecture	Social/Human-	
	- Literature	itarian	·
Communications	Military	☐ Theater	
· Conservation	. Music	Transportation	

STATEMENT OF SIGNIFICANCE

The Custom House Historic District gives witness to important aspects of the economic, architectural and social history of Providence in the late nineteenth and early twentieth centuries.

By the era of the American Revolution, Providence was becoming the economic hub of Rhode Island. In the late eighteenth century Rhode Island prosperity was based on maritime commerce. In the nineteenth century, when industrialism replaced trade as the principal economic activity, the port of Providence remained an important transportation center through which raw materials were brought into Rhode Island and manufactured goods taken to out of state markets. The Providence Custom House symbolizes this aspect of Providence history. Although Rhode Island's nineteenth century industrial activity was distributed across the countryside, taking advantage of rural water power sites, industries were also located in the city and control of rural industrial activity was centered here too -- through direct ownership and by reliance on Providence banks, insurance companies, cotton and wool brokers, mill supply houses, law firms, and the like. Since the latter half of the nineteenth century the Custom House Historic District and adjacent sections of downtown Providence have housed the state's major financial institutions, insurance companies, law offices, real estate brokers and "intown" offices of outlying mills.

The architecture of these buildings is closely related to economic history in several ways. For example, increased land costs in the downtown area promoted construction of taller buildings. Technological advances like the introduction of the passenger elevator and steel frame construction made greatly increased building heights feasible. The prosperity of Providence firms and individual entrepeneurs permitted them to indulge in construction of the impressive facade architecture these buildings exemplify. With the exception of the Blackstone Block, the buildings forming the nucleus of the Customs House Historic District are representative of the most sophisticated efforts of local architects and are characteristic of work by well known Boston and New York firms. They illustrate the transformation from the severe Renaissance Revival style of the 1850's, through the exuberant High Victorian Gothic, to the classicism which typified large office buildings

### UNITED STATES DEPARTMENT OF THE INTERIOR NATIONAL PARK SERVICE

# NATIONAL REGISTER OF HISTORIC PLACES INVENTORY - NOMINATION FORM

STATE					
	Rhode	Isla	n d		
COUNTY					
	Provid	lence			
FOR NPS USE ONLY					
EN	TRY NUMBE	R	DATE		

(Continuation Sheet) - 1

(Number all entries)

#### 2. Location

The bounds of the district are as follows: Starting at the intersection of Pine and Peck Streets, the boundary follows the midline of Peck Street to Weybosset Street and, crossing Weybosset Street, it follows the north-west lot line of 75 Weybosset Street and then that of the Arcade to Westminster Street; there the boundary turns north along the midline of Westminster Street to Exchange Street where it runs east along the midline of Exchange to Dyer Street; the boundary continues down Dyer Street to its intersection with Pine Street, and follows the midline of Pine Street to the starting point.

#### 7. Description

The Equitable Building built in 1872 is one of the first examples in Providence of the use of cast iron. The building is attributed to William R. Walker, a local architect of considerable stature. The cast iron facade was manufactured by the Builder's Iron Foundry of Providence. Set at the corner of Weybosset and Custom House Streets, the building's two principal  $4\frac{1}{2}$  story elevations are joined by an angled corner bay set diagonally to the mass of the structure and calculated to present a facade which is viewed frontally as one moves west along Weybosset Street. The basement and first story levels are articulated by engaged columns with foliated capitals set on high pedestals. Large plate glass windows fill the interstices. The upper stories of the facades are composed of double windows embellished with engaged colonnettes and a series of moulded and flat surfaces receding to the plane of the sash. Above each window a tympanum contains trefoil panels. Bold foliated bosses are affixed to the pilasters between the windows. This layered articulation is both highly plastic and light, due to the large window surfaces allowed by the use of cast iron. Until recently the Equitable Building's ornamental facades have been subdued by an overall coat of grey paint. Now it is being repainted in brilliant and contrasting hues.

The Wilcox Building (#6), designed by Edwin O. Howland, dates from 1875. It is one of the city's first office buildings in the polychromatic High Victorian Gothic style. This L-shaped structure, built around the Equitable Building, has facades on Weybosset and Custom House Streets. The brick facades are trimmed with stone and their regular fenestration serves as a pattern from which a complex decorative scheme is elaborated. The ground floor of the Weybosset Street elevation is arcaded; the voussoirs of its segmental arches are alternate blocks of pudding stone and grey granite. The capitals of the piers and polished granite columns are richly carved with foliage, flowers and birds. More abstract motifs embellish the stone belt courses and fancifully shaped window caps of the upper stories. The Weybosset Street facade is accented by a slight projection of the two right hand window bays, terminated by a fake gable

## UNITED STATES DEPARTMENT OF THE INTERIOR NATIONAL PARK SERVICE

# NATIONAL REGISTER OF HISTORIC PLACES INVENTORY - NOMINATION FORM

STATE	Rhode	Isla	nd			
COUNTY	Provid	dence				
	FOR NPS USE ONLY					
E	NTRY NUN	ABER	, T	DATE		

(Continuation Sheet) - 2

(Number all entries)

#### 7. Description (continued)

rising above the otherwise flat roofline. "The Wilcox Building" is inscribed above the third story windows of this tower-like projection.

For the Custom House Street elevation a less riotous decorative scheme is carried out in tesselated brickwork, and carved stone trim. Here the store fronts are cast iron, and are well preserved. The legend "The Wilcox Building" also appears on this facade.

32 Custom House Street (#7), a second building erected in 1875, is now known as the Real Estate Title Insurance Building. It too is a stone trimmed brick building in the High Victorian Gothic style. Its ornamentation is more architectonic than that of the Wilcox Building, relying upon constrasts of material, texture, and color to create a strongly accented, but well integrated facade. The bronze ground floor elevation, constructed in the early twentieth century, is also well designed. Framed by a massive rope moulding, its multi-paned double windows form a visually effective base for the masonry wall above.

The Banigan Building built in 1896 (#8, subsequently known as the Grosvenor and now as the AMICA Building) institutes a new scale and technology in Providence commercial buildings. Ten and a half stories high, it is the first tall building in the city, and is of fireproof steel frame construction. Designed by Winslow and Bigelow of Boston, the quality of its granite exterior walls attests to the craftsmanship of the contractor, Norcross Brothers, and demonstrates a return to classical precedent and Renaissance models for inspiration. The half story basement is treated as a foundation, the wall plane slightly projected and capped with a moulded watertable. The first and second stories are rusticated. The smooth surface of the walls above the second story is enlivened by moulded belt courses between the sixth and seventh and the ninth and tenth stories. A massive overhanging copper Florentine cornice completes the exterior. Like the other decorative accents, it contributes to the Banigan Building's marked horizontality.

Last of the buildings erected in the core area of the Custom House Historic District is thesewenteen story Turks Head Building (#9) dating from 1913. Howells and Stokes of New York were responsible for its design. The granite trimmed white brick exterior employs the classical column approach -- base, shaft, capital -- to solve the problem of articulating the exterior of a tall office building. The lower three floors -- the "base" -- form a colossal blind arcade with engaged polished granite columns surmounted by a wide frieze. The fourth through twelfth stories constitute the "shaft" element -- its verticality emphasized by tall recessed windows. The shorter windows of the thirteenth story, linked by paneled interspaces, and the modillioned cornice serve as the "capital."

### UNITED STATES DEPARTMENT OF THE INTERIOR NATIONAL PARK SERVICE

# NATIONAL REGISTER OF HISTORIC PLACES INVENTORY - NOMINATION FORM

(Continuation Sheet) - 3

STATE		9 .	
	Rhode	Island	
COUNTY			,
	Provid	dence	,
	FOR NPS L	JSE ONLY	
, EN.	TRY NUMBE	R,	DATE
•		,	

(Number all entries)

#### Description (continued)

Called the Turks Head Building for a colonial structure so-named once on this site, the name is commemorated by a grotesque "turk's head" in high relief in the frieze on the rounded end of the building.

The district includes two other late nineteenth century office buildings outside the core area: 75 Weybosset Street (#10, c.1865) and the Hall Building (#11, 1876). 75 Weybosset Street is a small three story brick building, but three window bays wide, faced with an unusually ornate pudding stone facade of vaguely Jacobean inspiration. The five story brick Hall Building is less pretentious. Ornamental treatment is restricted to continuous bands of brownstone (now painted white) formed by the window lintels. Both buildings have obtrusive modern store fronts. Completing the building inventory of the district are five twentieth century buildings. Three of these are stone-trimmed brick neo-Federal structures: The Providence National Bank Building (#12, 1929/1950, now the Industrial National Bank Trust Department) designed by Howe and Church of Providence; the "Old Colony House" (#13, 1927, headquarters of the Old Colony Cooperative Bank) designed by Thomas H. James of Boston; and 61 Weybosset Street (#14, c.1945). At 102 Westminster Street is the Mee Hong Restaurant (#15) with two story "art deco" facade and beside it, at 110 Westminster Street, an office of the First Federal Savings and Loan Association (#16) with an all glass facade characteristic of the 1960's...

Buildings in the Customs House Historic District are in good to excellent condition, with the exception of the Wilcox Building, the interior of which was seriously damaged by fire in January, 1975. Apart from some altered store fronts, the buildings are otherwise well preserved. All function essentially in the capacity for which they were intended.

### 8. Significance (continued)

of the late 1890's and early years of the twentieth century. Together they are the best integrated and best preserved assemblage of office buildings in the state.

Functionally and visually these buildings manifest Providence's role as the "metropolis" of Rhode Island. The sort of business activity they house, their compact siting and scale, and their expensive exterior articulation constitute the quintessential "big city" image. Indeed, though never so tall as office buildings in New York or sections of Boston, structures here produce the same looming, canyon-like spacial effects.

Less obvious, but quite as significant, are phenomena of late nineteenth century social history which these buildings reflect. The Wilcox Building is a product of that admixture of egotism and community pride

## UNITED STATES DEPARTMENT OF THE INTERIOR NATIONAL PARK SERVICE

# NATIONAL REGISTER OF HISTORIC PLACES INVENTORY - NOMINATION FORM

(Continuation Sheet) - 4

STATE	Rhode Islan	d
COUNTY	Providence	
<del></del>	FOR NPS USE ONL	Υ
EN	TRY NUMBER	DATE
		1

(Number all entries)

### 8. Significance (continued)

prevalent in the "Age of Progress." Dutee Wilcox came to Providence from Massachusetts in 1850. He was sixteen, and set to work as a jeweler's apprentice. Nine years later he invented an improved shirt stud and, with a partner, established a company to manufacture it. The firm soon did an annual business in excess of \$100,000. Eventually Wilcox was sole owner of the business. He became a man of affairs in Providence, serving as a director of the Board of Trade and various banks, a member of the school committee, alderman, and a promoter of the YMCA. The business block he built, blazoned as it was with the Wilcox name, was glowingly described in a biography written in 1881:

In 1875 Mr. Wilcox erected one of the most magnificent and costly business buildings in Rhode Island... It is a building of which the citizens of Providence may justly feel proud, and fittingly represents the character, talents, and tastes of the owner, and indicates the public spirit and liberality of one who has chosen in this manner to exhibit his deep interest in all that may improve and adorn his adopted city.

The Horatio Alger syndrome as a common late nineteenth century social phenomenon is more dramatically portrayed in the history of the man who built what was Rhode Island's largest office building: Joseph Banigan. Born in Ireland, his family came to the United States during the great migration of 1847. At the age of nine Banigan had a job in a Providence screw and hinge factory. Later he was apprenticed in the jewelry industry and as a jorneyman, invented a machine for the production of "cork screw gold" used extensively in the manufacture of coral jewelry. Banigan established himself in the infant rubber goods industry, and in 1867 he organized the Woonsocket Rubber Company which became the world's largest manufacturer of rubber shoes and boots. In the 1890's much of the rubber goods industry was organized into a combine and Joseph Banigan, whose holdings were valued at \$4,200,000, became its first president and general manager, serving from 1893 to 1896. In the latter year he withdrew from the company, sold his holdings, and built the Banigan Building.

Joseph Banigan played the role of the beneficent tycoon to the full, giving liberal donations to churches and libraries and building homes for single working girls. He received recognition for his charitable activities from Pope Leo XIII: the Banigan family became accepted in Providence society. In short, Joseph Banigan, the poor immigrant boy, by dint of hard work and considerable talent, became a success. The Banigan Building symbolizes that success and stands as a monument to Joseph Banigan's rise from obscure poverty to wealth and social prominence.

### UNITED STATES DEPARTMENT OF THE INTERIOR

# NATIONAL REGISTER OF HISTORIC PLACES INVENTORY - NOMINATION FORM

STATE	Rhode	Island	1.				
COUNTY	Providence						
	FOR NPS USE ONLY						
EN	TRY NUMBE	:R	DATE				

(Continuation Sheet) - 5

(Number all entries)

- 9. Major Bibliographical References
- 6. American Architect and Building News, Vol 1, p. 359, November 4, 1876.
- 7. Providence Journal, July 1, 1876.
- 10. Geographical Data

Α	19	299740	4632900
В	19	299950	4632900
С	19	299950	4632710
D	19	299730	4632720

9.	MAJOR	BIBLIOGRAPHICAL RE	FERENCES	a			,			
	1. Bayles, Richard M.: History of Providence County (W.W. Preston & Co., New York, 1891), Vol. I, pp. 682-684.									
	2. Th	ne Biographical ( Providence Nation	yclopedia c	of Rep	re	sentati				
	3. Ca	dy, John H.: Th	ne Civic and	l Arch	i t	ectural				<u>e</u>
	(Akerman Standard Press, Providence 1957) 4. Grossman, Elizabeth G.: The Victorian Commercial Architecture of Down-									
		own Providence. nomson's Illustra	•				· .		· ·	73.
	_		• •	•			e Continua	•		5)
10	GEOGI	RAPHICAL DATA	. Pagaran		3.1					
		LATITUDE AND LONGITU		ERTY	O R		TITUDE AND LON- ING THE LENTER OF LESS TH	POI	N. OF A PHOPE	
	CORNER	LATITUDE	LONGITUD			LA	TITUDE	_	LONGITUDI	E .
		Degrees Minutes Seconds	Degrees Minutes :	Seconds	İ	Degrees	Minutes Seconds	De	grees Minutes	Seconds
	NW NE		SEE . CONTI	NUAT	ıd	N SHEE	т 5			
	SE		ь ,	-						
	sw	0 .		·•				<u> </u>		· · ·
		MATE ACREAGE OF NON			24		TE OR COUNTY BE	JUNI	DARIES	<del></del>
	STATE:	STATES AND COUNTIES	FOR PROPERTIE	CODE	1	COUNTY				CODE
		÷			1					
	STATE:			CODE	7	COUNTY				CODE
	STATE:			CODE	7	COUNTY: .		· · · ·		CODE
	_		· · · · · · · · · · · · · · · · · · ·	CODE	ļ.,	COUNTY				CODE
	STATE:		-	CODE	┨`	COOMITY				
li i	FORM.	PREPARED BY								
100		D TITLE:		_						•
			hase, Surve	y Cooi	r d	inator	· · · · · · · · · · · · · · · · · · ·	<u>-</u> -	DATE	<del></del>
	ORGANIZ		d Historica	l' Pres	se	rvation	Commission		Janua <b>ry,</b> 1	975
ļ	STREET	AND NUMBER:								
ĺ			er Street	•	-		•	•		
	CITY OR				5	TATE				CODE
!	*.	Providence				· · · · · · · · · · · · · · · · · · ·	ode Island			44
12	STATE	LIAISON OFFICER C	RTIFICATION			NATIONAL REGISTER VERIFICATION				
	As the	designated State Liais	on Officer for the	Na-			• • •			
		Historic Preservation A				=	ertify that this p	rope	rty is included	in the
	89-665	), I hereby nominate this	s property for inc	lusion	National Register.					
		National Register and c			Ì	•				
	evaluated according to the criteria and procedures set								<del>.</del>	
	forth by the National Park Service. The recommended level of significance of this nomination is:				Director, Office of Archeology and Historic Preservation				ation	
-	National State X Local					,				ż
					l	Date				
	i i		•			Date:	·			_ <del></del> ′
	Name	<u> </u>				ATTEST:				* .
						•				i
	Title		<u> </u>	<u> </u>	H.					,
	<b>\</b>					<del></del>	Keeper of The	Vati	onal Register	
	_		•			Date	•			
	Date_	<u></u>	. <u> </u>	<u> </u>	Ĭ	Date				<del></del>

DESCRIPTION						
· ·	Ì			(Check One)		
	Excellent	G Cood	☐ Foir	Deteriorated	Ruins	Unexposed
CONDITION		(Check Or	re)		, (Che	ck One)
		ed	Unaltered	i '		Original Site
DESCRIBE THE OF		(11 fine				

Eight compactly-grouped late nineteenth and early twentieth century office buildings along Weybosset and Custom House Streets in downtown Providence form the nucleus of the Custom House Historic District.

The Custom House (#1 on the site plan) designed by Ammi B. Young and erected in 1857, a severe grey granite Renaissance Revival style structure, is the focal point of this core area. It is already on the National Register. The bounds of the district encompass eight buildings and six parking areas adjacent to the core area, protecting that core area and bringing within the district several noteworthy buildings (see site plan). Thus, the Custom House Historic District incorporates the city's most famous commercial building, the Greek Revival style Arcade of 1828 (#2, and also on the Register).

Due to the irregular street pattern of the area, the arrangement of the buildings within the proposed district is exciting. They form terminal elements at the end of narrow side streets and are brought into ever-changing view as one walks along the curving east end of Weybosset Street. The Turks Head Building (#9) functions as both a terminal and transitional element -- closing a Vista and, by its curving face, directing the eye around to new vistas down two principal thoroughfares.

With the exception of the Arcade, the Bank of North America Building (#3), built about 1855, is the oldest building in the proposed district. It is a narrow four story brownstone-faced brick structure designed by Thomas Tefft, an important local architect. The facade, articulated in the manner of a Florentine Renaissance palace, originally had a heavily rusticated first story which contrasted with the smooth upper stories and gave the building desirable mass at the base. the ground floor, belt courses at the level of the window sills punctuate the smooth surfaces; quoined corners and a heavy, modillioned cornice above a frieze containing the legend "Bank of North America" provide further contrast and interest. The ground floor was remodelled in 1906 by Frederick Field when the present iron columns and large plate glass windows were installed. The three upper stories, although intact, are now obscured by fire, escapes and the brownstone has been painted a buff color. Despite these alterations, the Bank of North America Building is still an imposing structure.

The Blackstone Block (#4), a brick four story office building built c.1861, is the work of James C. Bucklin, a Providence builder-architect. Handled in a vernacular version of the Renaissance Revival style, the design may have been based on a drawing by Tefft with whom Bucklin was closely associated. Brownstone belt courses and rusticated window caps trim the facade. The cornice, lighter than that of the Bank of North America, has simple brackets instead of the classical modillions of the earlier building. The multi-paned windows of the ground floor, though not original, produce an effect sufficiently dense visually to avoid the awkward bareness of the Bank's remodelled store front.

## UNITED STATES DEPARTMENT OF THE INTERIOR NATIONAL PARK SERVICE

# NATIONAL REGISTER OF HISTORIC PLACES INVENTORY - NOMINATION FORM

STATE				
	Rhode	Isla	nd	
COUNTY				
	Provid	lence		
FOR NPS USE ONLY				
EN	DATE			

(Continuation Sheet) - 1

(Number all entries)

#### 2. Location

The bounds of the district are as follows: Starting at the intersection of Pine and Peck Streets, the boundary follows the midline of Peck Street to Weybosset Street and, crossing Weybosset Street, it follows the north-west lot line of 75 Weybosset Street and then that of the Arcade to Westminster Street; there the boundary turns north along the midline of Westminster Street to Exchange Street where it runs east along the midline of Exchange to Dyer Street; the boundary continues down Dyer Street to its intersection with Pine Street, and follows the midline of Pine Street to the starting point.

#### 7. Description

The Equitable Building built in 1872 is one of the first examples in Providence of the use of cast iron. The building is attributed to William R. Walker, a local architect of considerable stature. The cast iron facade was manufactured by the Builder's Iron Foundry of Providence. Set at the corner of Weybosset and Custom House Streets, the building's two principal  $4\frac{1}{2}$  story elevations are joined by an angled corner bay set diagonally to the mass of the structure and calculated to present a facade which is viewed frontally as one moves west along Weybosset Street. The basement and first story levels are articulated by engaged columns with foliated capitals set on high pedestals. Large plate glass windows fill the interstices. The upper stories of the facades are composed of double windows embellished with engaged colonnettes and a series of moulded and flat surfaces receding to the plane of the sash. Above each window a tympanum contains trefoil panels. Bold foliated bosses are affixed to the pilasters between the windows. This layered articulation is both highly plastic and light, due to the large window surfaces allowed by the use of cast iron. Until recently the Equitable Building's ornamental facades have been subdued by an overall coat of grey paint. Now it is being repainted in brilliant and contrasting hues.

The Wilcox Building (#6), designed by Edwin O. Howland, dates from 1875. It is one of the city's first office buildings in the polychromatic High Victorian Gothic style. This L-shaped structure, built around the Equitable Building, has facades on Weybosset and Custom House Streets. The brick facades are trimmed with stone and their regular fenestration serves as a pattern from which a complex decorative scheme is elaborated. The ground floor of the Weybosset Street elevation is arcaded; the voussoirs of its segmental arches are alternate blocks of pudding stone and grey granite. The capitals of the piers and polished granite columns are richly carved with foliage, flowers and birds. More abstract motifs embellish the stone belt courses and fancifully shaped window caps of the upper stories. The Weybosset Street facade is accented by a slight projection of the two right hand window bays, terminated by a fake gable

#### UNITED STATES DEPARTMENT OF THE INTERIOR NATIONAL PARK SERVICE

### NATIONAL REGISTER OF HISTORIC PLACES INVENTORY - NOMINATION FORM

COUNTY Providence FOR NPS USE ONLY ENTRY NUMBER DATE

STATE

Rhode Island

(Continuation Sheet) - 2

(Number all entries)

#### Description (continued)

rising above the otherwise flat roofline. "The Wilcox Building" is inscribed above the third story windows of this tower-like projection.

For the Custom House Street elevation a less riotous decorative scheme is carried out in tesselated brickwork, and carved stone trim. Here the store fronts are cast iron, and are well preserved. The legend "The Wilcox Building" also appears on this facade.

32 Custom House Street (#7), a second building erected in 1875, is now known as the Real Estate Title Insurance Building. It too is a stone trimmed brick building in the High Victorian Gothic style. Its ornamentation is more architectonic than that of the Wilcox Building, relying upon constrasts of material, texture, and color to create a strongly accented, but well integrated facade. The bronze ground floor elevation, constructed in the early twentieth century, is also well designed. Framed by a massive rope moulding, its multi-paned double windows form a visually effective base for the masonry wall above.

The Banigan Building built in 1896 (#8, subsequently known as the Grosvenor and now as the AMICA Building) institutes a new scale and technology in Providence commercial buildings. Ten and a half stories high, it is the first tall building in the city, and is of fireproof steel frame construction. Designed by Winslow and Bigelow of Boston, the quality of its granite exterior walls attests to the craftsmanship of the contractor. Norcross Brothers, and demonstrates a return to classical precedent and Renaissance models for inspiration. The half story basement is treated as a foundation, the wall plane slightly projected and capped with a moulded watertable. The first and second stories are rusticated. The smooth surface of the walls above the second story is enlivened by moulded belt courses between the sixth and seventh and the ninth and tenth stories. A massive overhanging copper Florentine cornice completes the exterior. Like the other decorative accents, it contributes to the Banigan Building's marked horizontality.

Last of the buildings erected in the core area of the Custom. House Historic District is thesewenteen story Turks Head Building (#9) dating from 1913. Howells and Stokes of New York were responsible for its design. The granite trimmed white brick exterior employs the classical column approach -- base, shaft, capital -- to solve the problem of articulating the exterior of a tall office building. The lower three floors -- the "base" -- form a colossal blind arcade with engaged polished granite columns surmounted by a wide frieze. The fourth through twelfth stories constitute the "shaft" element -- its verticality emphasized by tall recessed windows. The shorter windows of the thirteenth story, linked by paneled interspaces, and the modillioned cornice serve as the "capital."

### UNITED STATES DEPARTMENT OF THE INTERIOR NATIONAL PARK SERVICE

# NATIONAL REGISTER OF HISTORIC PLACES INVENTORY - NOMINATION FORM

(Continuation Sheet) - 3

<del> </del>			·
STATE			
Rho	ode	ls:	land
COUNTY			<del></del> ·· · · · · · · · · · · · · · · · · ·
Pro	vid	lend	ce
FOR	IPS L	JSE C	ONLY
ENTRY N	MBE	R	DATE
<u> </u>			

(Number all entries)

#### 7. Description (continued)

Called the Turks Head Building for a colonial structure so-named once on this site, the name is commemorated by a grotesque "turk's head" in high relief in the frieze on the rounded end of the building.

The district includes two other late nineteenth century office buildings outside the core area: 75 Weybosset Street (#10, c.1865) and the Hall Building (#11, 1876). 75 Weybosset Street is a small three story brick building, but three window bays wide, faced with an unusually ornate pudding stone facade of vaguely Jacobean inspiration. The five story brick Hall Building is less pretentious. Ornamental treatment is restricted to continuous bands of brownstone (now painted white) formed by the window lintels. Both buildings have obtrusive modern store fronts. Completing the building inventory of the district are five twentieth century buildings. Three of these are stone-trimmed brick neo-Federal structures: The Providence National Bank Building (#12, 1929/1950, now the Industrial National Bank Trust Department) designed by Howe and Church of Providence: the "Old Colony House" (#13, 1927, headquarters of the Old Colony Cooperative Bank) designed by Thomas H. James of Boston; and 61 Weybosset Street (#14, c.1945). At 102 Westminster Street is the Mee Hong Restaurant (#15) with two story "art deco" facade and beside it, at 110 Westminster Street, an office of the First Federal Savings and Loan Association (#16) with an all glass facade characteristic of the 1960's.

Buildings in the Customs House Historic District are in good to excellent condition, with the exception of the Wilcox Building, the interior of which was seriously damaged by fire in January, 1975. Apart from some altered store fronts, the buildings are otherwise well preserved. All function essentially in the capacity for which they were intended.

### 8. Significance (continued)

of the late 1890's and early years of the twentieth century. Together they are the best integrated and best preserved assemblage of office buildings in the state.

Functionally and visually these buildings manifest Providence's role as the "metropolis" of Rhode Island. The sort of business activity they house, their compact siting and scale, and their expensive exterior articulation constitute the quintessential "big city" image. Indeed, though never so tall as office buildings in New York or sections of Boston, structures here produce the same looming, canyon-like spacial effects.

Less obvious, but quite as significant, are phenomena of late nineteenth century social history which these buildings reflect. The Wilcox Building is a product of that admixture of egotism and community pride

S
z
0
$\vdash$
U
$\supset$
œ
$\vdash$
S
z
_
ш
ш
S

SIGNIFICANCE			
PERIOD (Check One or More as	Appropriate)		
☐ Pre-Columbian (	16th Century	☐ 18th Century	20th Century
☐ 15th Century	☐ 17th Century	[X] 19th Century	
SPECIFIC DATE(S) (If Applicate	le and Known)		
AREAS OF SIGNIFICANCE (Ch.	eck One or More as Appropr	late)	
Abor iginal	☐ Education	Political	· 🔀 Urban Planning
☐ Prehistoric	Engineering	Religion/Phi-	Other (Specify)
☐ Historic	☐ Industry	losophy	Social History
Agriculture	☐ Invention	Science	
	Landscape	Sculpture	
☐ Art	Architecture	Social/Human-	
	☐ Literature	itarian	
☐ Communications	Military	☐ Theater	
☐ Conservation	Music	☐ Transportation	
STATEMENT OF SIGNIFICANCE			•

The Custom House Historic District gives witness to important aspects of the economic, architectural and social history of Providence in the late nineteenth and early twentieth centuries.

By the era of the American Revolution, Providence was becoming the economic hub of Rhode Island. In the late eighteenth century Rhode Island prosperity was based on maritime commerce. In the nineteenth century, when industrialism replaced trade as the principal economic activity, the port of Providence remained an important transportation center through which raw materials were brought into Rhode Island and manufactured goods taken to out of state markets. The Providence Custom House symbolizes this aspect of Providence history. Although Rhode Island's nineteenth century industrial activity was distributed across the countryside, taking advantage of rural water power sites, industries were also located in the city and control of rural industrial activity was centered here too -- through direct ownership and by reliance on Providence banks, insurance companies, cotton and wool brokers, mill supply houses, law firms, and the like. Since the latter half of the nineteenth century the Custom House Historic District and adjacent sections of downtown Providence have housed the state's major financial institutions, insurance companies, law offices, real estate brokers and "intown" offices of outlying mills.

The architecture of these buildings is closely related to economic history in several ways. For example, increased land costs in the downtown area promoted construction of taller buildings. Technological advances like the introduction of the passenger elevator and steel frame construction made greatly increased building heights feasible. The prosperity of Providence firms and individual entrepeneurs permitted them to indulge in construction of the impressive facade architecture these buildings exemplify. With the exception of the Blackstone Block, the buildings forming the nucleus of the Customs House Historic District are representative of the most sophisticated efforts of local architects and are characteristic of work by well known Boston and New York firms. They illustrate the transformation from the severe Renaissance Revival style of the 1850's, through the exuberant High Victorian Gothic, to the classicism which typified large office buildings

## UNITED STATES DEPARTMENT OF THE INTERIOR NATIONAL PARK SERVICE

# NATIONAL REGISTER OF HISTORIC PLACES INVENTORY - NOMINATION FORM

(Continuation SI	heet) -	4
------------------	---------	---

STATE	Rhode Isla	ınd
COUNTY	Providence	
•	FOR NPS USE O	NLY
EN	TRY NUMBER	DATE

(Number all entries)

### 8. Significance (continued)

prevalent in the "Age of Progress." Dutee Wilcox came to Providence from Massachusetts in 1850. He was sixteen, and set to work as a jeweler's apprentice. Nine years later he invented an improved shirt stud and, with a partner, established a company to manufacture it. The firm soon did an annual business in excess of \$100,000. Eventually Wilcox was sole owner of the business. He became a man of affairs in Providence, serving as a director of the Board of Trade and various banks, a member of the school committee, alderman, and a promoter of the YMCA. The business block he built, blazoned as it was with the Wilcox name, was glowingly described in a biography written in 1881:

In 1875 Mr. Wilcox erected one of the most magnificent and costly business buildings in Rhode Island.... It is a building of which the citizens of Providence may justly feel proud, and fittingly represents the character, talents, and tastes of the owner, and indicates the public spirit and liberality of one who has chosen in this manner to exhibit his deep interest in all that may improve and adorn his adopted city.

The Horatio Alger syndrome as a common late nineteenth century social phenomenon is more dramatically portrayed in the history of the man who built what was Rhode Island's largest office building: Joseph Banigan. Born in Ireland, his family came to the United States during the great migration of 1847. At the age of nine Banigan had a job in a Providence screw and hinge factory. Later he was apprenticed in the jewelry industry and as a jorneyman, invented a machine for the production of "cork screw gold" used extensively in the manufacture of coral jewelry. In the 1860's Banigan established himself in the infant rubber goods industry, and in 1867 he organized the Woonsocket Rubber Company which became the world's largest manufacturer of rubber shoes and boots. In the 1890's much of the rubber goods industry was organized into a combine and Joseph Banigan, whose holdings were valued at \$4,200,000, became its first president and general manager, serving from 1893 to 1896. In the latter year he withdrew from the company, sold his holdings, and built the Banigan Building.

Joseph Banigan played the role of the beneficent tycoon to the full, giving liberal donations to churches and libraries and building homes for single working girls. He received recognition for his charitable activities from Pope Leo XIII: the Banigan family became accepted in Providence society. In short, Joseph Banigan, the poor immigrant boy, by dint of hard work and considerable talent, became a success. The Banigan Building symbolizes that success and stands as a monument to Joseph Banigan's rise from obscure poverty to wealth and social prominence.

## UNITED STATES DEPARTMENT OF THE INTERIOR NATIONAL PARK SERVICE

# NATIONAL REGISTER OF HISTORIC PLACES INVENTORY - NOMINATION FORM

STATE	Rhode	Isla	nd
COUNTY	Provid	lence	
•	FOR NPS L	JSE ONL	Y
EN	TRY NUMBE	R	DATE

(Continuation Sheet) - 5

(Number all entries)

- 9. Major Bibliographical References
- 6. American Architect and Building News, Vol 1, p. 359, November 4, 1876.
- 7. Providence Journal, July 1, 1876.
- 10. Geographical Data

Α	19	299740	4632900
В	19	299950	4632900
С	19	299950	4632710
D	19	299730	4632720

19.	9. MAJOR BIBLIOGRAPHICAL REFERENCES								
1									
<b>4</b>	Bayles, Richard M.: History of Pro				O	vidence County (W.W.	Preston & C	ο.,	
	New York, 1891), Vol. 1, pp. 682-68			084.					
	(Providence National Publishing Company, Providence, 1881) p.554.  3. Cady, John H.: The Civic and Architectural Development of Providence								
	3. Cady, John H.: The Civic and Architectural Development of Providence (Akerman Standard Press, Providence 1957)			<u>ce</u>					
	4. Grossman, Elizabeth G.: The Victorian Commercial Architecture of Down-								
	to	ossman, erra	avei	Unoublished	VICTO	F.	ian Commercial Archi	tecture of D	own-
town Providence. Unpublished Master's Thesis, Brown University, 19 5. Thomson's Illustrated Handbook of Providence (Providence, 1876)			iversity, 19	73.					
10	See Continuation Sheet 5) 10. GEOGRAPHICAL DATA								
		LATITUDE AND LO	VGITU	DE COORDINATE	_	7	LATITUDE AND LONG	IT'IDE COORDINA	FS
		ING A RECTANGLE				0	DEFINING THE CENTER	POINT OF A PROPI	
	CORNER	LATITUDE		LONGITUE		R	LATITUDE	N TFN ACRES	
		Degrees Minutes Sec	ond's				Degrees Minutes Seconds	Degrees Minutes	
,	NW	Ö,	•	•	-		0 .	o •	Jeconas "
	NE	0	•	SEE . CONTI	NUAT	1 (	ON SHEET ∮5		
	SE	0	•	0 .	-				
	SW	9	•	0 .	- 1			- <del> </del>	
		MATE ACREAGE OF		- <del></del>		24	<u></u>		
	STATE:	STATES AND COU	NTIES	FOR PROPERTI	CODE	_	APPING STATE OR COUNTY BO	UNDARIES	T
- 1					CODE	┨	COUNTY		CODE
	STATE:	· · · · · · · · · · · · · · · · · · ·			CODE	+	COUNTY:		CODE
						┨		•	- CODE
ł	STATE:				CODE	١,	COUNTY:		CODE
						1			
	STATE:				CODE	۲,	COUNTY:	.,	CODE
- 1						1			· · · · · · · · · · · · · · · · · · ·
11.	FORM	PREPARED BY	7 (A. F.)			ं			
		D TITLE:						· · · · · · · · · · · · · · · · · · ·	
		Davi	id C	hase, Surve	y Cooi	٢d	linator		
	ORGANIZ		. 1	d Wintowine	1 D			DATE	075
			s i an	u nistorica	1 Pres	5 e	ervation Commission	January, 1	9/5
	STREET	ND NUMBER:	Pow	er Street					
-				CI JUICEL		т			
- 1	CITY OR	Provider	ice			Rhode Island			CODE
12	STATE	LIAISON OFFICE		OTIGICANION		-			44
	JIMIE	CINISON OF LICE	K CL	KITTICKTION		#-	NATIONAL REGISTI	RVERIFICATION	
						-			
I		designated State I				l	I hereby certify that this pr	onerty is included	in tha
		Historic Preservat		•			National Register.	openty is included	m the
		), I hereby nominat					Retroiler Register.	•	i
- 1		National Register		-			<u>'</u>		
		ted according to th				1			
		y the National Parl			mended		Director, Office of Archeology	and Historic Preserv	ation
i		f significance of the				ı			•
ł	NE	itional 🗌 St	ate	\(\overline{\chi}\) Local					ł
j							Date		
į	Name								
- 1							ATTEST:		
				•					
	Title _						•		,
							Keeper of The N	ational Register	
	T) - 4 -						T.i.e.a		
Į.	Date _						Date		
_						_		FFICE + 1973-729-14	7/1442 3-1



FORM 10-301 A (6/72)

### UNITED STATES DEPARTMENT OF THE INTERIOR NATIONAL PARK SERVICE

# PROPERTY PHOTOGRAPH FORM

(Type all entries - attach to or enclose with photograph)

1. NAME			
COMMON	AND/OR HISTORIC	NUMERIC CODE (Assigned by NPS)	
Custom House Historic	District		
2. LOCATION			
Rhode Island	Providence	Providence	
Weybosset, Westminster  3. PHOTO REFERENCE	& Custom House streets		
PHOTO CREDIT	DATE	R. I. Historical Pres. Comm 52 Power Street	
D. W. Chase	Sept. 1973	Providence, R. I. 02906	
4. IDENTIFICATION			
DESCRIBE VIEW, DIRECTION, E	TC.		

Bank of North America Building (1855) Detail of facade showing the third and fourth stories.



FORM 10-301 A (6/72)

## UNITED STATES DEPARTMENT OF THE INTERIOR NATIONAL PARK SERVICE


# NATIONAL REGISTER OF HISTORIC PLACES PROPERTY PHOTOGRAPH FORM

(Type all entries - attach to or enclose with photograph)

1. NAME	(-)/- and and and to dischiol	
COMMON	AND/OR HISTORIC	NUMERIC CODE (Assigned by NPS)
Custom House Histori	c District	
2. LOCATION		
STATE	COUNTY	TOWN
Rhode Island	Providence	Providence
Weybosset, Westmins 3. PHOTO REFERENCE	ter & Custom House streets	
PHOTO CREDIT		
-NOTO CREDIT	DATE	R.I. Historical Pres. Comm.
D. W. Chase		[FO D
	Sept. 1973	52 Power Street
. IDENTIFICATION	Sept. 1973	Providence, R. I. 02906

General view, downtown Providence with the Custom House Historic District in the foreground.

From the left (south): Old Colony House (Old Colony Cooperative Bank, 1927); blank sidewall 32 Custom House Street (1875); Blackstone Block (c.1861); rear Providence Custom House (1857) with dome; behind the Custom House stands the Turks Head Building (1913); Banigan Building (1896); on the extreme right is 40 Westminster Street (1970) on the north side of the Exchange Street boundary of the district; the "skyscraper" in the center is the Industrial National Bank (1929).



Form No. 10-301a (Rev. 10-74)

UNITED STATES DEPARTMENT OF THE INTERIOR

# NATIONAL REGISTER OF HISTORIC PLACES PROPERTY PHOTOGRAPH FORM

FOR NPS USE ONLY

RECEIVED

DATE ENTERED

SEE INSTRUCTIONS IN HOW TO COMPLETE NATIONAL REGISTER FORMS

TYPE ALL ENTRIES -- ENCLOSE WITH PHOTOGRAPH

### 1 NAME

HISTORIC

AND/OR COMMON

Custom House Historic District

### 2 LOCATION

CITY. TOWN Providence

\_\_\_\_VICINITY OF

COUNTY Rrovidence

STATE Rhode Island

### 3 PHOTO REFERENCE

PHOTO CREDIT Keith N. Morgan

DATE OF PHOTO June, 1975


NEGATIVE FILED AT Rhode Island Historical Preservation Commission

### 4 IDENTIFICATION

DESCRIBE VIEW, DIRECTION, ETC. IF DISTRICT, GIVE BUILDING NAME & STREET

РНОТО NO

General street view taken from intersection of Weybosset and Westminster Streets, with Turks Head Building in right foreground and Banigan Building in left foreground



FORM 10-301 A

## UNITED STATES DEPARTMENT OF THE INTERIOR NATIONAL PARK SERVICE

### NATIONAL REGISTER OF HISTORIC PLACES

#### PROPERTY PHOTOGRAPH FORM

(Type all entries - attach to or en close with photograph)

		NUMERIC CODE (Assigned by NPS)
COMMON	AND/OR HISTORIC	NOMENIC CODE (MONEY)
	-1-7-6	
dustom House Historic Di	strict	
2. LOCATION		
STATE	COUNTY	TOWN
thode Island	Providence	Providence
STREET AND NUMBER		
STREET AND HOMBEN		
Weybosset, Westminster	& Custom House streets	
weybosset, westillister	a cascom nouse serees	
3. PHOTO REFERENCE		
3. PHOTO REFERENCE PHOTO CREDIT	DATE	NEGATIVE FILECOPICAL Pres. Co.
	DATE	A THE CONTRACT OF THE CONTRACT
PHOTO CREDIT		52 Power Street
	Sept. 1973	A PROPERTY OF THE PROPERTY OF
PHOTO CREDIT		52 Power Street
D. W. Chase	Sept. 1973	52 Power Street

General view, southeast side Weybosset Street from the north

Buildings shown (from left to right): Equitable Building (1872)

Wilcox Building (1875)

Bank of North America Building (1855)

"Old Colony House" (Old Colony Cooperative Bank, 1927)



FORM 10-301 A (6/72)

#### UNITED STATES DEPARTMENT OF THE INTERIOR NATIONAL PARK SERVICE

### NATIONAL REGISTER OF HISTORIC PLACES PROPERTY PHOTOGRAPH FORM

(Type all entries - attach to or enclose with photograph)

1. NAME		
COMMON	AND/OR HISTORIC	NUMERIC CODE (Assigned by NPS)
Custom House Histori	c District	
2. LOCATION		
STATE	COUNTY	TOWN
Rhode Island	Providence	Providence
Weybosset, Westmins 3. PHOTO REFERENCE	ter & Custom House streets	
PHOTO CREDIT		
	DATE	R.I. Historical Pres. Comm.
D. W. Chase Sept. 1973		52 Power Street
. IDENTIFICATION		Providence, R. I. 02906
ESCRIBE VIEW, DIRECTION, E	TC	

General view, downtown Providence with the Custom House Historic District in the foreground.

From the left (south): Old Colony House (Old Colony Cooperative Bank, 1927); blank sidewall 32 Custom House Street (1875); Blackstone Block (c.1861); rear Providence Custom House (1857) with dome; behind the Custom House stands the Turks Head Building (1913); Banigan Building (1896); on the extreme right is 40 Westminster Street (1970) on the north side of the Exchange Street boundary of the district; the "skyscraper" in the center is the Industrial National Bank (1929).



FORM 10-301 A

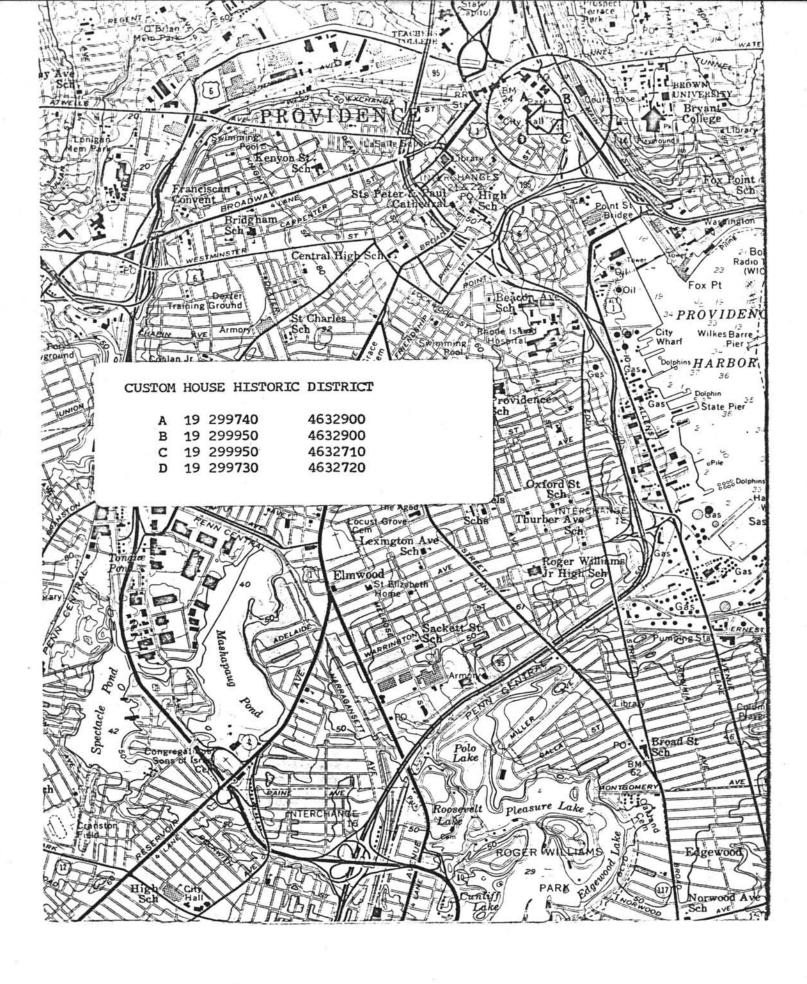
## UNITED STATES DEPARTMENT OF THE INTERIOR NATIONAL PARK SERVICE

# NATIONAL REGISTER OF HISTORIC PLACES PROPERTY PHOTOGRAPH FORM

(Type all entries - attach to or enclose with photograph)

1. NAME	(1) pe un chines attach to of encro	
Custom House Historic	District	NUMERIC CODE (Assigned by NPS)
2. LOCATION		
Rhode Island	Providence	Providence
Weybosset, Westminste	r & Custom House streets	
D. W. Chase	Sept. 1973	NRGATY FILSTOFIcal Pres. Comm. 52 Power Street
4. IDENTIFICATION		Providence, R. I. 02906
DESCRIBE VIEW, DIRECTION, ETC.		

Wilcox Building (1875) Detail second floor windows Weybosset Street facade



Form No. 10-301 (Rev. 10-74)

# UNITED STATES DEPARTMENT OF THE INTERIOR NATIONAL PARK SERVICE

### NATIONAL REGISTER OF HISTORIC PLACES PROPERTY MAP FORM

FOR NPS USE ONLY

RECEIVED

DATE ENTERED

SEE INSTRUCTIONS IN HOW TO COMPLETE NATIONAL REGISTER FORMS

TYPE ALL ENTRIES -- ENCLOSE WITH MAP

### 1 NAME

HISTORIC

Custom House Historic District

AND/OR COMMON

### LOCATION

CITY. TOWN Providence

VICINITY OF

COUNTYProvidence

STATE R.I.

### **3** MAP REFERENCE

SOURCE United States Geological Survey

SCALE 1: 24 000

DATE 1957; photorevised 1970

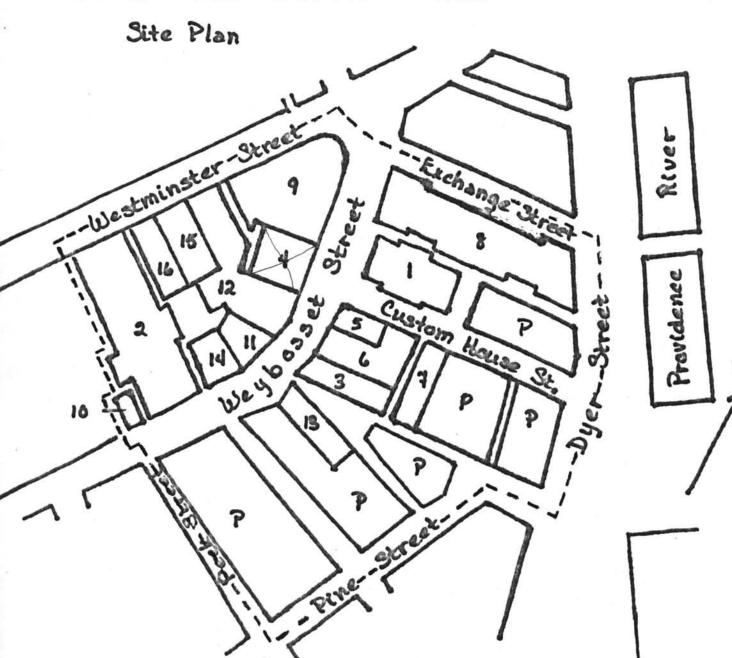
### REQUIREMENTS

TO BE INCLUDED ON ALL MAPS

- 1. PROPERTY BOUNDARIES
- 2. NORTH ARROW
- 3. UTM REFERENCES

INT:2427-74

# Custom House Historic District



- 1. Custom House, 1857
- 2. Providence Arcade, 1828
- 3. Bank of North America Building, 1855
- \* 4. Blackstone Block, c. 1861
  - 5. Equitable Building, 1872
  - 6. Wilcox Building, 1875
  - 7. 32 Custom House St., 1875
  - 8. Banigan Building, 1896
  - 9. Turks Head Building, 1913
  - 10. 75 Weybosset Street, 1896
  - 11. Hall Building, 1876
  - Providence National Bank Building (Industrial National Bank Trust Department), 1929/1950
  - 13. "Old Colony House," Old Colony Cooperative Bank, 1927
  - 14. 61 Weybosset Street, c. 1945
  - 15. 102 Westminster Street,
     c. 1950
  - 16. 110 Westminster Street,c. 1960

"P" Parking Area

Boundary of District

\* Demolished 1979

FORM 10-301 A

### UNITED STATES DEPARTMENT OF THE INTERIOR NATIONAL PARK SERVICE

### NATIONAL REGISTER OF HISTORIC PLACES

#### PROPERTY PHOTOGRAPH FORM

(Type all entries - attach to or enclose with photograph)

COMMON	AND/OR HISTORIC	NUMERIC CODE (Assigned by NPS)
Customæ House Histori	c District	
2. LOCATION		
STATE	COUNTY	TOWN
Rhode Island	Providence	Providence
STREET AND NUMBER		
	er & Custom House streets	*
Weybosset, Westminst	er & Custom House streets	R. I. Historical Pres. Comm.
Weybosset, Westminst		R. I. Historical Pres. Comm 52 Power Street Providence. R. I. 02906

Site Plan.