| NOTO SOB (Rev. 10-74)<br>UNITED STATES DEPARTMEN<br>NATIONAL PARK | SERVICE   | FOR NPS USE O                                | NLY                                   |                          |               |
|---|---|--|---------------------------------------|--------------------------|---------------|
| ATIONAL REGISTER OF   | HISTORIC PLACE  | S RECEIVED                                   |                                       |                          |               |
| INVENTORY NOMI  | NATION FORM   | DATE ENTERED                                 |                                       |                          |               |
| FOR FEDERAL PR  | OPERTIES  |  | ISTER FORMS                           |                          | —             |
| SEE INSTRUCTIO  | NS IN HOW TO COMPLET<br>L ENTRIES COMPLETE A  | PPLICABLE SECT                               | IONS                                  |                          | -             |
| <b>1</b> NAME   |   |  | 1                                     |                          |               |
|   | N   |  | •                                     |                          |               |
| President's House   | e, Naval War Colle  | .90  |                                       |                          |               |
| Quarters AA   | ·   |  |                                       |                          | 一種            |
| 2 LOCATION  | Il chertelind   |  |                                       |                          |               |
| 2 LOCATION<br>STREET & NUMBER (Oastc/'S                           | and Training Cente  | erNOT  | FOR PUBLICATION                       | `<br>ب                   |               |
| CITY, TOWN  | •   | CON  | IGRESSIONAL DISTRI                    | ्रा ्र                   |               |
| Newport   |   | COL  | Newport                               | CODE "                   |               |
| Rhode Island  | 44  |  |                                       |                          |               |
| 3 CLASSIFICATION  | · · · · ·   |  | · . · ·                               | دي.<br>الاسر<br>الاسر    |               |
| CATEGORY  |   | •  | PRESI                                 | ENT USE                  |               |
| LUIDISTRICT   |   | ED   | COMMERCIAL                            | PARK                     |               |
| STRUCTURES SHEBOTH  | ACQUISITION ACCES   |  | EDUCATIONAL                           | ERELIGIOUS               | 10 C 4 C 4    |
| OBJECT  | SS YES: REST  | RICTED                                       | GOVERNMENT                            | SCIENTIFIC<br>TRANSPORTA | TION          |
| BEING CO  | NSIDERED _YES: UNRE<br>Applicable _NO   | STRICTED                                     |                                       | OTHER:                   |               |
| A AGENCY  |   | <u>.                                    </u> |                                       | -يەر.                    |               |
| REGIONAL HEADQUARTERS: (// eppl                                   | cablel  |  |                                       | · .                      |               |
| Naval Education   | and Training Cent   | er, Departme                                 | ent of the                            | Navy                     | <br>          |
| STREET & NUMBER *   | · · · · · · · · · · · · · · · · · · ·   |  | STATE                                 |                          | ÷             |
| Newport   | ريان بالمريد المريد المريد<br>VICINITY OF |  |                                       | Island                   |               |
| 5 LOCATION OF LE  | the second s                |  |                                       | ین بو<br>در با<br>مرکز ا |               |
| A COUNTRIOUSE   |   | · · · · · · · · · · · · · · · · · · ·        |                                       |                          |               |
| REGISTRY OF DEEDS, ETC. Pub.                                      | LIC WORKS CENTER  |  | · · · · · · · · · · · · · · · · · · · |                          | <u>- ( )</u>  |
| Naval Education   | and Training Cent   | er   | STATE                                 |                          |               |
| Newport   | ~   |  | Rhode                                 | Island                   |               |
| 6 REPRESENTATIO   | N IN EXISTING SU  | RVEYS  | •                                     |                          | in the second |
| An Historical   | Survey of the Uni   | ited States                                  | •                                     |                          |               |
| Navy Property   | in Rhode Island   | ~ ~  |                                       |                          |               |
| August 1974   |   | FEDERAL X_STATE                              | ·····                                 | ٽيو .                    |               |
| SURVEY RECORDS Rhode  | Island Historical   | Preservatio                                  | n Commissi                            | on<br>                   |               |
| Provid  | ence  |  | -                                     | Island                   |               |
|   |   |  |                                       |                          |               |
| Manual Provide States   |   |  |                                       | 34                       | His State     |

ì

|              | North Andrew States and an Argenting |                               |          |
|--------------|--------------------------------------|-------------------------------|----------|
|              | CHECK ONE                            | CHECK ONE                     | 5" 5" 34 |
| DETERIORATED | UNALTERED<br>X_ALTERED               | X_ORIGINAL SITE<br>MOVED DATE |          |

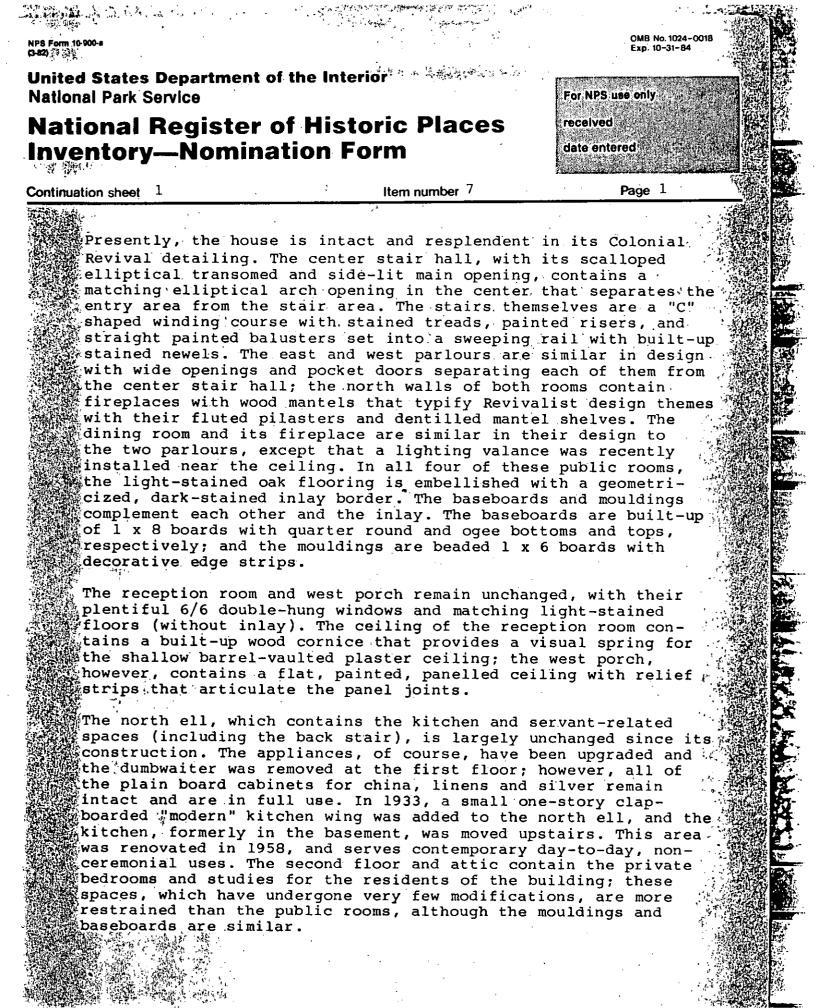
DESCRIBE THE PRESENT AND ORIGINAL (IF KNOWN) PHYSICAL APPEARANCE

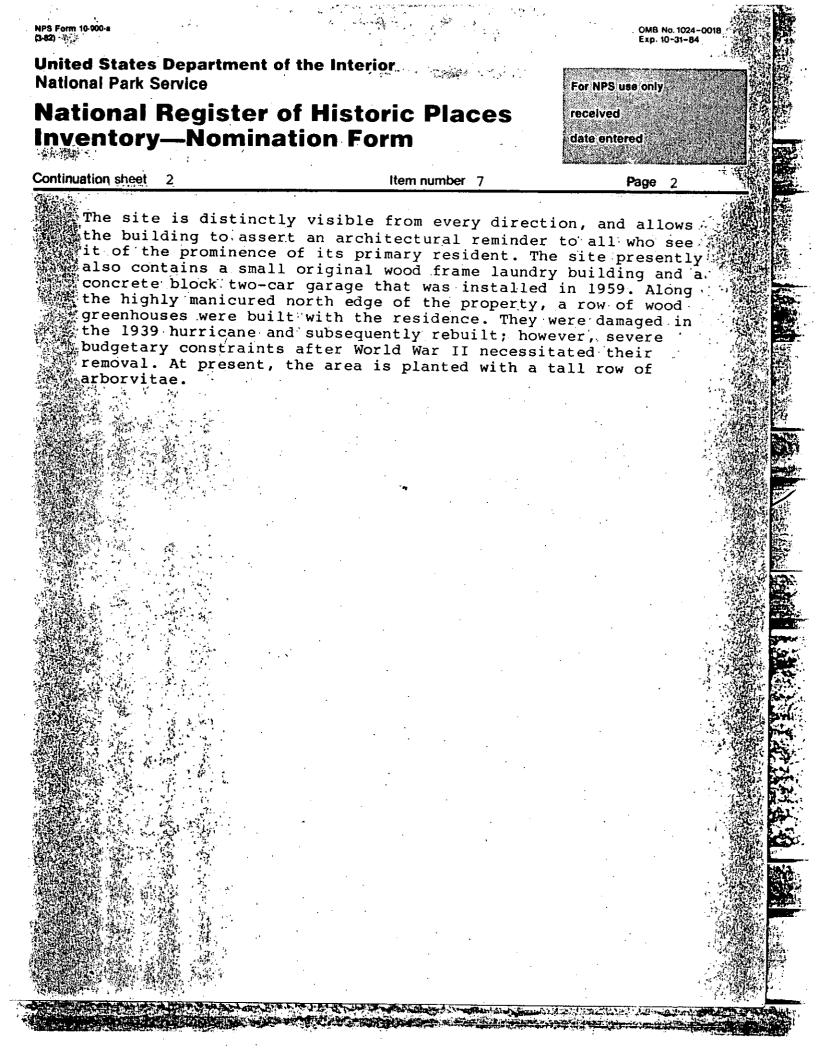
The President's House is an imposing two-story, wood frame, Colonial Revival structure, situated on a knoll that commands an impressive view of Narragansett Bay. The south (front) elevation is divided into five bays horizontally; on the first and second floors, 2/2 double-hung windows with shutters articulate the facade. Above the built-up wood cornice and colossal order pilasters, four gable pedimented dormers with 6/6 double-hung sash flank a similarly sized central swans-neck pedimented dormer, two on each side. The gable roof provides a one-foot symmetrically positioned between the two pairs of gable pedimented dormers.

The first floor of the President's House is a variation of a double pile center stair hall plan with a kitchen ell on the north side, a closed-in porch on the west side, an enclosed entranceway on the south side, and a large glazed conservatory on the east side. When the building was constructed in 1896, the front entrance was open but covered with a pedimented porch supported with two wood Doric columns; the porch on the west side was also open. In addition, there was no conservatory on the east side; the dining room and east parlour each had a bay window on the east elevation and an opening to the east of the existing fireplaces linked them. The two-story bathroom addition, a wood frame, clapboarded volume, was installed onto the north elevation of the house in 1909. Within the next three years a glass-walled, gable-roofed palm room was added to the east side of the east parlour; it projected toward the south and included a semicircular balcony on the south end. At the same time, the south half of the west porch was glass-enclosed and the openings from the west parlour modified into French doors.

In 1927, the palm room was extended northward to encompass the entire east facade of the building; to provide for a choreographed traffic flow, the east wall and bay window of the dining room were removed and the opening between the dining room and east parlour was closed. In addition, the south wall of this new reception room was extended to enclose the semi-circular balcony. At the same time, the west porch was renovated to become one large interior glass-enclosed space. The enclosure of the stairs on the south (front) elevation with glass and a second, smaller portico were also added at this time. A porte cochere was added to the main entrance in 1956.

the second s





| 8 SIGNIFICANCE              | ************************************** | Alexander &            |                     |
|-----------------------------|--|------------------------|---------------------|
|                             |  |                        |                     |
| PERIOD AR                   | EAS OF SIGNIFICANCE - CH               | ECK AND JUSTIFY BELOW  |                     |
| PREHISTORIC                 | COMMUNITY PLANNING                     | LANDSCAPE ARCHITECTURE | RELIGION            |
| 400-1499ARCHEOLOGY-HISTORIC | CONSERVATION                           | LAW                    | SCIENCE             |
| 500-1599                    | ECONOMICS                              | LITERATURE             | SCULPTURE           |
| 600-1699ARCHITECTURE        | EDUCATION                              | MILITARY               | SOCIAL/HUMANITARIAN |
| 700-1799                    | ENGINEERING                            | MUSIC                  | THEATER             |
| 800-1899 4 COMMERCE         | EXPLORATION/SETTLEMENT                 | PHILOSOPHY             | TRANSPORTATION      |
| 900                         | INDUSTRY ·                             | POLITICS/GOVERNMENT,   | OTHER (SPECIEV)     |
|                             | INVENTION.                             | * • · · · ·            | ,                   |

BUILDER/ARCHITECT Creighton Withers

# SPECIFIC DATES 1896

The President's House is significant under Criterion A, association with "broad patterns of our history." As the official residence of a series of senior naval officers assigned to commands historically present at the Naval Station at Newport, the ceremonial architectural style, formal interiors, and imposing setting on a knoll overlooking Narragansett Bay and at the head of a row of officers' quarters along Bainbridge Road symbolically express the importance of both the officers who have occupied these quarters and the relative significance of these commands. Since 1906, the residence has been reserved for the Presidents of the Naval War College, the country's premier institution for the advanced training of its senior personnel and a pivotal institution in the twentieth-century development of the United States Navy.

The permanent presence of the U.S. Navy in Newport dates to 1869, when an experimental torpedo station was erected on Goat Island. In 1884, the Naval War College, the oldest center for the advanced study of warfare in the nation, was established in what had been the Newport Asylum. It was moved to Luce Hall (Building 1) in 1894. The college constituted the prototype for similar institutions of advanced military education, introducing, for example, the concept of war games, which had been pioneered in Europe. Graduates since World War I have achieved the most senior positions in the Navy, and over the course of the twentieth century, the college has exercised great influence with regard to the development of strategy, tactics, and philosophy.

A year after the Naval War College moved into Luce Hall, specifications were issued for labor and materials for the "Commandant's Quarters" and the contract awarded to Creighton Withers, a local architect who appears in the <u>Newport Directory</u> from 1895 to 1906, when he left for San Francisco. The quarters were built in 1896 at a cost of \$16,226.

E. Manual Victoria Charles

 MPS Form 10-000-a
 OMB No. 1024-0018

 United States Department of the Interior
 For NPS use only

 National Park Service
 For NPS use only

 National Register of Historic Places
 received

 Inventory\_Nomination Form
 date entered

 Continuation sheet 3
 Item number 8
 Page 1

The structure was built and has always been used as the official  $_{ij}$ residence of a commanding officer, although it has not been exclusively assigned to the Naval War College. Indeed, during the first 17 years of its existence, jurisdiction over the property vacillated between the Bureau of Navigation and the Bureau of Yards and Docks. The earliest known occupant of the quarters was Captain John McGowan, Commanding Officer, Naval Station, in 1899. It remained the residence of the commander of the Naval Station through 1904, although from June to November 1903 Captain W. W. Meade, then the occupant, was simultaneously the President of the War College and the Commandant, 2nd Naval District. From 1904 to 1905, Rear Admiral Charles M. Thomas, Commandant, Naval Training Station and 2nd Naval District, was in residence, followed by Captain A. C. Dillingham, Superintendant, Naval Training Service, from 1905 to 1906. In May of 1906, Captain John P. Merrill, President, Naval War College, moved into the quarters. From that time to the present, the building has been occupied by the successive Presidents of the War College except for the tenure of Captain Albert Gleaves, Commandant, Training Station and 2nd Naval District, from November 1911 to December 1913.

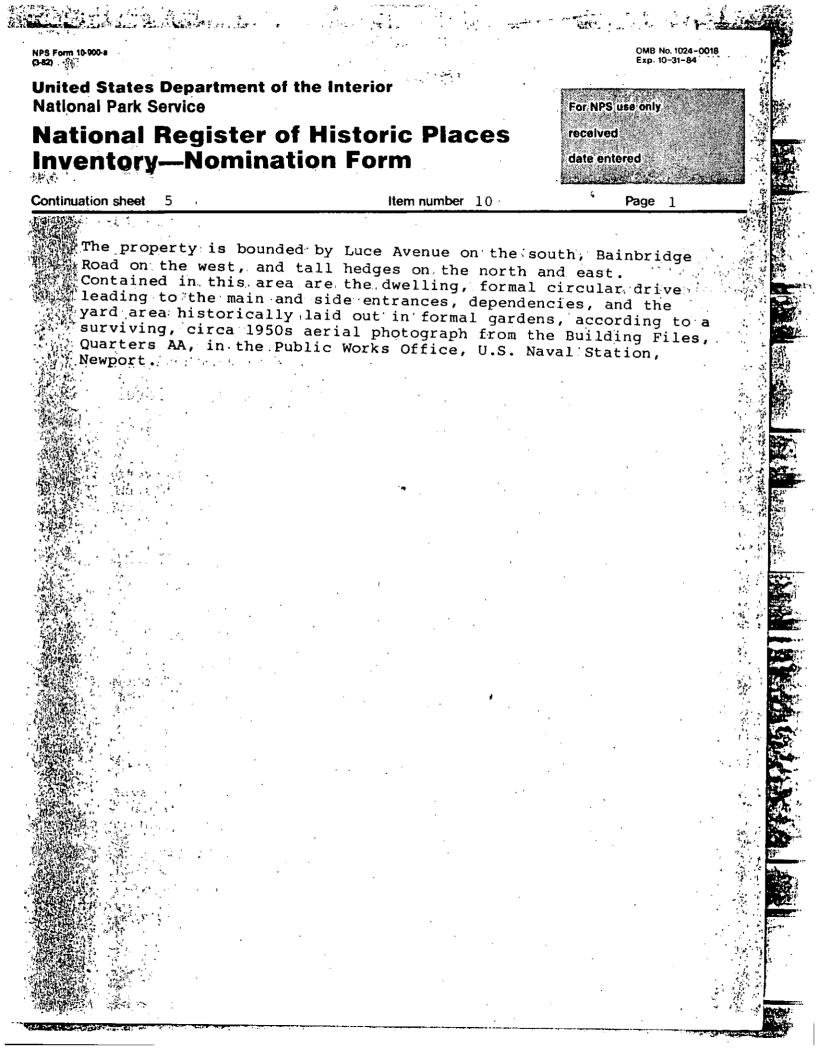
As observed elsewhere (Section #7), the site of the structure symbolizes the prominence of its occupant, and the dual function of the structure as both the official quarters of a commanding officer and the residence for himself and his family is expressed by the treatment of the interior spaces. The second floor and attic containing the private spaces for the family are furnished in a more restrained fashion than the public rooms on the first floor, although the floor plan is consistent with the architectural style of the building, and the mouldings and baseboards echo the more elaborate decorative details found in the main rooms on the first floor. The six principal rooms on the first floor (West Porch, Library, West Parlor, East Parlor, Dining Room, Reception Room) respond to the formal entertainment hosted at the residence. The expanse, elaborate decorative details, and traffic flow permitting use, if necessary, of the entire floor (except for the rear kitchen areas), including the center hall with its sweeping staircase, all contribute to the sense of occasion associated with events at this dwelling.

12. A.S.

the series of the second of th

A DESCRIPTION OF THE PARTY OF T

OMB No. 1024-0018 NPS Form 10-900-a Exp. 10-31-84 (3-62) 学行教育 United States Department of the Interior 1.25 National Park Service For NPS use only **National Register of Historic Places** received Inventory—Nomination Form date entered 「再調問語」 Continuation sheet Item number Page 1 糊: ----- ucie Kennedy, Gerald. Coasters Harbor Island, Newport, Rhode Island, U.S. Naval War College, 1884 - . Manuscript on file at the Naval War College Naval Historical Collection, Newport. n.d. Newport Directory. Sampson, Murdock & Co., Newport, Rhode Island. 1895-1906. Rhode Island Historical Preservation Commission. An Historical Survey of United States Navy Property in Rhode Island. 1974. U.S. Naval Station, Newport, Rhode Island, Public Works Center, Quarters AA, Building Files, Correspondence, Record Plans, and Sketches, 1909-1965. 1. IS 5. U.S. Naval Station, Newport, Rhode Island, Record Group 39, Manuscript Collection, Naval War College Historical Collection, Naval War College, Newport, Rhode Island Individual Items: Inventory of and Receipt for Furniture, October 4, 1909 Inventory of and Receipt for Furniture, April 29, 1912 Inventory of and Receipt for Furniture, May 10, 1912 List of Occupants, President's House - Naval War College [ca. 1972] Memorandum as to Building No. 19, April 20, 1908 Memorandum for Files, typescript, February 23, 1954 Memorandum to Chief of Bureau of Yards and Docks, August 3, 1926 Memorandum to Chief of Bureau of Yards and Docks, May 12, 1936 Memorandum to Chief of Bureau of Yards and Docks, January 29, 1959 Naval War College Military Construction Program since 1890, in**.d.** Plans and elevations, 1909, 1958-1965 Specifications for Labor and Material for Commandant's Quarters, August 1895 Survey of Furniture in Quarters B [redesignated AA], April . **5, 1926** 



| 1  | 9 | MA | IOR | BIBLIO | GRAPHICAL | REFERENCES |
|----|---|----|-----|--------|-----------|------------|
| Ιİ |   |    |     |        |           |            |

### See Continuation Sheet

| <b>10 GEOGRAPHICAL DATA</b>   | 1 | •    |
|-------------------------------|---|------|
| THE ACE OF NOMINATED PROPERTY |   | acre |

ACREAGE OF NOMINATED PROPERTY UTM REFERENCES

| ₽ 10       | 1,9  |   | 3  1  | Q5]   | 7 <sub>1</sub> 2 | ,5 | ; | 4,5  | 9,7  | 5   | 4 (    | j   |
|------------|------|---|-------|-------|------------------|----|---|------|------|-----|--------|-----|
|            | ZONE | Ē | AST   | ING   | 1.1              |    |   | NORT | HING |     |        | -   |
| ີ <b>ເ</b> |      |   | · ] · | 1.1.1 | 1.1              |    | ÷ | 1    |      | . 1 | ,<br>I | J., |

**WAVERBAL BOUNDARY DESCRIPTION:** ··· . ··

See Continuation Sheet

| 4 | AN 11-21 |    | $(\mathcal{X}_{i+1})$ | ;· | t. | ٠ |  | ٠. | `,* | • | • | ٠. | • |
|---|----------|----|-----------------------|----|----|---|--|----|-----|---|---|----|---|
| 5 |          | ۲, | . <b>;</b> ,          |    |    |   |  |    |     |   |   |    |   |

1. I I

LIST ALL STATES AND COUNTIES FOR PROPERTIES OVERLAPPING STATE OR COUNTY BOUNDARIES **建构新生产和**。

CODE COUNTY String \$ 100 CODE COUNTY STATE 1

## **11** FORM PREPARED BY

NAME / TITLE

🖞 Amy Friedlander, Ph.D., Senior Historian and John R. Bowie. AIA DATE ORGANIZATION Cultural Resource Group November 1986 Louis Berger & Associates, Inc TELEPHONE STREET & NUMBER 201-678-1960 100 Halsted Street

and a start of the second s

CITY OR TOWN ' East Orange

#### **12** CERTIFICATION OF NOMINATION

E HISTORIC PRESERVATION OFFICER RECOMMENDATION

TATE HISTORIC PRESERVATION OFF R SIGNATURE

New Jersey

CODE

CODE

Min compliance with Executive Order 11593, I hereby nominate this property to the National Register, certifying that the State Historic Preservation Officer has been allowed 90 days in which to present the nomination to the State Review Board and to sevaluate its significance. The evaluated level of significance is \_\_\_\_\_National \_\_\_ \_State \_ Local. FEDERAL REPRESENTATIVE SIGNATURE

TITLE

**6**468888 *i* .

FOR NPS USE ONLY

DATE

DATE

DATE


STATE

HEREBY CERTIFY THAT THIS PROPERTY IS INCLUDED IN THE NATIONAL REGISTER

DIRECTOR, OFFICE OF ARCHEOLOGY AND HISTORIC PRESERVATION ATTEST

SKEEPER OF THE NATIONAL REGISTER

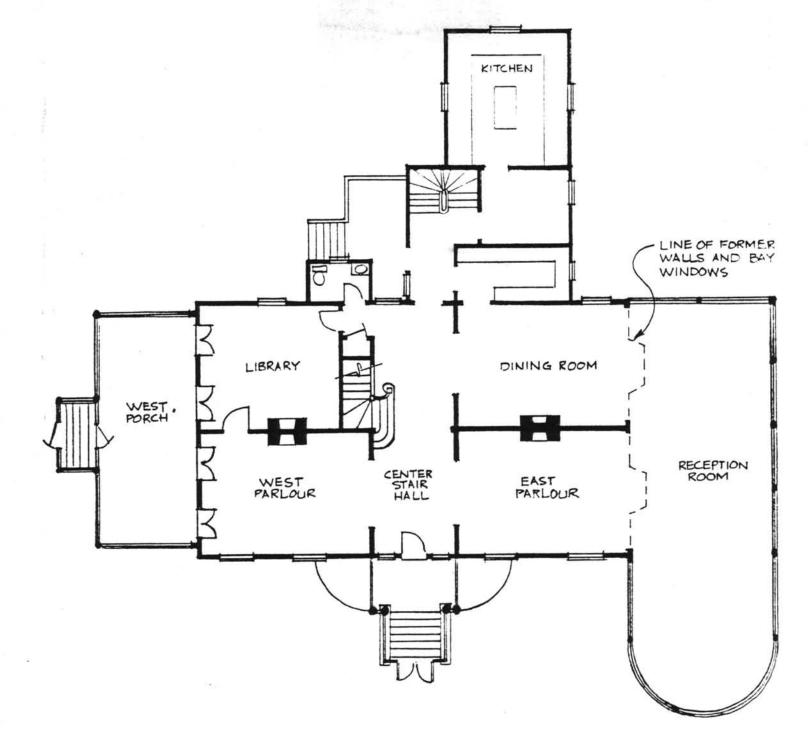
164

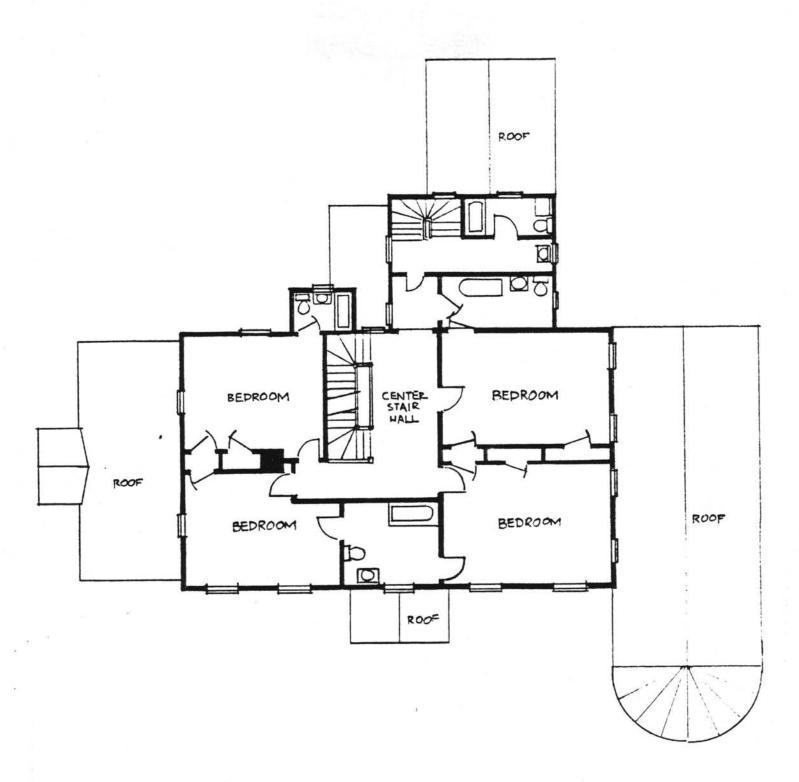


PRESIDENT'S HOUSE

· FIRST · FLOOR · PLAN ·

EXISTING CONDITION





EXISTING CONDITION

- SECOND . FLOOR . PLAN . PRESIDENT'S HOUSE

APOROX SCALE FT



President's House, Naval War College Newport, Rhode Island South (front) elevation John R. Bowie, A.I.A. October 1986 TAKENAL

#### #1

34

- 9 Ce




President's House, Naval War College Newport, Rhode Island West and North elevations John R. Bowie, A.I.A. October 1986

#### #2




President's House, Naval War College Newport, Rhode Island East elevation John R. Bowie, A.I.A. October 1986

#### #3



President's House, Naval War College Newport, Rhode Island View of garden looking northwest at wood frame laundry building John R. Bowie, A.I.A. October 1986

#### #4



President's House, Naval War College Newport, Rhode Island View of garden looking northeast John R. Bowie, A.I.A. October 1986

#### #5

Catalog Transfer and the second second second Manager Trace parts and the second of the second o Colaboration and -時に行っているか 国家をいかたの時間 SAL DAN

President's House, Naval War College Newport, Rhode Island Center Stair Hall, first floor, looking south John R. Bowie, A.I.A. October 1986

1242

#### #6

A REPAY CAN BE AND A REPAY OF A R

Mar Man Ash

Start Chever



President's House, Naval War College Newport, Rhode Island Center Stair Hall, first floor, looking north John R. Bowie, A.I.A. October 1986

#### #7

Negative on file at Louis Berger & Associates, Inc., East Orange, NJ

164



日、小市に

President's House, Naval War College Newport, Rhode Island View of east parlour, looking west toward center stair hall and west parlour John R. Bowie, A.I.A. October 1986

#### #8



President's House, Naval War College Newport, Rhode Island Detail of fireplace, east parlour John R. Bowie, A.I.A. October 1986

storante an

Constant and a state of the second states

der with

1250

a line in a track

#9

A NY USA HATARYSH A


「「「「

The second s




President's House, Naval War College Newport, Rhode Island Detail of fireplace, west parlour John R. Bowie, A.I.A. October 1986

#### #10




President's House, Naval War College Newport, Rhode Island View of dining room, looking west toward center stair hall John R. Bowie, A.I.A. October 1986

#### #11



President's House, Naval War College Newport, Rhode Island View of reception room, looking south John R. Bowie, A.I.A.

#### #12



President's House, Naval War College Newport, Rhode Island View of west glass-enclosed porch, looking northwest John R. Bowie, A.I.A. October 1986

#### #13

