UNITED STATES DEPARTMENT OF THE INTERIOR

FOR NPS USE ON	L	•	
----------------	---	---	--

VTIONAL	PARK	SERVICE	

NATIONAL	REGISTER	OF HISTOR	CIC PLACES
INVEN'	TORY NO	MINATION	FORM

RECEIVED

HAVE TOKT HOMMATION	I ONIVI	L(1716.116.L)	
SEE INSTRUCTIONS IN <i>HOW</i> TYPE ALL ENTRIES	TO COMPLETE NATION COMPLETE APPLICAB	AL REGISTER FORM LE SECTIONS	S .
NAME			
HISTORIC Simon Lillibridge Far	`m		
AND/OR COMMON			
LOCATION		·	
STREET & NUMBER 75 Summit Road		NOT FOR PUBLICATION	
city.town Exeter	MICINILLY DE 2 - HO	congressional distinorable Edward	
STATE Rhode Island	CODE	COUNTY Shington	CODE 0.09
CLASSIFICATION		·	
CATEGORY OWNERSHIP DISTRICTPUBLIC XBUILDING(S) XPRIVATESTRUCTUREBOTHSITE PUBLIC ACQUISITIONIN PROCESSBEING CONSIDERED	STATUS XOCCUPIEDUNOCCUPIED X.WORK IN PROGRESS ACCESSIBLE X-YES: RESIRICTED YES: UNRESTRICTEDNO	PRESAGRICULTURECOMMERCIALEDUCATIONALENTERTAINMENTGOVERNMENTINDUSTRIALMILITARY	ENT USEMUSEUMPARK X PRIVATE RESIDENCERELIGIOUSSCIENTIFICTRANSPORTATIONOTHER.
OWNER OF PROPERTY  NAME Peter V. Lacouture and	Margaret P. Lac	outure (Sec	also
STREET & NUMBER 75 Summit Road			inuation she
City. TOWN Exeter ·	_ VICINITY OF	STATE	ode Island
5 LOCATION OF LEGAL DESCI	RIPTION		
COURTHOUSE. REGISTRY OF DEEDS, ETC. Tax Assesso	or's Office, Exe	ter Town Hall	
street & NUMBER Victory Highway			
city town Exeter		state Rh	ode Island
<b>E</b> REPRESENTATION IN EXIST	'ING SURVEYS	,	
"Preliminary Survey Rep	ort, Town of Ex	eter"	r
December, 1977	_ FEDERAL X	STATECOUNTY _ LOCAL	
DEPOSITORY FOR SURVEY RECORDS Rhode Island Hi	storical Preser		<del></del>
CITY TOWN Providence	/	STATE Rh	ode Island.



CONDITION

CHECK ONE \_.UNALTERED

**CHECK ONE** 

\_EXCELLENT  $X_{GOOD}$ 

\_\_FAIR

\_\_DETERIORATED

\_\_UNEXPOSED

RUINS

XALTERED house XMOVED

Xoriginal site outbuildings

DATE C. 1810

#### DESCRIBE THE PRESENT AND ORIGINAL (IF KNOWN) PHYSICAL APPEARANCE

Simon Lillibridge Farm is an almost complete farmstead located on approximately thirty-eight acres of its original rock-strewn tract of land in sparsely settled western Exeter. The complex includes a modest story-and-a-half, enter-chimney frame house with two ells, a series of remarkable well preserved nineteenth-century outbuildings (shed, outhouse, barn, and wagon shed), and a small fenced family cemetery.

The farm straddles Summit Road, a narrow, stone-wall-lined dirt track which winds south from Ten Rod Road, a major east-west cattledroving road connecting the Rhode Island coast with the hinterland and Connecticut as early as 1702. The acreage remaining with the complex is now covered in second growth forest; on the west it still runs to its original boundary, the Wood River, carrying with it over the sharply declining hillside the straggling stone walls which mark former fields. Diagonally across the road from the house, a small spring-fed brook has been dammed to form a pond. South of this are two cut-granite walls, part of the foundation of horse barn.

The house faces east, set back from the road about thirty feet. Its small dooryard, partly enclosed by a low railed picket fence on a granite base, is sheltered by two large old sugar maples. Flat granite slabs form a path to the well and doorsteps for both front entrances. The original portion of the house, with its slightly irregular five-bay facade and prominent stone chimney rising well forward of the roof ridge, was probably built in the last half of the eighteenth century. The small, almost square, gable-roofed ell on the rear was added early in the nineteenth century; and the longer, three-bay ell on the north, set back slightly from the plane of the main house facade, is a slightly later nineteenth-century addition, probably built about 1840.

Although its basic mid-nineteenth-century form remains intact, the house has been subjected to numerous alterations in the twentieth century. Exterior changes have been, primarily, the enlargement of the front windows in the original part of the house, replacement of almost all window frames and sash, the addition of new windows in the gable peaks and across the back of the house, and the (1977) addition of an enclosed porch behind the north ell (see plan). On the interior, the standard five-room plan -- originally varied by the division of one back corner room into two and by the unusual depth of the kitchen due to the position of the chimney in front of the roof ridge -- has been changed by the enlargement of the kitchen on the north (see plan) and the removal of the front staircase.

orp-No 10-300a Pev 10-74)

\*UNITED STATES DEPARTMENT OF THE INTERIOR ••
NATIONAL PARK SERVICE

FOR NPS USE ONLY

RECEIVED

### NATIONAL REGISTER OF HISTORIC PLACES INVENTORY -- NOMINATION FORM

DATE ENTERED

CONTINUATION SHEET

ITEM NUMBER . 7

PAGE

2:

The present woodwork, reflecting a series of changes, is very plain. The horizontal plank wainscoting in the kitchen, and the peg rails there and in the two front rooms are typical early nineteenth-century finish. The mantel and cornercupboard in the south parlor date to about 1830, while the mantel in the north room is eighteenth century, installed in the early twentieth century. Some floors appear to be original but the doors generally are not. Ceiling joists, originally lathed and plastered, are now exposed. Worth noting is the fact that these are hand-hewn except in the north front room and the front hall, where they are up-and-down sawn and pegged into the hewn plates and girts from the bottom, clearly later replacements. This replacement lends credence to the theory that the house was probably moved to this location early in the nineteenth century.

Behind the rear or western ell, almost but not quite touching it. is a long, low, clapboarded shed. To its west is a four-seater outhouse. These buildings give the house, at first glance, the appearance of the "connected architecture" typical of northern New England farms. Indeed, a frame for a door leading from the ell into the loft of the shed was found during recent work. The shed appears to date from the early nineteenth century and is set on a foundation of cut: granite of varying height. It is partitioned into two unequal sections with loft space above the eastern end. The larger western section appears to have been built as an ice house: a brick patch in the north wall of the stone foundation suggests that some kind of drainage was originally needed; additionally, this section is completely enclosed, with only a small door leading into it, and its dirt floor, now deeply covered in sawdust, pitches steeply down at the rear. The eastern section of the shed has an open doorway wide enough to accommodate a small wagon. The outhouse, which appears to be of slightly later, mid-nineteenth century vintage, is in excellent condition and stands over its original stone-lined trap, sheltered by a choke cherry tree.

About 150 feet north of the house, beyond two rectangular vegetable and flower gardens set within a stone-wall-enclosed mown area, is the barn, the architectural focal point of the Lillibridge farm complex. It is a gable-roofed, two-story frame and granite structure set flank to the road. A full-depth one-story open shed on the south end, closed in at the southeast corner, and a pent-roofed enclosed "bunk room" on the northeast corner vary the rectangular shape and fairly rigidly defined functions of the main portion of the barn, which was built

UNITED STATES DEPARTMENT OF THE INTERIOR AT NATIONAL PARK SERVICE

١					-
l	FOR	NPS L	JSE	ONL	Y.

RECEIVED

DATE ENTERED

## NATIONAL REGISTER OF HISTORIC PLACES INVENTORY -- NOMINATION FORM

CONTINUATION SHEET

ITEM NUMBER

GE

3

following traditional barn construction and layout: a threshing floor, formerly served by full-height sliding doors on east and west, occupies the central third of the barn; stalls with built-in wooden feeding troughs for cows, with a hay loft above, occupy the southern third; and two areas of unequal size separated by a one-story, plank-wall partition, take up the northern third. One area was used for some kind of storage, probably for grain, and the other may have been used as a stall for horses or oxen.

One fifth of the ridge pole is missing, extra uprights above the main level running to the roof peak have been added, and some diagonal corner braces have been replaced; but, by and large, the original hewn framing remains essentially intact. Vertical plank sheathing is exposed on the east and west; on the north and on the rear shed, clapboards provide wall cover; and the south end is shingled. The original large barn door on the east flank, facing the road, has been replaced by vertical sheathing, into which a man-sized hinged door with window above has been cut; but on the west, the full barn door remains, still operable on its iron pulleys and track. The visual effect of the alterations to the eastern facade, which include several other small open windows cut into the sheathing, is minimized by the impact of the two sections of wall thirty-four inches high made of single monolithic pieces of cut granite set between the two original human doors. Similarly impressive cut granite work forms the first four and a half feet of the southern wall of the barn facing the house.

At a right angle to the barn, running east toward the road, is a separate three-bay wagon shed set on a three-foot granite foundation. This appears to have been built in the early nineteenth century about the same time that the barn and the shed behind the house were constructed. The hand-hewn framing and granite work of the wagon shed closely resemble those in the other buildings; and the wagon shed, like the barn, is sided with exposed vertical plank sheathing.

Across the road, set well back into and disguised by the present woods, stand the near-ruins of a shed, originally a late nineteenth-century chicken coop later converted for use as a small cottage. The roof caved in during the winter of 1976-1977, and the owners have no plans to repair the damage. They do, however, intend to maintain and use their other outbuildings and are just completing re-roofing

orm No. 10-300a

### UNITED STATES DEPARTMENT OF THE INTERIOR NATIONAL PARK SERVICE

# NATIONAL REGISTER OF HISTORIC PLACES INVENTORY -- NOMINATION FORM

FOR	NPS	USE	ONLY	***	, i
	-				

RECEIVED

DATE ENTERED

CONTINUATION SHEET

ITEM NUMBER

PAGE 4

the shed at the northeast corner of the barn. They are responsibly, if unknowingly, carrying out the provisions of Simon Lillibridge's will\* that his buildings should be kept in good repair.

The final element in the Simon Lillibridge farm complex is the family cemetery, now designated Rhode Island Historical Cemetery, Exeter #6, located about 250 feet south of the house on a grassy rise at a bend in the road. It is defined on all sides by a fence of iron rails set between tapering cut granite posts, and a granite retaining wall bounds the southeast corner where the land falls away. The cemetery contains about a dozen burials, the earliest being that for Simon's mother Sarah, who died in 1817. Simon's father, Gardiner, was interred here in 1834, as were other family members including Simon's brother Wanton, in 1819, and Simon himself in 1876. All the graves are marked by the simplest of nineteenth-century granite markers, some with roundarched heads.

<sup>\*</sup>First draft of will, 1870

พ.ศ No. 10-300a ใหร 10-74)

\*\*\* UNITED STATES DEPARTMENT OF THE INTERIOR NATIONAL PARK SERVICE

FOR NPS USE ONLY

RECEIVED .

# NATIONAL REGISTER OF HISTORIC PLACES INVENTORY -- NOMINATION FORM

DATE ENTERED

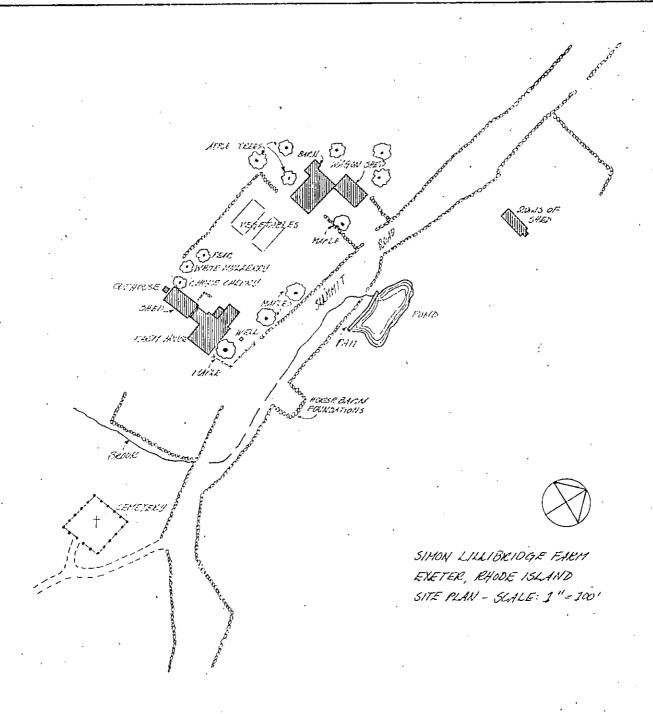
CONTINUATION SHEET

4

ITEM NUMBER

PAGE:

ς



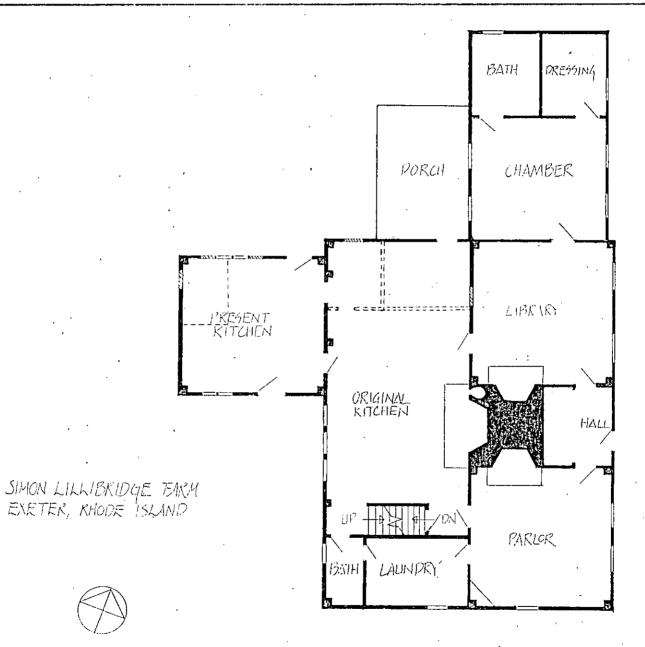
ъж€съ 19-300a

UNITED STATES DEPARTMENT OF THE INTERIOR NATIONAL PARK SERVICE

# NATIONAL REGISTER OF HISTORIC PLACES INVENTORY -- NOMINATION FORM

FOR NPS USE ONLY		 <u>-</u>	
RECEIVED			
DATE ENTERED	•		

CONTINUATION SHEET 5 ITEM NUMBER 7 PAGE 6



#### AREAS OF SIGNIFICANCE -- CHECK AND JUSTIFY BELOW

ARCHEOLOGY PREHISTORIC	COMMUNITY PLANNING	LANDSCAPE ARCHITECTURE	RELIGION
ARCHEOLOGY-HISTORIC	CONSERVATION	LAW	SCIENCE
XAGRICULTURE	ECONOMICS	LITERATURE	SCULPTURE
XARCHITECTURE	EDUCATION .	MILITARY	_SOCIAL/HUMANITARIAN
ABT	ENGINEERING	<u></u> MUSIC	THEATER
COMMERCE	EXPLORATION/SETTLEMENT	PHILOSOPHY	TRANSPORTATION
COMMUNICATIONS	:INDUSTRY	POLITICS/GOVERNMENT	_OTHER (SPECIFY)
	INVENTION .		
	XAGRICULTURE XARCHITECTUREARTCOMMERCE	ARCHEOLOGY-HISTORICCONSERVATION  XAGRICULTUREECONOMICS  XARCHITECTUREEDUCATION ARTENGINEERING COMMERCEEXPLORATION/SETTLEMENT COMMUNICATIONSINDUSTRY	ARCHEOLOGY-HISTORICCONSERVATIONLAW  XAGRICULTUREECONOMICSLITERATURE  XARCHITECTUREEDUCATIONMILITARY ARTENGINEERINGMUSIC COMMERCEEXPLORATION/SETTLEMENTPHILOSOPHY COMMUNICATIONSINDUSTRYPOLITICS/GOVERNMENT

SPECIFIC DATES

PERIOD

BUILDER/ARCHITECT

#### STATEMENT OF SIGNIFICANCE

The importance of Simon Lillibridge Farm lies only tangentially in the particular histories of the successive families who lived and farmed here. The property's prime significance rests in its physical evolution and its present remarkable state of preservation, in the completeness of its complex of buildings and in the presence of longestablished landscape elements, including stone walls, fruit trees, and the small family cemetery. All of these features provide a potentially rich source for the study of agricultural existence on a family farm in the hard-scrabble hill towns of western Rhode Island in the nineteenth century.

The history of the house itself remains inconclusive despite a fairly extensive search through Exeter land and probate records. land of the farm, 200 acres when Simon Lillibridge owned it, was acquired by him through two purchases of a hundred acres each, one in 1810 and another in 1818. Neither deed of sale mentions any buildings whatsoever. It seems highly probable, however, that the house, at least, was on this site before 1817, when the first burial in the family cemetery took place. The lack of reference to buildings in the land evidence becomes very puzzling when viewed in light of the physical fabric of the house, which seems to date from the eighteenth Such interior details as the hand-hewn framing, accordion lathe, and the fairly heavy quarter-round moulded eges of the doorframes and cornerpost casings; such exterior stylistic elements as the slight asymmetry of the five-bay facade, the beaded cornerboards, and the complex moulding of the fragments of original cornice and return moulding still remaining; and above all, the low ceilings inside -- eighty inches from the floor to the bottom of the kitchen ceiling joists -- argue strongly for an eighteenth-century date. Although later woodwork and the cut granite foundation facing above ground suggest a construction date in the first decades of the nineteenth century, the rest of the house seems earlier.

One plausible explanation, which also makes sense of the unusual replacement of ceiling joists in the north front room and hall, is that the house may have been moved to this location by Simon Lillibridge after his first hundred-acre purchase in 1810. The sturdiness and

ാത് No. 10-300a Sev. 10-74)

UNITED STATES DEPARTMENT OF THE INTERIOR NATIONAL PARK SERVICE

# NATIONAL REGISTER OF HISTORIC PLACES INVENTORY -- NOMINATION FORM

FOR NPS USE ONLY		
Profive D		•
RECEIVED	1	· .
DATE ENTERED	· ,	 

CONTINUATION SHEET

6

ITEM NUMBER

PAGE

2

handsomeness of his outbuildings, particularly when contrasted with the plainness of the house, suggest that Simon's priorities lay with the land and the buildings required to make it produce, not with residential ease and elaboration. A sentence from his obituary, published in the local newspaper, the Wood River Advertiser, January 18, 1877, supports this contention: "He was a man worthy of imitation in all his business, in his agricultural pursuits every thing was done in order, with neatness and in its season."

To judge from the 1850 census, Simon Lillibridge's "homestead farm" was a relatively prosperous one for Exeter. In addition to raising comparatively high yields of such staples as Irish potatoes, hay, and orchard products, the farm produced, from five "milch cows," 250 pounds of butter and 400 pounds of cheese, a substantial amount when compared to production of other farms in the community. Simon Lillibridge was a fairly wealthy man for his community: his will reveals that he has sizeable savings accounts in several Rhode Island and Connecticut banks and his real estate holdings were many and constantly changing. He was locally referred to as "Esquire," in deference, apparently, not only to his material well-being, but also to the fact that he served as a notary public and as Justice of the Peace. (Simon Lillibridge's signature as Justice of the Peace appears throughout the 1850 Federal Census return for Exeter, attesting to certification that the census had been carried out properly.)

After Simon's death in 1876, the "homestead farm" passed to his wife Sarah, thereafter devolving to their sons Christopher P. and Greene Lillibridge. They soon, however, in 1890, sold the property to Charles E. Bliven. According to local tradition, Mr. Bliven drank and ran the property down considerably before he forfeited it to John Barber in 1918. Walter Barber inherited the farm in 1922 and sold it in 1935 to a small family corporation which held the property until 1977, when the Lacoutures acquired a portion of it including the house and outbuildings.

The land was farmed intermittently at least as late as Charles Bliven's ownership and perhaps as late as 1935; the unusually good condition of the outbuildings suggests that they were used fairly consistently well into this century. Fortunately, although the farm was owned primarily as a summer home after 1935 and only limited agricultural use was made of the land, Johnnycake Acres, Incorporated,

ngt No. 10<sub>2</sub>300a

UNITED STATES DEPARTMENT OF THE INTERIOR NATIONAL PARK SERVICE

FOR NPS USE ONLY

RECEIVED

DATE ENTERED

### NATIONAL REGISTER OF HISTORIC PLACES INVENTORY -- NOMINATION FORM

CONTINUATION SHEET

ITEM NUMBER

PAGE

3

made a conscious decision to maintain the outbuildings. This is a rare and happy circumstance, for outbuildings, once their use is discontinued, become a luxury to maintain. Sturdy construction is not the prime factor in their preservation; use and maintenance are.

Whatever specific facts of family history and farm life future research may reveal, the over-riding importance of Simon Lillibridge Farm is its survival as an almost intact physical entity. It is among the finest early nineteenth-century, hill-town farm complexes remaining in Rhode Island today.

\* UNITED STATES DEPARTMENT OF THE INTERIOR NATIONAL PARK SERVICE

	٠	RECEIV	ΈĎ
LACES			

## NATIONAL REGISTER OF HISTORIC PLACES INVENTORY -- NOMINATION FORM

8 .

DATE ENTERED

FOR NPS USE ONLY

**CONTINUATION SHEET** 

ITEM NUMBER

PAGE 2

Lam, Mrs. William C. Interview, September, 1978.

Lorenson, Donald S. Interview, September, 1978.

U. S. Census, Rhode Island, Exeter, 1810, 1820, 1850, and 1860, esp. 1850 "Productions of Agriculture."

Wood River Advertiser, pub'd at Hope Valley, Rhode Island, v. 2
# 3, Jan. 18, 1977.

# 4 Ownership (continued)

Ownership of Rhode Island Historical Cemetery, Exeter # 6

The Memorial Hospital c/o The Trustees Prospect Street Pawtucket, R.I. 02860

The Rhode Island Hospital c/o The Trustees 593 Eddy Street Providence, R.I.

Home for Aged Women c/o The Trustees 180 George M. Cohan Boulevard Providence, R.I. 02906

Young Men's Christian Association of Greater Providence c/o The Trustees 160 Broad Street Providence, R.I. 02903

Young Women's Christian Association of Greater R.I. c/o The Trustees 62 Jackson Walkway Providence, R.I. 02903

The Heirs of Greene Lillibridge c/o Daniel Thurston Lillibridge Scotland Road Norwich, Connecticut

### MAJOR BIBLIOGRAPHICAL REFERENCES

States. T	, A.M. <u>The</u> he Tuttle (	Lillibridge Company, Prin	Family an ters, Rut	d Its Bra land, Ver	mond,	in the U 1915.	Inited
Exeter, Town Book 8, pa	of. Land ge 166.	Evidence, pa	rticularl ·			528 and ion Shee	t 6
GEOGRAF  ACREAGE OF NOT  UTM REFERENCE	MINATED PROPERTY	<b>TA</b> approximatel	y 38 acre	S			
ZONE EAS C 1 9 2		1, 610,514,7,0 ORTHING 1,6 0,5 3,9,0 ON		2   7   4   0   4   1 EASTING 2   7   3   4   0	NORTH		<del></del> ·
		portion of pl	at 66, 1o	t 10.			
•		• .					
LIST ALL	STATES AND COL	INTIES FOR PROPERTIE	ES OVERLAPPIN	G STATE OR CO	DUNTY BOU	NDARIES	<del></del>
STATE		CODE	COUNTY			CODE	
STATE		CODE	COUNTY			CODE	<u> </u>
PARODM DD	TO ADED DI	7					
ORGANIZATION	Ancelin V.	Lynch, Natio		DA1	TE	her. 197	7.8
NAME / TITLE ORGANIZATION	Ancelin V.	Lynch, Natio		nission TEL	Septem	ber, 197	78
NAME / TITLE ORGANIZATION R	Ancelin V.	Lynch, Natio ical Preserva it Street		nission TEL	Septem EPHONE 1-277-2		78
NAME / TITLE ORGANIZATION R STREET & NUMBER CITY OR TOWN	Ancelin V. R.I. Histor 150 Benef Providence	Lynch, Natio ical Preserva it Street	tion Comm	tel 400 sta	Septem Septem 1-277-2 TE Rhode CATIO	678 Island	78
NAME / TITLE ORGANIZATION R STREET & NUMBER CITY OR TOWN  STATE HI	Ancelin V. R.I. Histor 150 Benef Providence	Lynch, Natio ical Preserva it Street e  ESERVATION	TOFFICER	TEL 40.  STA	Septem Septem 1-277-2 TE Rhode CATIO	678 Island	78
NAME / TITLE  ORGANIZATION R  STREET & NUMBER  CITY OR TOWN  V STATE HI  NAT  As the designated S hereby nominate the criteria and procedure.	Ancelin V.  R.I. Histor  150 Benef  Providence  ISTORIC PR  THE EVALUATIONAL  State Historic Presernis property for inches	Lynch, Natio ical Preserva it Street e  ESERVATION ED SIGNIFICANCE OF T	IOFFICER HIS PROPERTY  ** tional Historic Pr	TEL 40. STA	Septem EPHONE 1-277-2 TE Rhode CATIO ATE IS: AL	678 Island <b>N</b>	5).1
NAME / TITLE  ORGANIZATION R  STREET & NUMBER  CITY OR TOWN  PSTATE HI  NAT  As the designated Shereby nominate the criteria and procedure of the criteria and procedure.	Ancelin V.  R.I. Histor  150 Benef  Providence  ISTORIC PR  THE EVALUATIONAL  State Historic Preser is property for includers set forth by the ENTATIVE SIGNATURE	Lynch, Natio ical Preserva it Street e  ESERVATION ED SIGNIFICANCE OF T STATE vation Officer for the Na	TION COMM  OFFICER  HIS PROPERTY  tional Historic Pregister and certify	TEL 40. STA  CERTIFI WITHIN THE ST LOC. eservation Act of that it has been	Septem EPHONE 1-277-2 TE Rhode CATIO ATE IS: AL f 1966 (Publem evaluated	678 Island <b>N</b>	5), l the
NAME / TITLE  ORGANIZATION R  STREET & NUMBER  CITY OR TOWN  22 STATE HI  NAT  As the designated S hereby nominate the criteria and procedule rederate repression to the criteria and procedule rederate re	Ancelin V.  R.I. Histor  150 Benef  Providence  ISTORIC PR  THE EVALUATIONAL  Contact Historic Presert is property for inchures set forth by the ENTATIVE SIGNATURE  The Historic Presert is property for inchures set forth by the ENTATIVE SIGNATURE  The Historic Presert is property for inchures set forth by the ENTATIVE SIGNATURE  The Historic Presert is property for inchures set forth by the ENTATIVE SIGNATURE	Lynch, Natio ical Preserva it Street e  ESERVATION ED SIGNIFICANCE OF T STATE vation Officer for the Na usion in the National Re National Park Service	TION COMM  OFFICER  HIS PROPERTY  X  tional Historic Pregister and certify  Officer	TEL 40. STA  CERTIFI WITHIN THE ST LOC. esservation Act of that it has been contained by the contained by th	Septem EPHONE 1-277-2 TE Rhode CATIO ATE IS: AL f 1966 (Public en evaluated	678  Island  N  ic Law 89-665 according to	5), l the
NAME / TITLE  ORGANIZATION R  STREET & NUMBER  CITY OR TOWN  12 STATE HI  NAT  As the designated S hereby nominate the criteria and procedule rederal repression to the criteria and procedule rederal reder	Ancelin V.  R.I. Histor  150 Benef  Providence  ISTORIC PR  THE EVALUATIONAL  Clonal  Clonal  Entate Historic Preser  Inis property for includences set forth by the  ENTATIVE SIGNATURE  HISTORIC  ENTATIVE SIGNATURE  HISTORIC  ENTATIVE PRO	Lynch, Natio ical Preserva it Street e  ESERVATION ED SIGNIFICANCE OF T STATE vation Officer for the Nausion in the National Re National Park Service  Preservation	tion Comm  OFFICER HIS PROPERTY  tional Historic Pregister and certify Officer  THE NATIONA	TEL 40. STA  CERTIFI WITHIN THE ST LOC. esservation Act of that it has been contained by the contained by th	Septem EPHONE 1-277-2 TE Rhode CATIO ATE IS: AL f 1966 (Publish evaluated	678  Island  N  ic Law 89-665 according to	5), l the




Warren Jagger, Photographer August, 1978 Negative: Rhode Island Historical Preservation Commission

View of the house from the southeast.



Warren Jagger, Photographer August, 1978 Negative: Rhode Island Historical Preservation Commission

View of house, with outhouse and shed in foreground, from the west southwest.



Warren Jagger, Photographer August, 1978 Negative: Rhode Island Historical Preservation Commission

South front parlor (now a bedroom): view of the mantel from the southwest.




Warren Jagger, Photographer August, 1978 Negative: Rhode Island Historical Preservation Commission

View of the kitchen fireplace from the location of the former buttery, looking southeast.



Warren Jagger, Photographer August, 1978 Negative: Rhode Island Historical Preservation Commission

View of the barn, looking north from the corner of the outhouse.



Warren Jagger, Photographer August, 1978 Negative: Rhode Island Historical Preservation Commission

View of the barn and wagon shed from the east.



Warren Jagger, Photographer August, 1978 Negative: Rhode Island Historical Preservation Commission

View inside the barn looking toward the eastern door with cow stalls on the right.

