city, town Providence

state Rhode Island 02903

United States Department of the Interior National Park Service

National Register of Historic Places Inventory—Nomination Form

For NPS use only

received

date entered

1. 14011	1e				
historic Sout	th Main Stree	t Historic	District		
and or common	N . A .				
2. Loca					
street & number	Cady, South	Main, and			A not for publication
city, town Co	ventry	N.A.		congressional di Hon. Claudine Sc	
state Rhode	Island	code 44	county	Kent	code 003
3. Clas	sification	1			
Category X district building(s) structure site object	Ownership public X private both Public Acquisitio in process being conside	on Access	ccupied k in progress	Present Use agriculture commercial educational entertainment government _X industrial military	museum park X private residence religious scientific transportation other:
4. Own	er of Pro				Other
	ner of Prople; see owne	perty	file at		Ottlet.
name Multip	ole; see owne	perty	file at		
name Multip street & number city, town	ole; see owne	perty rs list on	vicinity of	R.I.H.P.C.	Otto:
name Multip street & number city, town	ole; see owne	perty rs list on	vicinity of	R.I.H.P.C.	
name Multip street & number city, town	ole; see owne	perty rs list on	vicinity of	R.I.H.P.C.	
name Multip street & number city, town 5. Loca courthouse, regi	ole; see owne	rs list on egal De Coventry	vicinity of Scriptic Town Hall	R.I.H.P.C.	
name Multip street & number city, town 5. Loca courthouse, regi	ation of L	rs list on egal De Coventry	vicinity of Scriptic Town Hall	R.I.H.P.C. state	hode Island 028
name Multip street & number city, town 5. Loca courthouse, regi street & number city, town	ation of L stry of deeds, etc. 670 Flat	rs list on egal De Coventry River Road	scriptic	R.I.H.P.C. state	
name Multip street & number city, town 5. Loca courthouse, regi street & number city, town Co Repi Prelimi	ation of L stry of deeds, etc. 670 Flat	egal De Coventry River Road on in Ex	scriptice Town Hall	state State State State	

7. Description

Condition		Check one	Check one		,	
excellent _X good _X fair	deteriorated ruins unexposed	unaltered Xaltered	X original s	site date	1 p 11 a 2001 a 10 a 20 a 20 a 20 a 20 a 20	

Describe the present and original (if known) physical appearance


The South Main Street Historic District is a linear, residential district in the town of Coventry; it developed largely in the early and mid-nineteenth century and extends about one quarter mile between the South Branch of the Pawtuxet River at the north to a short distance south of Wood Street at the south. Twenty seven of the twenty nine major buildings along the street are residences. At the north end of the district, along the river, is an early twentieth-century factory occupying the site of an earlier mill building. A large metal structure near the north end of the district is the major intrusion.

Although there were six factories operating at one time near the district, few of the South Main Street houses were occupied by mill workers, but rather by people of various occupations -- a mill owner, a policeman, a carpenter, a doctor, farmers, the town clerk, and several dealers and manufacturers, including a carriage maker who had his shop on South Main Street. Reflecting this essentially working class population, most of the houses are plain vernacular structures that reflect their Federal, Greek Revival, or Victorian origins with only a minimum of architectural detail or decoration. Of the twenty-seven houses in the district, nine were erected during the Federal era, four were built in the Greek Revival style, eleven were built in mid-nineteenth century, most of these before 1850, and one dates from the late nineteenth century. There are four twentieth-century buildings, two 1920s bungalows, a mid-twentieth-century rural house, and a Veterans of Foreign Wars hall. There are no high-style or architect-designed houses and it is this characteristic of South Main Street--its almost solid line of simple, frame houses -- that makes it significant architecturally and historically.

South Main Street is located in the southern part of the village of Washington in the southeastern part of the town of Coventry in western Rhode Island. The northern end of South Main Street forms a T with Main Street, State Route 117, the principal road of the village and one of the town's main arteries. At the north end of the district, South Main Street crosses the South Branch of the Pawtuxet River over a bridge. The river was the site of about half a dozen factories in Washington village and supplied water power for mills at several sites downstream in Coventry and West Warwick. The south end of the street curves sharply before it joins Tiogue Avenue, State Route 3. Wood Street connects the northern part of South Main Street with Tiogue Avenue. Off South Main Street are side streets, all developed in the twentieth century. Both Main Street and Tiogue Avenue, at each end of South Main Street, are commercialized and heavily traveled.

(See Continuation Sheet #1)

National Register of Historic Places Inventory—Nomination Form



Continuation sheet

- 1

Item number

Page

INVENTORY OF BUILDINGS

Contributing structures are defined as those buildings constructed during the eighteenth, nineteenth, and early twentieth centuries when Washington was the major village in Coventry. Most buildings have been altered to some extent; they are defined as contributing if it appears that they could be restored to their original appearance.

Specific construction dates and names of original owners were readily available for only a few buildings. Names of earliest known owners, taken from old maps, have been assigned where appropriate. Approximate construction dates were determined by stylistic analysis and old maps.

Properties without street numbers have been included in the same order in which they appear on the street, and have been assigned numbers, which have been placed in parentheses.

Unless otherwise stated, all buildings are of wood-frame construction. Buildings which do not contribute to the significance of the historic district are marked by the prefix "NC."

CADY STREET

Schoolhouse (1844): A 3-room, clapboarded, 1-story, gable-roofed Greek Revival school building with a pedimented end gable, closed oculus, and a square belfry. Separate projecting enclosed entrances for boys and girls are set at both sides of the building.

SOUTH MAIN STREET

- Stillwater Company Mill (1914, and later): A 1- and 2-story, brick factory with a flat roof, walls of large multi-paned windows, and a large addition at the rear. The building, near the street, occupies the site of the Washington Company's woolen mill, also known as the Kilton Mill, built in 1833.
- John J. Kilton House (c. 1840): A $1\frac{1}{2}$ -story flank-gable house with a portico over the central entry, a 5-bay facade, and a large, 1- and 2-story ell at the rear. Now re-sided with aluminum. The house was once owned by the Washington Company.
- 17 <u>C.J. Battey House</u> (mid-19th century): A 2½-story, clapboarded, flank-gable house with a central entry in a 5-bay facade; a 1-story flat-roofed wrap-around porch at the front; a small brick center chimney

(See Continuation Sheet #2)

National Register of Historic Places Inventory—Nomination Form

For NPS use only received date entered

Continuation sheet 2

Item number 7

Page 3

South Main Street (cont.)

and a large 2½-story ell at the rear. In 1870 C.J. Battey, who resided here, was a Coventry policeman and a clerk at I. Andrews store.

- 21-23 G. Beard House (early 19th century): A 2½-story, clapboarded, flank-gable Greek Revival house, with paired brick interior chimneys; a central entry with a bracketed hood (a later addition), in a 5-bay facade; and a large rear ell with a 2-story spindlework porch at the right side.
 - Charles Morse, Jr., House (1827): A 2½-story flank-gable Federal house with two large brick interior chimneys, an asymmetrical 4-bay facade, a pedimented portico entry with side lights, corner quoins and a 2-story ell at the rear. Built by Charles Morse, Jr., in 1827, in 1870 it was the residence of W.A. Stone, a dealer in cattle, horses, carriages, sleighs, harnesses, whips, robes, and real estate.
 - 25 Bungalow (c. 1920): A 1½-story shingled bungalow set gable end to the street, with a large hip-roofed dormer and a porch formed by the roof overhang in the front.
 - (30) House (mid-20th century): A 3-bay, 1½-story, flank-gable house with NC attached garage.
- Veterans of Foreign Wars Hall, Post 9404 (mid-19th century, mid-20th century): The north side of this two-part structure, a 2-story, hiproofed, heavily-altered, early to mid-19th-century residence, was home to the Whipple family in the latter half of the 19th century. Henry Clay Whipple (1857-1909), farmer, lumber dealer, and auctioneer, -was a state representative and state senator. The south side is a mid-20th-century, 1-story, flat-roofed, aluminum-clad building, used by the Veterans of Foreign Wars Post 9404.
 - Dr. A. Tillinghast House (c. 1840): A 1½-story, Greek Revival house, set gable end to the street, with its entry at the left side of the front, a modern fixed-sash window at the right side of the front, and a shed roof dormer at the left side.
 - J.J. Kilton House (early 19th century): This fine 2-story clapboarded Federal house, with a handsome central entry with a closed fan and side lights, in a 5-bay facade, and a large ell at the rear, was the home of a local mill owner.

(See Continuation Sheet #3)

National Register of Historic Places Inventory—Nomination Form

For NPS use only received date entered

Continuation sheet 3

Item number

Page 4

South Main Street (cont.)

- F. Baker House (mid-19th century): A 2½-story Greek Revival/Bracketed house, covered with clapboards and set gable end to the street; a 1-story, flat-roofed, wrap-around porch in front; entry at the left side of the 3-bay facade; two tall brick chimneys; and a large ell at the rear.
- Albert Keach House (c. 1775): A 1½-story clapboarded Colonial house, with a central entry, with side lights, in a 5-bay facade; a brick center chimney; and a 1-story wing at the right side, rear. The house was in the Keach family in the latter part of the 19th century and the early 20th century.
- (49) W.F. Miller House (mid-19th century): A 1½-story, 3-bay, clapboarded end-gable house, with entry at the right side, front, and a small, brick chimney at the ridge. In 1870 this house was the home of W.F. Miller, manufacturer and dealer in heavy and light harnesses, robes, whips, cards, combs, and brushes.
- 54-56 J.T. Miller House (early 19th century): A 1½-story, flank-gable Federal house with a central entry with a 2-light transom and pilasters, in a 5-bay facade, and a large ell at the rear.
 - 55 Wayne Whitman House (c. 1920): A 1½-story cottage, set back from the road atop a hill; it is largely screened from view by evergreens.
 - 58 J.T. Miller House (early 19th century): A 2-story Federal/Greek Revival house, two bays wide and set gable end to the street, with an entry at the left side of the front, and a brick center chimney.
 - Whipple House (c. 1840): A 1½- and 2½-story Greek Revival house with a slightly recessed central entry in a 5-bay facade; aluminum siding; a large, brick, center chimney; and a 1-story ell at the right side, rear. The house has been in two families since it was built.
 - A.E. Keach House (late 19th century): A 1½-story, clapboarded house with a central entry, with a hood, in a 5-bay facade, and 1-story flanking wings.
 - 66 A.M. Sweet House (early 19th century): A 1½-story aluminum-sided Federal house with a central entry with a 5-light transom in a 5-bay facade and an ell at the right side, rear.

(See Continuation Sheet #4)

National Register of Historic Places Inventory—Nomination Form

For NPS use only received date entered

Continuation sheet 4

Item number

Page 5

South Main Street (cont.)

- 70 House (mid-19th century): A 1½-story, 3-bay, aluminum-sided house with a central entry under a hip-roofed portico; a 3-bay facade; and a small brick center chimney.
- S. Champlin House (late 18th/early 19th century): A 1½-story, shingled Federal house with a central entry in a 5-bay facade; a large brick off-center chimney; and a flanking gable roof.
- J. Waite House (mid-19th century): A 1½- and 2½-story clapboarded house, with a high basement at the rear; a central entry in a 5-bay facade; and two gabled dormers in front.
 - Fones House (c. 1784): A 1½-story clapboarded Federal house with an asymmetrical, 5-bay facade; flanking gable roof; porticoed entry with a curved roof; and a small off-center chimney.
 - 83 S.W. Griffin House (early 19th century): A 1½-story shingled house with a central entry in a 5-bay facade; a small, brick chimney near the center; and a tall, 1½-story wing at the right rear.
 - 93 G. Franklin House (mid-19th century): A 1½-story clapboarded duplex with two separate entries at the center of a 6-bay facade, and 2 brick interior chimneys.
- 94-96 W. Mathewson House (early 19th century): A 1½-story shingled Greek Revival house with a central entry in a 5-bay facade; a small brick chimney at the right side; and a small ell at the right side, rear.
 - 97 J.S. Tarbox House (mid-19th century): A 1½-story clapboarded house, set gable end to the street, with a hooded entry at the right side and a small brick chimney near the center. In 1894, Henry T. Whitman had his carriage manufactory here, behind the house.
 - Rogers House (early-mid-19th century): A 1½-story clapboarded house with a "salt box" roof; an asymmetrical 5-bay facade; and a large brick center chimney.

WOOD STREET

4 House (1784): A 1½-story flank-gable clapboarded house with a transomlighted entry near the center of a 5-bay facade; a large brick center chimney; a large shed dormer across the front; and a small wing at the left front.

National Register of Historic Places Inventory—Nomination Form

For NPS use only
received
date entered

Continuation sheet 4A

Item number

Page 5A

The buildings of the South Main Street Historic District are ranged along the east and west sides of South Main Street. As a transportation corridor South Main Street has historical significance—it has carried traffic between the Country Road (running from Apponaug to Connecticut) and the road from Coweset to Hopkins Hollow since at least the early nineteenth century. In addition, the road is the organizing principle of the historic district: the buildings inventoried above are set along the road, are oriented toward it, and derive much of their significance from their uniformity of siting and their relationship to each other and the road. The actual road surface, however, appears to have been altered and resurfaced within recent times and, thus, does not appear to retain integrity.

Building count:

27 buildings

8. Significance

Period prehistoric 1400–1499 1500–1599 1600–1699 1700–1799 X 1800–1899 X 1900–	Areas of Significance—C archeology-prehistoric archeology-historic agriculture X architecture art commerce communications	community planning conservation conservation economics education engineering exploration/settlement	military _ music _ philosophy	religion science sculpture social/ humanitarian theater transportation X other (specify) community de-
Specific dates	yarious, see_inventory	Builder Architect Unknow	n	velopment

Statement of Significance (in one paragraph)

The South Main Street Historic District is significant as a well preserved fragment of Washington, the leading village in the town of Coventry; for its ability to document the appearance of a western Rhode Island village which developed over the course of the late eighteenth, nineteenth, and early twentieth centuries; and for the quality of its vernacular houses which represent the various types built throughout the period of significance.

The district is a relatively intact residential neighborhood that developed along South Main Street in the early years of the settlement of Washington village. Washington is one of many Rhode Island villages that started around a grist and saw mill site or a highway then experienced its period of greatest growth and development in association with the establishment of textile factories, beginning in the early nineteenth century. The village development pattern that included stores, banks, taverns, a post office, churches, and schools, as well as a variety of residential buildings, following in the wake of factory construction, is a common one in the state. In Washington, most of these public and private institutions were built along Main Street. South Main Street, except for a factory at its northern end, became an almost exclusively residential street, and has remained so to the present.

South Main Street's character is further reinforced by the architectural quality of its constituent buildings that are, with a few exceptions, stylistically plain or vernacular. Its significance lies in its tightly-knit streetscape, its uniformity of siting and massing, and its strong nineteenth century identity. It is a well-preserved slice of history.

The houses set along both sides of South Main Street are good examples of the Federal, Greek Revival, and Victorian styles in their vernacular modes. Most are rectangular, box-like, wood frame structures; their stylistic references usually limited to entryway treatments. Though plain, they are testimony to the skill of Rhode Island's anonymous country builders.

Little building took place here after about 1860, and the few later buildings are architecturally compatible with their predecessors. Despite radical changes on Main Street at the center of the village--destruction of old buildings and construction of new ones, especially commercial

(See Continuation Sheet #5)

National Register of Historic Places Inventory—Nomination Form

For NPS use only received date entered

Continuation sheet

5

Item number

8

Page 2

structures -- South Main Street has survived as a rare streetscape and an important artifact of the town's history.

Coventry, originally part of the town of Warwick, was laid out in four tracts between 1701 and 1735. In 1741, Coventry was incorporated as a town, and about that time roads were laid out from Narragansett Bay to interior Rhode Island and Connecticut. The Country Road, established by the General Assembly in 1742-43, was laid out from Apponaug through Centreville, Quidnick, Washington, and over Bowen's Hill to Connecticut. Another highway connected the old settlement of Warwick at Coweset, on the Bay, with Tiogue, Maple Root, and Hopkins Hollow in western Coventry. The site of Washington village thus lay between these two major east-west roads.

Eighteenth century Coventry was dominated by agriculture. and their families comprised most of the population. The scattered farmsteads were serviced by small, water-powered grist mills that ground grain, mostly corn, and by saw mills that manufactured lumber used in the construction of buildings. Francis and Thomas Brayton, the first recorded settlers in what is now Washington, came here from the Island of Rhode Island (Aquidneck Island), and in 1765 they purchased a large tract of land. Each man built a grist mill on the opposite bank of the river near the present bridge. Thomas Brayton later had a fulling mill, and there was also a saw mill operating here in the eighteenth century. Another fulling mill was established by Judge Stephen Potter. settlement, known as Braytonville at that time, had five houses in 1795. Potter's house, no longer standing, was probably located on South Main Street, then merely a cart path connecting the two east-west highways; the other houses were north of the river. In 1797, Henry Whitman purchased from Thomas Brayton two grist mills, a saw mill, a fulling mill, and half the water power here; the other half was owned by Judge Isaac Johnson and William F. Potter.

At the turn of the eighteenth century, Braytonville was still a hamlet, but the industrial revolution that started with the Slater Mill in Pawtucket, Rhode Island, in 1793, was about to sweep through rural Rhode Island. In 1806, the first textile mill in Coventry was established along the South Branch of the Pawtuxet at neighboring Anthony Village. Within the next fifteen years, another five textile factories were erected in Coventry. In Braytonville, Henry Whitman sold his mill property and water rights to Peleg Wilbur, Colonel George Arnold, Caleb Kilton, and John Bissell in 1809. They formed the Washington Manufacturing Company, which gave the village its name.

The Washington Company built its first mill about 1810 at the intersection of Main and South Main streets. Its fifteen hundred spindles made it a relatively large factory for the time. Another mill was

National Register of Historic Places Inventory—Nomination Form

For NPS use only received date entered

Continuation sheet

6

Item number

Page 3

erected about 1810 by Thomas Whipple and Colonel Peleg Wilbur. A small wooden structure along the south side of the river downstream from the bridge, it manufactured yarn and cotton cloth. About 1813, Hines and Arnold constructed a two-story machine shop which employed sixty men in the manufacture of machinery for the factories of the Pawtuxet Valley. As Cole reported in his 1889 history, "The factories and this machine shop made Washington one of the livliest villages in Rhode Island."

In 1818, the Bank of Kent was incorporated. It was located at the northwest corner of South Main and Bank streets at the north end of the district. The bank failed in 1867; its building is no longer extant. A store was established at a very early date, as was a tavern, referred to as Brayton's Tavern, and many houses were built. Judging by architectural styles there were ten houses erected along South Main Street before c. 1830, nine of them within the district; they include modest one-and-a-half-story cottages and some larger two-and-a-half-story houses.

The Hines and Arnold Machine Shop failed after a few years; it was operated by a number of men, including Russell Chace, and became known as Chace's Mill. In 1826, the Washington Company's factory was destroyed by fire; it was rebuilt in 1827 in an enlarged form. The two- and three-story structure operated between four and five thousand spindles. Thomas Whipple built a mill in about 1828.

In 1831, when the village was identified as "Washington Factories," the Washington Methodist Church was erected on Main Street by a society that was organized in 1823. About 1833, John J. Kilton crected a two-story building, operating about thirteen hundred spindles, along the south bank of the river and along South Main Street, opposite the Washington Mill. A school house was built in 1844 on Cady Street, just off South Main Street, to serve the growing population in this area. Along South Main Street, about fifteen houses date from this period.

The Coventry National Bank was established along Main Street in 1852, and in 1856, the Hartford, Providence, and Fishkill Railroad began service through the village, its tracks running through the northern part of Washington. Benjamin Moon built a factory along Main Street, which took his name, and he also purchased another small factory across the river for use as a saw and shingle mill.

In 1862, J.E. Kilton owned the two Washington Company factories, one on Main, one on South Main Street. The Bank of Kent stood nearby and South Main Street was lined with an almost solid row of houses from the river to beyond Wood Street. By 1870, Main Street also was lined almost solidly with buildings which included a town clerk's office, a store and

National Register of Historic Places Inventory—Nomination Form

For NPS use only received date entered

Continuation sheet 7

Item number

Page 4.

post office, another store, and the Methodist church. Four mills were operating. Kilton's Mill north of the river, with fifteen hundred spindles and twenty-three employees, bleached shirtings; the cotton mill across the river, with forty-five hundred spindles, was run by sixty-two workers. Benjamin Moon's factory along Main Street operated thirteen hundred spindles and employed twenty hands in the manufacture of twines and warps, and the Chace Mill Company, along the river, with twenty-seven hundred spindles and thirty-eight workers, manufactured cotton printing cloth. In 1872, the Coventry Savings Bank was incorporated. At about this time, South Main Street contained a mixture of inhabitants. Among the most prominent were the owner of the Kilton Mill, a state senator, and the town clerk; others included carriage manufacturers and dealers in coal, wood, harnesses, and other implements and goods, doctors, farmers, grocers, a carpenter, and a policeman.

In the 1860s, Washington was Coventry's largest and most prosperous village, a thriving rural center. In 1878, however, only Moon's mill was operating; the others were idle. Noah Arnold, in his 1888 account of the Pawtuxet Valley, said that the village, with between eight hundred to a thousand inhabitants, had three factories running. The Chace factory, he reported, had burned a few years earlier. Only one house was erected in the district during the latter part of the nineteenth century.

In 1907, the Moon Mill burned, but the Washington Company mills continued operating. A 1937 guide to Rhode Island described Washington as a thriving community with a population of twelve hundred and containing several mills that manufactured lace, cotton, and woolen goods. Some time after this, the large mill on Main Street was demolished; its site is now occupied by a gasoline station; other buildings in the center of the village, most built before 1860, were demolished to make way for commercial buildings in the mid-twentieth century. The Kilton Mill on South Main Street was replaced in 1914 by the Stillwater Company Mill, a typical structure of its era, of brick, with large windows and a flat roof. In the South Main Street District, four buildings--two early-twentieth-century-cottages, or bungalows, a mid-twentieth-century ranch house, and a Veterans of Foreign Wars meeting hall were added to the streetscape.

Today, Washington continues its role as the town's most important village, and includes a new town hall, churches, and many commercial establishments, some in a mid-twentieth-century plaza at the village center; South Main Street, as in the past, remains a relatively quiet, residential neighborhood, the best preserved section of the old village and a readily identifiable concentration of historic buildings. Its

(See Continuation Sheet #8)

5

National Register of Historic Places Inventory—Nomination Form

For NPS use only received date entered

Continuation sheet 8

Item number

Page 5

nineteenth-century streetscape remains essentially intact, conveying to the traveler along the street a sense of passing through a distinctive place.

9. Major Bibliographical	References
Barber, Ardis & Bates, Frank G. Ho Our Town. (Souvenir Booklet-	ow Coventry Came to Be and Coventry: Bicentennial) 1941,
	(See Continuation Sheet #9)
10. Geographical Data	,
Acreage of nominated property C. B. acres Quadrangle name <u>Crompton</u> , R.1. UTM References	Quadrangle scale 1:24,000
A 1 9 2 8 6 4 0 0 4 6 1 8 3 2 0 Zone Easting Northing	B 1 9 2864110 46178810 Zone Easting Northing
c [1,9] [2] 8,6 [2,6,0] [4,6] 1,7 8,8,0] E [1,9] [2] [3,6] [4,6] 1,7 8,8,0] G [1,9] [2] [3,6] [4,6] 1,7 8,8,0]	D 1,9 2 8,6 2,1,0 4,6 1,8 3,2,0 F H
Verbal boundary description and justification	
	(See Continuation Sheet #10)
List all states and counties for properties overlap	oping state or county boundaries
state code	county code
state code	county
11. Form Prepared By	
name/title Walter Nebiker, Principal	Historic Preservation Planner
organization R.I. Historical Preservati	on Comm, date
street & number 150 Benefit Street	telephone 401-277-2678
clty or town Providence	state Rhode Island 02903
	rvation Officer Certification
	tocat the National Historic Preservation Act of 1966 (Public Law 89– National Register and certify that it has been evaluated
For NPS use only	
I hereby certify that this property is included in the I	National Register
Keeper of the National Register	date
Attest:	date

National Register of Historic Places Inventory—Nomination Form

For NPS use only received date entered

Continuation sheet 9

Item number

Page 2

- Cole, J.R. History of Washington and Kent Counties. New York. 1889.
- Fowler, A.N. Rhode Island Mill Towns. Pencil Points 17:5, 1936.
- Greene, Welcom Arnold. The Providence Plantations for 250 Years. Providence, 1886.
- Hall, Joseph Davis, (ed.). Biographical History of the Manufacturers and Business Men of Rhode Island. Providence, 1901.
- Harpin, Mathias P. Prophets in the Wilderness: A History of Coventry, Rhode Island. (Vol. 1) Oneco, Conn., 1974.

National Register of Historic Places Inventory—Nomination Form

For NPS use only

received

date entered

Continuation sheet 10

Item number 10

Page 1

The boundary of the South Main Street Historic District, as drawn, encompasses the residential neighborhood which grew up along the street from the late eighteenth through the early twentieth centuries and excludes, as much as is possible, non-contributing properties. All of the district's buildings, except for a school on Cady Street and 4 Wood Street, are located on South Main Street. The north boundary, at the river, represents a distinct change in patterns of development; the side streets running east and west from South Main Street are lined with later buildings; the southern bound is the least distinct, but, in general, the houses which line South Main Street south of the district line are later than those included within the district.

The boundary begins at the northeast corner of lot 30, assessor's plat 24, moves south to Bank Street, east along the south line of 30, across Bank Street to the northeast corner of 200, south and west along the back lines of 200, 199, and 198, along a line drawn from the southwest corner of 198 to the northwest corner of 196 (crossing 197), along the west line of 196, crossing Cady Street, along the west bound of 189, around (and excluding) 188, along the west line of 187, crossing Sunapee Court, then along the west bounds of 273, 272, 260, 259, and 258, along the south line of 258, crossing South Main Street; from there along the south line of 119, crossing Wood Street, along the south lines of 72 and 70, along the east lines of 70, 61, 60, 59, 58, 57, 56, 69, 41, 34, and 33, west along the north line of 33, across South Main Street, along the east line of 30 to the Pawtuxet River, then west to the point of beginning.

National Register of Historic Places Inventory—Nomination Form

For NPS use only

received

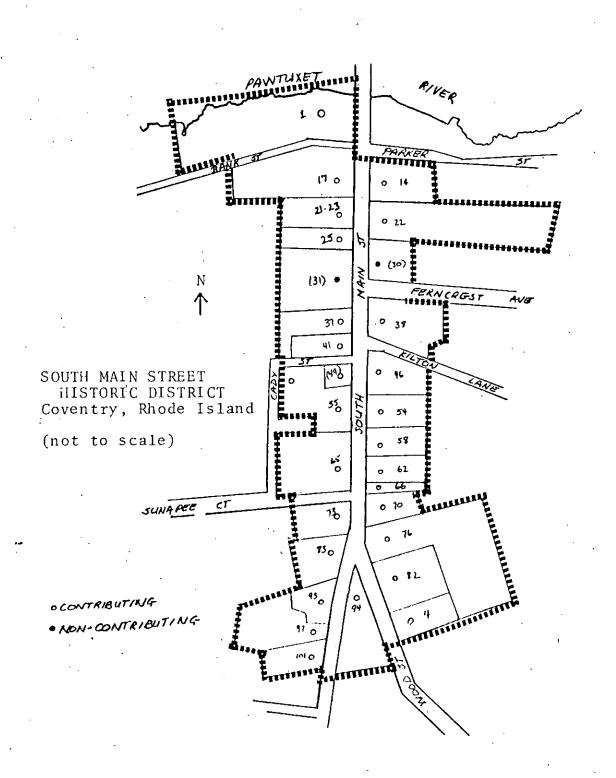
Salt delican

date entered

Continuation sheet 1.

Item number 10


age



9. Ma	ior	Biblio	graphical	Reference	es
-------	-----	--------	-----------	-----------	----

Barber, Ardis & Bates, Frank G. How Coventry Came to Be and Coventry:
Our Town. (Souvenir Booklet--Bicentennial) 1941.

	(See Continuation Sheet #9)
10. Geographical Data	
Acreage of nominated property $\underline{c.8}$ acres Quadrangle name $\underline{Crompton, R.I.}$	Quadrangle scale $1:24,000$
A 1 9 2 8 6 4 0 0 4 6 1 8 3 2 0 Porting	B 1 9 286 4110 46117 8810 Zone Easting Northing
c 1,9 2 8,6 2,6,0 4,6 1,7 8,8,0 E	D[1,9] [2 8,6 2,1,0] [4,6 1,8 3,2,0] F
Verbal boundary description and justification	*
•	(See Continuation Sheet #10)
List all states and counties for properties over	rlapping state or county boundaries
state code	county code
state code	county code
11. Form Prepared By	
	al Historic Preservation Planner
organization R.I. Historical Preserva street & number 150 Benefit Street	telephone 401-277-2678
	state Rhode Island 02903
12 State Historic Pres	servation Officer Certification
The evaluated significance of this property within the national state	
As the designated State Historic Preservation Officer 665), I hereby nominate this property for inclusion in according to the criteria and procedures set forth by State Historic Preservation Officer signature	r for the National Historic Preservation Act of 1966 (Public Law 89- the National Register and certify that it has been evaluated the National Park Service.
title	date 12/18/85
For NPS use only I hereby certify that this property is included in	
	date
Keeper of the National Register	
Attest: Chief of Registration	date .
Ciliet of negistration	



Photographer: Walter Nebiker
Date: January, 1985
Negative filed at: Rhode Island Historical
Preservation Commission

View: 1 South Main Street, from southeast.



Photographer: Walter Nebiker
Date: January, 1985
Negative filed at: Rhode Island Historical
Preservation Commission

View: South Main Street, west side, 17 South Main Street in foreground.




Photographer: Walter Nebiker
Date: January, 1985
Negative filed at: Rhode Island Historical
Preservation Commission

View: South Main Street, west side; from far left to right, 31, 25, 21-23, and 17 South Main Street.



Photographer: Walter Nebiker
Date: May, 1985
Negative filed at: Rhode Island Historical
Preservation Commission

View: 38 South Main Street, west elevation.



Photographer: Walter Nebiker
Date: January, 1985
Negative filed at: Rhode Island Historical
Preservation Commission

View: South Main Street; from left to right, numbers (49), 41, and 37, from southeast.



Photographer: Walter Nebiker
Date: January, 1985
Negative filed at: Rhode Island Historical
Preservation Commission

View: South Main Street; from left to right, numbers 54, 58, and 62, from the northwest.



Photographer: Walter Nebiker
Date: January, 1985
Negative filed at: Rhode Island Historical
Preservation Commission

View: 62 South Main Street, from the southwest.



Photographer: Walter Nebiker

Date: January, 1985 Negative filed at: Rhode Island Historical

Preservation Commission


View: South Main Street; number 65 on right, number 73 on left, form the northeast.



Photographer: Walter Nebiker Date: January, 1985 Negative filed at: Rhode Island Historical

Preservation Commission

View: South Main Street; from right to left, numbers 66, 62, 58, and 54, from the southwest.



Photographer: Walter Nebiker
Date: January, 1985
Negative filed at: Rhode Island Historical
Preservation Commission

View: South Main Street; from right to left, numbers 93, 97, and 101, from the northeast.

National Register of Historic Places Inventory—Nomination Form

For NPS use only received date entered

Continuation sheet

Item number

Page

