NATIONAL REGISTER OF HISTORIC PLACES INVENTORY -- NOMINATION FORM



SEE INSTRUC	CTIONS IN HO	W TO COMPLET	E NATIONAL RE	GISTER FORMS
ТҮРЕ	EALL ENTRIES	5 COMPLETE A	PPLICABLE SE	CTIONS

NAME	<u>, 28,5,4,5,5, , , , , , , , , , , , , , , , </u>	· · · · · · · · · · · · · · · · · · ·		
HISTORIC				
Jose	eph Jeffrey House			
AND/OR COMMON				
2 LOCATION		· · · · · · · · · · · · · · · · · · ·		
STREET & NUMBER				
Town House	e Road		NOT FOR PUBLICATION	
City, TOWN		VICINITY OF	congressional distric #2 Hon. Edward Be	
<u>Charlestov</u> STATE	νn	CODE	COUNTY	CODE
Rhode Isla		4.4		009
3 CLASSIFIC	ATION	•		
CATEGORY	OWNERSHIP	STATUS	PRESE	NTUSE
DISTRICT	PUBLIC	OCCUPIED	AGRICULTURE	MUSEUM
\underline{X} BUILDING(S)	X_PRIVATE	X_UNOCCUPIED		PARK
STRUCTURE		WORK IN PROGRESS		_XPRIVATE RESIDENC
SITE OBJECT	PUBLIC ACQUISITION	ACCESSIBLE X_YES: RESTRICTED		RELIGIOUS SCIENTIFIC
	BEING CONSIDERED	YES: UNRESTRICTED	INDUSTRIAL	TRANSPORTATION
	· · · · · · · · · · · · · · · · · · ·	N0	MILITARY	OTHER:
OWNER OF	PROPERTY		· · · · · · · · · · · · · · · · · · ·	
NAME	 	· .		
	Anne Marshall	·		<u> </u>
STREET & NUMBER	lleeder brock Deed			
CITY, TOWN	Meadowbrook Road	·	STATE	
	Wyoming	VICINITY OF	Rhode Island	
5 LOCATION	OF LEGAL DESCR	IPTION		
COURTHOUSE,				
REGISTRY OF DEEDS, E	^{ite} Charlestown To	wn Hall	<i>.</i>	
STREET & NUMBER	Route 112			
CITY, TOWN			STATE	
	Carolina		Rhode Island	······································
5 REPRESEN	TATION IN EXIST	ING SURVEYS		
TITLE Charles	stown Broadbrush S	urvev (draft)		
DATE July 19			X.STATECOUNTYLOCAL	
DEPOSITORY FOR	· · · · · · · · · · · · · · · · · · ·			
	hode Island Histor	rical Preserva	tion Commission	
CITY, TOWN	·		STATE	1
P	rovidence		Rhode Island	1

DESCRIPTION

·	CONDITION	CHECK ONE	CHECK ONE	
EXCEL X_GOOD	RUINS		XORIGINAL SITE MOVED DATE	
FAIR	UNEXPOSED			

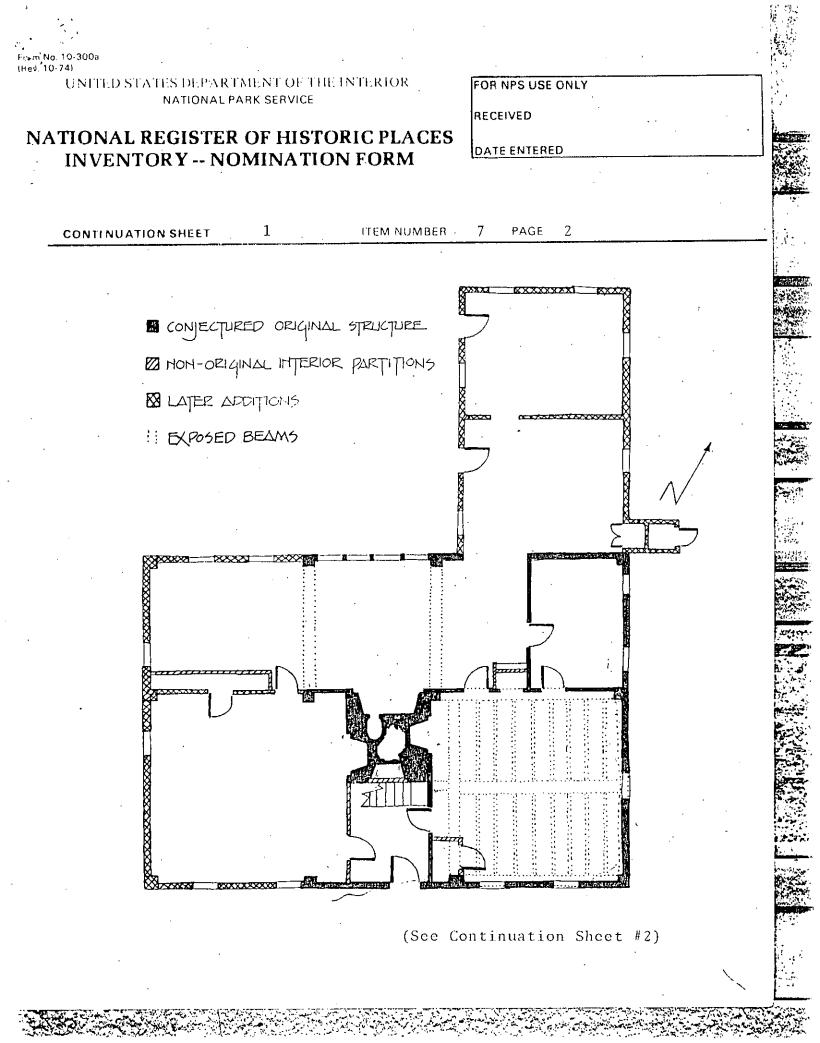
DESCRIBE THE PRESENT AND ORIGINAL (IF KNOWN) PHYSICAL APPEARANCE

The Joseph Jeffrey House, built in the early eighteenth century, is located on a nine-and-a-half-acre tract bordering south on Sawmill Pond in rural Charlestown. The site is heavily wooded, especially around its perimeters, and a low stone wall bounds the property to the west, along Town House Road. The southerly-sited house and an early twentieth-century carriage house are located approximately two hundred feet east of the road on an elevated clearing in the midst of handsome early twentieth-century gardens, and just south of Sawmill Brook, which flows west from the pond over a dam, stand the foundations of an early eighteenth-century sawmill, now much deteriorated.

The Jeffrey House, built in at least two stages, consists of a one-and-a-half-story, gambrel-roof, center-chimney frame structure, twenty-eight by forty feet, joined at the northeast to a smaller one-story, gable-roof ell. A low, square (twenty-eight by twentyeight feet) fieldstone foundation supports the eastern part of the building, while more finished quarried granite sill stones lie under the western, twenty-eight-by-twelve-foot portion. Except for the clapboarded west wall, the house is sheathed in weathered natural wood shingle on walls and roof. The five-bay facade has a central entrance, with a small transom light, flanked by six-over-nine, doublehung sash windows. Windows on the other walls are similar, except for the six-over-six windows under splayed lintels on the west wall. Shed dormers with casement windows have been added in this century; three on the facade and one on the north side. A modern, six-over-six triple window is located in the attic story of the east wall, and a similar quadruple complex--with one blind section--is centered on the north The ell has irregular fenestration. wall.

The first floor arrangement of the interior is now the standard, mid-eighteenth-century five-room plan which gives little indication of the earlier four-room plan with off-center chimney. The front door opens into a small hall with a single-turn staircase, which runs along the face of the chimney. Under the stairway is a filled-in firebox and a hearthstone. To the east and west of the stairhall are two approximately sixteen-four-square chambers, each with a fireplace. The east chamber has an exposed summer beam--not chamfered--and joists, cased corner posts. The bevel wainscoting and chimney breasts are fine examples of mid-eighteenth-century paneling found in other South County dwellings. The south wall of the east chamber has a floor-to-ceiling crack in the plaster about four feet from the southeast corner post, and beneath the plaster portions of the lathe have been patched across an approximately three-foot-wide space; further, the original floor boards have been patched in this area. The west chamber also has cased corner posts, and a simple, Federal mantel surrounds the fireplace, which has one-piece side jambs of

(See Continuation Sheet #1)



NATIONAL REGISTER OF HISTORIC PLACES INVENTORY -- NOMINATION FORM

FOR NPS USE ONLY

DATE ENTERED

PAGE

3

CONTINUATION SHEET 2

,≮orîn No. ∓0`300a (Hev: 10-74)

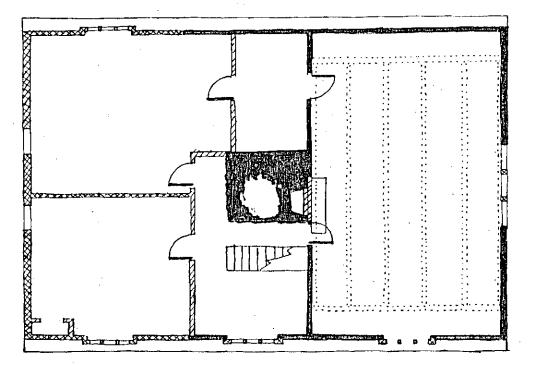
TEM NUMBER 7

CONJECTURED ORIGINAL STRUCTURE

NON-ORIGINAL INTERIOR PARTITIONS

B LATER ADDITIONS

IL EXPOSED BEAMS



(See Continuation Sheet #3)

FOR NPS USE ONLY

RECEIVED

NATIONAL REGISTER OF HISTORIC PLACES INVENTORY -- NOMINATION FORM

3

DA	TE	E١	ITE	RE	D

PAGE

CONTINUATION SHEET

Form No. 101300a (Hev. 10-74)

ITEM NUMBER

quarried and hand-dressed granite unlike the split-surface ledge stone in the rest of the chimney. The west chamber contains two "corner posts," approximately three feet west of the room's east wall, and an "end" girt in the ceiling connects them and continues through to the post in line on the rear wall of the house (see plan). Partitions in the rear portion of the main block have been removed, leaving a small room in the northeast corner and a large room occupying the remaining space. In the rear room, a large cooking fireplace, with a baking oven in its rear wall, is surrounded by simple bolection molding. The interior of the ell reflects changes effected in the twentieth century, but its corner posts reflect the early origins of this portion of the house.

The staircase terminates at the second story in a hall which gives access to three chambers, two on the west and one on the east. The chimney, exposed on two sides in the hall, rakes sufficiently to the north to allow a two-foot-wide passage between the staircase and the chimney. The knuckle beams and tie beams for the roof truss are exposed in the large east chamber, and a large hearthstone (approximately fifty-six inches long) remains in the floor in front of a filled-in firebox in the room's west wall. In the simple, unembellished west chambers, the posts which carry the knuckle beams of the roof frame rest on the "end" girts evident in the rooms on the first floor; the knuckle beam ends at these posts, and a laff joint above the post was used to extend the knuckle beam twelve feet to the west wall.

In the peak section of the gambrel roof, the rafter sets in the east side of the building are marked in Roman numerals with a lumber scribe. The rafter pairs are numbered from I at the east wall to VIII at the twenty-eight-foot mark. The remaining rafters are also marked in Roman numerals, but with a struck chisel beginning with I at the west wall and running east to IV.

8 SIGNIFICANCE

PERIOD	AR	IEAS OF SIGNIFICANCE CH	ECK AND JUSTIFY BELOW	
PREHISTORIC	ARCHEOLOGY-PREHISTORIC	COMMUNITY PLANNING	LANDSCAPE ARCHITECTURE	
1400-1499 1500-1599	ARCHEOLOGY-HISTORIC AGRICULTURE	CONSERVATION ECONOMICS	LAW LITERATURE	SCIENCE SCULPTURE
1600-1699	XARCHITECTURE	-EDUCATION	MILITABY	\underline{X} social/humanitarian
<u>X1700-1799</u> 1800-1899	ART COMMERCE	ENGINEERING EXPLORATION/SETTLEMENT	MUSIC PHILOSOPHY	THEATER TRANSPORTATION
1900-			POLITICS/GOVERNMENT	OTHER (SPECIFY)
			·	· · · · · · · · · · · · · · · · · · ·

SPECIFIC DATES

BUILDER/ARCHITECT

STATEMENT OF SIGNIFICANCE

The Joseph Jeffrey House, built on land held by the Narragansett Indians until the end of the eighteenth or beginning of the nineteenth century, is an important Rhode Island architectural and cultural resource. The eighteenth-century evolution of its form and its condition make the house significant to the history of Rhode Island architecture, for while the structure displays all the earmarks of a typical fiveroom-plan dwelling, structural evidence points to an earlier, lessprevalent form. Its early ownership and the contemporary activity at the nearby sawmill are further revealing of colonial Rhode Island social history.

The basic original form of the house is evinced by its structure. The twenty-eight-foot square fieldstone foundation under the eastern portion of the main block, the location of posts at the corners of this foundation, the framing of the eastern portion, and the enumeration of the rafter sets indicate that the original dwelling was twenty-eight feet square with its chimney off center near the western end of the structure. The location of the chimney, the filled-in firebox in the entry hall, and the use of more finished members and a Federal mantel in the west chamber fireplace--suggesting a later date for this fireplace--posit an original configuration similar to those of dwellings built in Newport and in South County during the second quarter of the eighteenth century (see plan of the Townsend House, Continuation Sheet 4).

While the house follows this general plan, its particular original scheme is open to question. The repaired lathes and floorboards on the south wall of the east chamber suggest this location for an earlier entrance, but the placement of beams and joists in the ceiling precludes the location of a staircase to the second story in this room. The stairs could easily have been located in the northeast chamber--a location similar to that in the Townsend House in Newport (see plan, Continuation Sheet 4)--but later construction in that location completely obscures any structural evidence for this conjecture.

Sometime in the late eighteenth or early nineteenth century, the house was expanded twelve feet to the west and assumed its present form. Both the style of the mantel and the use of splayed-lintel windows in the west wall support this later dating.

(See Continuation Sheet #4)

300a UNITED STATES DEPARTMENT OF THE INTERIOR FOR NPS USE ONLY NATIONAL PARK SERVICE RECEIVED NATIONAL REGISTER OF HISTORIC PLACES DATE ENTERED **INVENTORY -- NOMINATION FORM** CONTINUATION SHEET ITEM NUMBER PAGE 2 8 ORIGINAL PORTION OF DIVELLING ADDITION TO DIVELLING SHOP

i urm No (Hev: 10-74)

> CHRISTOPHER TOWNSEND HOUSE & SHOP, 74 BRIDGE STREET NEWPORT, RHODE ISLAND BUILT AFTER 1425 & BEFORE 1450 (NOT TO SCALE) (See Continuation Sheet #5)

FOR NPS USE ONLY

RECEIVED

NATIONAL REGISTER OF HISTORIC PLACES INVENTORY -- NOMINATION FORM

DATE ENTERED

3

CONTINUATION SHEET

Form No. 10-300a (Hev. 10-74)

ITEM NUMBER 8 PAGE

The Jeffrey House is thus important not only as a well-preserved eighteenth-century rural dwelling, but also as a fine example of evolutionary expansion of a residential structure. Few known contemporary houses so fully evince the use of two standard eighteenthcentury plans or demonstrate so graceful a transition from the earlier to the later form. Further study of this house during the imminent restoration by the owners will no doubt reveal more information of the structure's early form and evolution.

The early history of the activity at the nearby sawmill and at the house remains obscure, but land records, nineteenth-century histories, and local tradition strongly indicate that both structures were built by Narragansett Indians who retained control of the site until around 1800. The probable Indian involvement sheds interesting light on early colonial history.

In 1709, an approximately nine-square-mile tract, including this property, was set aside as a reservation for the Narragansett Indians (this area, the Historic Village of the Narragansett Indians, was entered in the National Register in 1973). Until 1769, the lands were owned and controlled by the Chief of the Narragansetts, advised by a tribal council;¹ individual parcels were granted to tribal members for their own use, but deed transfers were not recorded, and the land remained legally in the hands of the Chief. In 1769, an insurgent council deposed King Tom and his council and assumed authority within the tribe to transfer land.

Joseph Jeffrey had been a member of Thomas (King Tom) Ninigret's advisory council, and the land on which his house stands was granted to him by King Tom. Jeffrey retained the property through the 1769 insurgency, but appears to have lost it while he was fighting with the Continental Army during the Revolution, for he accused the insurgent council in 1785 of expropriating his land without cause.²

¹"The role and powers of the council are unclear and almost impossible to define in the period before 1769....it seems that...the council acted merely as an advisory body not as a governing body with veto powers..." Glenn LaFantasie, Letter, 12 November 1977) ²Petition of the Narragansett Indians, 1785, Rhode Island Historical Society Library

(See Continuation Sheet #6)

Fssm No. 10⁻300a (frev. 10-74)

FOR NPS USE ONLY

RECEIVED

8

NATIONAL REGISTER OF HISTORIC PLACES INVENTORY -- NOMINATION FORM

DATE ENTERED


PAGE /

CONTINUATION SHEET 6 ITEM NUMBER

Jeffrey, an important member of the Narragansett Tribe, carried his livelihood as a wheelwright and sawyer. These professions were common among the Narragansetts, but Jeffrey appears to achieved a greater level of proficiency and success than many of his fellow tribesmen. This success and position within the Tribe is reflected in Jeffrey's house: while the Narragansett Indians had begun to adopt English cultural standards by the second quarter of the eighteenth century, their acculturation was a gradual process. The sophistication of the Jeffrey House demonstates an early, conscious, and proficient use of American colonial building forms.

This early acceptance of the colonists' cultural standards by an important member of the indigenous population is well represented by the Jeffrey House and sawmill site. The property's importance to both social and architectural history makes it a significant resource worthy of inclusion in the National Register of Historic Places.

Cole, J. R. History o	of Washington and Kent Co	untics. New York:
W. W. Preston & Co.	1889.	, ,
LaFantasie, Glenn. Le Land Evidence Pecords	etter. 12th November 197 of the Town of Charlesto	wn.
	1 Mill Doud House Hunny	lished Manuscript, 1976.
Tucker, William Frankl	lin. <u>Historical Sketch</u> o	of the Town of Charlestown.
	•	
JGEOGRAPHICAL DA		
ACREAGE OF NOMINATED PROPERTY	9.5 acres	
UTM REFERENCES		
A 119 2 7 7 3 2 0 4	<u>1,518,916,9,0</u> в	
	ORTHING ZONE EAS	STING NORTHING
	_h_loudh_loud	I Laboration Laboration in the second
The property is bour	nded on the north by Saw	Mill Pond and on the
west by Uld Mill Roa indistinct because G	ad. Southern and eastern of the dense woods that g	grow in these areas.
Indistinct socals of	c	· · ·
LIST ALL STATES AND COU	INTIES FOR PROPERTIES OVERLAPPING S	STATE OR COUNTY BOUNDARIES
	•	
STATE.	CODE COUNTY	CODE
STATE	CODE COUNTY	CODE *
STATE FORM PREPARED BY NAME / TITLE		
TEACHTER NAME / DITLE		
FORM PREPARED BY NAME/TITLE <u>M. McKenzie Woodward</u> ORGANIZATION hode Island Historical	/ Historic Pre se rvation Pla	anner Date December 1977
TORM PREPARED BY NAME/TITLE <u>M. McKenzie Woodward</u> ORGANIZATION hode Island Historical STREET & NUMBER	č	anner December 1977 TELEPHONE
FORM PREPARED BY NAME/TITLE M. MCKENZIE Woodward, ORGANIZATION hode Island Historical STREET & NUMBER 50 Benefit Street	/ Historic Pre se rvation Pla	anner Date December 1977
D FORM PREPARED BY NAME/TITLE <u>N. MCKENZIE Woodward</u> ORGANIZATION hode Island Historical STREET & NUMBER 50 Benefit Street CITY OF TOWN	/ Historic Pre se rvation Pla	anner December 1977 TELEPHONE 401-277-2678
FORM PREPARED BY NAME/TITLE n. McKenzie Woodward, ORGANIZATION hode Island Historical STREET & NUMBER 50 Benefit Street CITY OR TOWN rovidence	Historic Pre se rvation Pla Preservation Commission	DATE December 1977 TELERHONE 401-277-2678 STATE Rhode Island
FORM PREPARED BY NAME/TITLE M. MCKENZIE Woodward, ORGANIZATION hode Island Historical STREET & NUMBER 50 Benefit Street CITY OR TOWN rovidence STATE HISTORIC PR	/ Historic Pre se rvation Pla	DATE December 1977 TELEPHONE 401-277-2678 STATE Rhode Island CERTIFICATION
FORM PREPARED BY NAME/TITLE n. McKenzie Woodward, ORGANIZATION hode Island Historical STREET & NUMBER 50 Benefit Street CITY OR TOWN rovidence ESTATE HISTORIC PR THE EVALUATE	Historic Preservation Pla Preservation Commission ESERVATION OFFICER C ED SIGNIFICANCE OF THIS PROPERTY WIT	DATE December 1977 TELEPHONE 401-277-2678 STATE Rhode Island CERTIFICATION
FORM PREPARED BY NAME/TITLE M. MCKENZIE Woodward, ORGANIZATION hode Island Historical STREET & NUMBER 50 Benefit Street CITY OR TOWN rovidence STATE HISTORIC PR THE EVALUATE NATIONAL	Historic Preservation Pla Preservation Commission ESERVATION OFFICER C ED SIGNIFICANCE OF THIS PROPERTY WIT STATE	DATE December 1977 TELEPHONE 401-277-2678 STATE Rhode Island CERTIFICATION THIN THE STATE IS: LOCAL X
FORM PREPARED BY NAME / TITLE M. MCKENZIE Woodward, ORGANIZATION hode Island Historical STREET & NUMBER 50 Benefit Street CITY OR TOWN rovidence STATE HISTORIC PR THE EVALUATE NATIONAL As the designated State Historic Preser	Historic Preservation Pla Preservation Commission ESERVATION OFFICER C ED SIGNIFICANCE OF THIS PROPERTY WIT STATE rvation Officer for the National Historic Prese	DATE December 1977 TELEPHONE 401-277-2678 STATE Rhode Island CERTIFICATION THIN THE STATE IS: LOCAL X IVATION Act of 1966 (Public Law 89-665). 1
FORM PREPARED BY NAME / TITLE M. MCKENZIE Woodward, ORGANIZATION hode Island Historical STREET & NUMBER 50 Benefit Strect CITY OR TOWN rovidence STATE HISTORIC PR THE EVALUATE NATIONAL As the designated State Historic Preser	Historic Preservation Pla Preservation Commission ESERVATION OFFICER O ED SIGNIFICANCE OF THIS PROPERTY WIT STATE rvation Officer for the National Historic Prese usion in the National Register and certify th	DATE December 1977 TELEPHONE 401-277-2678 STATE Rhode Island CERTIFICATION THIN THE STATE IS: LOCAL X IVATION Act of 1966 (Public Law 89-665). 1
FORM PREPARED BY NAME / TITLE M. MCKenzie Woodward, ORGANIZATION hode Island Historical STREET & NUMBER 50 Benefit Street CITY OR TOWN rovidence STATE HISTORIC PR THE EVALUATE NATIONAL As the designated State Historic Preser hereby nominate this property for inclu- criteria and procedures set forth by the	Historic Preservation Pla Preservation Commission ESERVATION OFFICER C ED SIGNIFICANCE OF THIS PROPERTY WIT STATE rvation Officer for the National Historic Prese usion in the National Register and certify th National Park Service	DATE December 1977 TELEPHONE 401-277-2678 STATE Rhode Island CERTIFICATION THIN THE STATE IS: LOCAL X ervation Act of 1966 (Public Law 89-665), 1 that it has been evaluated according to the
FORM PREPARED BY NAME/TITLE m. McKenzie Woodward, ORGANIZATION hode Island Historical STREET & NUMBER 50 Benefit Street CITY OR TOWN rovidence STATE HISTORIC PR THE EVALUATE NATIONAL As the designated State Historic Preser hereby nominate this property for inclu-	Historic Preservation Pla Preservation Commission ESERVATION OFFICER C ED SIGNIFICANCE OF THIS PROPERTY WIT STATE rvation Officer for the National Historic Prese usion in the National Register and certify th National Park Service	DATE December 1977 TELEPHONE 401-277-2678 STATE Rhode Island CERTIFICATION THIN THE STATE IS: LOCAL X Invation Act of 1966 (Public Law 89-665). I hat it has been evaluated according to the
FORM PREPARED BY NAME/TITLE M. MCKENZIE Woodward, ORGANIZATION hode Island Historical STREET & NUMBER 50 Benefit Street CITY OR TOWN rovidence STATE HISTORIC PR THE EVALUATE NATIONAL As the designated State Historic Preser hereby nominate this property for inclu- criteria and procedures set forth by the	Historic Preservation Pla Preservation Commission ESERVATION OFFICER C ED SIGNIFICANCE OF THIS PROPERTY WIT STATE rvation Officer for the National Historic Prese usion in the National Register and certify th National Park Service A SIGNATURE	DATE December 1977 TELEPHONE 401-277-2678 STATE Rhode Island CERTIFICATION THIN THE STATE IS: LOCAL X ervation Act of 1966 (Public Law 89-665), 1 that it has been evaluated according to the
FORM PREPARED BY NAME / TITLE m. McKenzie Woodward, ORGANIZATION hode Island Historical STREET & NUMBER 50 Benefit Street CITY OR TOWN rovidence STATE HISTORIC PR THE EVALUATE NATIONAL As the designated State Historic Preser hereby nominate this property for inclu- criteria and procedures set forth by the STATE HISTORIC PRESERVATION OFFICER TITLE State Historic Pre- DR NPS USE ONLY	Historic Preservation Pla Preservation Commission ESERVATION OFFICER C ED SIGNIFICANCE OF THIS PROPERTY WIT STATE rvation Officer for the National Historic Prese usion in the National Register and certify th National Park Service A SIGNATURE W. M.	DATE December 1977 TELEPHONE 401-277-2678 STATE Rhode Island CERTIFICATION THIN THE STATE IS: LOCAL \underline{X} Prvation Act of 1966 (Public Law 89-665). 1 hat it has been evaluated according to the MCLUS/2- DATE 1-11-78
FORM PREPARED BY NAME / TITLE m. McKenzie Woodward, ORGANIZATION hode Island Historical STREET & NUMBER 50 Benefit Street CITY OR TOWN rovidence STATE HISTORIC PR THE EVALUATE NATIONAL As the designated State Historic Preser hereby nominate this property for inclu- criteria and procedures set forth by the STATE HISTORIC PRESERVATION OFFICER TITLE State Historic Pre- DR NPS USE ONLY	Historic Preservation Pla Preservation Commission ESERVATION OFFICER C ED SIGNIFICANCE OF THIS PROPERTY WIT STATE rvation Officer for the National Historic Prese usion in the National Register and certify th National Park Service A SIGNATURE	DATE December 1977 TELEPHONE 401-277-2678 STATE Rhode Island CERTIFICATION THIN THE STATE IS: LOCAL \underline{X} Prvation Act of 1966 (Public Law 89-665). 1 hat it has been evaluated according to the MCLUS/2- DATE 1-11-78
FORM PREPARED BY NAME/TITLE m. McKenzie Woodward, ORGANIZATION hode Island Historical STREET & NUMBER 50 Benefit Street CITY OR TOWN rovidence STATE HISTORIC PR THE EVALUATE NATIONAL As the designated State Historic Preser hereby nominate this property for inclu- criteria and procedures set forth by the STATE HISTORIC PRESERVATION OFFICER TITLE State Historic Pre- PR NPS USE ONLY I HEREBY CERTIFY THAT THIS PRO	Historic Preservation Pla Preservation Commission ESERVATION OFFICER O ED SIGNIFICANCE OF THIS PROPERTY WIT STATE rvation Officer for the National Historic Prese usion in the National Register and certify th National Park Service A SIGNATURE WITH CONTRACT OFFICER DESCRIVATION OFFICER DESCRIVATION OFFICER OFFICER DESCRIPTION OFFICER DESCRIPTION DES	DATE December 1977 TELEPHONE 401-277-2678 STATE Rhode Island CERTIFICATION THIN THE STATE IS: LOCAL \underline{X} Prvation Act of 1966 (Public Law 89-665). 1 hat it has been evaluated according to the MCLUS/2- DATE 1-11-78
FORM PREPARED BY NAME / TITLE m. McKenzie Woodward, ORGANIZATION hode Island Historical STREET & NUMBER 50 Benefit Street CITY OR TOWN rovidence STATE HISTORIC PR THE EVALUATE NATIONAL As the designated State Historic Preser hereby nominate this property for inclu- criteria and procedures set forth by the STATE HISTORIC PRESERVATION OFFICER TITLE State Historic Pre- PR NPS USE ONLY I HEREBY CERTIFY THAT THIS PRO	Historic Preservation Pla Preservation Commission ESERVATION OFFICER C ED SIGNIFICANCE OF THIS PROPERTY WIT STATE rvation Officer for the National Historic Prese usion in the National Register and certify th National Park Service A SIGNATURE W. M.	anner Date December 1977 TELEPHONE 401 - 277 - 2678 STATE Rhode Island CERTIFICATION THIN THE STATE IS: LOCAL X invation Act of 1966 (Public Law 89-665). 1 hat it has been evaluated according to the MCLUS/2- DATE 1-11-78 EGISTER DATE
FORM PREPARED BY NAME / DILE M. MCKENZIE Woodward, ORGANIZATION hode Island Historical STREET & NUMBER 50 Benefit Street CITY OR TOWN TO VIDENCE STATE HISTORIC PR THE EVALUATE NATIONAL As the designated State Historic Preser hereby nominate this property for inclu Criteria and procedures set forth by the STATE HISTORIC PRESERVATION OFFICER TITLE State Historic Preser CR NPS USE ONLY I HEREBY CERTIFY THAT THIS PRO	Historic Preservation Pla Preservation Commission ESERVATION OFFICER C ED SIGNIFICANCE OF THIS PROPERTY WIT STATE vation Officer for the National Historic Prese usion in the National Register and certify th National Park Service A SIGNATURE ESERVATION Officer OPERTY IS INCLUDED IN THE NATIONAL R OGY AND HISTORIC PRESERVATION	anner December 1977 TELEPHONE 401-277-2678 STATE Rhode Island CERTIFICATION THIN THE STATE IS: LOCAL X ervation Act of 1966 (Public Law 89-665). 1 bat it has been evaluated according to the CEMSA2- DATE 1-11-78 EGISTER
FORM PREPARED BY NAME / TITLE m. McKenzie Woodward, ORGANIZATION hode. Island Historical STREET & NUMBER 50 Benefit Strect CITY OR TOWN rovidence STATE HISTORIC PR THE EVALUATE NATIONAL As the designated State Historic Preser hereby nominate this property for inclu- Criteria and procedures set forth by the STATE HISTORIC PRESERVATION OFFICER TITLE State Historic Pre- DIRECTOR, OFFICE OF ARCHEOLO TIEST:	Historic Preservation Pla Preservation Commission ESERVATION OFFICER C ED SIGNIFICANCE OF THIS PROPERTY WIT STATE vation Officer for the National Historic Prese usion in the National Register and certify th National Park Service A SIGNATURE ESERVATION Officer OPERTY IS INCLUDED IN THE NATIONAL R OGY AND HISTORIC PRESERVATION	anner Date December 1977 TELEPHONE 401 - 277 - 2678 STATE Rhode Island CERTIFICATION THIN THE STATE IS: LOCAL X invation Act of 1966 (Public Law 89-665). 1 hat it has been evaluated according to the MCLUS/2- DATE 1-11-78 EGISTER DATE



، مر م

JOSEPH JEFFREY HOUSE CHARLESTOWN, RHODE ISLAND

Photographer: Warren Jagger

Date: March 1977

Negative: Rhode Island Historical Preservation Commission View of the exterior from the northwest



こうち あいなる シート とうしょう

Photographer: Warren Jagger Date: March 1977 Negative: Rhode Island Historical Preservation Commission View of Dam and Indian Saumill Site



Photographer: Warren Jagger

Date: March 1977

Negative: Rhode Island Historical Preservation Commission View of the exterior from the southeast



Photographer: Warren Jagger Date: March 1977 Negative: Rhode Island Historical Preservation Commission View of the east chamber, the west wall



Photographer: Warren Jagger

Date: March 1977

Negative: Rhode Island Historical Preservation Commission View of kitchen fireplace in rear chamber



.

Photographer - Warren Jagger

Date: March 1977

Negative: Rhode Island Historical Preservation Commission View of East Chamber on Second Storey

