National Register of Historic Places Inventory—Nomination Form

received date entered

See instruction Type all entries	s in How to Complete Na —complete applicable s	ntional Register Forms ections		·i
1. Nam	e			
historic Jos	seph Reynolds Hou	ise (preferred n	ame)	
and/or common	"Lafayette Hou	ıse" / "Willowme	re"	
	ation			·
	OF C. Harris Change	5.†	N . A	A. not for publication
city, town Br	istol	N A. vicinity of	<u></u>	and J. St Germain
state Rhode	Island code	e 44 county	Bristol	code 001
3. Clas	sification			
Category district _X building(s) structure site object	Ownership public _X_ private both Public Acquisition N .A. in process being considered	Status X occupied unoccupied work in progress Accessible X yes: restricted yes: unrestricted no	Present Use agriculture commercial educational entertainment government industrial military	museum park X private residence religious scientific transportation other:
4. Own	er of Prope			
name Rich	hard C.E. Anderso	on		
street & number	956 Hope Street			7
	istol .	N .A. vicinity of	state 1	Rhode Island 02809
	ation of Lega		on	
		stol Town Hall		
street & number	Court Street			
<u>.</u>	ristol			Rhode Island 02805
ony, 101111	resentation	in Fristing	Surveys	Milde Island 0200
				*
	ic American Build	urings has this pro	operty been determined el	·
date 193	5-1937		X federal sta	te county local
depository for su		ary of Congress		
city town	Washington		state	District of Columb.

*(See Continuation Sheet #1)

National Register of Historic Places Inventory—Nomination Form

For NPS use only

received

date entered

See instructions in <i>How to Complete Nat</i> Type all entries—complete applicable se	ional Register Forms ctions		
1. Name			
nistoric Joseph Reynolds Hous	se (preferred n	ame)	
and/orcommon "Lafayette Hou	se" / "Willowme	re''	
2. Location			
street & number 956 Hope Stree	t	N.A	not for publication
city, town Bristol	N A. vicinity of	#1 - Rep. Ferna	and J. St Germain
state Rhode Island code	44 county	Bristol	code 001
3. Classification			<u></u>
Category Ownership district public building(s) private structure both site Public Acquisition object N _A in process being considered	Status X occupied unoccupied work in progress Accessible X yes: restricted yes: unrestricted no	Present Use agriculture commercial educational entertainment government industrial military	museum park religious scientific transportation other:
4. Owner of Proper	ty		
name Richard C.E. Anderso	n		
street & number 956 Hope Street			
city, town Bristol	N.A. vicinity of	state 1	Rhode Island 02809
5. Location of Lega		on	
courthouse, registry of deeds, etc. Bris	tol Town Hall		
street & number Court Street			
city, town Bristol		state	Rhode Island 0280
6. Representation i	n Existing		·····
title Historic American Build		perty been determined el	igible? * yesno
date 1935-1937	<u> </u>		tecountylocal
	ry of Congress		
city town Washington		state	District of Columb

*(See Continuation Sheet #1)

National Register of Historic Places Inventory—Nomination Form

For NPS use only received date entered

Continuation sheet

Item number 6 & 11

Page 2

#6

Bristol, Rhode Island
1976-1983 State
Rhode Island Historical Preservation Commission
Providence Rhode Island 02903

* Entered on National Register of Historic Places May 31, 1972. Indicated level of significance at that time: local.

*#11 (Preliminary information prepared by:)

Richard and Wendy Anderson (owners) 956 Hope Street
Bristol, Rhode Island 02809 401-253-3282
December 16, 1982

7. Description

Condition		Check one	Check one		•
excellent	deteriorated	unaltered	<u>X</u> original s	ite	
good	ruins	_X altered	moved	date	
X fair	unexposed				

Describe the present and original (if known) physical appearance

Called "Willowmere" from a very early date, the Joseph Reynolds house at 950 Hope Street in Bristol is famous as the headquarters of General Lafayette during his stay in Bristol from September 7 to September 22 in 1778. Historically it is, except for the much altered Deacon Nathanael Bosworth House, also on Hope Street, the oldest house now standing in the town.

Family records show that this almost unique early transitional Massachusetts plan house was built in 1698-1700 by Joseph Reynolds on land owned by his father Nathaniel Reynolds, who had moved from Boston in 1680 to settle in the new town of Bristol, then part of Massachu-A mansion in size for its time, Joseph's house easily met the requirements laid down in the town ordinance that all houses must be two stories high with two rooms on each floor; it is three stories high and five bays wide and is ornamented across the front with an original plaster cove cornice (now a rare survivor) following late seventeenthcentury English precedents. A wooden structure built of brace-framed stud construction and sheathed with clapboard-clad wide vertical boarding, the house is set on a fieldstone foundation and is covered with a gable roof which internal evidence and family records both indicate once had a steeper pitch but has sloped down in a long salt-box line at the rear for a long time. It is now laid out on an old Massachusetts center-hall, two-interior chimney, four-room plan, the framing for which is clearly intact in the front part but shows evidence of modification in the rear (east) rooms. Throughout the house the structure is exposed internally and the corner posts, plates, girts, and summer beams are all cased in the major front rooms. The lower and upper front north (parlor and parlor chamber) rooms have always been finished with an unusual amount of what is now very rare massively scaled early bolection molded paneling with its original marbleizing which survived untouched until the 1940's when it was painted white. The parlor paneling, damaged by fire in 1976, has now been reproduced. There is also evidence of old painted decorative finish on the beams in the downstairs southwest room (now the dining room.) Much of the trim, such as door casings and the two panel doors is original as is much of the hardware which is worth special note of itself.

A gable roofed two-story ell of two room center-chimney plan, probably as old as the house itself, extends at right angles from the rear. Internal framing evidence shows that this ell was once only one-and-one-half stories high.

Family papers indicate that about 1790 the ell roof was raised to two full stories and the whole ell was extended some six feet to the east. Probably at this time space was taken from the main house kitchen to allow for a stairway leading directly into the upper rooms of the main house and the ell (see plan).

National Register of Historic Places Inventory—Nomination Form

For NPS use only received date entered

Continuation sheet 2

Item number 7

Page 2

Over its 285-year existence (in the Reynolds family ownership from 1698 until 1927) the house has undergone a number of other changes, in spite of which enough of the basic structure and the early trim have survived to supply authentic information about the late seventeenth-century stylistic character of the building. Internal evidence indicates that the windows have been heightened at the top. (The six-oversix sash are later.) The present handsome fanlight pedimented doorway of about 1800 replaces an earlier and perhaps wider entrance.

On the interior, as noted above, the house plan may have been altered at the rear, but more study will be required before the earliest configuration is understood. The house certainly originally consisted of a central stair hall set between the two front rooms; each had its own chimney and fireplace located on what is now the mid-wall of the house. This front part also retains much of its original trim. The rear framing suggests that an ell for the kitchen may have extended in the south part of the rear under a long salt box leanto. The framing of the northeast room is not clear (see plan). However, there is an extant girt with empty stud pockets for exterior wall construction between the front north downstairs parlor and the north rear room which suggests that the north half of the house originally stopped at the post for what is now the mid-wall.

The older divisions in the rear establish a south room (the old kitchen) into which the stairway to the ell was later introduced and a north room, formerly used as a store room and now converted into a study from which space for a bathroom has since been taken (see plan).

During a modernization early in the nineteenth century, (family records say about c. 1820,) the south chimney and its large kitchen fireplace were dismantled and a new smaller one built to allow, with a smaller fireplace, the introduction of an entry from the southwest room and a new side hall at the south end leading to a new south exterior doorway. This doorway, in the Greek Revival style, exists today (see plan).

The old chimney in the north part of the house was also taken down a long time ago, (although no records of this change are known) so that all the original chimney information is missing. Here, careful study is needed to establish the first configuration between the front and rear north rooms. (It is at the corner post between these north rooms that the exterior wall framing remains.) When the present north chimney was rebuilt it was probably relocated as well, since it now stands in space taken from the northeast room where it is closed in behind an added partition wall which was finished with an old paneled mantelpiece

National Register of Historic Places Inventory—Nomination Form

For NPS use only received date entered

Continuation sheet

-

Item number 7

Page 3

in the 1970's (see plan). The relocation allowed moving the parlor mantel east five feet to the house mid-wall thereby increasing the parlor itself to its present size of 17 X 21 feet. This alteration changed the normal upstairs/downstairs chimney wall relationship since the dimensions of the upper chamber (17 X 16) remained unaltered.

These changes appear to be the chief structural alterations. In the 1950s, however, new owners converted the house into apartments. At this time all the woodwork was painted white, including the unique and hitherto untouched marbleizing of the early bolection paneled work in the north (left hand) parlor and the parlor chamber above. Fortunately however, Frank Chouteau Brown had made measured drawings in 1935 of these two mantel walls for an article on Bristol architecture, (published in the White Pine Series of Architectural Monographs) in which he indicated the marbleizing patterns and recorded the colors used. In addition, Early Homes of Rhode Island (Downing, 1937) included black and white photographs of the paneling in its original condition.

The next owners, Mr. and Mrs. Robert Zexter, who bought the house in the 1960s, returned it to a single family residence, and began to clean off the white paint and restore the marbleizing, working particularly in the upper room. Unfortunately, in 1976 a bad chimney fire damaged both the upper and lower north rooms and almost destroyed the downstairs paneling. Based on the measured drawings, this paneling has been reconstructed but the remarbleizing still remains to be done. The parlor chamber paneling is intact and its original marbleizing has been retrieved. Mrs. Zexter, a decorator, also stenciled the walls of several upper rooms using early nineteenth century stencil patterns. Hall

The central entrance hall, extending to the midwall of the house, contains the stairway which is set at the back of the hall and continues unchanged through the upper floors. It rises in three runs for each floor with platform rests at each turn. The risers are set in a closed string course ornamented with a huge early torus molding into which turned balusters of squat heavy profile are fitted. These are capped by a hand rail, molded on the outer face only, that butts directly into square newel posts which are capped by turned ball-shaped ornaments set on short necks. Half balusters butt against the posts in the early manner and the posts are finished with acorn shaped pendant drops of an early profile. All these elements are transitional in style and indicate a turn-of-the-seventeenth-century date. Part of the original painted stepped riser line has been exposed with the removal of later wall paper. In the first floor hall a bolection molded two panel door

National Register of Historic Places Inventory—Nomination Form

For NPS use only received date entered

Continuation sheet 4

Item number

Page 4

gives access to the second story rear of the house. The fully finished stairs continue into the garret and now butt against the roof itself so that credence should be given to the family tradition that the roof pitch was lowered long ago.

Northwest Parlor

The great northwest parlor (17 X 21 feet) was known in family records as the library; it is one of the two rooms originally finished with the marbleized and massively scaled bolection molded paneling for which the house has always been noted. In this room the marbleized bolection work included the entire mantel wall, the two-panel doors, and the wainscotting on the three remaining walls; posts, plates and the room's two summer beams are all marbleized. As said in the resumé of alterations, the present mantel wall is a reproduction constructed after the fire of 1976 from the 1935 measured drawings made by Frank Chouteau Brown. The unusual room size, 17 X 21 feet, probably the result of an enlargement when the chimney was rebuilt, is mentioned in several late nineteenth-century accounts. John Post Reynolds (1850-1915) wrote that he thought the paneling in the room originally came from England but there is no documentation for this tradition, and it should probably be discounted. The fireplace itself has been closed since the 1976 fire, but nineteenth-century drawings and photographs taken as late as 1936 show that it was an open working fireplace for many years.

Southwest (Dining) Room

The southwest downstairs room, now the dining room, is plastered and has intact exposed structural beams, all of which are cased and beaded, while the plates, girts and fine heavy summer beam are finished with wide early cornice moldings. These beams have faint evidence of what Abbott Lowell Cummings suggests may be a very early and unusual form of painted decoration worthy of further study. The present onestory mantel, of a heavy late Greek Revival form, was evidently installed sometime after the old chimney was dismantled and rebuilt. It is fitted with a cast iron grate insert of the same style. Wainscotting made from church pew doors had been installed by the 1960's when the Zexters bought the house and the room now has a simply patterned parquet floor. Internal evidence indicates that the room once had two corner cupboards.

National Register of Historic Places Inventory—Nomination Form

For NPS use only received date entered

Continuation sheet 5

Item number 7

Page 5

Rear Rooms

As said above, the framing scheme at the east (rear) of the house is not clear. The beams, which including the joists are all exposed and uncased, indicate that the house may have had from the first an ell on the south side. The use of the southeast room has been changed, perhaps as long ago as when the chimney was rebuilt. The present fire-place (which is not for a kitchen) has a plain Federal style one-story mantelpiece. Other modifications include the construction of the stair-hall for an entrance to the ell as described earlier, and a partition has been removed to enlarge the room. It is at the mid-wall in the north rear room (known as a store room and now used as a study) that exterior wall construction remains, and it is in this room that space for the rebuilt chimney was taken. The partition constructed to conceal this chimney (see plan) contains a closet behind an old door and now has an eighteenth century mantel breast (installed in the 1970's) taken from the John Brown cottage formerly at Bullocks Cove in Warren.

Second Floor

The second floor rooms, all finished with plastered walls, have exposed cased framing beams. On this floor the center hall was formerly divided into a small stairhall proper and a small front hall room, the partition for which has now been taken down. Here removal of recent wall paper has exposed an old form of decorative black banding painted directly on the plastered wall. It outlines the original doorway locations (closed when the front room partition was removed and new entrances to the north and south chambers were installed.) The window also has this painted outlining. According to Abbott Cummings, the window frame has very early molding detail and, except for about eight inches in height added at the top, may be original.

The Northwest (Parlor) Chamber

The parlor chamber, best known locally as the General Lafayette room, has survived almost unchanged. One of the front windows in this room is finished with the same lamp black banding found in the hall and this and other windows in the room are also pieced out at the top. This could mean that the size of the windows, except for the increase in height, remains unchanged. It is this room where the bolection molded and marbleized paneling of the same type as that in the parlor below is located--here restricted to a mantel section and the two-panel

(See Continuation Sheet #6)

National Register of Historic Places Inventory—Nomination Form

For NPS use only received date entered

Continuation sheet

6

Item number 7

Page 6

bolection molded doors on either side of the mantel. This paneling, which survived the fire and has been cleaned of the white paint, now reveals the original marbleizing; it is a key document in the history of the house. Other doors in the room are bolection molded and have two panels. The walls are plastered, there is a molded chair rail and the exposed framing--posts, girts, plates and the summer beam--are all cased and beaded. As said above, except for the 17 X 21 foot size of the parlor below where the mantel wall is some five feet further cast, the measurements of this room relate normally to the framing pattern of the house. The fireplace is now closed although photographs taken in 1935 and 1936 show an operating Franklin stove of early Victorian vintage fitted into the fireplace opening. Its relation to the present chimney is not clear.

Southwest Chamber

The southwest chamber, which has retained its original configuration with plastered walls, exposed and cased framing including summer, and a plain molded chair rail, now has a simple mid-nineteenth century onestory mantelpiece.

Southeast (Kitchen) Chamber

The southeast room above the old kitchen space is the most intact of the upper rear rooms. It has plastered walls, four-panel doors, a plain molded chair rail, molded cornice and a simple one-story early-to mid-nineteenth century mantelpiece. Mrs. Zexter, a decorator, was responsible for the present stenciled wall treatment of this and other rooms.

Third Floor

The third floor, which typically has a lower ceiling, has cased gunstock framing posts and retains its wide floor boards. The floor plan follows the same center-hall plan with a small stairhall and small front hall room (now removed) as that on the second floor. There were two rooms on either side of the hall and another room is fitted into each north and southeast corner (the latter now made into a bathroom) making an original plan of seven small rooms in all. All the framing is cased; it may have been modified, and cannot be studied at this time.

National Register of Historic Places Inventory—Nomination Form

For NPS use only received date entered

Continuation sheet

Item number

Page 7

Garret

The staircase to the garret, which is fully finished with turned balusters, molded handrail and acorn drops, almost butts against the sloping roof so that anyone entering the garret must proceed on hands and knees, lending support to the tradition in the Reynolds family that the roof pitch was originally steeper. The garret itself contains evidence of having been used; in here are divisions with wall paper fragments, and some door posts with hooks and hinges attached. Former owners also reported finding indications that the rooms had once been used for weaving.

The Site

The Joseph Reynolds house stands on what was once ten acres of land, a portion of one of the thirty-two parcels first laid out in 1680 for the new Massachusetts town of Bristol and owned by Joseph's father, Nathaniel Reynolds, a town founder. On Nathaniel's death in 1708 he gave Joseph the ten acre lot, a tanyard, a Bark Mill and "all other buildings and appurtanences-belonging to said land." According to family records, by that date Joseph had already built his own mansion, the tannery and the town's first gristmill which was still in operation as late as 1891. In the course of time, other outbuildings were built, including a barn, dam, wells, mill pond and three ice houses. The property has now been reduced to less than one-half acre and none of the outbuildings remain but some wells and millstones do. The house, formerly shielded by stately elms, is now situated close to a busy highway.

In 1927, "Willowmere" was sold out of family ownership and the owner of the 1950's, who converted it into apartments and painted all the woodwork, let it fall into disrepair. When the Robert Zexters acquired the house in the 1960's they returned it to a single residence, began the restoration of the marbleizing on the woodwork, and, after the fire of 1976, had the parlor paneling reproduced. The current owners, Mr. and Mrs. Richard Anderson, who have undertaken major necessary structural and other repairs, are continuing with the research and restoration with the intent of returning the building as much as possible to its seventeenth and eighteenth century appearance.

8. Significance

Period prehistoric 1400-1499 1500-1599 1600-1699X 1700-1799 1800-1899 1900-	Areas of Significance—C archeology-prehistoric agricultureX architecture art commerce communications	community planning conservation economics education engineering X exploration/settlement	landscape architectur law literatureX military music philosophy _X politics/government	e religion science sculpture social/ humanitarian theater transportation other (specify)
Specific dates	1698-1700	Builder/Architect	Unknown	

Statement of Significance (in one paragraph)

Except for the Wanton-Lyman-Hazard House (a National Historic Landmark October 15, 1966) in Newport, the 1698-1700 Reynolds House is, in spite of the loss of the original chimneys and some interior finish, the most important and best preserved Early Transitional house in the State. It is also one of the best to be found in Massachusetts, the colony to which Bristol belonged politically until 1747, and the house belonged stylistically. The only known early three-story upright structure in Rhode Island at such an early date, the house presently has a central-hall, four-room plan with two interior chimneys for which the framing of the front two rooms and hall is intact and clearly ori-However, if this two-room configuration is original, it would give the two chimneys an unusual location on the outside rear wall. addition, the cellar and foundation walls extend under all four rooms with no evidence of change, so that, until the framing of the east (rear) part of the house is better understood, this extraordinary early appearance of such a spacious four room plan cannot be discounted. In any case, the basic formula of the house, whether widened originally or limited to two rooms, is unknown at this date (1700) in Rhode Island and remarkable for Massachusetts until later; the Reynolds house may now be the earliest wooden structure of its form standing in New England.

In addition to its size, the house is also the most elaborately finished of any of the known early houses. Its up-to-date plaster cove cornice, one of two remaining examples in Rhode Island (the other is that of the 1695 Wanton-Lyman-Hazard House), is similar to those appearing in England at the end of the seventeenth century and published in 1700 in Moxon's Mechanick Exercises. Of special interest also is the fact that the windows, except for an increase of some eight inches in height at the top, seem never to have been altered--a conclusion reached because the second story hall window still has its original, very old casing with eight additional inches pieced in at the top, and is outlined with lamp black banding as a window in the northwest chamber also still is (the sash are all later). Thus, the house, with its height, its cove cornice and the symmetrical arrangement of its spacious windows, fully reflects the emerging academic taste of the day. The classic pedimented fanlight doorway of 1800 which replaces an earlier wider entrance, fits easily into the new formula.

The up-to-date character of the finish is even more completely expressed on the interior. The staircase, an outstanding example of

National Register of Historic Places Inventory—Nomination Form

governa i e e e e e e e e e e e e e e e e e e	A military	11576602
For NPS	use only	
tion of the	T. Bulletin.	
received	1. 3869	
date ent	ered	

Continuation sheet

2

Item number

Page 2

this early transitional period, is comparable to the fine stairway in the Wanton-Lyman-Hazard house and has marked similarities. Both have squat turned balusters and a closed string course with run moldings of the massive scale associated with transitional work--a huge torus molding in the Reynolds house, one of ogee profile in the Wanton-Lyman-Hazard house. The other features for both stairs are equally early, but the fact that the Reynolds house stair is completely finished for three full stories and into the garret makes it one of the most remarkable early New England stairs known today.

The special feature of the Reynolds house, however, is the amount and quality of the bolection paneling with its marbleized finish, one of the earliest, as well as one of the best documented, most elaborate and most extensive in the state; its late Stuart character, evidenced in the massive scale of the panel moldings, the short flat pilasters set between fireplace framing and the cornice, and the early marbleized treatment, help date the American break from seventeenth-century tradition.

Taken together with the intact framing for a three-story house, the comparatively unaltered exterior with its cove cornice, the fine staircase and the rarity and quality of the paneling in the north rooms, this house is significant as a now almost unique and fine example of early transitional building style.

History

The history of the family who took part in the settlement of this newly formed Massachusetts town, and built a house where the same family lived for more than two hundred and twenty-five years, goes back to England and early Boston. Joseph Reynolds' American forebears, Robert and Mary Reynolds, arrived in Boston in 1632. A shoemaker and leather worker by trade, Robert acquired land and built a stone house at the corner of High (Washington) and Milk Streets, and acquired other property. His son Nathaniel, who was born in England in 1627, continued the family trade and took an active part in town life serving as Grand Juryman, Sealer of leather, Selectman and Committeeman. He inherited his father's estate in 1659. In 1680 he moved to Bristol, then Massachusetts, where as one of the town founders, he received a thirty-second part of the town land, ten acres of which Joseph I (1676-1759) inherited in 1708. Here Joseph had already built his extraordinarily fine house as well as a tannery, wells, and the town's first gristmill; he continued the



National Register of Historic Places Inventory—Nomination Form

For NPS use only received date entered

Continuation sheet

0

Item number 3

Page 3

family trade of shoemaker and tanner while he farmed his land, ran the mill and took part in local affairs and augmented his holdings.

His son, Joseph II (1719-1789), was elected delegate to the General Assembly of Rhode Island. It was during Joseph's occupancy that the Marquis de Lafayette was quartered in the family mansion, chosen, no doubt, because it still was one of the town's most imposing buildings.

Later members of the family also served in public office. The next heir to the estate, Joseph Reynolds III (1748-1818), was appointed Associate of the Court of Common Pleas and in 1787 was made Chief Justice of the Court. Samuel Godfrey Reynolds (1801-1881) who grew up in the house, distinguished himself as an inventor of some note. His career--which included the invention of a machine for making wrought iron nails, a corn grinding machine, a spike machine, a wire cutting machine, a pin machine and a machine for making horseshoes--took him to Providence, New York and on to Paris and England. He returned to Bristol c.1845, where he lived the rest of his life in the family mansion. The last continuous inhabitant of the house in the family, John Post Reynolds (1850-1915), a Brown graduate and scholar, served as Probate Judge and then for thirty years as Superintendant of Bristol schools. In addition, he ran an ice business for which the three icehouses formerly on the property were built.


The Reynolds House during the Revolutionary War

The most notable historic event associated with the Reynolds house occurred during Joseph Reynolds II occupancy. In 1778, the Marquis de LaFayette, in command of the ports around the Island of Rhode Island, was entrusted with the care of Warren, Bristol and the eastern shore. His principal Gorps was stationed at Bristol and from September 7 to September 23 General Lafayette himself had headquarters in the Reynolds' house, where the north (parlor) chamber is still known as LaFayette's room. The story that has been passed down since that time, however, refers to September 7th, the day Mrs. Reynolds was awaiting the arrival of her distinguished guest. An hour before he was expected, a young Frenchman rode up to the house, dismounted, tied his horse to a tree, and on being greeted, asked for something to eat. Accordingly, Mrs. Reynolds seated him at the table prepared for the General where he stayed so long that she felt obliged to tell him she must prepare for LaFayette's arrival. Whereupon, her visitor replied, "Madam, I am LaBayette." He was twenty-one at the time.

9.	Major	Bibliographical	References	
				

Arnold, Vol.	James N.: 6, Part 1,	Vital Records of Rhode Island (Providence, R.I. pp. 45-46, 100-101, 159.	1894),
		(See Continuation Sheet #10)	

		(See Cor	ntinuation Sheet #10)
10.	Geographical Data		
Quadran	ngle name <u>Bristol</u>	cre	Quadrangle scale 1:24,000
A 1 9 Zone C	3 1 0 3 1 0 4 6 1 6 9 3 0 Easting Northing	B Zone D	Easting Northing
3, as	The nominated property is coes defined in the records of the ares 21,388 square feet. This	e Town of area incl	Bristol Tax Assessor, and Ludes the Reynolds House and its
state	code	county	code
state	code	county	code
11.	Form Prepared By		
	into inocto 1. Downing		
			The state of the s
			state Rhode Island 02903
		rvation	Officer Certification
		te is:	
665), I he accordin	ereby nominate this property for inclusion in the ing to the criteria and procedures set forth by the i	National Registe	r and certify that it has been evaluated
Acreage of nominated property less than one acre Oudrangle name Bristol Quadrangle scale 1:24,000 Outrangle name Bristol Quadrangle scale 1:24,000 A 1,9 3 1,0 3,10 4,6 1,6 9,30 B Cone Easting Northing C C Easting Northing C C C Easting Northing C C C C C C C C C C C			
\$16 k _ 8 / e-	IPS use only	•	date
Attes			date
' Chief	f of Registration		



National Register of Historic Places Inventory—Nomination Form

For NPS use only received date entered

Continuation sheet 10

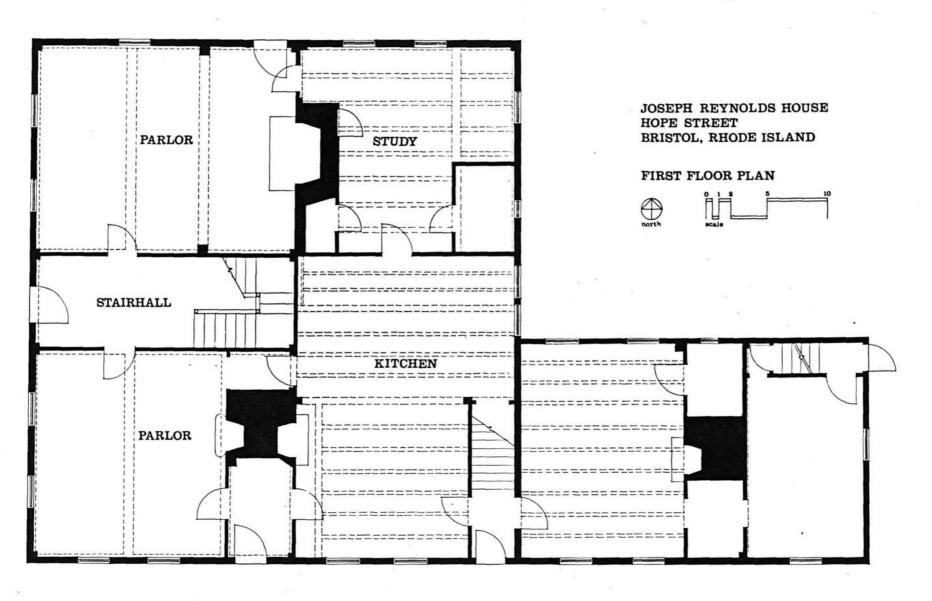
Item number

9

Page 2

- Burleigh, William J.: <u>The houses of Bristol, Rhode Island</u> (in <u>Pencil Points</u>, Vol. 17, No. 6, pp. 335-350. June, 1936).
- DeWolf, K.H.: Souvenir Views of Bristol, Rhode Island (Bristol, R.I. 1902).
- Downing, Antoinette F.: <u>Early Homes of Rhode Island</u> (Richmond, Va., 1937), pp. 69, 71-77, 79, 129, 152, 165, 167, 169, 171, 205.
- Munro, Eilfred H.: <u>Tales of an Old Seaport; A General Sketch of the History of Bristol</u>, Rhode Island. Princeton, 1917.
- Pardee, Alice DeWolf: Architectural and Historical Bristol, Rhode Island (Brsitol, R.I., 1960).
- Reynolds, Marion H.: The History of Some of the Descendants of Robert and Mary Reynolds (1630?-1931) of Boston, Mass. (Brooklyn, N.Y., 1931.
- Tingley, Henry F., Jr.: A Brief Account of One Line of Descendants of Robert and Mary Reynolds of Boston (1630-1981). Providence, R.I., 1981. Photos: 1 ext. (nd), 4 int. (1937).
- Beautiful Bristol. Bristol Phoenix Souvenir Supplement (Bristol, R.I., 1903).
- Historic American Buildings Survey Inventory, RI5 #157; Catalog, 1941; Supplement (1959); RI Catalog (unpublished) 1972. (RI-70) NR 1972. Photos: 1 ext. (nd), 4 int. (1937), 9 sheets.
- Scrap Book III, pp. 235-239: (Unidentified newspaper clippings)
 "Bristol's Early Settlers" (May 17, 1891)
 "Where LaFayette Wrote" (ca. 1891)

0-semble 7/19/90



Form 10-300 (Dec. 1968)

UNITED STATES DEPARTMENT OF THE INTERIOR NATIONAL PARK SERVICE

NATIONAL REGISTER OF HISTORIC PLACES

INVENTORY - NOMINATION FORM

STATE: Rhode Island

COUNTY:

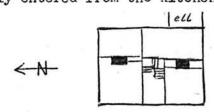
Bristol

FOR NPS USE ONLY ENTRY NUMBER DATE

(Type all entries	s – complete applicab	le sections	s)			\dashv
1. NAME					<u>'</u>	
Reynolds (Jo	seph) House					
AND/OR HISTORIC:	7 19					\neg
G	• * * *					
2. LOCATION STREET AND NUMBER:						-
	mant					- 1
956, Hope St	reeu .					-
Bristol			- X 1 1			
Rhode Island	1. 02809	CODE C	Brist	ol	00	
3. CLASSIFICATION	,					
	T			T	ACCESSIBLE	
CATEGORY OWNERSHIP				STATUS	TO THE PUBL	200
District Building K	Public D Publi	c Acquisitio	n:	Occupied X	Yes:	
Site Structure		Process		Unoccupied	Restricted	
	Both 🗆 B	eing Conside	ered 🗆	Preservation work	Unrestricted	
Object				in progress	No:	凶
PRESENT USE (Check One or)	More as Appropriate)			III	'	\neg
Agricultural Govern	nent Park		☐ Tran	asportation	Comments	\Box
Commercial Industri		Residence	-	er (Specify)		
Educational Military				. (opecity)	. = = 3	-
Entertainment Museum				J.	\	_
	Beleman	-	Ц —			
4. OWNER OF PROPERTY						
	arter and Names 7	out on				+
STREET AND NUMBER:	exter and Nancy 2	exter				+
956, Hope St	mont					11
CITY OR TOWN:	1,600		STATE:		CODE	\vdash
				do Tolland		1
Bristol,			nno	de Island	144	1
5. LOCATION OF LEGAL DESC						
A STANDARD CONTRACTOR OF THE STANDARD CONTRACTOR	DEEDS, ETC:				/	
Town Hall						1
Control of the contro					/	Ų.
Court Street	;		122.22			_
CITY OR TOWN:			STATE	do Telland 1	CODE	
Bristol			Rho	de Island	144	
APPROXIMATE ACREAGE OF	NOMINATED PROPERTY:	less th	an one ac	re		i
6. REPRESENTATION IN EXIST	TING SURVEYS				•	
TITLE OF SURVEY:						
Not yet so	represented			-		
DATE OF SURVEY:		deral 🗌	State 🗌	County 🗌 L	ocal 🗆	
DEPOSITORY FOR SURVEY RE	CORDS:					
STREET AND NUMBER:						1
CITY OR TOWN:			STATE:		CODE	

7.	DESCRIPTION				94					
	CONDITION				100000	(Check Or	10)			
		Excellent	Good	Fair		Deteriorated		Ruins 🗌	Unexposed	
			(Che	ck One)				(Che	ck One)	
	INTEGRITY	Altered	K	Unalter	ed 🔲		Mov	ed 🗆	Original Site 💢	
				If to away Di		45554544				

This house, begun in 1698 by Joseph Reynolds, is a timber and clapboard structure, five bays wide, on a stone for ndation. The main portion of the house has a salt-box side silhouette, for the gable roof, which is above three full storeys at the front, slopes down to a point less than two storeys above ground at the rear of the house. Across the front of the house the eaves cornice projects above a plaster cove, following English XVII Century examples. It is built on a centre-hall, four-room plan with two interior chimneys. Behind the first floor's two front rooms and hall the original kitchen and store-roomrun across the back of the house in the low portion of the salt-box." A wooden two-storey ell-perhaps as old as the main house--extends from the rear of the house and was originally entered from the kitchen.



Over two-and-a-half centuries the house has had various minor modernisations or modifications (a pedimented, fanlighted front door, enlarged windows with six-over-six-pane sashes, some new interior doors etc.) and some enlargement and minor changes in plan (a brick extension to the ell, the introduction of bathrooms, a passageway etc.), but its basic form and fabric-in particular its interior trim--remain intact to an exceptional degree. Bristol was part of Massachusetts when the house was built, and the plan is typical of early ones in that state. The house more than meets the specifications laid down for Bristol building: i. e., all buildings in the new town to be at least two storeys high.

The entrance hall contains the stairway to the second floor, rising in three runs with platform rests at each turn. The stair-rail has turned, rather stocky, balusters fitted into a hand-rail moulded on its outer side only. Half-balusters butt against the angle-posts of the rail. These posts and newel are topped by turned ball-like ornaments on short necks, and at the turns of the stairs have pendants of acorn shape. The string-course of the stair is ornamented with a huge and primitive torus moulding.

The structure of the house is revealed internally: corner-posts, summer-beams (in two rooms there are crossed summer-beams); but these members were mostly encased, and in some rooms their encasement marble-ised to correspond with other trim. In the large (17 by 21 feet) par-

(See Continuation Sheet)

Form 10-300a (July 1969)

UNITED STATES DEPARTMENT OF THE INTERIOR NATIONAL PARK SERVICE

NATIONAL REGISTER OF HISTORIC PLACES INVENTORY - NOMINATION FORM

Rhode Island	
COUNTY	
Bristol	
FOR NPS USE OF	NLY _
ENTRY NUMBER	DATE

(Continuation Sheet)--1.

(Number all entries)

7. Description.

lour on the first floorwery large early bolection-moulding panelling originally extended across the entire fireplace wall (the end sections of this panelling were removed some years ago but are now being restored. All woodwork in this room and the room above was marbleised, and the combination of the very heavy bolection panelling together with the fine marbleising (that never had been painted over until the 1950's) makes these rooms the most important examples of such early finish in the state. Other downstairs rooms retain much of their original trim in the way of door-casings, window-surrounds etc., and much of their original hardware, though otherwise having doors hung and mantels installed in the XIX Century. The kitchen and storage area across the rear of the first floor were, and are, of good size--though they have now been partially subdivided and put to new uses.

The second floor contains four chambers--largely with original plaster and trim, as below, and the north-west room is the most notable. This room also has the massively-scaled bolection panellingused in the parlour below. Here it is restricted to the area above the fireplace and to two flanking doors. In this room, too, all woodwork was marbleised; it was also painted over about 1955 (for the first time) but is to be restored.

The third floor was some years ago altered to contain five rooms and one bathroom, but still retains its original wide floor-boards and visible corner-posts. The woodn rear ell was constructed on a stone foundation like that of the main house, which it may, however, slightly postdate. This ell was in turn extended by a brick section which contains five rooms on two floors. There still remains much old trim in both sections of the ell.

The grounds of the Reynolds house once comprised ten acres, with numerous outbuildings. This property in time has been reduced to less than one acre; and no outbuildings remain although some wells and mill-stones of former use do. The house remained in the ownership of Reynolds descendants until 1930. Under subsequent ownership it was divided into four apartments and so used until recently. The current owners are undertaking restoration of the house—as far as practically possible and desirable—to it original or XVIII—Century appearance, and they have a still sound and more than usually intact structure to work upon.

ERIOD	(Check One or M	fore as A	ppropriate)			-		
	Pre-Columbian		16th Centur	у 🗆	18th Centur	у 🔼	20th Century	
	15th Century		17th Centur	y X	19th Centur	y 🗆	347	
SPECIF	IC DATE(S) (II A	pplicable	and Known)	698 fi	ř		•	
REAS	OF SIGNIFICANC	E (Chec	k One or More as	Appropria	ate)	4		
	Abor iginal		Education		Political		Urban Planning	
	Prehistoric		Engineering		Religion/Phi-		Other (Specify)	
•	Historic		Industry		losophy	\Box	2	
	Agriculture		Invention		Science			
80.7	Art		DEDESTROME		Sculpture			
	Commerce		Architecture	X	Social/Human-			
	Communications		Literature		itarian			
	Conservation		Military	CXI	Theater			
					Transportation	250-05		

STATEMENT OF SIGNIFICANCE (Include Personages, Dates, Events, Etc.)

The Reynolds house takes importance from its early date, its size (exceeding even the town founders' requirement of two storeys and four rooms) and its important marbleised interior trim as described in Section 7. Due to the standing in Bristol of the family which built it and lived in it, it must in its first century have been a noticeable and well-known structure in the town.

In 1778 this residence and its staff were put at the disposal of General the Marquis de Lafayette as his Bristol headquarters during the Rhode Island campaign in the Revolutionary War. The Mrs. Reynolds of that day was his hostess, and he occupied the north-west second-floor room described above. A brass marker commemorating his stay was placed on the house by the State of Rhode Island in 1907.

Architecturally, the Reynolds house is the best example of the transitional (XVII Century-XVIII Century) period known in Rhode Island. Few remaining buildings have a cove cornice, and the interiors are very fine: the parlour and chamber above it, with their heavy bolection, marbleised panelling, are spectactular surviving examples of their type.

MATOR	BIBL IOG	DAPHIC	AL D	EFERENCE	- c						1	Page 1500 150	31
T		*************											
Down	pp. 69	ntoine • 71-7	tte 7,	F.: <u>Ea</u> 79, 129,	15%	Homes 2, 165	,	of Rhod 167, 1	e Isla 69, 17	nd (Ric	chmond,	Va.,	1937),
Burl	Leigh,	Willia	m J.	: The	Hous	ses of	F	ristol	, Rhod	e Islar	nd (in F	encil	-
	Points	, Volu	me]	17, No.	6, 1	op. 33	15-	350.	June,	1936).			
Bear			1.	Bristol	Ph	oenix	Sc	ouvenir	Suppl	ement	(Bristol	., R.	I.,
A	1903).			74 L - 7 D -			DL	T.	1 <i>(</i>	D	D	_	7.001.1
Arno				Vital Re						Provide	ence, R.	1.,	1094),
Parc				f: Arch		ctural	_ a	and His	torica	l Brist	tol, Rho	de Is	land
			I.	, 1960).					(Se	e Conti	nuation	Shee	et)
	RAPHICA												
				DE COORD		5070	O R	DEF	INING TH	E CENTER	POINT OF	A PROP	
CORNER	LA	TITUDE		LON	GITUE	E		L	ATITUDE	=	LO	NGITUD	E
	Degrees M	inutes Sec	onds	Degrees Mi	nutes	Seconds				Seconds			
NW NE							a l	41 0	41.	Ol •N	110	10,	46 "W
SE											-		
SW	. 0	- /-				- ° -		7.5		100			
LIST ALI	LSTATES	AND COU	NTIES	FOR PROP	ERTI	ES OVER	LA	PPING ST	ATE OR C	OUNTY BO	UNDARIES		
STATE:						CODE	-	COUNTY					CODE
								1.0		1 - 6 -	21 6 7		
STATE:	-1					CODE	-	COUNTY:					CODE
STATE:						CODE	-	COUNTY:					CODE
STATE:			-			CODE	+	COUNTY:					CODE
							1				V 18		
	PREPAR	ED BY											-1
	ID TITLE:	***		0	٠.				- 4				
ORGANIZ		. Harr	ingt	on, Con	sult	ant	_				DATE		
HC10304	E 2004 1994	and Hi	stor	ical Pr	0001	watio	n	Commiss	sion			mhan	3, 1970
	AND NUMB		3 001	1041 11	6561	Vaul	11	Onimizo	31011		pepue	moer ,	2, 1710
- Sta	te Hous	se. 90	. Sm	ith Str	eet						187		3
CITY OR							s	TATE					CODE
	vidence						L	Rhode	Island	d		V	44
STATE	LIAISON	OFFICE	RCE	RTIFICAT	ION		1	N/	ATIONAL	REGIST	ER VERIFI	CATION	4
													4 8
As the	designate	ed State 1	Liais	on Officer f	or the	Na-		nazogresi congress			on boundaries		
				ct of 1966 (570	operty is in	cluded	in the
				s property f				National	Registe	r.			
				ertify that i			1						
				eria and pr									
				vice. The r		mended		Chief, O	office of	Archeology	and Histo	ric Pres	servation
				omination is		-¥		- AT6					
N	ational [s	tate		ocal	LA	1						
							1	Date					
Name								ATTEST					*
Title													
									Keepe	r of The N	ational Re	gister	
Date								Date					

Form 10-300a (Dec. 1968)

UNITED STATES DEPARTMENT OF THE INTERIOR NATIONAL PARK SERVICE

NATIONAL REGISTER OF HISTORIC PLACES INVENTORY - NOMINATION FORM

(Continuation Sheet) -- 2.


Rhode Islan	nd
Bris tol	
FOR NPS USE	ONLY
ENTRY NUMBER	DATE

(Number	all	entri	es)
---------	-----	-------	-----

9. Major Bibliographical References.

Reynolds, Marion H. Tre History and Some of the Descendants of Robert and Mary Reynolds (1630?-1931) of Boston, Mass. (Brooklyn, N. Y., 1931).

De Wolf, K. H.: Souvenir Views of Bristol, R. I. (Bristol, R. I., 1902).



REYNOLDS (JOSEPH) HOUSE 956 Hope Street Bristol, Rhode Island 02809

Photographer: John Shotwell

1982 Date:

Negative: John Shotwell

Joseph Reynolds House, west facade, showing pedimented fanlight doorway, c. 1800. View:

Photo #1



UNITED STATES DEPARTMENT OF THE INTERIOR NATIONAL PARK SERVICE

NATIONAL REGISTER OF HISTORIC PLACES PROPERTY PHOTOGRAPH FORM

(Type all entries - attach to or enclose with photograph)

TATE	
Rhode Island	C
OUNTY	
Bristol	
FOR NPS USE ON	ILY
ENTRY NUMBER	DATE

COMMON: Reynolds (Joseph) Hon	ıse		
AND/OR HISTORIC:			
2. LOCATION			
street and number: 956, Hope Street			
CITY OR TOWN: Bristol	8		
Rhode Island	CODE	COUNTY: Bristol	001
3. PHOTO REFERENCE			
PHOTO CREDIT: Clifford M. Rens	haw, III		
DATE OF PHOTO: 1971			
NEGATIVE FILED AT: Rhode Island I State House,		servation Commission t, Providence, R. I	
4. IDENTIFICATION			
DESCRIBE VIEW, DIRECTION, ETC.			
Entrance (west) from	t.		
		#	IA



REYNOLDS (JOSEPH) HOUSE 956 Hope Street Bristol, Rhode Island 02809

Photographer: John Shotwell

Date: 1982

Negative: John Shotwell

Joseph Reynolds house, west front detail showing cove cornice and old window. View:

Photo #2



1 PIATE T 6900

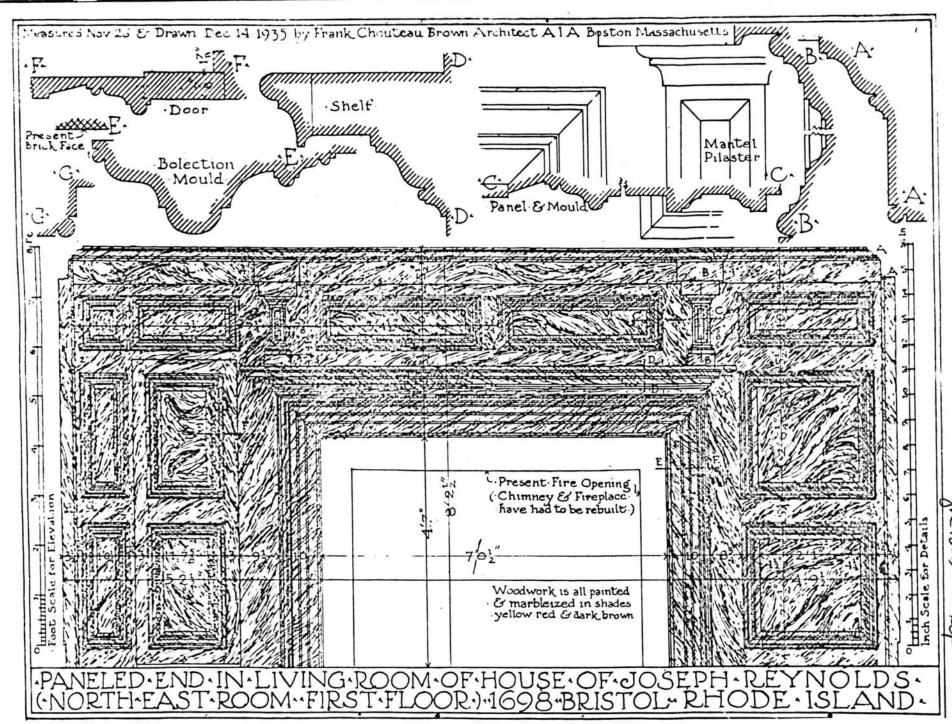
REYNOLDS (JOSEPH) HOUSE 956 Hope Street Bristol, Rhode Island 02809

Photographer: John Shotwell Date: 1982

Negative: John Shotwell

Reynolds house, exterior, south view, showing ell. View:

Photo #3



5- semmes The 180

REYNOLDS (JOSEPH) HOUSE 956 Hope Street Bristol, Rhode Island 02809

Measured drawing by Frank Chouteau Brown 1935 Published in Pencil Prints: Bristol, RI 1935 Northwest parlor paneled fireplace wall.

(Xerox of measured drawing)

(Original copy sent with Joseph Reynolds house nomination - May 31, 1972)

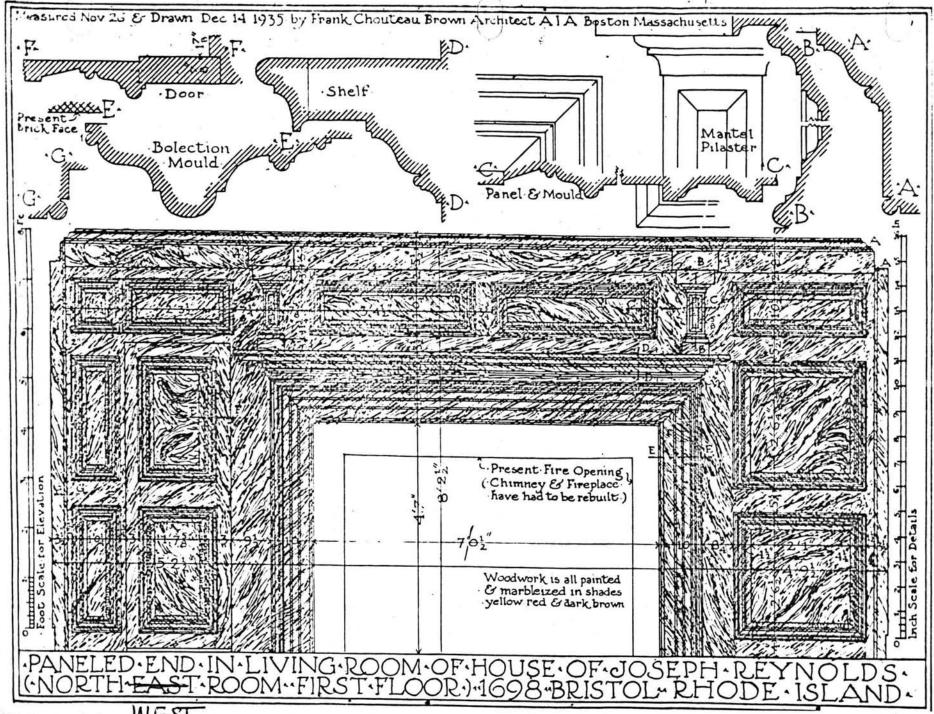
UNITED STATES DEPARTMENT OF THE INTERIOR NATIONAL PARK SERVICE

NATIONAL REGISTER OF HISTORIC PLACES PROPERTY PHOTOGRAPH FORM

and the same of th	
STATE	
Rhode Island	
OUNTY	
Bristol	
FOR NPS USE ON	ILY
ENTRY NUMBER	DATE

code 001
1-3-
•
ommission,
nce, Rhode Island, 0290
. A., of panelled and living-room (north-
Cle

ш ш



REYNOLDS (JOSEPH) HOUSE 956 Hope Street Bristol, Rhode Island 02809

Measured drawing by Frank Chouteau Brown 1935 Published in Pencil Prints: Bristol, RI 1935

Northwest parlor paneled fireplace wall.

(Xerox of measured drawing)

(Original copy sent with Joseph Reynolds house nomination May 31, 1972)

Photo #4b



bos montheours haven apriled)

REYNOLDS (JOSEPH) HOUSE 956 Hope Street Bristol, Rhode Island 02809

Photographer: John Shotwell

Date: 1982

Negative: John Shotwell

View: Joseph Reynolds house, northwest parlor, showing paneling as reconstructed from measured drawings made by Frank Chouteau Brown in 1935 with ground painting, waiting application of marbleizing.




Photographer: John Shotwell

Date: 1982

Negative: John Shotwell

View: Stairway, first floor hall, showing twopanel door into rear room. Painted riser line showing above riser board.



UNITED STATES DEPARTMENT OF THE INTERIOR NATIONAL PARK SERVICE

NATIONAL REGISTER OF HISTORIC PLACES

PROPERTY PHOTOGRAPH FORM

(Type all entries - attach to or enclose with photograph)

STATE	
Rhode Island	
COUNTY	
Bristol	
FOR NPS USE ON	LY
ENTRY NUMBER	DATE

I. NAME			
соммом: Reynolds (Joseph) House		
AND/OR HISTORIC:			
LOCATION			
street and number: 956, Hope Street			
CITY OR TOWN:			
Bristol			
STATE:	CODE	COUNTY:	CODE
Rhode Island	44	Bristol	001
. PHOTO REFERENCE			
PHOTO CREDIT: Robert H. Ze	xter and Nancy Zex	ter	
DATE OF PHOTO: 1971			
NEGATIVE FILED AT: Mr. and 1 956. Hop		ter, Rhode Island, 02809	
I. IDENTIFICATION			
DESCRIBE VIEW, DIRECTION, ET	rc.		
Detail of stairw kitchen passage.	ay in first-floor	front hall and doorway	y to
(Original sent with Jo Entered May 31, 1972")	seph Reynolds hous	e nomination to Nation	nal Register -

Photo #5a





Photo Copy Negative: HABS, 1937

View: Stairhall, first floor

(Xerox submitted to the National Park Service by Richard Anderson for the Joseph Reynolds House National Landmark nomination application.)

Photo #5b



Photographer: Mrs. Richard Anderson

Date: 1982

Negative: Mrs. Richard Anderson

View: Stairway, second to third story, showing old painting defining riser behind the later stair casing.

Photo #6

Steerwase. Showing painted reises treatered often walterstar was murral

ange in anteenth grof the

ouse that boston to has long avette. A ointed for Reynolds ard, Cato, he delayed at last reayette. To am Lafaythe Wangf Massa-Lwas seto members intil 1747. om that of d out for a were stipubuilt of less floor. The allway and and with can-to, was was also full me story at

nan-Hazard

placition pearl




PLATE 20. Joseph Reynolds House, 956 Hope Street, Bristol, stairs, showing half balusters abutting the posts, and the hand rail moulded on the outer edge only.

[75]

Alcond Steer floor Alau way to Third floor


Photographer: Arthur LeBoeuf for Downing Early Homes of Rhode Island

1937 Photo Copy Negative HABS, 1937

View: Stairway from second to third floor

(Xerox submitted by Richard Anderson to the National Park Service for National Historic Landmark application.)

Photo #6a



UNITED STATES DEPARTMENT OF THE INTERIOR NATIONAL PARK SERVICE

NATIONAL REGISTER OF HISTORIC PLACES PROPERTY PHOTOGRAPH FORM

(Type all entries - attach to or enclose with photograph)

DATE

common: Reynolds (Joseph) House			
AND/OR HISTORIC:			
LOCATION			
street and number: 956, Hope Street			
CITY OR TOWN: Bristol			
Rhode Island	CODE C	ounty: B ri stol	001
PHOTO REFERENCE			
рното скеріт: Clifford M. Renshaw,	, III		
DATE OF PHOTO: 1971			
NEGATIVE FILED AT: Rhode Island Hist		ervation Commission t, Providence, R. I	


Exterior from the south-west.

œ

SEE

(Original sent with Joseph Reynolds house nomination to National Register - Entered May 31, 1972")

1-87 ST



Historic American Buildings Survey Arthur A. LeBoeuf, Photographer 1937 FIREPLACE WALL OF KEEPING ROOM

Photographer: Arthur A. LeBoeuf

HABS Photo #RI-70 Copy Negative: HABS

View: Northwest parlor mantel wall with original marbleizing.

(Xerox of copy submitted to National Park Service by Richard Anderson for the Joseph Reynolds House Landmark application.)

Photo #4a



Star way much floor & atter.
showing posters against nort

REYNOLDS (JOSEPH) HOUSE 956 Hope Street Bristol, Rhode Island 02809

Photographer: John Shotwell

Date: 1982

Negative: John Shotwell

View: Fully finished stairway from third floor

into garret, showing rafters of roof at

banister height.



Photographer: John Shotwell

Date: 1982

Negative: John Shotwell

View: Southwest (dining) room. Showing mantelpiece; hall into southeast part of the house, doorway at right leading into south hallway.



Photographer: Mrs. Richard Anderson

Date: 1982

Negative: Mrs. Richard Anderson

View:

Southwest (dining) room. Showing ceiling framing with cased beams and cornice detail.



Gumen Bear passible sorly pained desenotion and mocked rome ce delact

REYNOLDS (JOSEPH) HOUSE 956 Hope Street Bristol, Rhode Island 02809

Photographer: Mrs. Richard Anderson

1982 Date:

Negative: Mrs. Richard Anderson

Detail, southwest (dining) room, showing View: cased summer beam, and molded cornice detail, to be studied for old paint finish.



Photographer: John Shotwell

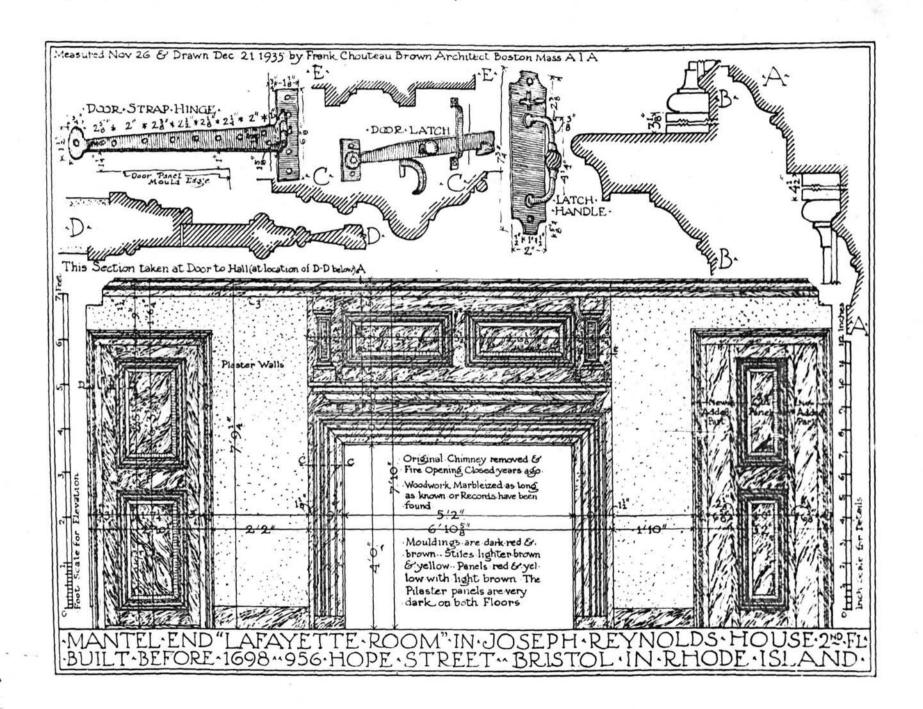
Date: 1982

Negative: John Shotwell

Southeast room (old kitchen) showing mantel, old batten door at left, framing for View:

partition, now removed, entrance into hall

to southeast room.



UNITED STATES DEPARTMENT OF THE INTERIOR NATIONAL PARK SERVICE Rhode Island COUNTY NATIONAL REGISTER OF HISTORIC PLACES Bristol PROPERTY PHOTOGRAPH FORM FOR NPS USE ONLY ENTRY NUMBER DATE (Type all entries - attach to or enclose with photograph) 1. NAME common: Reynolds (Joseph) House AND/OR HISTORIC: 2. LOCATION STREET AND NUMBER: 956, Hope Street CITY OR TOWN: Bristol CODE STATE: COUNTY: CODE Bristol Rhode Island 001 3. PHOTO REFERENCE рното сверит: Pencil Points magazine DATE OF PHOTO: 1935; copy negative, 1970 NEGATIVE FILED AT: Rhode Island Historical Preservation Commission, State House, 90, Smith Street, Providence, Rhode Island, 02903 4. IDENTIFICATION DESCRIBE VIEW, DIRECTION, ETC. Measured drawings by Frank Gouteau Prown, A. I. A., of fireplace wall of north-west chamber on second floor, showing marbleised

S

0

U

 \neg

2

Z

ш

Photo #12b

(Original sent with Joseph Reynolds house nomination to National Register -

panelling, and of hardware and woodwork details.

(Entered May 31, 1972")




PLATE 19. Joseph Reynolds House, 956 Hope Street, Bristol, 1698, fireplace wall of the keeping room chamber. Lafayette's room.

Photographer: Arthur LeBoeuf for Downing, Early Homes of Rhode Island

1937

Photo Copy Negative: HABS

View: Northwest chamber "Lafayette Room" paneled fireplace wall.

(Xerox submitted by Richard Anderson to the National Park Service for National Historic Landmark application.)

Photo #12a



Photographer: John Shotwell

Date: 1982 -

Negative: John Shotwell

View: Northwest chamber (Lafayette Room) showing

mantelpiece with bolection paneling, restored marbleizing. Two panel doors, still painted and to be restored.



STATE UNITED STATES DEPARTMENT OF THE INTERIOR NATIONAL PARK SERVICE Rhode Island COUNTY NATIONAL REGISTER OF HISTORIC PLACES Bristol PROPERTY PHOTOGRAPH FORM FOR NPS USE ONLY ENTRY NUMBER DATE (Type all entries - attach to or enclose with photograph) S Z 1. NAME 0 соммом: Reynolds (Joseph) House AND/OR HISTORIC: LOCATION STREET AND NUMBER U 956, Hope Street \neg CITY OR TOWN: œ Bristol -STATE: COUNTY: CODE CODE Rhode Island 11/1 Bristol 001 S 3. PHOTO REFERENCE Z PHOTO CREDIT: Robert H. Zexter and Nancy Zexter DATE OF PHOTO: 1971 NEGATIVE FILED AT: Mr. and Mrs. Robert H. Zexter, . ш 956, Hope Street, Bristol, Rhode Island, 02809 ш 4. IDENTIFICATION DESCRIBE VIEW, DIRECTION, ETC. Fireplace wall of north-wast room (Lafayette bedchamber) on second floor, with paint of 1950's applied over original marbleised trim, which is to undergo restoration.

THE STATE OF THE PERSON OF THE

(Original sent with Joseph Reynolds house nomination to National Register -

Entered May 31, 1972")



Photographer: Mrs. Richard Anderson

Date: 1982

Negative: Mrs. Richard Anderson

View: Southwest chamber, showing one story mantelpiece, two-panel closet door, four-panel door into upstairs south hall, cased summer

beams.



Form 10-301 (July 1969)

UNITED STATES DEPARTMENT OF THE INTERIOR NATIONAL PARK SERVICE

NATIONAL REGISTER OF HISTORIC PLACES PROPERTY MAP FORM

(Type all entries - attach to or enclose with map)

STATE	
Rhode Island	
COUNTY	
Bristol	
FOR NPS USE ON	LY
ENTRY NUMBER	DATE

COMMON: Reynolds (Joseph) Hou	use	
AND/OR HISTORIC:		
2. LOCATION		
street and number: 956, Hope Street	*	
CITY OR TOWN: Bristol		
Rhode Island	. Lip county: Bristol	001
3. MAP REFERENCE		
SOURCE: U. S. Geological Sur	vey	
SCALE: 7: 21:000		
DATE: 1955		
4. REQUIREMENTS		
TO BE INCLUDED ON ALL MAPS		
1. Property broundaries where requir	red.	
2. North arrow.		
Latitude and longitude reference.		