-UNITED STATES DEPARTMENT OF THE INTERIOR NATIONAL PARK SERVICE

NATIONAL REGISTER OF HISTORIC PLACES INVENTORY -- NOMINATION FORM

FOR NPS U	ISE ONLY	(an Sui 1996 an 1907	A. 600-304/50200
	SPROMERS AND ST		3,474.000	
17.000.000.000.000.000				
RECEIVED			7. A.	
05050450	6899 P. P. P. P. S.			
THECEIVED			Marie Balance	
10/20/20/20 20/20/20			100 CONTRACTOR (1980)	
15 (25 (SO) 5 (SO)				
DATE ENT				
IDATE ENTE	FRFD			
		<u> 1. pr</u> esiden e rste e rst 6. keheter	wa wa waka wa katao ka katao ka katao	geen a page group per page of the

MIVE TOWN THOM TOWN TOWN	DAIL CHICKED
SEE INSTRUCTIONS IN HOW TO COMPLET TYPE ALL ENTRIES COMPLET	ETE NATIONAL REGISTER FORMS TE APPLICABLE SECTIONS
1 NAME	
нытопіс Harris Warehouse	
AND/OR COMMON	
2 LOCATION	
STREET & NUMBER 61 Railroad Street	
CITY, TOWN	NOT FOR PUBLICATION CONGRESSIONAL DISTRICT
Woonsocketvicinity of	#1 Hon. Fernand J. St. Germain
Rhode Island CODE	Providence 007
3 CLASSIFICATION	
CATEGORY OWNERSHIP STAT	US PRESENT USE
DISTRICTPUBLIC &_OCCUPI X_BUILDING(S)	AGRICULTURE MUSEUM UPIED ACOMMERCIAL PARK IN PROGRESS EDUCATIONAL PRIVATE RESIDENCE ESSIBLE ENTERTAINMENT RELIGIOUS
OWNER OF PROPERTY	
NAME Cayer Construction Company	
STREET & NUMBER 61 Railroad Street	
Woonsocket vicinity of	STATE Rhode: Island
5 LOCATION OF LEGAL DESCRIPTION	N
COURTHOUSE. REGISTRY OF DEEDS,ETC. City Clerk's office	- City Hall
STREET & NUMBER 69 Main Street	
CITY TOWN Woonsocket	STATE Rhode Island
6 REPRESENTATION IN EXISTING SU	RVEYS
' TITLE Woonsocket, Rhode Island Statew	ide Preservation Report P-W-1
DATE 1976	FEDERAL XXSTATECOUNTYLOCAL
DEPOSITORY FOR SURVEY RECORDS Rhode Island Historical	
CITY. TOWN Providence	STATE Rhode Island

CONDITION

CHECK ONE

CHECK ONE

__EXCELLENT

__FAIR

__DETERIORATED
__RUINS

__UNEXPOSED

__UNALTERED

XORIGINAL SITE

__MOVED DATE_

DESCRIBE THE PRESENT AND ORIGINAL (IF KNOWN) PHYSICAL APPEARANCE

The Harris Warehouse stands on a gently sloping site surrounded by parking lots in a section of Woonsocket characterized by a mix of commercial and industrial land uses. The warehouse rises abruptly from the sidewalk edge and faces south to Railroad Street and, across the street, to the Providence & Worcester tracks. Rising north of Railroad Street and the warehouse is Cato Hill, a mid-nineteenth century working class residential neighborhood which is also being nominated to the Register.

The masonry walls of the warehouse are laid up in stuccoed stone rubble approximately two feet thick. The slate roof is a simple two-pitch gable, and the dentilated cornices are brick. The building has a full basement and stands 3½-stories tall above grade. Its most unusual feature is its form. It is arc-shaped or, more precisely, in plan it is a sector of an annulus, with a central angle of about 230 and radii of 200 and 244 feet. This curved form repeats the line of a railroad spur (now gone) which ran into the building; the spur was designed for a maximum speed of approximately ten miles per hour.

Fenestration is irregular on all elevations save the rear (north) face; the original 12/12 double hung sash remain in some window openings, but many openings are boarded up. Most windows on the east and west elevations are in the third story. Entrances to the building are on the south facade. Here, at the ground level, are a small personnel doorway, and a large roundheaded archway with brick voissoirs, fifteen feet high and fourteen feet wide, designed as the railroad freight car entrance. The archway is now partially filled in and has been fitted with a modern, roll-up, garage-type paneled door. Above the personnel entrance at the second and third story levels are small freight doors, and over a garret window was a projected beam to which tackle was fastened. The only other entrance is a wide basement-level opening on the east side, now filled in and only two feet in the clear above grade.*

The warehouse is approximetely seventy-four feet long and forty-four feet wide, with 3600 square feet of floor space on each level. Interior spaces were apparently left open originally, and the only major usurpation of available space was a simple, winding staircase located in the southeast corner. As befits a warehouse, the interior was very plain. The walls were plastered over and whitewashed, the floors were thick plank, and the ceilings were nothing more than the exposed undersurface of the floor above. The heavy post and beam wood frame supporting the floors is divided into nine structural bays along the longitudinal axis of the building and is secured laterally by tie rods and tie plates running through the masonry walls.

*The purpose of this opening is presently unknown; it may have been created when part of the building was used for coal storage.

(See Continuation Sheet 1)

Form No. 10-300a *(Rev. 10174) .

UNITED STATES DEPARTMENT OF THE INTERIOR NATIONAL PARK SERVICE

NATIONAL REGISTER OF HISTORIC PLACES INVENTORY -- NOMINATION FORM

FOR NPS USE ONLY	760
RECEIVED	
DATE ENTERED	

CONTINUATION SHEET

ITEM NUMBER

PAGE 2

The interior has been altered in the twentieth century. A brick chimney stack against the rear wall was closed up, the ground floor was subdivided with wood partitions, and a freight elevator was installed at the south end of the building. Basic electrical service, plumbing, and heating were also introduced before the Second World War. Presently, the warehouse is being converted for office and shop use by the Cayer Construction Company. Cayer created offices on the second floor, installed improved systems and added a fire escape at the rear of the building. In making these changes the owners have respected the character of the structure, preserving original materials and finish wherever possible.

The Harris Warehouse has suffered from past neglect and, though basically in sound condition, needs considerable repair to put it back into prime condition. However, the alterations which have been made over the years are either of minor importance or could easily be removed at some future date.

PERIOD

AREAS OF SIGNIFICANCE -- CHECK AND JUSTIEY BELOW

1,EIIIQB	Al			
PREHISTORIC	_ARCHEOLOGY-PREHISTORIC	COMMUNITY PLANNING	LANDSCAPE ARCHITECTURE	RELIGION
1400-1499	ARCHEOLOGY-HISTORIC	CONSERVATION	_LAW '	SCIENCE
1500-1599	AGRICULTURE	ECONOMICS	LITERATURE .	SCULPTURE
_1600-1699	XARCHITECTURE	EDUCATION	MILITARY	_SOCIAL/HUMANITARIAN
1700-1799 _X1800-1899	ART	X_ENGINEERING	music .	THEATER
1900-	COMMERCE	EXPLORATION/SETTLEMENT	PHILOSOPHY	XTRANSPORTATION
1500-	COMMUNICATIONS	XINDUSTRY	POLITICS/GOVERNMENT	_OTHER (SPECIFY)

_INVENTION

SPECIFIC DATES

1855

BUILDER/ARCHITECT

STATEMENT OF SIGNIFICANCE

The Harris Warehouse is significant both locally and at the state level to the history of transportation, industry, engineering and architecture. Edward Harris, Woonsocket's premier industrialist, erected the building in 1855 to handle freight for his woolen mills. According to a contemporary newspaper account, a railroad spur led into the building so that cars could discharge their freight from inside. The curved form of this rugged, utilitarian structure was dictated by the configuration of the rail spur, and its straightforward construction, combining masonry walls and heavy timber framing, was designed to respond to the need for great load-bearing capacity and fire safety. No building better expresses the aphorism, "form follows function."

Using \$2,500 he had saved and another \$1,000 he borrowed, Harris came to Woonsocket in 1831 to open a small satinet manufacturing operation in rented factory space. By 1850 his woolen goods were known throughout the country for their high quality, and he was the wealthiest man in town. His production was worth \$275,000 annually and he employed 340 hands in several mills. Harris was Woonsocket's leading citizen, active in local business and civic affairs as well as state politics, where he was identified with the anti-slavery movement. He had a keen interest in the development of the community and promoted it in a public-spirited fashion by donating land for a high school, promoting the establishment of the first free library in the state, and erecting an imposing block containing stores, a lecture hall and school (which later housed the library), which he gave to a board of trustees to administer for the benefit of the people of Woonsocket.

First and foremost, however, Edward Harris was an industrial entrepreneur, and no well preserved building better reflects Harris' activities as a mill owner than the warehouse on Railroad Street. It is a unique example of a mid-nineteenth century storage facility specifically designed to link a manufacturing operation with the most efficient transportation system available.

(See Continuation Sheet 2)

Form No. 10-300a (Rev. 10-74)

UNITED STATES DEPARTMENT OF THE INTERIOR
NATIONAL PARK SERVICE

NATIONAL REGISTER OF HISTORIC PLACES INVENTORY -- NOMINATION FORM

FOR NPS USE ONLY	. 7	1,500	
1 1 - 1 - 1 - 1 - 1 - 1 - 1 - 1 - 1 - 1			
RECEIVED			
		9000 T	

CONTINUATION SHEET

2

ITEM NUMBER

PAGE

2

Before the railroad came, most freight was carried to and from Woonsocket in wagons, largely over old, unimproved highways, and the lack of better facilities deterred the expansion of industry. Blackstone Canal, which opened in 1828 and linked Woonsocket to Providence and Worcester, promised great improvements. It never became a major carrier, however, because of conflicts over water rights which embroiled the canal operators with the owners of water-powered mills along its route. As a result, new efforts were made during the 1830's to improve transportation; a series of proposals developed for constructing privately funded turnpikes, but none were ever built. the late '30's plans were being formulated for a rail line linking Worcester and Providence, with Woonsocket as the major intermediate stop, and finally, in 1847, the Providence and Worcester Railroad 1847 marks a significant developmental threshold for Woonsocket, opened. for from that date onward industrial expansion could continue assured of abundant and reliable transportation for the raw materials required in local factories (cotton, wool and, later, coal), and assured as well of a wide and accessible market.

Woonsocket was Rhode Island's third largest industrial center by 1850, and the only one of the three without a port. Maintaining this position of importance depended upon the railroad. More than any other structure, the Harris Warehouse demonstrates the critical bond between the city's industrial economy and rail transport.

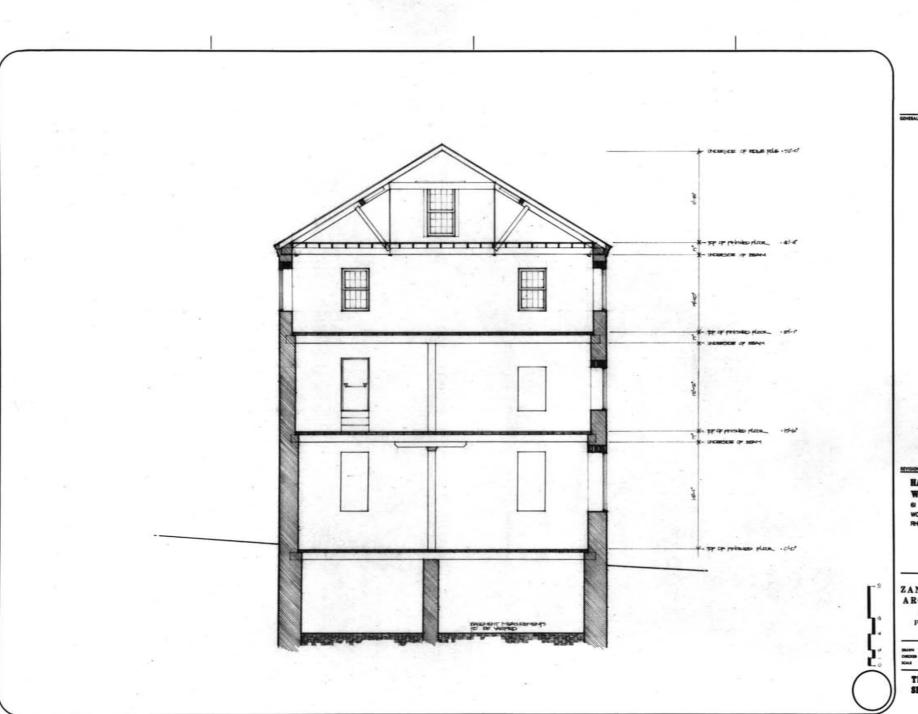
म र परा		() 17	BIBLIOGR	A FOTTT	~ A T	T3 V 13 Y 3 T3	DELCHAR
al'w	AZIA I	II DK	RIKLIGHER	АРНИ	: A I	кичк	
CAN	TATVE		DIDDIOON			T/Y. TIT	

Chase, David W. <u>Woonsocket</u>, <u>Rhode Island -- Statewide Historic</u>

<u>Preservation Report P-W-l</u>, <u>Rhode Island Historical Preservation</u>

<u>Commission</u>, 1976.

		• •	1
10 GEOGRAPHICAL DATA ACREAGE OF NOMINATED PROPERTY less than 1 acre UTM REFERENCES			
A 1,9 2 9, 1 7,2,0 4, 6 5, 3 0, 6,0 B	NC NC	DRTHING	
VERBAL BOUNDARY DESCRIPTION			
LIST ALL STATES AND COUNTIES FOR PROPERTIES OVERLAPPING STATE OF	R COUNTY	BOUNDA	RIES
. STATE CODE COUNTY			CODE
STATE CODE COUNTY	· · · · · · · · · · · · · · · · · · ·		CODE
Rhode Island Historical Preservation Commission STREET & NUMBER 150 Benefit Street 401	DATE A p TELEPHONE - 2 7 7 - 2		0, 1976
CITY OR TOWN Providence	STATE	· · ·	Island
STATE HISTORIC PRESERVATION OFFICER CERTITIES OF THE EVALUATED SIGNIFICANCE OF THIS PROPERTY WITHIN THE	IFICAT	ION	7374114
NATIONAL STATE X	LOCAL	-	
As the designated State Historic Preservation Officer for the National Historic Preservation A hereby nominate this property for inclusion in the National Register and certify that it has criteria and procedures set forth by the National Park Service.			
FEDERAL REPRESENTATIVE SIGNATURE		· · · ·	·
TITLE State Historic Preservation Officer	DATE A	pril	30, 1976
FOR NPS USE ONLY I HEREBY CERTIFY THAT THIS PROPERTY IS INCLUDED IN THE NATIONAL REGISTER	DATE	•	
DIRECTOR, OFFICE OF ARCHEOLOGY AND HISTORIC PRESERVATION ATTEST:	DATE		
KEEPER OF THE NATIONAL REGISTER			





HARRIS WAREHOUSE

GI RAILROAD STREET WOONSOCKET, RHODE ISLAND

ZANE ANDERSON ARCHITECT INC.

PROVIDENCE, R. I. 401-521-2600

mum dhp cecus 2016 XXII V4

TRANSVERSE SECTION

Harris Warehouse 61 Railroad Street Woonsocket, R. I.

Draftsman: Zane Anderson

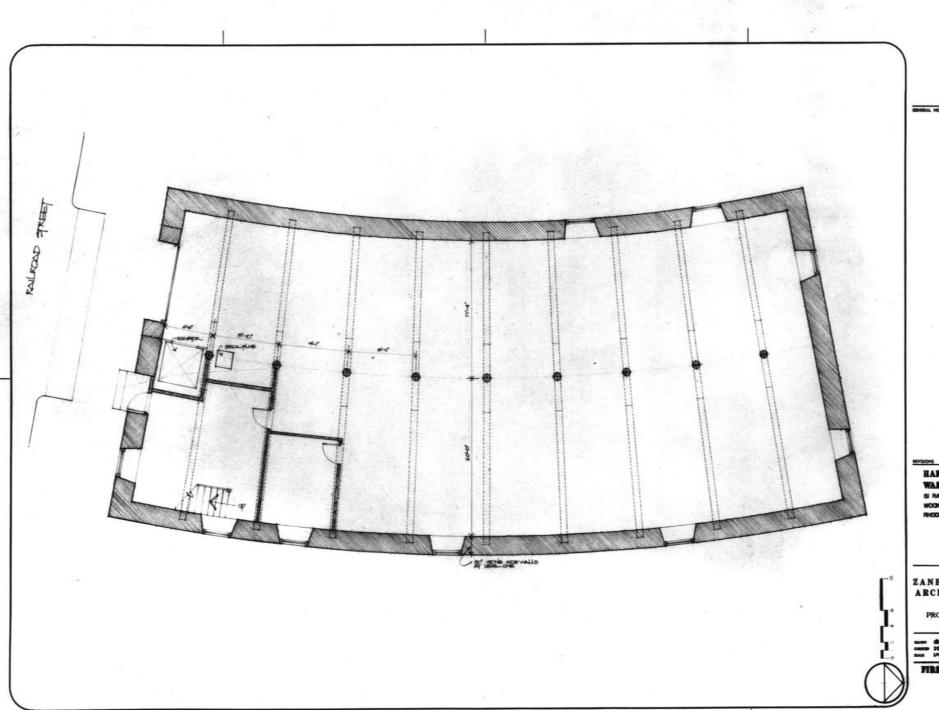
April, 1976

Negative: Zane Anderson, Architect

Providence, R. I.

Section, Harris Warehouse

#4



HARRIS WAREHOUSE

GI RALPOAD STREET WOOMSOCKET, RHODE ISLAND

ZANE ANDERSON ARCHITECT INC.

PROVIDENCE, R. L 401-521-2600


PIRST LEVEL PLAN

Harris Warehouse 61 Railroad Street Woonsocket, R. I.

Photographer: David Chase April 1, 1976 Negative: R. I. Historical Preservation Commission Providence, R. I.

Facade, Harris Warehouse, looking to the northeast

2



Harris Warehouse 61 Railroad Street Woonsocket, R. I.

Photographer: David Chase April, 1976 Negative: R. I. Historical Preservation Commission Providence, R. I.

General view, Harris Warehouse, looking to the northeast.

#1

