Name of related multiple property listing:

present

National Register of Historic Places Registration Form

1. Name of Property
nistoric name: <u>Red House</u> other name/site number:
-
2. Location
street & number:2403
not for publication: <u>N/A</u>
city/town: South Kingstown vicinity: N/A
state: RI county: Washington code: 009 zip code: 02879
3. Classification
Ownership of Property: <u>private</u>
Category of Property: <u>building</u>
Number of Resources within Property:
Contributing Noncontributing
1 buildings sites structures
objects 1 Total
Number of contributing resources previously listed in the National Register: <u>NA</u>

Single-family Houses in Rhode Island, 1636-

6. Function or Use

DOMESTIC

Sub:

Signature of Keeper

single dwelling

Date

of Action

Current:

Historic:

DOMESTIC

Sub:

single dwelling

USDI/NPS NRH Property name	IP Registra <u>R</u>	anon Form ed House, Washing	ton Co	unty, Sout	h Kings	town, RI	– (age 5
7. Description				•			
Architectural Cla	assification	1:					
Other Description				•	<u>-</u>	,	
Materials: four wall		STONE/Granite OOD/Clapboard	roof other	WOOD/Shin			
Describe presen	nt and histo	oric physical appearance.					
						X See co	ontinuation sheet
8. Statement of	Significa	nce					ş
Certifying officia	l has cons	sidered the significance of t	his proper	ty in relation to o	ther proper	ties: <u>loca</u> l	lly
Applicable Natio	nal Regist	er Criteria: <u>C</u>			·		
Criteria Conside	rations (Ex	cceptions):					
Areas of Signific	ance: A	RCHITECTURE		<u></u>			
		· · · · · · · · · · · · · · · · · · ·					
						•	
Period(s) of Sigr	 nificance:	ca. 1732					
Significant Dates	s: <u>ca.</u>	<u> </u>					
Significant Perso	on(s): <u>N</u>	/A					
Cultural Affiliation	n: <u>N</u>	/A		•			
Architect/Builder	r:					_ _	
	. –					_	

State significance of property, and justify criteria, criteria considerations, and areas and periods of significance noted above.

preliminary determination of individual listing (36 CFR 67) has been requested. previously listed in the National Register previously determined eligible by the National Register designated a National Historic Landmark recorded by Historic American Buildings Survey # recorded by Historic American Engineering Record #
rimary Location of Additional Data:

 Other state agency	,
 Federal agency	
 Local government	
 University	
 Other Specify Repository:	

Acreage of Propert	y: <u>le</u>	ss than	one acre				
JTM References:	Zone	Easting	Northing		Zone	Easting	Northing
A C	<u>19</u>	285100	4586220	B D			

See continuation sheet.

Verbal Boundary Description: X See continuation sheet.

Boundary Justification: X See continuation sheet.

11. Form Prepared By

10. Geographical Data

Virginia H. Adams, Senior Architectural Historian; and Name/Title: Catherine deJarnette Vieth, Assistant Architectural Historian

Organization: The Public Archaeology Laboratory, Inc. Date: <u>Sept. 1995</u>

Telephone: <u>(401)728-8780</u> Street & Number: 210 Lonsdale Avenue State: <u>RI</u> ZIP: <u>02860</u> City or Town: Pawtucket

National Register of Historic Places Continuation Sheet

Property name	Red House,	Washington	County,	South	<u>Kingstown,</u>	RI		
Section number	7						Page	5

Description

The Red House at 2403 Post Road is a 2-1/2-story, 4-by-2 bay, flankgable, 18th-century house with an off-center brick chimney with a corbelled cap and an end-gable kitchen ell extending two bays to the rear (north). The house is situated at the northwest corner of Post Road and Red House Lane on a small, landscaped lot and faces south. It has undergone a complete and careful restoration over the past eight years. The house is clad in relatively new wood clapboard with wood cornice returns and simple The roof is covered in new wood shingles. The ledged tongueand-groove door, located off-center on the facade (south), has a plain surround with a projecting splayed lintel and a granite block step. foundation is also granite block. The windows are replaced 12/12 doublehung sash with projecting wood frames, lintels, and sills. floor windows are framed into the roof cornice. Prior to renovation, the house was sheathed in wood shingle with asphalt roof shingles and a hippedroof front porch. The windows had been altered to 2/2 double hung sash with the exception of one original 12/12 window on the second story of the The replacement windows and window surrounds are copies north elevation. of the surviving original window. A triple window was given 12/12 double hung sash, but was left in the modern grouping.

The kitchen ell on the east end of the rear (north) elevation is 1 bay wide, 2 bays deep, and 1 story tall under a gable roof. Wood clapboard was found on the wall between the house and ell, suggesting that the ell was added after the original construction of the house. In addition, the foundation is brick and stone, rather than granite block. The small brick chimney on the interior of the dining room was probably an exterior chimney on the original north elevation. An enclosed staircase was also added at the west end of the rear of the house. More recently, a side-gable, 1-bay "mudroom" was added to the north end of the west elevation of the kitchen ell in 1991-92. The simple entrance on the south elevation of the mudroom now serves as the common entrance to the house.

The interior plan configuration is half of a five room plan around three sides of a massive off-center chimney. It includes an entrance and stair hall in the southwest corner of the house and a living room with a fireplace in the southeast corner. Continuing counter-clockwise are a bath/laundry room and a sitting/keeping room. The sitting room contains a large fireplace with a beehive oven, suggesting that it was the original kitchen of the house. The front-room mantelpieces on both floors are relatively simple with a wide, plain entablature, flanked by fluted pilasters. The front rooms also reveal interior corner posts at the

National Register of Historic Places Continuation Sheet

Property name	Red	House,	Washington	County,	South	Kingstown,	RI	-	
Section number	7			· · · · · · · · · · · · · · · · · · ·				Page	6

In the rear rooms, the mantelpieces are southeast and southwest corners. even more utilitarian with no decorative molding other than a mantelshelf. The rear kitchen ell shelters the dining room as well as the kitchen. Many of the interior doors appear to be original, including the door fixtures. Replacement iron fixtures were handcrafted by a local blacksmith, Russell Hayes. On the first floor, the doors are beaded tongue and groove; on the second floor, they are four panel. The second floor contains two bedrooms, each with a fireplace, and a bath. The original floorboards on the second floor are most likely original, although those on the first floor have been The attic has been finished and is used as studio space with storage space along the sides and the large stone chimney running through the south end of the room. The supporting rafters in the attic are visible and reveal early saw markings. The exposed rafters in the kitchen ell, however, appear to be axe-hewn. In addition, there is a root cellar underneath the east half of the house with entrance doors along the east elevation of the house.

A 2-bay, 1-1/2-story garage was built in 1991-1992 on the site of the barn that was associated with the house. The garage was designed to stylistically complement the house and contains studio space in the upper rear portion. The previous garage on the same site had been built around the 1920s and was demolished in the late 1980s. The yard is landscaped and has a stone wall that the current owners built by hand running through the front yard. In 1993, a terraced garden was cut into the hill at the rear of the house. The large historic stone wall running behind the house was reset to shore the walls of the garden.



National Register of Historic Places Continuation Sheet

Property name	Red House,	Washington	County,	South	Kingstown,	RI		
Section number _	7						Page	7

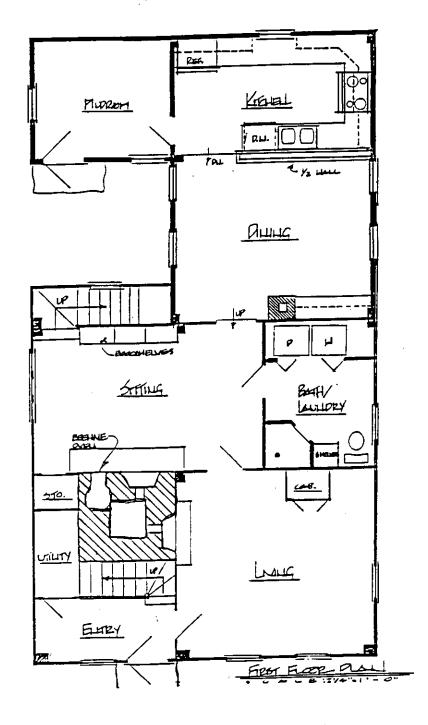
Photographs

- Photographer: Public Archaeology Lab., Inc.
- 4. Date: August 8, 1995
- 5. Negative: R.I. Historical Preservation & Heritage Commission (Above information pertains to all photographs)
- View northwest of facade and garage
- 7. Photo #1 of 5
- 6. View south of rear elevations
- 7. Photo #2 of 5
- 6. Interior view of sitting room fireplace
- 7. Photo #3 of 5
- 6. Interior view of first-floor doors in sitting room
- 7. Photo #4 of 5
- View northeast of garage
- 7. Photo #5 of 5

National Register of Historic Places Continuation Sheet

Property name	Red	House,	Washington	County,	South	Kingstown,	RI			
Section number	7							Pag	ge	8

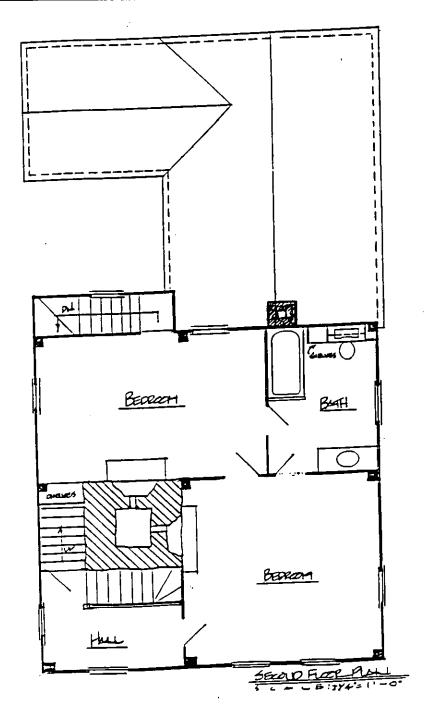
FIRST FLOOR PLAN Not to Scale Drawn by Lisa Nedwidek



National Register of Historic Places Continuation Sheet

Property name	Red House,	Washington	County,	South	Kingstown,	RI		
Section number	7						Page	9

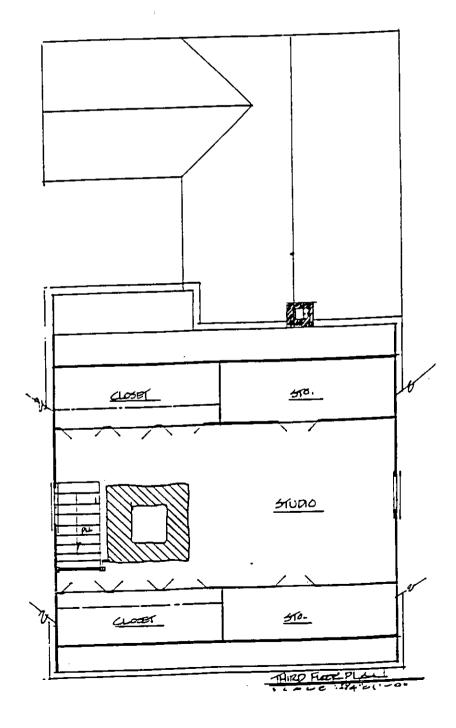
SECOND FLOOR PLAN Not to Scale Drawn by Lisa Nedwidek



National Register of Historic Places Continuation Sheet

Property name	Red	House,	Washington	County,	South	Kingstown,	RI		
Section number _	_7							Page	10

THIRD FLOOR PLAN
Not to Scale
Drawn by Lisa Nedwidek



National Register of Historic Places Continuation Sheet

Property name Red House, Washington County, South Kingstown, RI

Section number ____8__

Page 11

<u>Significance</u>

The Red House on Post Road is significant as a typical and wellpreserved example of an early-to-mid 18th-century vernacular house in Rhode Island, as discussed in the single-family house context for South Kingstown (Adams 1994). It possesses integrity of location, design, feeling, setting, workmanship, and association. The house was in extremely deteriorated condition when it was most recently purchased (1987) and has been carefully preserved with replicated materials. The framing of the house and many interior details, however, are original. The house exhibits early, vernacular Colonial details including a simple entrance with a projecting splayed lintel, wood clapboard sheathing with cornice returns, It also features an unaltered four-room configuration and 12/12 windows. with off-center chimney that is earlier and less prevalent than the standard Rhode Island five-room plan and resembles the original lay-out of the Joseph Jeffrey House (NR 1978) in Charlestown, Rhode Island.

Single-family houses form the largest group of historic domestic buildings in Rhode Island. Examples of this house type, dating from 1676 to circa 1945, exist in all of Rhode Island's cities and towns. Buildings were constructed in Rhode Island prior to 1676; however, almost all of them were destroyed during King Philip's War (1675). Single-family homes in South Kingstown are clustered in various areas of the town, including the section known as Perryville. Perryville developed along the Post Road during the early part of the eighteenth century. The Red House (known by this name since at least the nineteenth century) holds a prominent place in the Perryville area, at the corner of Post Road and Red House Lane, which was a driftway until the middle of the 20th century. The house lies just east of the Perryville Church (now a residence) and north of the Perryville Cemetery (also known as the Seaview Cemetery), Rhode Island Historical Cemetery #47. According to a newspaper article (Past times, 1985) quoting from 1935, the house was once used as a wayside inn by Perry Tucker, from whom Perryville derives its name. Some evidence also exists that the house served as the Perryville post office at one time. Deed research conducted by the current owner of the house indicates that the house was owned by Henry Card between 1835 and 1847. By the middle of the 19th century, the house was owned by the Lillibridge family, who sold it to Charles B. Champlin in 1857. Wanton R. Carpenter owned the house, as well as several other properties in South Kingstown, around the turn of the century. the time of a town survey in 1920, the property was owned by Charlotte Catherine Whitford bought the property around 1925 at an auction and rented it until her death in 1952. In 1935, the house is reported as being worked on by W. R. Card, a correspondent for the

National Register of Historic Places Continuation Sheet

Property name	<u>Red</u>	House,	Washington	County,	South	Kingstown, RI	•	
Section number	88						Page	12

Narragansett Times (1935) and amateur architect. Gladys Spink Norman was one of the inheritors of the house and property and bought out the other heirs in 1953. The current owners, David and Lisa Nedwidek, purchased the house in 1987.

United States Department of the Interior

National Park Service

National Register of Historic Places Continuation Sheet

Property name	Red	House,	Washington	County,	South	Kingstown,	RI	
Section number _	9						-	Page 13

Major Bibliographical References

Adams, Virginia H. "Rhode Island Single-Family Houses National Register of Historic Places Multiple Property Nomination," The Public Archaeology Laboratory, Inc. Submitted to Rhode Island Historical Preservation Commission, Providence, 1994.

Card, W. R. "Perryville." Narragansett Times. 20 September 1935.

Nebiker, Walter. <u>Historic and Architectural Resources of South Kingstown</u>. <u>Rhode Island: A Preliminary Report</u>. Providence, RI: Rhode Island Historical Preservation Commission, 1984.

Nedwidek, David and Lisa. Personal interview, 1995.

"Past times" article, 30 May 1985.

"Past times" article, 22 August 1985.

Rhode Island Historical Preservation Commission, Historic Building Data Sheet, 1974.

National Register of Historic Places Continuation Sheet

Property name	Red	House,	Washington	County,	South	Kingstown, RI			
Section number	10						,	Page	14

Geographical Data

Verbal Boundary Description:

The nominated property boundaries are defined as South Kingstown Assessor's Plat 79-2, Lot 15.

Boundary Justification:

The boundaries conform to the present lot associated with the property, encompassing the house, the accompanying outbuilding, and their immediate setting.



the Red House Washington County South Kingstown, R.I. Photo # 1 of 5



Washington County South Kingetown, R.I. Photo #2 of 5



The Red House house & South tringstown, R.I. South tringstown, R.I.



Janet Act House County RI. A. South Ringford Alus Study RI. South Ringford Alus Study 8 1 5



the Red House Washington County South Kingtown, S. I Boto # 5 of 5

19285100 4586 220 00 Mill Pond 18. I 1/1/10 Matunuck Seh. 110 000 FEET Cashman 22'30" Browning Moonstone 25 D N_{36} LS