, <b>1</b> ,	·	• · · ·	· •	
	Form 10-300 UNITED STATES DEPARTMENT OF THE INTERIOR Rev. 6-72) NATIONAL PARK SERVICE	Rhode Isl	and	
× .		COUNTY:	·····	
·.• \	NATIONAL REGISTER OF HISTORIC PLACES	Providenc	e	
/	INVENTORY - NOMINATION FORM		USE ONLY	-1
	· · ·	ENTRY DATE		-
	(Type all entries · complete applicable sections)	•		-1
1	. NAME			<u></u>
	Smith-Appleby House	``:		
	AND/OR HISTORIC:			
2	LOCATION			
	STREET AND NUMBER: Stillwater Road, approxim	a + a + v - 300 foo	+ +0	<u> </u>
	the southeast of its intersection	with Corrors	Rood	
	the southeast of its intersection	ESSIONAL DISTRICT:	noau	
	Smithfield #2:	Robert O. Tiern		1
	STATE CODE COUNTY	· /t	CODE	-
		rovidence	007	
3	CLASSIFICATION 1 441		<u> </u>	
	CATEGORY	<del>. I</del> .	ACCESSIBLE	<u></u>
)	(Check One) OWNERSHIP	STATUS	TO THE PUBLIC	-
			Yes:	-
)		[] Occupied	Restricted	
•		Unoccupied		
	Object     Diject     Diject     Diject	AT LIASALACIDU MA	prk	
		in progress	No No	
).	PRESENT USE (Check One or More as Appropriate)			
<b>)</b> .	Agricultural Government Park	Transportation	Comments	
	Commercial Industrial Private Residence	Other (Specify)	.,	
, i	Educational 🗌 Military 🔲 Religious			- [.
	Entertainment X Museum 🗍 Scientific			-
- [4]	OWNER OF PROPERTY			
. 1996	OWNER'S NAME:		<u> </u>	8
•	Smithfield Wistomics? Good		1	
1	Smithfield Historical Society	· · · · · · · · · · · · · · · · · · ·		
1.	)	•		
	CITY OR TOWN:			
)			CODF	
( in a	Smithfield R	hode Island (	JZY1 1-44	
5.	LOCATION OF LEGAL DESCRIPTION			
		· · · · ·	. [	-
	Town Clerk's Office	· · · · ·		: •
	64 Farnum Pike	••		
. · <i>'</i>				•
,			CODE	
	CITY OR TOWN:			
· · ·		hode Island (	2917	
. · ·	Smithfield	hode Island (	2917 44	-
6.	Smithfield     R       REPRESENTATION IN EXISTING SURVEYS	hode Island (	02917 44	
6.	REPRESENTATION IN EXISTING SURVEYS		2917 44	
6.	REPRESENTATION IN EXISTING SURVEYS	hode Island ( 	2917 44	
6.	REPRESENTATION IN EXISTING SURVEYS TITLE OF SURVEY: Historic American Buildings Survey R		02917 44	4
6.	REPRESENTATION IN EXISTING SURVEYS TITLE OF SURVEY: Historic American Buildings Survey R DATE OF SURVEY: 1955 DEPOSITORY FOR SURVEY RECORDS:	I-80 Iate 🗌 County		4
6.	REPRESENTATION IN EXISTING SURVEYS TITLE OF SURVEY: Historic American Buildings Survey R DATE OF SURVEY: 1955	I-80		4
6.	Smithfield REPRESENTATION IN EXISTING SURVEYS TITLE OF SURVEY: Historic American Buildings Survey R DATE OF SURVEY: 1955 DEPOSITORY FOR SURVEY RECORDS: Library of Congress STREET AND NUMBER:	I-80 Iate 🗌 County		
6.	Smithfield REPRESENTATION IN EXISTING SURVEYS TITLE OF SURVEY: Historic American Buildings Survey R DATE OF SURVEY: 1955 DEPOSITORY FOR SURVEY RECORDS: Library of Congress STREET AND NUMBER:	I-80 Tote County		4
6	Smithfield       R         REPRESENTATION IN EXISTING SURVEYS       R         TITLE OF SURVEY:       Historic American Buildings Survey R         Date of SURVEY:       1955         Date of SURVEY:       1955         Depository FOR SURVEY RECORDS:       Federal         Library of Congress       STREET AND NUMBER:         Independence Avenue and 1st Street, S       STATE	I-80 Tate County	44	4
6	Smithfield REPRESENTATION IN EXISTING SURVEYS TITLE OF SURVEY: Historic American Buildings Survey R DATE OF SURVEY: 1955 DEPOSITORY FOR SURVEY RECORDS: Library of Congress STREET AND NUMBER: Independence Avenue and 1st Street, S CITY OR TOWN: Washington	I-80 ate County .E.		
6	Smithfield REPRESENTATION IN EXISTING SURVEYS TITLE OF SURVEY: Historic American Buildings Survey R DATE OF SURVEY: 1955 DEPOSITORY FOR SURVEY RECORDS: Library of Congress STREET AND NUMBER: Independence Avenue and 1st Street, S CITY OR TOWN: Washington	I-80 Tate County		
6	Smithfield REPRESENTATION IN EXISTING SURVEYS TITLE OF SURVEY: Historic American Buildings Survey R DATE OF SURVEY: 1955 DEPOSITORY FOR SURVEY RECORDS: Library of Congress STREET AND NUMBER: Independence Avenue and 1st Street, S CITY OR TOWN: Washington	I-80 ate County .E.		

•

1

COND	ITION	A Excellent	Check O	Fair	Deteriorated		Unexposed	
		LA Excellent	[] Good	L Fair	Deteriorated	🔲 Ruins	Unexposed	
ł			<b>—</b> • •	— <b>—</b> ·		_	•	
1			-		(Check One)			ť

DESCRIBE THE PRESENT AND ORIGINAL (II known) PHYSICAL APPEARANCE

The Smith-Appleby House is a clapboarded two-and-a-halfstory gable-roofed house with a two-story ell on the south side and a one-story "shed" addition on the north. It faces south and originally fronted on the early 18th century road between Providence and Smithfield. It now overlooks Georgiaville Pond which was created when Stillwater Brook was dammed for industrial purposes in the middle 1800's.

The house, built according to genealogical records in 1713 by Elisha Smith, was originally a saltbox with two main chambers, one on either side of the massive stone chimney, and three very small chambers to the rear or north. Structural evidence -- the framing, wall treatment, and suggestions of casement windows in the upstairs southwest chamber -- indicate that the western half of the house was originally two stories high. The eastern half may also have been two stories high or it may have been only one and a half stories, with the unfinished half story used as a sleeping loft. In either case, both halves were united under the common saltbox roof on the north.

About 1750 a one-story shed addition was built along two thirds of the northern wall to enlarge the middle and western of the three small rear rooms. At this time also the roof of the house was raised to a full two and a half stories, causing the saltbox roofline to disappear and creating three small northern chambers on the second story. The casement windows were also altered into much larger double-hung twelveover-eight windows whose frames protrude from the surface of the clapboards and whose caps, at second-story level, are framed into the cornice of the house.

The two-story ell which extends from the front of the house was built about the time of the Revolutionary War. It displays similar window treatments and has an interior end brick chimney.

The last significant change to the house occurred in the opening decades of the 19th century -- the installation of the doors that presently lead into the main house and into the ell. The central six-panel front door has a handsome Federal flat-headed frame distinguished by sidelights and four slender flanking pilasters. The other doors are also six-panel with simple flat-headed frames.

The interior of the Smith-Appleby House is a delightful puzzle. The staircase in the spacious entry hall, dating from the 1750's reworking of the house, rises in three short runs and has an astragal-molded closed string course, handsome turned balusters, molded railing, and acorn pendants.

(See Continuation Sheet 1)

m

m

z s

-1

고

C

0

Ο.

z

Form 10-300a (July 1969)

## UNITED STATES DEPARTMENT OF THE INTERIOR NATIONAL PARK SERVICE

NATIONAL REGISTER	OF HISTORIC PLACES
-------------------	--------------------

**INVENTORY - NOMINATION FORM** 

(Continuation Sheet) -1

ATE		
Rhode	Island	
Provid	lence	· ·
FOR	NPS USE ONL	Y
ENTRY NU	JMBER	DATE

GPO 921-724

**5** T

c٥

## (Number all entries)

7. Description

To the right or east of the hall is the keeping room, which retains its excellent early woodwork details. The summer beam and all of the massive oak girts and corner posts (except those on the south side where the ell was added and the front door, changed) are chamfered with lamb's tongue stops. The walls are vertically sheathed with wide beadededged planks which have never been painted. A flat plank with a beaded edge surmounts the heavy lintel of the large granite fireplace, which has, at the rear, a brick beehive oven.

Three rooms open off the keeping room to the north. The two most easterly of these were originally one room and were probably made two when the shed addition was built onto the rooms adjoining them on the west in the 1750's. The westerly room of the pair was, at the same time, turned into a cupboard or pantry and still retains its original shelving.

The third room opening off the keeping room was original ly the middle room under the one-story part of the saltbox roof and was enlarged on the north by the shed extension of the 1750's. An addition to the original chimney, built also of stone on a triangular plan, was probably installed at this time to accommodate corner fireplaces in each of the two enlarged rooms. Certainly the fine fireplace woodwork -- the bolection-molded surround, the horizontal raised panel beneath the shallow molded mantel, and the pair of raised panels flanking the glazed "deacon's cupboard" -- dates from this period.

So, also, does the somewhat simpler woodwork surrounding the corner fireplace in the northwest corner room. The walls of this northwest chamber are covered with handsome stencilled floral motifs with stylized cornice and painted base, which date from the decades immediately following the Revolutionary War. They are in surprisingly good condition in spite of their cracking plaster background. The southern wall of this chamber follows an irregular course, determined by the space occupied by the sizeable closet to the west and the curvebacked cupboard built into the north wall of the front chamber -- both most likely mid-eighteenth-century features.

The front southwest chamber is approximately the same size as the keeping room just across the entry hall from it. The room's originally-exposed framing members have been covered over by a later, and necessarily lower, plaster ceiling and by the beaded-edged corner post encasements. As in the (See Continuation Sheet 2)

) X	(Continuation Sheet)2	ENTRY NUMBER	DATE
· •		FOR NPS USE ONLY	
	NATIONAL REGISTER OF HISTORIC PLACES INVENTORY - NOMINATION FORM	Providence	• .
, , , , , , , , , , , , , , , , , , ,	NATIONAL DECISTED OF MICTORIO PLACE		
(July 1969)	UNITED STATES DEPARTMENT OF THE INTERIOR NATIONAL PARK SERVICE	Rhode Island	

7. Description

keeping room, the corner posts for the fireplace wall are not in the corners but are, rather, set into the room by about two feet. The fireplace treatment is typical of the 1750's period: bolection-molded surround, with two raised panels of unequal widths, one above the shallow mantel shelf and one below it. The round-headed arched built-in cupboard on the north wall, with its panelled doors below and glazed doors above, is of the same vintage. The floors of the room are painted to resemble marble and are in remarkably fine condition.

Two main chambers flank the stairhall on the second floor. Restoration work in the southwest chamber has revealed the original beaded-edged vertical wall sheathing which bears the outlines of earlier smaller casement windows on the south and west walls. That the present windows are later additions is made clear by these outlines and also by the fact that the original ceiling beams on the south and west have been cut out for the taller heads of the 1750 windows. The diagonal cross braces on the west wall, the four gunstock corner posts, and the lamb's-tongue-stopped chamfering of the southern, northern, and eastern ceiling beams and of the two eastern corner posts (again set into the room by about two feet) are eloquent reminders of the building's earliest form. The small brick fireplace with its plain bolection molding surround is probably original to this finely-finished room.

The southeast chamber, in direct contrast, was never well finished in the builder's sense of the term and has no fireplace; which facts, along with various alterations in the framing members, lead to a conclusion that this may not have been a full-story room originally.

The three small northern rooms are sheathed with fine wide beaded-edged planks which have never been painted. Only the westernmost of these rooms has a small fireplace. An L-shaped hallway in front of these rooms passes behind and to the east of the chimney. From this hallway the original large smoke closet, built abutting the south side of the chimney is accessible.

The staircase to the attic is a continuation of the main front staircase with identical astragal molding and acorn pendant detail. It was originally open all the way up to the attic. Delicate willow tree stencilling is still visible on the plaster wall beside it.

(See Continuation Sheet 3)

Form 10-300a (July 1969)	UNITED STATES DEPARTMENT OF THE INTERIOR NATIONAL PARK SERVICE	STATE Rhode Islan	nd
	NATIONAL REGISTER OF HISTORIC PLACES INVENTORY - NOMINATION FORM	COUNTY Providence	e
	INVENTORT - NOMINATION FORM	FOR NPS USE ON	
·.	(Continuation Sheet) - 3	ENTRY NUMBER	DATE
(Number all entrie 7. Descr	iption	· · · · · · · · · · · · · · · · · · ·	- <b>I</b>

The spacious attic is itself interesting for its structural revelations. The original heavy roof rafters immediately surrounding the chimney have been retained but have been cut and pieced to lengthen them. Elsewhere the rafters have been replaced with more modern (c. 1750) timbers -- another indication that the roof has been raised. The fact that the chimney is of stone to within a foot of the roof peak and is finished above this in brick also suggests roofline altera-tions.

The two-story ell built against the eastern side of the south front of the house contains a single room on each floor. The first-story room is a kitchen complete with brick fireplace and bake oven, and built-in sink, possibly dating from the Greek Revival period. Just inside the western wall of t the ell an enclosed staircase leads up to the rather plain, plaster-walled second-story chamber.

Various structural changes made to the house in the course of the first one hundred years of its existence account for many of its architecturally unusual features. Among these are uneven fenestration on all sides, roof gables which do not peak directly over the center of the gable ends, a "central chimney" which is not exactly central, a variety of interior floor levels, and ragged and replaced framing in the south wall where the ell was let into it.

An 1860 one-and-a-half story barn, a small shed, and a one-seater "biffy" to the east and south of the house are included in this nomination.

9. Bibliography

Steere, Thomas: <u>History of the Town of Smithfield</u> (Providence, 1881). Waring, Janet: <u>Early American Stencils on Walls and Furni-</u> ture (New York, 1968).

GPO 921.724

PERIOD (Check One or More as	Appropriate)		;	;
Pre-Columbian	16th Century	[X] 18th Century <sup>1</sup>	20th Century	
15th Century	17th Century	19th Century		•
SPECIFIC DATE(S) (Il Applicab	le and Known) 1713:	additions c. 17	750, c. 1780	•
AREAS OF SIGNIFICANCE (Che	ck One or More as Appropria	(0)		1
		Political		i
Prehistoria		Religion/Phi		!
Historic	Industry	losophy 🦟		
Agriculture	Invention	Science	5	
Cr Architecture	Londscope	Sculpture	· · ·	
Art .	A 4 4 4 4	Social/Human		-
📋 Commerce	Literature	itarian		,
Communications	Military	Theater		<u> </u>
Conservation	Music	Transportation	<u></u>	_

The Smith-Appleby House is a living record of the architectural evolution of a dwelling. Evidences of the house's growth from saltbox origins in 1713 through formal elegance at mid-century to gawky conglomerate following the Revolutionary War, are abundant and, more important, have been little altered since 1810 or '20. Lamb's-tongue-stop chamfered beams, beaded-edged sheathing, hardware, four-panel doors, and wall stencilling have remained in most cases untouched since the day they were installed.

z

Ο

r

1

The house was, as has been said, begun by Elisha Smith in 1713. Elisha was the grandson of Roger Williams' compatriot John Smith, who established the first grist mill in Providence in 1646, and was granted a tract of land in what later became Smithfield in 1731. John Smith's son John, Elisha's father, settled in the wilderness of Glocester. Elisha settled on part of his grandfather's tract; and may have been, like his grandfather, a miller by trade. The foundations of an early grist mill still remain to the west of the house along the old course of the Stillwater Brook.

Thomas Appleby, born in 1760 in Smithfield, was the first Appleby to live in the house. He married Elisha's daughter Wait sometime before 1787 and was probably responsible for the changes made to the house following the Revolutionary War.

Remarkably, descendants of the Smith and Appleby families have occupied the house continuously until as recently as 1959. This may well account for the fortunate happenstance that only minimal changes have been made to this outstanding early dwelling since the beginning of the 19th century. The house is an incomparable living document of architectural history; and has just been acquired by the Smithfield Historical Society, which plans to restore it as a museum house.

										۰.	•
MAJOR	BIBLIOGR	APHICAL R	EFERENCES	y 1999 se		19333					1943- <i>i</i> gi2y:
Bee	rs, J.	H. & C	o.: <u>Repre</u> (Chicag	esent	at	ive M	len an	a ola	Fami	lies	<u>of</u>
			ind Cady,				ric A	meric	an Bu	ildin	øs .
			80. (Washi						^	110111	<u>55</u> .
Sas	so, La	urence	J., Jr.:	"Čam	pa	lign t	o Res	tore	Smith	-Appl	eby
	House	Begins	," The Ot	serv	er	<u>(</u> Gre	envil	le, R	hode	Islan	d,
llCm		$ry^224$ ,			- -		7 73		<u></u>	••••••	
Sill.	ILN AP (Gree	preby u nville	rive Move Rhode Is	es on land	5	Febru	.1 Fro arv 7	nts," 107	A The I	Ubser	ver
			(See Cont					\$	4/•	•	
	APHICAL				2						
			IDE COORDINATE	IS PERTY	0	DEFI	NINGTHE	LENTER	POIN LOP	A PHOP	
CORNER		TUDE	LONGITUS	)E	R.	· · · · ·			L TEN AC	ONGITUD	E
		utes Seconds					Minutes	Seconds	Degraes	Minutes	
NW	•	· •	• •	-		41 o	54	7.25	71 .	31.	6.18
NE SE `	0		······································	-	-	,		· .	94 2 a	5994 <sup>* *</sup>	
SW	o		o .	· -						·	. ]
APPROXIN	MATE ACR	AGE OF NOM	INATED PROPER	<b>ΫΤΥ:</b>							
+	STATES A	ND COUNTIES	FOR PROPERTI	······			TE OR C	OUNTY BO	OUNDARIE	5	CODE
STATE:		1	'	CODE	+	OUNTY	• •	•	•		LODE
STATE:		•		CODE	1	OUNTY:	<u></u> .		<u>_</u>		CODE
	•••	1 1 1			1						
STATE:				CODE	- <sup>(</sup>	OUNTY:			·	• •	CODE
STATE:			,	CODE	╞	OUNTY	·····				CODE
31716.		1	•	0002	╡`				• *	• •	
EORM F	REPARE	DBY									
NAME AND		V. Lync	b	:	•				•	· · .	. 1
ORGANIZA		v. Dyne.	••••••••••••••••••••••••••••••••••••••						DATE		
Rhc	ode Is	land Hi	storical	Prese	er	vatio	n Comm	nissi	on Ma	rch 2	29, 74
	NO NUMBE		·····								
		Street				· · · ·	<u> </u>			:.	
	rown: Dviden:	ce .	• • • •		s	Rhode	e Tala	and $\Omega$	2906		CODE 44
			RTIFICATION						ER VERI		in the second
		<u>i e tra tra constanta e tra cons</u>	•			1					,
As the	designated	I State Liaise	on Officer for the	Na-				1. s. s.	•		
	-		ct of 1966 (Publi						operty is	included 241-100	
			property for inc			Netional	Register			· · .	
			ertify that it has				t to s		i e		
		•	eria and procedu /1ce. The recom			·		·		<b>v</b>	· · ·
		nce of this no		! !		Director,	Office of A	Archeology	and Histor	ic Preserv	ration
Na	tional 🔀	State		<u>_:</u>			್ ಕಾಗ		E CEA		se an an
	•	•				Date		-,	, <del></del>	4	•
Name _	·		· · · ·	· .				÷			
· .	State	Historia	Preservatio			ATTEST	: <u>·</u>	1999 - C	abieu	17 D	1.2
	State Offic		rreservatio	211		•			. ·	•	
Title _				· · ·				,			
ļ -		AP	R 1 2 1974		-		Keeper	of The N	ational <sub>g</sub> R	egister	· · [
1	A second s		A. [ <i>F</i> 1.1(1)	•	12						
Date		<b>+ \</b>				Date	· · ·				

jų.

· · ·

••

:

;

;;

•


.

;


••

٠.

.




	UNITED STATES DEPARTMENT OF THE	INTERIOR	Rhode Island
	NATIONAL REGISTER OF HISTORI	CPLACES	Providence
	PROPERTY PHOTOGRAPH FOR	M .	FOR NPS USE ONLY
	(Type all entries - attach to or enclose w	ith photograph)	ENTRY NUMBER DA
1. N	NAME	· · · ·	
	COMMON: Smith-Appleby House		
	AND OR HISTORIC:		
	LOCATION	1700 galanta istina a	
	Stillwater Road		
	Smithfield (Esmond)	1	· · · · · ·
	Rhode Island, 02917	38 Prov.	idence 0
5. F	PHOTO REFERENCE		
	PHOTP CREDIT: Robert P. Foley		·
	DATE OF PHOTO: May, 1970		
	Newport, Rhode Island	Bridge Street, . 028h0	
4.	IDENTIFICATION		
	Exterior from the south, showin ell at right.	g original fro	nt façade and later
	Lane	and the second	



	UNITED STATES DEPARTMENT OF THE NATIONAL PARK SERVICE NATIONAL REGISTER OF HISTOR			Rhode Islan	•
	PROPERTY PHOTOGRAPH FO		-	FOR NPS USE O	NLY
				ENTRY NUMBER	DATE
	(Type all entries - attach to or enclose w	with phot	ograph)		1
1.	NAME		agaile - shiri u taile	Large the states	
-	COMMON: Smith-Appleby House				
	AND/OR HISTORIC:		and an instant of the second	Andre da Chan Jan	
2.	LOCATION				
1	STREET AND NUMBER: Stillwater Road		e E		
	Smithfield (Esmond)	1			1
	Rhode Island, 02917	соре 38	COUNTY: Provide	nce	007
3.	PHOTO REFERENCE				
	PHOTO CREDIT: Robert P. Foley				
	DATE OF PHOTO: May, 1970				1 .
4	NEGATIVE FILED AT: Robert P. Foley, 25, Newport, Rhode Islan	Bridge d, 028	Street,		•
4	IDENTIFICATION		ang		
	Original main (south) entranc	e.			
1.24					

-



UNITED STATES DEPARTME NATIONAL PARK	Rhode Island		
NATIONAL REGISTER OF	Providence		
PROPERTY PHOTOGR	APH FORM	FOR NPS USE O	NLY
(Type all entries - attach to or	enclose with photograph)	ENTRY NUMBER	DATE
1. NAME		····· · ·	
COMMON:Smith-Appleby House		-	
AND/OR HISTORIC:			-
2. LOCATION			
STREET AND NUMBER: Stillwater Road			
CITY OR TOWN:			
Smithfield (Esmond)			
Rhode Island, 02917	38 Provide	ince	CODE 007
3. PHOTO REFERENCE			1
PHOTO CREDIT:Robert P. Foley			
DATE OF PHOTO: 1969	11		
NEGATIVE FILED AT: Robert P. Foley Newport, Rhode			
4. IDENTIFICATION		-	
View in second-floor bed	room, showing timber co	nstruction.	



	UNITED STATES DEPARTMENT OF THE INTERIOR NATIONAL PARK SERVICE NATIONAL REGISTER OF HISTORIC PLACES	Rhode Isla	nce	
		Providence		
	PROPERTY PHOTOGRAPH FORM	FOR NPS USE O		
	(Type all entries - attach to or enclose with photograph)	ENTRY NUMBER	DATE	
1.	NAME			
-	COMMON: Smith-Appleby House		<del>.</del>	
-	AND/OR HISTORIC:			
2.	LOCATION			
	STREET AND NUMBER: Stillwater Road			
	Smithfield (Esmond)			
1	Rhode Island, 02917 38 Provider	200	CODE	
3.	PHOTO REFERENCE	100	1001	
	PHOTO CREDIT: Robert P. Foley			
	DATE OF PHOTO: 1969			
	NEGATIVE FILED AT: Robert P. Foley, 25, Bridge Street, Newbort, Rhode Island, 02840	,	1	
4.	IDENTIFICATION			
	DESCRIBE VIEW, DIRECTION, ETC.			
	View in second-floor bedroom, showing unfinished place.	i original fire-		
			· .	



	ONTED STATES DEPARTMENT OF THE INTERIOR NATIONAL PARK SERVICE	Rhode Island				
NATIONAL REGISTER OF HISTORIC PLACES		Providence				
2	PROPERTY PHOTOGRAPH FORM	FOR NPS USE ON	ILY			
,	(Type all entries - attach to or enclose with photograph)	ENTRY NUMBER	DAT			
1.	NAME					
>	COMMON: Smith-Appleby House					
	AND/OR HISTORIC:					
- 2.	LOCATION					
,	STREET AND NUMBER: Stillwater Road					
2	CITY OR TOWN:					
	Rhode Island, 02917 38 Prov	ridence	CODI			
3.	PHOTO REFERENCE					
	PHOTO CREDIT: Robert P. Foley					
-						
2.5	DATE OF PHOTO: 1969					
	DATE OF PHOTO: 1969 NEGATIVE FILED AT: Robert P. Foley, 25, Bridge Street, Newport, Rhode Island, 02840					
	NEGATIVE FILED AT: Robert P. Foley, 25, Bridge Street, Newport, Rhode Island, 02840 IDENTIFICATION		-			
	NEGATIVE FILED AT: Robert P. Foley, 25, Bridge Street, Newport, Rhode Island, 02840					
	NEGATIVE FILED AT: Robert P. Foley, 25, Bridge Street, Newport, Rhode Island, 02840 IDENTIFICATION	per copying				
	NEGATIVE FILED AT: Robert P. Foley, 25, Bridge Street, Newport, Rhode Island, 02840 IDENTIFICATION DESCRIBE VIEW, DIRECTION, ETC. Fireplace wall of living-room, showing wallpa	per copying				

1.11

1 . 1

Ĕ.



		UNITED STATES DEPARTMENT OF THE INTERIOR NATIONAL PARK SERVICE			Rhode Island	
		NATIONAL REGISTER OF HIS	TORIC PL.	ACES	Providence	
÷.,		PROPERTY PHOTOGRAPH	FORM		FOR NPS USE (	DNLY
2		(Type all entries - attach to or enclo	ose with pho	tograph)	ENTRY NUMBER	DATI
	1.2	NAME	Sec. Sec. Sec. Sec. Sec. Sec. Sec. Sec.	ANNA ANA ANA MANANA	Cara Statistics	1
8		COMMON: Smith-Appleby House				
		AND/OR HISTORIC:			P	
	2.	LOCATION			A PARTY AND A P	
	·	STREET AND NUMBER: Stillwater Road				
		CITY OR TOWN: Smithfield (Esmond)			·. ·	
1		Rhode Island, 02917	CODE 38	COUNTY: Providen	nce	007
8-1	3. 1	PHOTO REFERENCE	1. 1. 1. 1. 1. 1. 1. 1. 1. 1. 1. 1. 1. 1			-1
		PHOTO CREDIT: Robert P. Foley			**************************************	
		DATE OF PHOTO: 1969				100
1		NEGATIVE FILED AT: Robert P. Foley, 2 Newport, Rhode Isl	25, Bridge Land. 0281	Street,		
	4.	IDENTIFICATION	341. N	$\sim 10^{-1}$ $\sim 10^{-1}$	1. J. 199	
10 10 10	•	Wall of keeping-room, showing	ng hearth	and ovens.		



NATIONAL REGISTER OF HISTORIC PLACES       COUNTY         PROPERTY PHOTOGRAPH FORM       FOR NPS U         (Type all entries - attach to or enclose with photograph)       ENTRY NUMBER         1. NAME       COMMON: Smith-Appleby House         aND/OR HISTORIC:       AND/OR HISTORIC:         2. LOCATION       STREET AND NUMBER:         STREET AND NUMBER:       Stillwater Road         city or town:       Smithfield (Esmond)         STATE:       Rhode Island, 02917         30       Providence         30       Providence         31       Photo REFERENCE         PHOTO CREDIT:       Robert P. Foley         DATE OF PHOTO:       May, 1970         Necative FILED AT: Robert P. Foley, 25, Bridge Street,	Rhode Island							
(Type all entries - attach to or enclose with photograph)  I. NAME  COMMON: Smith-Appleby House AND/OR HISTORIC:  LOCATION  STREET AND NUMBER: Stillwater Road.  CITY OR TOWN: Smithfield (Esmond)  STATE: Rhode Island, 02917  Providence  PHOTO CREDIT: Robert P. Foley DATE OF PHOTO: May, 1970	COUNTY Providence							
(Type all entries - attach to or enclose with photograph) 1. NAME COMMON: Smith-Appleby House AND/OR HISTORIC: 2. LOCATION STREET AND NUMBER: Stillwater Road CITY OR TOWN: Smithfield (Esmond) STATE: Rhode Island, 02917 3. PHOTO REFERENCE PHOTO CREDIT: Robert P. Foley DATE OF PHOTO: May, 1970	SE ONLY							
COMMON: Smith-Appleby House AND/OR HISTORIC: 2. LOCATION STREET AND NUMBER: Stillwater Road CITY OR TOWN: Smithfield (Esmond) STATE: Rhode Island, 02917 3. PHOTO REFERENCE PHOTO CREDIT: Robert P. Foley DATE OF PHOTO: May, 1970	R DATE							
AND/OR HISTORIC: 2. LOCATION STREET AND NUMBER: Stillwater Road CITY OR TOWN: Smithfield (Esmond) STATE: Rhode Island, 02917 30 Providence PHOTO REFERENCE PHOTO CREDIT: Robert P. Foley DATE OF PHOTO: May, 1970								
2. LOCATION STREET AND NUMBER: Stillwater Road. CITY OR TOWN: Smithfield (Esmond) STATE: Rhode Island, 02917 30 Providence PHOTO REFERENCE PHOTO CREDIT: Robert P. Foley DATE OF PHOTO: May, 1970								
STREET AND NUMBER: Stillwater Road CITY OR TOWN: Smithfield (Esmond) STATE: Rhode Island, 02917 30 Providence PHOTO REFERENCE PHOTO CREDIT: Robert P. Foley DATE OF PHOTO: May, 1970								
Stillwater Road. CITY OR TOWN: Smithfield (Esmond) STATE: Rhode Island, 02917 30 Providence PHOTO REFERENCE PHOTO CREDIT: Robert P. Foley DATE OF PHOTO: May, 1970	64							
Smithfield (Esmond) STATE: Rhode Island, 02917 30 Providence PHOTO REFERENCE PHOTO CREDIT: Robert P. Foley DATE OF PHOTO: May, 1970								
Rhode Island, 02917 38 Providence 3. PHOTO REFERENCE PHOTO CREDIT: Robert P. Foley DATE OF PHOTO: May, 1970								
PHOTO CREDIT: Robert P. Foley DATE OF PHOTO: May, 1970	007							
DATE OF PHOTO: May, 1970								
	PHOTO CREDIT: Robert P. Foley							
NEGATIVE FILED AT: Robert P. Foley, 25. Bridge Street.								
Newport, Rhode Island, 02840	- A.							
4. IDENTIFICATION								
DESCRIBE VIEW, DIRECTION, ETC.								
Exterior from the east.								
유민이는 것은 것 같이 있는 것은 것은 것은 것을 것이 것 같아요. 것은 것은 것은 것이 같아.	e i porta							



		NATIONAL REGISTER OF HIST				d	
				ACES	Providence		
		PROPERTY PHOTOGRAPH FORM FOR NPS USE OF				NLY	
S		(Type all entries - attach to or enclose with photograph)					
z	١,	NAME				1	
0		COMMON: Smith-Appleby House					
-	_	AND/OR HISTORIC:		,			
- 1	2.	LOCATION	0.00				
ר כ		STREET AND NUMBER: Stillwater Road					
Ľ		Smithfield (Esmond)					
-		Rhode Island, 02917	CODE 38	COUNTY: Provi	dence	CODE	
z		HOTO REFERENCE		1	40100	007	
-		PHOTO CREDIT: Robert P. Foley		•			
		DATE OF PHOTO: MAY. 1970					
ш. ц.	_	NEGATIVE FILED AT: Robert P. Foley, 2 Newport, Rhode Isl	5, Bridg	e Street,			
n	4. 1	DENTIFICATION				A. M. 444	
		Exterior seen from the nort	n.				
						1.1	
			-			(	
	1						

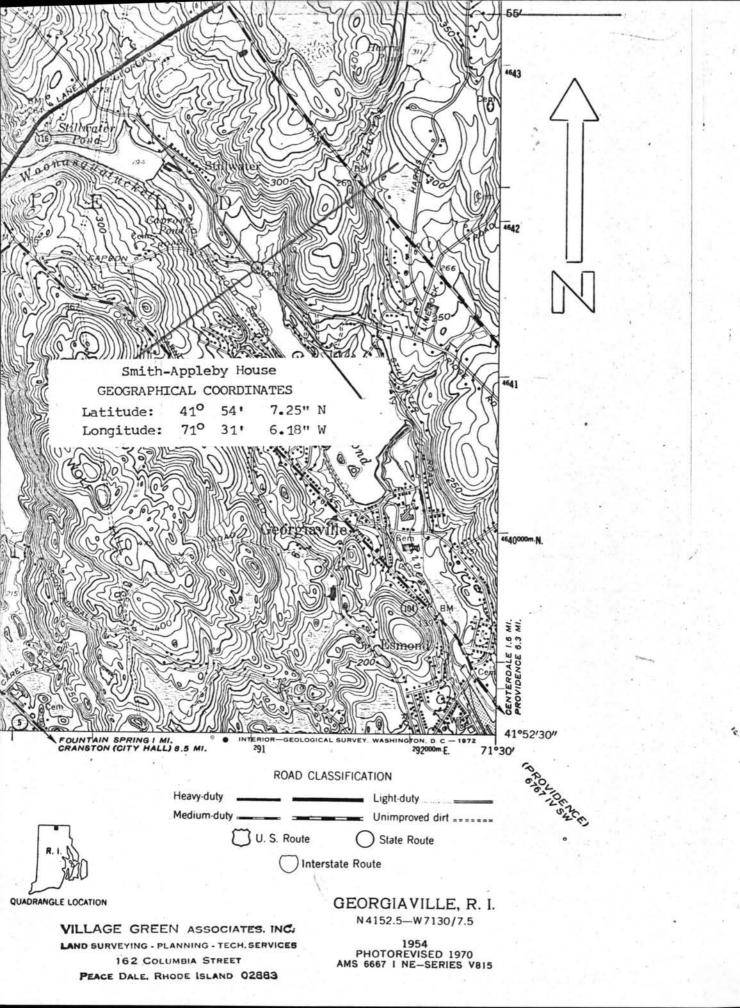
----

!-----

\*\*\*\*\*\*\*

----

\_\_\_\_\_



Form 10-301 (Dec. 1968)	UNITED STATES DEPARTMENT OF THE INTERIOR NATIONAL PARK SERVICE			Rhode I	Rhode Island	
	PROPERTY MAP		FOR NPS US	EONLY		
	(Type all entries - attach to or	ENTRY NUMBER	R DATE			
1. NAME						
COMMON	Smith-Appleby House					
AND/OR	HISTORIC:			• •		
2. LOCATIC	N					
STREET	AND NUMBER: Stillwater Roa	d				
CITY OR	TOWN: Smithfield					
STATE:	Rhode Island	CODE 44	соитт: Рі	covidence	007	
3. MAP REP	ERENCE					
SOURCE	U.S. Geological Surve	У	(*)		:	
SCALE:	1:24,000					
DATE:	1954; photorevised 19	70				
4. REQUIRE	MENTS					
1. 1	NCLUDED ON ALL MAPS Property broundaries where required. North arrow. Latitude and longitude reference.					