Form No. 10-300 (Rev. 10-74)

UNITED STATES DEPARTMENT OF THE INTERIOR NATIONAL PARK SERVICE

NATIONAL REGISTER OF HISTORIC PLACES **INVENTORY -- NOMINATION FORM**

OF	NP	SIL	SEI)NI	V #	1000	e 30-0	20	6.74	800		***	(A)	80.98
.	*		ġ.		÷,			٨.				a .S.	٠.	
7E(EIV	EQ												
М.		1500	441								499	73	0	
DΑ	TE E	NTE	REL)			W			80)				

<u> </u>	<u> </u>			
SEE	INSTRUCTIONS IN HOW T TYPE ALL ENTRIES	<i>TO COMPLETE NATIO</i> COMPLETE APPLICA	<i>NAL REGISTER FORMS</i> BLE SECTIONS	5
1 NAME		, .		- · · · · ·
HISTORIC		•	rus (100 km)	•
	<u> </u>	· · · · · · · · · · · · · · · · · · ·	to garage	<u>.</u>
AND/OR COMMON	Winsor (Stephen)) House		
2. LOCATION	V		• • • • • • • • • • • • • • • • • • • •	
STREET & NUMBER	93 Austin Avenue			
		·	NOT FOR PUBLICATION	
Smi	thfield	VICINITY OF	CONGRESSIONAL DISTR	ICT
STATE Rhode	e Island 02828	CODE 44	county Provide	ence 007
3 CLASSIFIC	ATION			
		•		
CATEGORY	OWNERSHIP	STATUS	PRES	ENT USE
district X_building(s)	PUBLIC	XOCCUPIED	AGRICULTURE	MUSEUM
STRUCTURE	XPRIVATE	UNOCCUPIED	COMMERCIAL	PARK
SITE	BOTH PUBLIC ACQUISITION	_WORK IN PROGRESS	EDUCATIONAL	X PRIVATE RESIDENC
OBJECT	_IN PROCESS	***************************************	ENTERTAINMENT	RELIGIOUS
200000	BEING CONSIDERED	YES: RESTRICTED	GOVERNMENT	SCIENTIFIC
		YES: UNRESTRICTED	INDUSTRIAL MILITARY	TRANSPORTATIONOTHER;
4 OWNER OF	FPROPERTY	· · · · · · · · · · · · · · · · · · ·	· ·	
NA AAE	ı J. Fera			
STREET & NUMBER	93 Austin Avenue	· · · · · · · · · · · · · · · · · · ·		
CITY, TOWN Sm	ithfield	WOINTY OF	STATE Rho	ode Island
FLOCATION	OF LEGAL DESCR	IPTION		
COURTHOUSE,	. 0101	11011		
REGISTRY OF DEEDS, I	erc. Smithfield To	own Clerk		
STREET & NUMBER	64 Farnum Pike			,
city, town Sm i	ithfield		STATE Rho	de Island
6 REPRESEN	TATION IN EXIST	ING SURVEYS		To To Tana
TITLE				·
	so represented	<u> </u>	· ,	•
DATE		FEDERAL _	_STATECOUNTYLOCAL	
DEPOSITORY FOR SURVEY RECORDS			3 3	·
CITY, TOWN			STATE	
			•	_

CONDITION

CHECK ONE

CHECK ONE

__EXCELLENT

__DETERIORATED

XUNALTERED

XORIGINAL SITE

∠GOOD _FAIR __RUINS
__UNEXPOSED

__MOVED DATE_____

DESCRIBE THE PRESENT AND ORIGINAL (IF KNOWN) PHYSICAL APPEARANCE

The Stephen Winsor house, a commodious and "stylish" farm residence of the 1850's. is located on a site of 10.9 acres far out on a winding road which runs out from the centre of Greenville in Smithfield, about ten miles west of Providence. Its exterior design can be described as a simple but imaginative use of the Italian Villa (sans tower) and "bracketed" styles. Set upon a fine, solid fieldstone foundation, this timber-framed and clapboarded dwelling of two-and-one-half stories is basically a gabled rectangle with its long entrance elevation facing south; however, there are cross-gabled projections from this basic mass in the south-east and north-west portions of the house, giving it the visual asymmetry popular in its era. The house is far back from Austin Avenue on a property surrounded by dry-laid stone walls at front and sides, and it is reached by a long gravel driveway which makes a circle near the rear entrance and which undoubtedly had a turn-off (which the present owners intend to re-create) across the front entrance. There is much old and carefully-planned planting on the property, screening the dwelling from Austin, Avenue; there is a Winsor family buryingground (Smithfield Historic Cemetery No. 31) within the stone wall; and behind the house a fine complex of outbuildings -- now needing restoration but promised it -survives.

Externally the house presents on its main (south) front a wide and high appearance. Clapboarded as mentioned, it has corner pilasters with panels rounded at top and bottom; these pilasters support a deep entablature (continued all around the house) which has paired, carved brackets placed along it to uphold an overhanging eaves-cornice. At the right (south-east) end of the house is a gabled projection, and here the eaves-cornice makes slight returns on paired brackets. The projection features nearly-floor-length tripartite window openings on first and second floors, with a smaller tripartite, angularly-pointed-top "Palladian" window in the gable of the garret; such smaller window groupings also appear in the other garret gables ... In the angle formed by this southeastern projection is the main entrance, protected by a flat hood supported by paired brackets; the wide doorway has sidelights and a six-pane transom. Around the house, all window openings have heavy, eared drip-mould cappings. Windows have 2-over-2. 4-over-4 or, more usually, 6-over-6 paned sash according to their size. The house apparently never had any exterior sitting porches or uncovered verandahs which would, in fact, have obscured or cluttered its handsome, simple and dignified massing. Two brick interior chimneys pierce the roof and serve six fireplaces (mainly for stoves), of which there are four on the first floor, one in the basement and one on the second floor.

Inside the front door is a shallow entry hall, oblong in shape, from which a staircase curves upward -- one wall conforming to the curve. The stair has a rail with turned balusters of dark wood, a moulded cherry hand rail, and a heavy vasiform newel. The open string has sawn, thin appliques at the end of each step. A door at the right of this hall leads into the "library," a long room because of the mentioned forward projection of the house at this corner. A door at the left leads into the nearly-square parlour, behind which is the dining-room, also nearly square. A room at the rear centre of the house and behind the stairs is the present kitchen; and behind the library is a first-floor bed-chamber of moderate size, customary at the time this house was built. Three doors are placed across the rear of the dining-room:

Form No. 10-300a (Rev. 10-74)

UNITED STATES DEPARTMENT OF THE INTERIOR NATIONAL PARK SERVICE

FOR	NPS USE	ONLY

RECEIVED

DATE ENTERED

NATIONAL REGISTER OF HISTORIC PLACES INVENTORY -- NOMINATION FORM

CONTINUATION SHEET 1 ITEM NUMBER 7 PAGE

one opens to a china- or serving-pantry now converted to a bathroom; a second opens on stairs to the basement; the third opens to a rear entry-cum-back-stair-hall. Window and door trim on this floor and that above is of wide bands of gently convex mouldings and is all original, as are the six-panel doors, their hardware, and the floors. Wooden mantels are simple and almost of Greek Revival type with short pilasters carrying simple shelves, except that several have -- instead of plain entablatures -- wooden aprons across the upper hearth-surround which are sawn in pendant Gothic forms. There are baseboards throughout the house, but not chair-rails or ceiling mouldings. The plan on the second floor is similar to that of the first, and the garret is one large unplastered storage space. One is inclined to believe that the original kitchen was in the basement, due to the commodious stairs leading down to it from the dining-room and the presence in the basement of a large chimney-base which could serve a coal or wood range and which has at one side two ovens and on the other a large circular rendering or soap-making cauldron. Other kitchen appurtenances, or partitioning of this area, are not present now, as the basement has been made one large open area with a modern concrete floor.

With this last-mentioned exception, the Winsor house exists inside and out in an intact state and, after a short period of neglect and minor vandalism, has been internally restored with great care and little change other than bathroom and kitchen provisions.

In addition to the main house there are behind it three wooden out-buildings on stone foundations, of which the largest is a four-level barn whose levels are partly determined by a northern declivity in its corner of the land, and which has an easterly extension. The present owner states that a Winsor descendant informed him that two levels were for horses and cows, a third for smaller animals (probably pigs and hens) and that the lowest contained additional stalls -- probably for work-horses. To the east of this barn and of the house is a one-story gabled carriage- and wagon-shed; between this latter and the house stands a three-seater privy.

Not least among features of the Winsor property is its planned planting of trees. Just within the stone wall separating it from Austin Avenue is an oblong orchard of apple trees; north of this and close to the front of the house, shielding it from general view, are two parallel rows of now-very-tall and well-shaped conifers; some distance behind the house, and seen between barn and carriage shed, is another rectangular orchard, to the north of which stretches acreage (now probably less than originally) formerly used to grow vegetables, very likely more apple trees, and for pasturage.

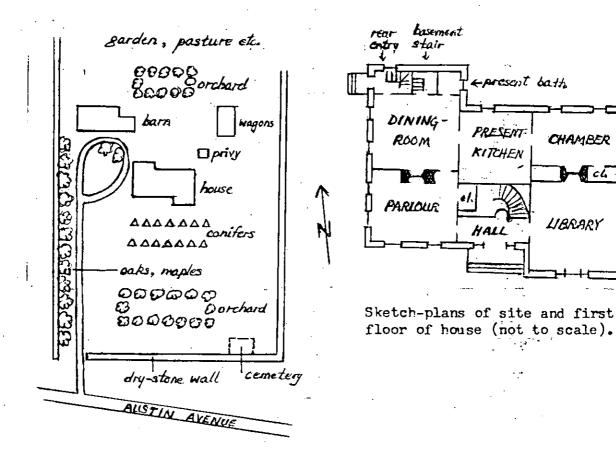
UNITED STATES DEPARTMENT OF THE INTERIOR **NATIONAL PARK SERVICE**

	•
FOR NPS USE ONLY	:
RECEIVED	•
DATE ENTERED	:

C4

NATIONAL REGISTER OF HISTORIC PLACES **INVENTORY -- NOMINATION FORM**

CONTINUATION SHEET 2 **ITEM NUMBER** PAGE



SPECIFIC.DAT	ES c. 1850-1855	BUILDER/ARCH	HITECT	
1600-1699 1700-1799 X1800-1899 1900-	**ARCHITECTURE _ART COMMERCECOMMUNICATIONS	EDUCATIONENGINEERINGEXPLORATION/SETTLEMENTINDUSTRYINVENTION	MILITARYMUSICPHILOSOPHYPOLITICS/GOVERNMENT	SCOLL/HUMANITARIANTHEATERTRANSPORTATION X_OTHER(SPECIFY) Complete XIX-Century farm complex
PERIOD PREHISTORIC1400-14991500-1599	AF _ARCHEOLOGY-PREHISTORIC _ARCHEOLOGY-HISTORIC _AGRICULTURE	REAS OF SIGNIFICANCE CH COMMUNITY PLANNING CONSERVATION ECONOMICS	HECK AND JUSTIFY BELOW LANDSCAPE ARCHITECTURE LAW LITERATURE	RELIGIONSCIENCESCULPTURE

STATEMENT OF SIGNIFICANCE

The Winsor family is one of long standing and numerous members in the Greenville-Smithfield area, and Stephen Winsor, who had the large farm property on Austin Avenue in Greenville and built his sizeable residence there in the middle of the XIX Century, was a prosperous and locally prominent man. He was a gentleman-farmer whose flourishing orchards were widely known (and no doubt also profitable), and he was one of Rhode Island's early bankers -- quite likely tying in with nearby textile and manufacturing industries as well. For his home he developed a carefully-planned, well-run, medium-sized modern country "estate." Now reduced to only about eleven acres, it still gives that impression, with its surrounding wall, long drive and orderly plantings.

The Winsor property has fortunately retained not only space and seclusion but also its excellent Italianate main house in an unaltered condition, as well as the grouping of subsidiary buildings behind the residence. Its present owner, Mr. Fera, who acquired this property in August, 1973, is currently (if slowly) undertaking such little exterior restoration of the house as is needed and plans to rehabilitate the out-buildings. Until about five years ago the place was still in the hands of Winsor heirs, and there was only one other owner between them and the present one. The architecture of the house is of value and interest, and this in combination -- especially -- with the outbuildings, the old family cemetery and the landscape plan and plantings makes the whole eminently worthy of a place on the National Register.

. 9 MAJOR BIBLIOGRAPHICAL REFERENCES

					
10 GEOGR	APHICAL D	ATA			Nag.
ACREAGE C	F NOMINATED PROPERT	r 10.9			5 mad :
UTM REFER			in 1.3		n 4).T.3* 4.
, o i ai neren	~ ~ ~	4/ 40 - 10			· · · · · · · · · · · · · · · · · · ·
ام دا .	287120	46 40 010	1	1 41/0/2/44	IN MAKANGARAN
A[1,9]	21070137230	426 4 0 0 7270	B A	24,257,317,240	AL SPATAPOPE SU
ZONE	EASTING	NORTHING	ZONE	EASTING	NORTHING
C WAS	21836 49300	184432913940	D 1/1/2	21868136420L	46135919020
VEDDALE	SOUNDARY DESCRI		LERIZES	LANCOT - PORCE	E E A A E E E E E
VERBALE	SOUNDART DESCRI	FIION			
		•			
				_	
				•	
•			. ~ .	•	
	•				
				**	•
		•			
LIST	ALL STATES AND C	COUNTIES FOR PROPERTIE	C OVERLARD	INC CTATE OR COLU	UTV BOLLNISA BLEC
Ligi	ALL STATES AND C	COUNTIES FOR PROPERTIE	ES OVERLAPPI	ING STATE OR COU	NIY BOUNDARIES
STATE		CODE	COUNTY		CODE
STATE		CODE	COUNTY		CODE
VIAIL		CODE	COUNTY		ĊOBE
MEODM	DDED ABED I	DV			· · · · ·
THE CKIM	PREPARED I	DI			
NAME / TITLE					
	Richard B. H	Harrington, Consul	tant		·
00041474					
ORGANIZATIO		d Historical Prese	munting C	DATE	0-4-6 10 1074
	Miloue Island	a mistorical riese	IVALION CO	JIIIII F S S T O II	October 19, 1974
STREET & NUM				TÉLEPH	IONE
		fit.Street			277-2678
CITY OR TOWN			·	67475	
CIT OIL TOWN	Providenc	• •	•	STATE	Db - d - 1 - 1 4
	Frovident	<u></u>	<u>. </u>		Rhode Island
20 CT A THE	TITOMODIO	DECEDIAMON	OBBIOR	D 0220 M	
MOIVIE	HI2 LOKIC I	PRESERVATION	OFFICE	R CERTIFIC	ATION
		ATED SIGNIFICANCE OF T		•	•
	THE EVALO.	ATED SIGNIFICANCE OF T	nis Phofeni	I WIIDIN IDE SIAI	
	NATIONAL	STATE		LOCAL	_X
	•			******	
As the designat	ted State Historic Pre	servation Officer for the Na	tional Historic I	Preservation Aut of 19	266 (Public Law 99, 665)
		nclusion in the National Re	gister and cert	ify that it has been e	evaluated according to the
criteria and pro	cedures set forth by t	the National Park Service.			
•	•				
FEDERAL REF	PRESENTATIVE SIGNATU	RE			
	··· ·· ··				
TITLE	-	•		DATE	•
FOR NPS USE ON	iLY	No.	W. 2000 E. C.		
I HEREBY C	ERTIFY THAT THIS P	ROPERTY IS INCLUDED IN	THE NATION	AL REGISTER	
			4		
				DATE	Control of the Contro
DIRECTOR	OFFICE OF A SOURS		A	DATE	
LATTECT.	UPPICE UP ARCHEO	LOGY AND HISTORIC PRE	SERVATION		
ATTEST:				DATE	
KEEPER OF	THE NATIONAL REG	ISTER	(4. 4. 1. 1. 1. 1. 1. 1. 1. 1. 1. 1. 1. 1. 1.		
4.1.300000000000000000000000000000000000		AND A CONTRACT OF STREET STREET, THE CONTRACT OF STREET			



UNITED STATES DEPARTMENT OF THE INTERIOR NATIONAL PARK SERVICE NATIONAL REGISTER OF HISTORIC PLACES

RECEIVED

FOR NPS USE ONLY

DATE ENTERED

PROPERTY PHOTOGRAPH FORM

SEE INSTRUCTIONS IN HOW TO COMPLETE NATIONAL REGISTER FORMS TYPE ALL ENTRIES -- ENCLOSE WITH PHOTOGRAPH



Stephen Winsor House HISTORIC

AND/OR COMMON



CITY TOWN

PHOTO CREDIT

Smithfield

____VICINITY OF

COUNTY Providence

STATE Rhode

PHOTO REFERENCE

DATE OF PHOTO

Island

NEGATIVE FILED AT Rhode Island Historical Preservation Commission

Walter Nebiker

PHOTO NO

October, 1974

IDENTIFICATION

DESCRIBE VIEW, DIRECTION, ETC. IF DISTRICT, GIVE BUILDING NAME & STREET

Stephen Winsor House, viewed from the south-west, at 93 Austin Avenue



(Rev. 10-74) UNITED STATES DEPARTMENT OF THE INTERIOR

NATIONAL PARK SERVICE NATIONAL REGISTER OF HISTORIC PLACES

FOR NPS USE ONLY RECEIVED

PROPERTY PHOTOGRAPH FORM

NAME

Stephen Winsor House

AND/OR COMMON

LOCATION

PHOTO CREDIT

south-west

CITY. TOWN Smithfield

VICINITY OF

county Providence

STATE Rhode

PHOTO REFERENCE

Keith N. Morgan

DESCRIBE VIEW, DIRECTION, ETC. IF DISTRICT, GIVE BUILDING NAME & STREET

Full View of Stephen Winsor House and plantings, 93 Austin Avenue, from the

PHOTO NO

DATE OF PHOTO

December, 1974

NEGATIVE FILED AT Rhode Island Historical Preservation Commission



IDENTIFICATION




DATE ENTERED SEE INSTRUCTIONS IN HOW TO COMPLETE NATIONAL REGISTER FORMS

Island

2

TYPE ALL ENTRIES -- ENCLOSE WITH PHOTOGRAPH

HISTORIC



UNITED STATES DEPARTMENT OF THE INTERIOR NATIONAL PARK SERVICE

NATIONAL REGISTER OF HISTORIC PLACES PROPERTY PHOTOGRAPH FORM

FOR NPS USE ONLY

RECEIVED

DATE ENTERED

SEE INSTRUCTIONS IN HOW TO COMPLETE NATIONAL REGISTER FORMS TYPE ALL ENTRIES -- ENCLOSE WITH PHOTOGRAPH



THEY 10 741

HISTORIC Stephen Winsor House

AND/OR COMMON

LOCATION

CITY TOWN Smithfield

_VICINITY OF

STATE Rhode COUNTY Providence

DATE OF PHOTO December. 1974

Island

3

PHOTO REFERENCE

PHOTO CREDIT Keith N. Morgan

NEGATIVE FILED AT Rhode Island Historical Preservation Commission



DESCRIBE VIEW, DIRECTION, ETC. IF DISTRICT, GIVE BUILDING NAME & STREET

Mantel in library

PHOTO NO

INT: 2983-75



UNITED STATES DEPARTMENT OF THE INTERIOR NATIONAL PARK SERVICE

NATIONAL REGISTER OF HISTORIC PLACES PROPERTY PHOTOGRAPH FORM

FOR NPS USE ONLY

RECEIVED

DATE ENTERED

SEE INSTRUCTIONS IN HOW TO COMPLETE NATIONAL REGISTER FORMS

NAME

HISTORIC Stephen Winsor House

AND/OR COMMON

LOCATION

CITY. TOWN Smithfield

VICINITY OF

COUNTY Providence

STATERhode Islan

PHOTO REFERENCE

Walter Nebiker

DATE OF PHOTO

October, 1974

NEGATIVE FILED AT Rhode Island Historical Preservation Commission

TYPE ALL ENTRIES -- ENCLOSE WITH PHOTOGRAPH

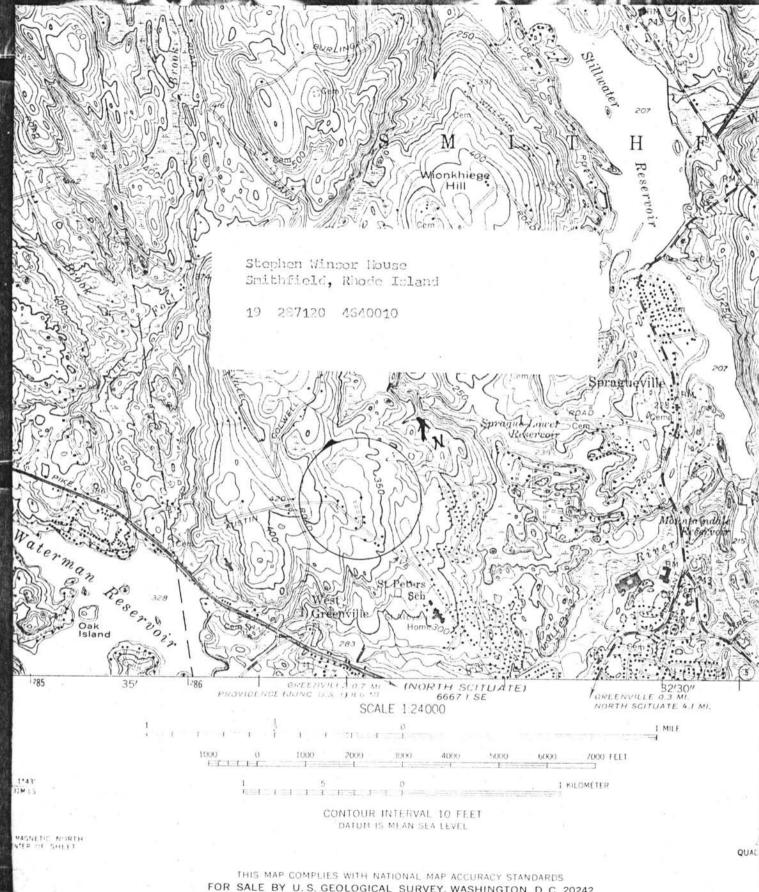
PHOTO CREDIT

IDENTIFICATION

DESCRIBE VIEW, DIRECTION, ETC. IF DISTRICT, GIVE BUILDING NAME & STREET

PHOTO NO

Exterior view of four-level barn



FOR SALE BY U.S. GEOLOGICAL SURVEY, WASHINGTON, D.C. 20242 A FOLDER DESCRIBING TOPOGRAPHIC MAPS AND SYMBOLS IS AVAILABLE ON REQUEST (Rev. 10.74) UNITED STATES DEPARTMENT OF THE INTERIOR NATIONAL PARK SERVICE NATIONAL REGISTER OF HISTORIC PLACES PROPERTY MAP FORM SEE INSTRUCTIONS IN HOW TO COMPLETE NATIONAL REGISTER FORMS TYPE ALL ENTRIES -- | ENCLOSE WITH MAP NAME

HISTORIC

SCALE

AND/OR COMMON

Stephen Winsor House

LOCATION

CITY. TOWN Smithfield

MAP REFERENCE

SOURCE U. S. Geological Survey

A REQUIREMENTS TO BE INCLUDED ON ALL MAPS

1:24000

1. PROPERTY BOUNDARIES

2. NORTH ARROW 3. UTM REFERENCES

1954

VICINITY OF

DATE

COUNTYProvidence

FOR NPS USE ONLY

RECEIVED

DATE ENTERED



STATE Rhode

Islan

