UNITED STATES DEPARTMENT OF THE INTERIOR NATIONAL PARK SERVICE

### NATIONAL REGISTER OF HISTORIC PLACES INVENTORY -- NOMINATION FORM



#### SEE INSTRUCTIONS IN HOW TO COMPLETE NATIONAL REGISTER FORMS TYPE ALL ENTRIES -- COMPLETE APPLICABLE SECTIONS

10070010	- r			
HISTORIC			,	
AND/OR COMMON			<u> </u>	
<u>onstance Wi</u>	therby Park			
2 LOCATIO				
STREET & NUMBER				
10 Pitman S	treet			
CITY, TOWN		<u> </u>	CONGRESSIONAL DISTR	ICT ·
Providence		VICINITY OF	1 (St. Germ	ain)
state hode Island	02906	CODE 44	county Providence	CODE 007
CLASSIFI				· · · · · · · · · · · · · · · · · · ·
CATEGORY	OWNERSHIP	STATUS		ENTUSE
DISTRICT		OCCUPIED		MUSEUM
BUILDING(S)			COMMERCIAL	ZPARK
SITE	BOTH PUBLIC ACQUISITION		EDUCATIONAL ENTERTAINMENT	-PRIVATE RESIDEN
·OBJECT	_IN PROCESS	YES: RESTRICTED	GOVERNMENT	SCIENTIFIC
	BEING CONSIDERED	_XYES: UNRESTRICTED	INDUSTRIAL	TRANSPORTATIO
NAME	F PROPERTY	NO	MILITARY	OTHER:
NAME City of Prov STREET & NUMBER Providence C	•		ington Street	OTHER:
NAME City of Prov STREET & NUMBER Providence C City, TOWN	idence	Street at Wash	ington Street STATE	
NAME City of Prov STREET & NUMBER Providence C City, TOWN Providence	idence ity Hall, Dorrance	Street at Wash	ington Street STATE	OTHER: Island
NAME City of Prov STREET & NUMBER Providence C CITY. TOWN Providence LOCATIO	idence	Street at Wash	ington Street STATE	
NAME City of Prov STREET & NUMBER Providence C CITY, TOWN Providence LOCATIO COURTHOUSE REGISTRY OF DEEDS	idence ity Hall, Dorrance	Street at Wash VICINITY OF RIPTION	ington Street STATE	
NAME City of Prov STREET & NUMBER Providence C CITY, TOWN Providence LOCATIO COURTHOUSE REGISTRY OF DEEDS STREET & NUMBER	idence ity Hall, Dorrance N OF LEGAL DESCR	Street at Wash VICINITY OF IPTION Hall	ington Street STATE	
NAME City of Prov STREET & NUMBER Providence C CITY, TOWN Providence LOCATIO COURTHOUSE REGISTRY OF DEEDS STREET & NUMBER	idence ity Hall, Dorrance N OF LEGAL DESCR	Street at Wash VICINITY OF IPTION Hall	ington Street STATE	
NAME City of Prov STREET & NUMBER Providence C CITY, TOWN Providence DOCATIO COURTHOUSE REGISTRY OF DEEDS STREET & NUMBER DOTTANCE Str	idence ity Hall, Dorrance N OF LEGAL DESCR	Street at Wash VICINITY OF IPTION Hall	ington Street STATE Rhode STATE	Island
NAME City of Prov STREET & NUMBER Providence C CITY, TOWN Providence LOCATIO COURTHOUSE REGISTRY OF DEEDS STREET & NUMBER DOrrance Str CITY, TOWN Providence	idence ity Hall, Dorrance <b>N OF LEGAL DESCR</b> SETC Providence City eet at Washington	Street at Wash VICINITY OF IPTION Hall Street	ington Street STATE Rhode STATE	Island
NAME City of Prov STREET & NUMBER Providence C CITY, TOWN Providence LOCATIO COURTHOUSE REGISTRY OF DEEDS STREET & NUMBER DOrrance Str CITY, TOWN Providence	idence ity Hall, Dorrance N OF LEGAL DESCR	Street at Wash VICINITY OF IPTION Hall Street	ington Street STATE Rhode STATE	Island
NAME City of Prov STREET & NUMBER Providence C CITY, TOWN Providence COURTHOUSE REGISTRY OF DEEDS STREET & NUMBER DOTRANCE Str CITY, TOWN Providence CITY, TOWN Providence CITY, TOWN Providence CITY, TOWN Providence CITY, TOWN Providence CITY, TOWN Providence	idence ity Hall, Dorrance N OF LEGAL DESCR SETC Providence City eet at Washington	Street at Wash VICINITY OF IPTION Hall Street	ington Street STATE Rhode STATE	Island
NAME City of Prov STREET & NUMBER Providence C CITY, TOWN Providence EDUCATION COURTHOUSE REGISTRY OF DEEDS STREET & NUMBER DOTRANCE STR CITY, TOWN Providence EDUCATION CITY, TOWN Providence EDUCATION CITY, TOWN Providence EDUCATION CITY, TOWN Providence CITY, TOWN Providence CITY, TOWN Providence CITY, TOWN Providence CITY, TOWN Providence CITY, TOWN Providence CITY, TOWN Providence CITY, TOWN Providence CITY, TOWN Providence CITY, TOWN CITY, CITY,	idence ity Hall, Dorrance N OF LEGAL DESCR SETC Providence City eet at Washington	Street at Wash VICINITY OF IPTION Hall Street ING SURVEYS	ington Street STATE Rhode STATE Rhode I	Island
NAME City of Prov STREET & NUMBER Providence C CITY, TOWN Providence COURTHOUSE REGISTRY OF DEEDS STREET & NUMBER DOTRANCE Str CITY, TOWN Providence CITY, TOWN Providence CITY, TOWN Providence CITY, TOWN Providence CITY, TOWN Providence CITY, TOWN Providence	idence ity Hall, Dorrance N OF LEGAL DESCR SETC Providence City eet at Washington	Street at Wash VICINITY OF IPTION Hall Street ING SURVEYS	ington Street STATE Rhode STATE	Island
NAME City of Prov STREET & NUMBER Providence C CITY. TOWN Providence <b>LOCATIO</b> COURTHOUSE REGISTRY OF DEEDS STREET & NUMBER DOTRANCE STR CITY. TOWN Providence <b>REPRESEN</b> TITLE Not so repre DATE	idence ity Hall, Dorrance N OF LEGAL DESCR SETC Providence City eet at Washington	Street at Wash VICINITY OF IPTION Hall Street ING SURVEYS	ington Street STATE Rhode STATE Rhode I	

### DESCRIPTION

CON	DITION	CHECK ONE	CHECK	DNE
EXCELLENT GOOD	OETERIORATED RUINS	XUNALTERED	XORIGINAL MOVED	SITE DATE
	UNEXPOSED		• •	

DESCRIBE THE PRESENT AND ORIGINAL (IF KNOWN) PHYSICAL APPEARANCE

Constance Witherby Park, given to the City of Providence in 1929 by Mr. and Mrs. S. Foster Hunt in memory of Mrs. Hunt's daughter by her first marriage, is a small (just under 100,000 square feet) neighbourhood public park far up on Providence's East Side and near the river which divides the larger city from East Providence -- in a fringe area of mixed residential and commercial use. It is bounded on the north and south sides by the busy arteries of Waterman and Pitman Streets, on the west by the rear of house properties on Cold Spring Street and on the east by commercial or light-industry structures; and it is rectangular in shape, flat in terrain.

Built on filled land, it was landscaped and planted with the guidance of the then (1929) parks superintendent, Ernest K. Thomas. Intended as a recreational strolling-sitting- and play-area and as an open-space adornment to its neighbourhood, it is very simply laid out, without walls or even paths, and there are no flower beds. The park is bordered by spaced desiduous trees, now matured, and groupings of conifers and lower green shrubberies; such occur also in informal, random placement within the park, and here and there are benches for the rest of strolling elders or playing children, who, together with dog-owners, chiefly comprise the park's "clientele." There is one grouping of evergreen planting -- more concentrated than elsewhere -- near the middle of the park's north side, and this forms the surround for a bronze statue on a stone plinth of a young girl presumably not unlike Constance Witherby. Representing the "spirit of youth, " this statue is the work of Gail Sherman Corbett and was put in place in 1933.

The park is still to-day an attractive and used "breathing-space" in a closely built-up and busy area, though due to present neglect by the city's park department it is not kept as well-groomed as it ought to be; nevertheless, over forty-five years it has remained the open amenity its donors intended it to be and has its users and its unexpectedly-comeupon attractiveness.

# **B** SIGNIFICANCE

SPECIFIC DAT	ES	BUILDER/ARCH	HITECT	
				Small neighbour- hood park
1900-	COMMUNICATIONS	INDUSTRY	POLITICS/GOVERNMENT	X_OTHER (SPECIFY)
1800-1899	COMMERCE	EXPLORATION/SETTLEMENT	PHILOSOPHY	TRANSPORTATION
1700-1799	ART	ENGINEERING	MUSIC	THEATER
1600-1699	ARCHITECTURE	EDUCATION	MILITARY	SOCIAL/HUMANITARIAN
1500-1599	AGRICULTURE	ECONOMICS	LITERATURE	SCULPTURE
1400-1499	ARCHEOLOGY-HISTORIC	CONSERVATION	_LAW	SCIENCE
-PREHISTORIC	ARCHEOLOGY-PREHISTORIC	COMMUNITY PLANNING	X-LANDSCAPE ARCHITECTURE	RELIGION
PERIOD	AF	REAS OF SIGNIFICANCE CH	ECK AND JUSTIFY BELOW	

#### STATEMENT OF SIGNIFICANCE

Constance Witherby Park is, as its givers intended, a useful and pleasing asset in its neighbourhood and deserves preservation. certainly, and imporved maintenance if possible. A stipulation in its deed of gift, in fact, was that it should be owned by the city of Providence only so long as used for its green-oasis purpose. As the large Medway Street house of the Foster Hunts overlooked an area where they saw sprouting rather constricted houses of the middle class, with, of course, growing children, Mr. and Mrs. Hunt no doubt thought of this park space they decided to give as particularly suitable to the young and their parents and as an appropriate memorial for Mrs. Hunt's daughter, who died in Switzerland in 1929 just before reaching the age of sixteen. A statue in the park -- the only formal adornment there -- represents either Constance herself or, more generally, the "spirit of youth:" a girl, whose dress is blown close about her body, looks off (as one used to be able to do) towards Providence harbour and Narragansett Bay; below is the inscription "The wind roars by; I feel it blow/ And know that I am free to go." The donors could look down from their house and see both the park and the statue.

The park should not, in any case, be overlooked or neglected. Particular attention needs to be directed upon it now, as there is the threat that a connector road to a suburban throughway will be cut through this small, hitherto-protected and greatly-needed green space.



Doyle, James J.: "The Death of a Park," pp. 8-11 in <u>The Rhode Islander</u> Providence Sunday JOurnal, August 24, 1969

<b>WGEOGRAPHICAL DATA</b>	
ACREAGE OF NOMINATED PROPERTY 2.2 acres	•
UTM REFERENCES	
A 10 30, 19, 01, 0 46 38 20 0 ZONE EASTING NORTHING C 19 30, 20, 90 46 38 1, 40	$\begin{array}{c c c c c c c c c c c c c c c c c c c $
VERBAL BOUNDARY DESCRIPTION	
LIST ALL STATES AND COUNTIES FOR PROPERTIES	S OVERLAPPING STATE OR COUNTY BOUNDARIES
STATE CODE	COUNTY CODE
STATE CODE	COUNTY CODE
Cichard B. Harrington, Consultant ORGANIZATION Phode Island Historical Preservatio	n Commission Sept. 7, 1974
Rhode Island Historical Preservatio	n Commission Sept. /, 1974 TELEPHONE
)1d State HOuse, 150 Benefit Street	
city of town Providence	Rhode Island 0290
STATE HISTORIC PRESERVATION	OFFICER CERTIFICATION
THE EVALUATED SIGNIFICANCE OF TH	
NATIONAL STATE_	37
As the designated State Historic Preservation Officer for the Nati hereby nominate this property for inclusion in the National Reg criteria and procedures set forth by the National Park Service.	
FEDERAL REPRESENTATIVE SIGNATURE	
TITLE	DATE
DR NPS USE ONLY I HEREBY CERTIFY THAT THIS PROPERTY IS INCLUDED IN:	THE NATIONAL REGISTER
	DATE
DIRECTOR, OFFICE OF ARCHEOLOGY AND HISTORIC PRES	DATE
KEEPER OF THE NATIONAL REGISTER	
· · · ·	



(Rev. 1	0.74)	
---------	-------	--


UNITED STATES DEPARTMENT OF THE INTERIOR NATIONAL PARK SERVICE

### NATIONAL REGISTER OF HISTORIC PLACES PROPERTY PHOTOGRAPH FORM

FOR NPS USE O	NLY	2.78	
RECEIVED			
DATE ENTERED		9.99	CT as

#### SEE INSTRUCTIONS IN HOW TO COMPLETE NATIONAL REGISTER FORMS TYPE ALL ENTRIES ENCLOSE WITH PHOTOGRAPH

1	NAME
	HISTORIC
	AND/OR COMMON Constance Witherby Park
2.	LOCATION
	CITY, TOWN ProvidenceVICINITY OF COUNTY Providence STATE R. I.
3	PHOTO REFERENCE
	PHOTO CREDIT Richard Alan Dow DATE OF PHOTO October, 1974
	NEGATIVE FILED AT Rhode Island Historical Preservation Commission, 150 Benefit Street, Providence. Rhode Island 02903
4	IDENTIFICATION
	DESCRIBE VIEW, DIRECTION, ETC. IF DISTRICT, GIVE BUILDING NAME & STREET PHOTO NO. 1
	General view towards the north-east



	UNITED STATES DEPARTMENT OF THE INTERIOR NATIONAL PARK SERVICE	FOR NPS USE ONLY
1	NATIONAL REGISTER OF HISTORIC PLACES PROPERTY PHOTOGRAPH FORM	RECEIVED
_		DATE ENTERED
-	SEE INSTRUCTIONS IN HOW TO COMPLETE NATI TYPE ALL ENTRIES ENCLOSE WI	IONAL REGISTER FORMS
	1 NAME	
	HISTORIC	
_	AND/OR COMMON Constance Witherby Park	
12	LOCATION	
	CITY TOWN D	Providence STATE R. I.
3	PHOTO REFERENCE	
	PHOTO CREDIT Richard Alan Dow	DATE OF PHOTO
a di	NEGATIVE FILED AT Rhode Island Historical Preservation Com Providence, Rhode Isla	Mission, 150 Benefit Street,
4	IDENTIFICATION	02505
	DESCRIBE VIEW, DIRECTION, ETC. IF DISTRICT, GIVE BUILDING NAME & STREET	PHOTO NO 2
	View north towards grove with statue	, РНОТО №. 2



UNITED STATES DEPAKTMENT OF TH	EINIERIUK
NATIONAL PARK SERVICE	

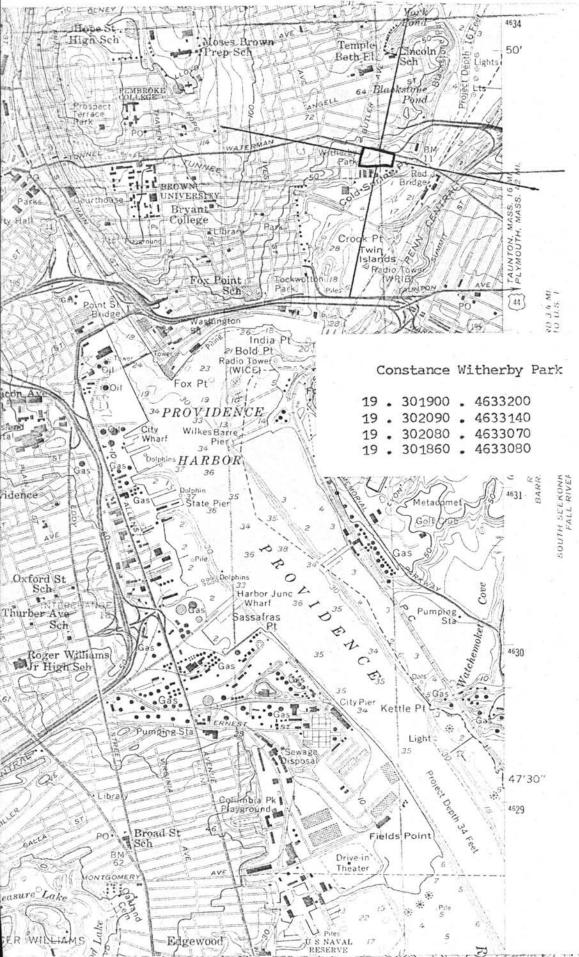
### NATIONAL REGISTER OF HISTORIC PLACES PROPERTY PHOTOGRAPH FORM

FOR NPS USE ONLY	
RECEIVED	
DATE ENTERED	

#### SEE INSTRUCTIONS IN HOW TO COMPLETE NATIONAL REGISTER FORMS TYPE ALL ENTRIES ENCLOSE WITH PHOTOGRAPH

1)	NAME			
	HISTORIC	•		
	AND/OR COMMO	Constance W	itherby Park	
2	LOCATIO	ON		
	CITY, TOWN	Providence	VICINITY OF	COUNTY Providence STATE R. I.
3	РНОТО І	REFERENCE	2	· (*)
	PHOTO CREDIT	Richard Alan	Dow	DATE OF PHOTO October, 1974
	NEGATIVE FILED	AT Rhode Island	d Historical Preservat Providence. Rhod	ion Commission, 150 Benefit Street, le Island 02903
4	IDENTIF	ICATION		
	DESCRIBE VIEW.	DIRECTION, ETC. IF DIST	RICT. GIVE BUILDING NAME & STREE	т рното но. 3

Statue representing the "spirit of youth," by Gail Sherman Corbett, 1933



The alternation of the states of the states

(Rev.	10-74	

#### UNITED STATES DEPARTMENT OF THE INTERIOR NATIONAL PARK SERVICE

**3. UTM REFERENCES** 

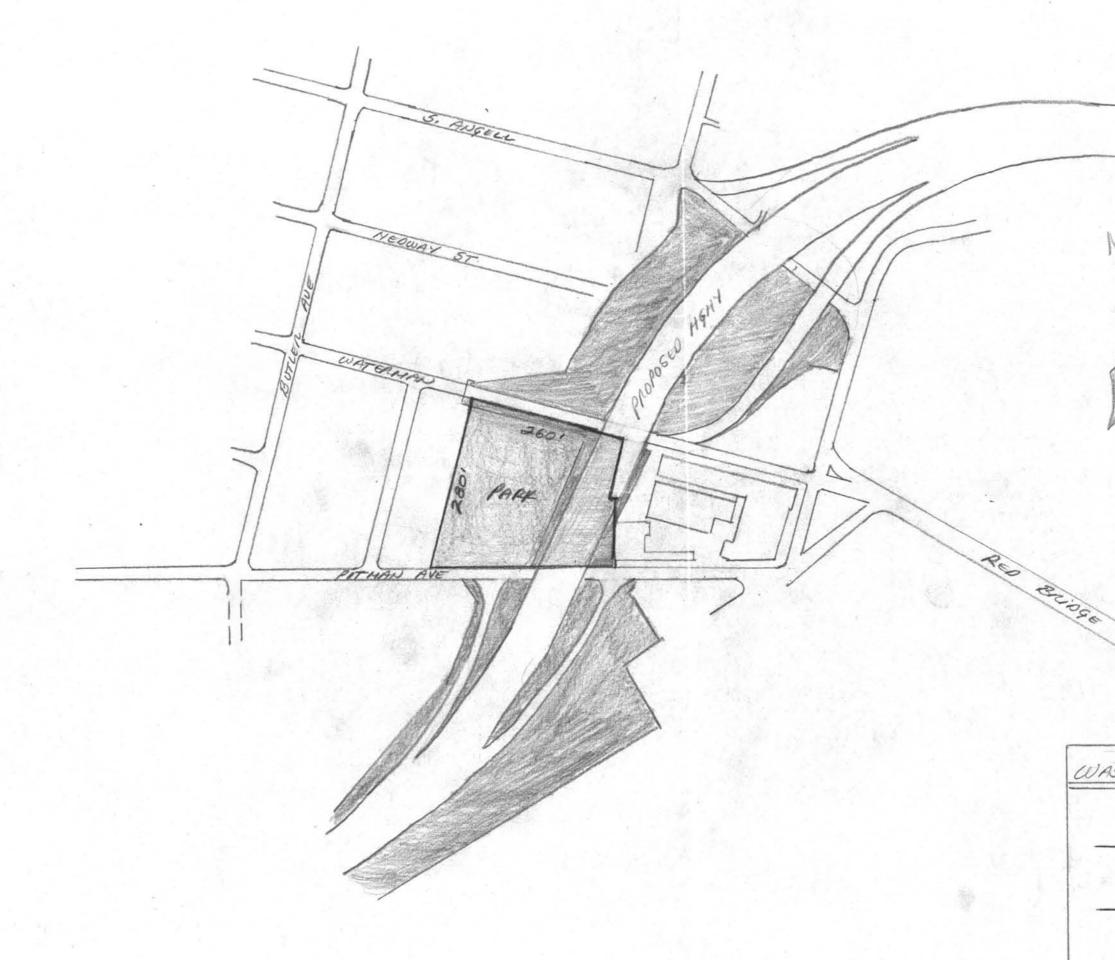
## NATIONAL REGISTER OF HISTORIC PLACES PROPERTY MAP FORM

FOR NPS USE ONLY	No.	
RECEIVED		
DATE ENTERED	· · · · ·	

### SEE INSTRUCTIONS IN HOW TO COMPLETE NATIONAL REGISTER FORMS TYPE ALL ENTRIES -- ENCLOSE WITH MAP

1	NAME							
	AND/OR COMMON Const	ance Witherby	Park					
2	2 LOCATION CITY. TOWN Providence		VICINITY OF-		COUNTYProvidence	1	STATE R. I.	
3	MAP REFEREN SOURCE U. S. Geolo	<b>CE</b> gical Survey						
	SCALE 1: 24,000		DATE	1957				
4	REQUIREMEN' TO BE INCLUDED ON ALL 1. PROPERTY BOUNDA 2. NORTH ARROW	MAPS						

INT: 3464-



WASHINGTON BRIDGE TO HENDERSON BRIDGE 1"=200' - HIGHWAY LOCATION AND LAND TAKING - BOUNDS OF CONSTANCE WITHERBY PARK