۰.		ι <u>μ</u> 10-30 0 č. 1968)	UNITE		DEPARTM			N CRIUM				Rhodé	Isla	nd	
			NATIONA	L REG	ISTER O	F HIS	TORI	CPLA	CES		, c'e	Provi	lence	•	
			INV	ENTOR	Y - NOM	INAT	ION F	FORM				······································		EONLY	
		•	(Type all	Lentries	- comple	ita ann	dicabl	a soctio	ne)			ENTRY N	UMBER	2 0	TE
	<u>[].</u>	NAME 200						w						<u> </u>	
		COMMON:	•		<u>. i tuttu ji ututu</u>		~~~~					onno en se		<u></u>	
		AND/OR H	loshassu	ck Squ	lare										
			Imerican	Screw	Co mpan	y Fa	ctori	.es							
	2.	LOCATIO				entra d	× &	42 E.	r of the second		(:	
			tevens		5	•••									
		CITY OR 1		•										<u> </u>	
		STATE	roviden	ce				1			. .			<u>_</u>	
			Rhode Is	land,	02904			 38	county: Pr		ence				оре 07
	3.	CLASSIFIC	ATION										y .	!	
S			CATEGORY Check One)				OWNER	SHIP			ST	ATUS		CCESSIB THE PU	
z		District	X Buildin	ng []	Public	الک	Public	: Acquisit	ion: ·		Occupied	· [] Yes		<u>, , , , , , , , , , , , , , , , , , , </u>
0		Site	Structu		Private			Process	. •	=	Unoccupi	ed 🛛	÷.)	estricted	**
F		(Dbject 🛄		Both		Be	sing Cons	idered ·		Preserva in pr		U ⊒ _{№°:}	nrestrict	id []
Ú															
		PRESENT	USE (Check	One or M	ore as Appre	opriate)									
\supset		Agriculture		Governme	ore as Appro		rk		·····	Tran	sportatio	n 🗆	Com	ments	
R U		Agriculturo Commercia	il. 🔲 il 🛄	Governm Industria	ent 🗌	Par Prí	vate R	esidence	 []]	Othe	sportatio r (Speci	(y) 🚺		ments	
_		Agricultura Commercia Educationa		Governm Industria Military	ent []	Par Prí Rel	vate R ligious			Othe <u>For</u>	r (Speci merly_	(y) 🕅 indust	rial	and	
STR	4	Agriculturo Commercia Educationo Entertainm		Governme Industria Military Museum	ent 🗌	Par Prí Rel	vate R		Ę	Othe <u>For</u>	r (Speci merly_	(y) 🚺	rial	and	
_	4	Agriculture Commercia Educatione Entertainm OWNER OI	II	Governm Industria Military Museum FY	ent il 	Par Prí Rel	vate R ligious		Ę	Othe <u>For</u>	r (Speci merly_	(y) 🕅 indust	rial	and	
STR	4	Agricultura Commercia Educationa Entertainm OWNER OI OWNERS 1	nl l ent PROPERT	Governm Industria Military Museum FY Provi	ent il 	Par Prí Rel	vate R ligious		Ę	Othe <u>For</u>	r (Speci merly_	(y) 🕅 indust	rial	and	
INSTR	4	Agriculture Commercia Educatione Entertainm OWNER OI OWNERS 1 STREET A	PROPERT AME: City of Dorrance	Governma Industria Military Museum FY Provi	ent	Par Prí Rel Sci	vate Ri ligious entific		Ę	Othe <u>For</u>	r (Speci merly_	(y) 🕅 indust	rial	and	
EINSTR	.	Agriculture Commercia Educatione Entertainm OWNER OF OWNERS F	PROPERT AME: City of Dorrance OWN:	Governme Industria Military Museum TY Provi	ent	Par Prí Rel Sci	vate Ri ligious entific		С. 	Othe For com	r (Spoch merly mercia	(y) X indust l; nov	rial	and sed	
EEINSTR		Agriculture Commercia Educatione Entertainm OWNER OI OWNERS I STREET A	PROPERT AME: City of Dorrance	Governme Industria Military Museum TY Provi e and nce	ent	Par Prí Rel Sci	vate Ri ligious entific		С. 	Othe For com	r (Speci merly_	(y) X indust l; nov	rial	and sed	
EEINSTR		Agriculture Commercia Educatione Entertainm OWNER OF OWNERS F STREET A CITY OR T LOCATION COURTHON	PROPERT AME: City of Dorrance OWN: Provider	Governme Industria Military Museum FY Provi e and to nce	ent	Par Prí Rei Sci	vate Ri ligious entific		С. 	Othe For com	r (Spoch merly mercia	(y) X indust l; nov	rial	and sed	
EEINSTR		Agriculture Commercia Educatione Entertainm OWNER OI OWNER OI OWNERS 1 STREET A CITY OR T LOCATION	PROPERT PROPERT AME: City of Dorrance own: Provider	Governme Industria Military Museum TY Provi e and nce NCDESCA	ent	Par Prí Rei Sci	vate Ri ligious entific		С. 	Othe For com	r (Spoch merly mercia	(y) X indust l; nov	rial	and sed	
EEINSTR		Agriculture Commercia Educatione Entertainm OWNER OI OWNERS 1 OWNERS 1 OWNERS 1 COUNTROL COURTHOUS STREET A	PROPERT AME: City of Dorrance OWN: Providen NOF LEGA DSE, REGIST City Ha Dorrance	Governme Industria Military Museum TY Provi e and nce NCDESCF	ent	Par Prí Rei Sci	vate Ri ligious entific	ts	С. 	Othe For com	r (Spoch merly mercia	(y) X indust l; nov	rial	and sed	
EEINSTR		Agriculture Commercia Educatione Entertainm OWNER OI OWNERS 1 OWNERS 1 OWNERS 1 COUNTROL COURTROL STREET A CITY OR T	PROPERT AME: City of Dorrance OWN: Provider V OF LEGA DSE, REGIST City Ha Dorrance OWN:	Governme Industria Military Museum TY Provi e and CDESCI TRY OF D	ent	Par Prí Rei Sci	vate Ri ligious entific	ts	STA	Othe For Com	r (speck merly mercia e Isla	(y) X indust l; nov	rial		
EEINSTR		Agriculture Commercia Educatione Entertainm OWNER OF OWNER OF OWNERS T STREET A CITY OR T CURTHOU STREET A	PROPERT PROPERT AME: City of Dorrance OWN: Provider OF LEGA DSE, REGIST City Ha Dorrance OWN: Provider	Governme Industria Military Museum TY Provi a e and DESCE TRY OF D 11 a a d and T a a nce	ent	Par Pri Rey Sci	vate Ri ligious entific Stree	ts ts	STA STA STA STA	Othe For Com	r (Spoch merly mercia	(y) X indust l; nov	rial	_and_ sed	
EEINSTR	5.2	Agriculture Commercia Educatione Entertainm OWNER OF OWNERS F OWNERS F STREET A CITY OR T LOCATION STREET A CITY OR T APPROXIN REPRESEI	PROPERT AME: City of Dorrance OWN: Provider ND NUMBER Dorrance OWN: Provider ND NUMBER Dorrance OWN: Provider ATE ACREA	Governme Industria Military Museum TY Provi e and nce NCDESCE TRY OF D 11	ent	Par Pri Rei Sci ton S	vate Ri ligious entific Stree	ts ts	STA STA STA STA	Othe For Com	r (speck merly mercia e Isla	(y) X indust l; nov	rial		
EEINSTR	5.2	Agriculture Commercia Educatione Entertainm OWNER OF OWNERS F STREET A CITY OR T LOCATION COURTHON STREET A CITY OR T APPROXIN REPRESEN	PROPERT PROPERT PROPERT AME: City of Dorrance OWN: Provider ND NUMBER Dorrance OWN: Provider ND NUMBER Dorrance OWN: Provider ATE ACREA	Governme Industria Military Museum TY Provi e and CDESCI IL de and T CE AGE OF N NEXIST.	ent	Par Pri Rej Sci ton S ton S	vate Ri ligious entific Stree	ts ts	STA STA STA STA	Othe For Com	r (speck merly mercia e Isla	(y) X indust l; nov	rial		
EEINSTR	5.2	Agriculture Commercia Educatione Entertainm OWNER OF OWNERS F STREET A CITY OR T LOCATION COURTHON STREET A CITY OR T APPROXIN REPRESEN	PROPERT AME: City of Dorrance OWN: Providen NOF LEGA Dorrance OWN: Providen NOF LEGA Dorrance OWN: Providen ADD NUMBER Dorrance OWN: Providen NOT ACREA VIATION IN SURVEY: Not SO T	Governme Industria Military Museum TY Provi e and CDESCI IL de and T CE AGE OF N NEXIST.	ent	Par Pri Rej Sci ton S ton S	vate Ri ligious entific Stree Stree	ts ts 79 cm	STA STA STA STA 1 1 1 1 1 1 1 1 1 1	Othe Eor com	r (speck merly mercia e Isla e Isla	(y) X indust l; nov nd	rial unu		
EEINSTR	5.2	Agriculture Commercia Educatione Entertainm OWNER OF OWNERS N STREET A CITY OR T LOCATION COURTHOU STREET A CITY OR T APPROXIN REPRESEN TITLE OF	PROPERT AME: City of Dorrance OWN: Providen NOF LEGA Dorrance OWN: Providen NOF LEGA Dorrance OWN: Providen ADD NUMBER Dorrance OWN: Providen NOT ACREA VIATION IN SURVEY: Not SO T	Governme Industria Military Museum TY Provi e and nce CDESCI TRY OF D 11 d and T AGE OF N NEXISTI	ent	Par Pri Rej Sci ton S ton S	vate Ri ligious entific Stree Stree	ts ts	STA STA STA STA	Othe Eor com	r (speck merly mercia e Isla	(y) X indust l; nov nd	rial		
EEINSTR	5.2	Agriculture Commercia Educatione Entertainm OWNER OF OWNERS F OWNERS F STREET A CITY OR T LOCATION COURTHON STREET A CITY OR T APPROXIM REPRESEN DATE OF DATE OF	PROPERT AME: City of PROPERT AME: City of Dorrance OWN: Provider ND NUMBER Dorrance OWN: Provider ND NUMBER DOR ND NUMBER DOR DOR DOR DOR DOR DOR DOR DO	Governme Industria Military Museum TY Provi e and nce nce AGE OF N NEXISTI	ent	Par Pri Rej Sci ton S ton S	vate Ri ligious entific Stree Stree	ts ts 79 cm	STA STA STA STA 1 1 1 1 1 1 1 1 1 1	Othe Eor com	r (speck merly mercia e Isla e Isla	(y) X indust l; nov nd	rial unu		
EEINSTR	5.2	Agriculture Commercia Educatione Entertainm OWNER OF OWNERS F OWNERS F STREET A CITY OR T LOCATION COURTHON STREET A CITY OR T APPROXIM REPRESEN DATE OF DATE OF	PROPERT AME: City of PROPERT AME: City of Dorrance OWN: Provider ND NUMBER Dorrance OWN: Provider ATE ACREA ND NUMBER Dorrance OWN: Provider ATE ACREA NO NUMBER DORVEY: Not so r SURVEY: RY FOR SUR	Governme Industria Military Museum TY Provi e and nce nce AGE OF N NEXISTI	ent	Par Pri Rej Sci ton S ton S	vate Ri ligious entific Stree Stree	ts ts 79 cm	STA STA STA STA 1 1 1 1 1 1 1 1 1 1	Othe Eor com	r (speck merly mercia e Isla e Isla	(y) X indust l; nov nd	rial unu		
EEINSTR	5.2	Agriculture Commercia Educatione Entertainm OWNER OF OWNERS F OWNERS F STREET A CITY OR T LOCATION COURTHON STREET A CITY OR T APPROXIM REPRESEN DATE OF DATE OF	PROPERT AME: City of PROPERT AME: City of Dorrance OWN: Provider NOF LEGA Dorrance OWN: Provider NO NUMBER NO NUMBER NO NUMBER	Governme Industria Military Museum TY Provi e and nce nce AGE OF N NEXISTI	ent	Par Pri Rej Sci ton S ton S	vate Ri ligious entific Stree Stree	ts ts 79 cm	STA STA STA STA 1 1 1 1 1 1 1 1 1 1		r (speck merly mercia e Isla e Isla	(y) X indust l; nov nd	rial unu		
EEINSTR	5.2	Agriculture Commercia Educatione Entertainm OWNER OF OWNERS F STREET A CITY OR T LOCATION COURTHOU STREET A CITY OR T APPROXIN REPRESEN TITLE OF DATE OF S DEPOSITO	PROPERT AME: City of PROPERT AME: City of Dorrance OWN: Provider NOF LEGA Dorrance OWN: Provider NO NUMBER NO NUMBER NO NUMBER	Governme Industria Military Museum TY Provi e and nce nce AGE OF N NEXISTI	ent	Par Pri Rej Sci ton S ton S	vate Ri ligious entific Stree Stree	ts ts 79 cm	State		r (speck merly mercia e Isla e Isla	(y) X indust l; nov nd	rial unu	and sed 38	
EEINSTR	5.2	Agriculture Commercia Educatione Entertainm OWNER OF OWNERS F STREET A CITY OR T LOCATION COURTHOU STREET A CITY OR T APPROXIN REPRESEN TITLE OF DATE OF S DEPOSITO	PROPERT AME: City of PROPERT AME: City of Dorrance OWN: Provider NOF LEGA Dorrance OWN: Provider NO NUMBER NO NUMBER NO NUMBER	Governme Industria Military Museum TY Provi e and nce nce AGE OF N NEXISTI	ent	Par Pri Rej Sci ton S ton S	vate Ri ligious entific Stree Stree	ts ts 79 cm	State		r (speck merly mercia e Isla e Isla	(y) X indust l; nov nd	rial unu	and sed 38	

PERIOD (Check One or M	ore as	Appropriato)			•				·
Pre-Columbian		16th Centur	Y 🗀		18+1	h Century		20th Century	
. 15th Century		17th Centur	Y 🗆	ĸ	· 19tl	h Contury	- XI		1 1
SPECIFIC DATES (If A	plicab	e and Known)	<u>.</u>			· · · ·			
AREAS OF SIGNIFICANC	E (Che	ck One or More as	Appro	priate,)		•		··.
Abor iginal		Education *			Politica	I [,]		Urban Planning	, iX
* Prehistoric		Engineering		. • *	Religion	/Phi ^{ll}		Other (Specify)	, L
Historic		Industry	ĽŽ :	·	losop	hy			
Agriculture		Invention		.*	Science			·	· ·
Art	Ľ X	Landscape			Sculptur	•		. ·	<u>`.</u>
Commerce		Architecture		·.	Social/H	luman-	•		
Communications		Literature		•	itaria	n			
Conservation	_	Military		• • •	Theater		<u> </u>		

STATEMENT OF SIGNIFICANCE (Include Personages, Dates, Events, Etc.)

U"C"T"T"O N S

പ

z

ш

S M These buildings are an intact grouping of XIX Century industrial architecture--functional, economical, interesting and vigorously handsome. They form a monument to Providence's and Rhode Island's early industrial inventiveness and development (the American Screw Company having been outstanding in inventiveness and success), so important in the history, prosperity and prominence of both city and state. Additionally, by their size and siting, they are an anchor or centre to an area of the city which badly needs a tangible, visible focal point more than it: does the characterless expanses resulting from overeager demolition and uninspired rebuilding.

This group of factory buildings, with its streets, alleys, open areas and pockets, sloping up from a still-flowing segment of the walled Blackstone Uanal, has become a familiar landmark to local persons and to those driving in from the north-west--a landmark which would be much missed if destroyed. It has a certain rugged picturesqueness, certain visual delights and surprises not unlike those of an Italian hill village--rather unexpected but evident.

Many other larger or smaller factory groups--an important phase of American architectural performance from the very beginning of the XIX Century--have not survived or else have been swallowed within vast and uninteresting XX Century structures. The Moshassuck Square buildings stand, still, together as a once begun and finally completed group telling an industrial, civic and architectural story precisely placed within the period 1810-1873, unrevised, unenlarged.

The past significance of these buildings is in their history and original use. Their present significance lies in their architectural and landmark qualities. Their future significance will be in their continued existence and re-use.

(See Continuation Sheet)

Form 10-300a (Dec. 1968)	UNITED STATES DEPARTMENT OF THE INTERIOR	STATE	
-	NATIONAL PARK SERVICE	Rhode Island	· .
•	NATIONAL REGISTER OF HISTORIC PLACES	COUNTY	
	INVENTORY - NOMINATION FORM	Providence	
		FOR NPS USE C	THR
	(Continuation Sheet)-2	ENTRY NUMBER	DATE
(Number all entrie			

8. Significance.

Plans have been put forward for their preservation, internal conversion and use. These buildings, as they stand, are suitable to a variety of present-day purnoses. They could house offices, studios, perhaps some retail shops and--not least--commodious and desirable dwelling units (cf. Boston's converted Atlantic Avenue wharf warehouses). Walkways for convenience and open areas for relaxation already exist; sufficient space for automobile parking already exists in adjacent, already-levelled areas.

It is much to be hoped that, when redevelopment of the Randall Square district is put in work, the Moshassuck Square--American Screw Company grouping will be retained as a very useful part and extraordinarily enhancing centre of the new community.

Plans to restore the Blackstone Canal from this section of Randall Square to its source near Market Square will also affect the restoration of the mill buildings. Restoration of a section of the Blackstone Canal in Lincoln is now under way.

7:	DESCRIPTION					
	CONDITION	Excellent 🗌	Good X Fair 🗆	(Check Deteriorate	, -	Unexposed 📋
	INTEGRITY	Altered	(Check One)	<u>כ</u>	(Chi Moved 📋	eck One) Original Site 🎽

DESCRIBE THE PRESENT AND ORIGINAL (IS known) PHYSICAL APPEARANCE

This is a complex of factory buildings of brick, timber and iron construction with stone and wood trim, dating mainly from c. 1840 to 1873. These factories were erected on land at the north end of Providence sloping upwards to the east from the Moshassuck River, which, at the time the earliest of them were built, formed a part of the Blackstone Canal system. The principal buildings are three or four storeys in height, mostly rectangular in form, with gable roofs and protruding stair towers, and generally with vast undivided loft space.

The first of these to be built was that of the Eagle Screw Company. a lengthy oblong with its long side fronting on Stevens Street. This is of three storeys topped by additional useable space under a full-length clerestorey or monitor astride the gable roof, giving the brick endgables a stepped effect. The façades are pierced by numerous regularlyspaced windows having the simplest of stone sills and lintels. A sizeable square entrance- and stair-tower projects from the centre of the north front, and was originally surmounted by a wooden belfry or cupola of modest but dignified Greek Revival design. At the west or gable end is another stair tower of smaller dimensions, with recessed brick panels giving it minimal but noticeable adornment on its outer face. This tower has lost its original low wooden parapet or capping but retains The original long building was given a gabled south wing its cornice. of three storeys -- making a T-shape -- with an additional stair tower, but this was apparently not adequate for very long. (Much later this addition itself was extended and given a mansard roof.) To the south-east of the c. 1840 structure another similar factory was built, probably within ten years of the first one; but this does not have a clerestorey or a belfry. (Samuel M. Green writes, 1966, in his American Art that ... Thomas A. Tefft may have the Eagle Screw Company. 1840 is too early a date for Tefft. It is possible that he worked on this second factory, however.) These oldest buildings remain intact in their fabric and handsome in their functional simplicity and severe dignity.

Further factory space became needed after 1860, when the Eagle Screw Company merged with another firm to form the American Screw Company, and a second phase and style of building took place. A large triangular mill or factory was built higher up the slope, east of the c. 1840 building and north of the second factory. Enlargements were also made to the previously existing buildings. All this work is thought to be by a prominent mid-century Providence architect, Alpheus Morse, and could be dated c. 1865-1870. Morse was the designer of 30, Benefit Street (1869), the home of William G. Angell, president of the American Screw Company for many years. Detail on his house is like that of the mill buildings. The additions to the mills consist of two- and threestorey runs and corner blocks topped by decked mansard roofs, high and

(See Continuation Sheet)

ш

m

z

 \sim

-4

Έ

C

 \cap

0

z

S

Form 10-3000 (Dec. 1968) UNITED STATES DEPARTMENT OF THE INTERIOR NATIONAL PARK SERVICE NATIONAL REGISTER OF HISTORIC PLACES INVENTORY - NOMINATION FORM (Continuation Sheet)-1 (Number all entries)

7. Description.

angular in profile. These mansards cap still-severe brick walls with plain window openings; but there are at the eaves wooden architrave bands surmounted by projecting wooden cornices carried on curving brackets; there are bold capping cornices also at the break of the mansards; and all of the dormers are pedimented or gabled, with overhanging eaves, some being bracketted as well.

In 1873 expansion was again necessary, and the so-called Bay State Mill, believed also to be by Morse, was built on the north side of Stevens Street. This is a long gabled structure like its facing neighbourgand is of four storeys and attic. There are the same numerous, regularly-spaced windows, though here with segmental brick arches instead of stone lintels. There is a projecting frontal stair tower as well. But at this point similarity ends, for in the 1873 building we have an "ornamental" factory and one which is meant to appear picturesque, however economically this is . achieved. It is achieved through the use of certain features and details from the north Italian architectural vocabulary which Morse and others (notably Tefft) had previously used on public, church and domestic buildings locally -- all of this adornment carried out in the manipulation of brickwork. The main portion of the factory and its tower have projecting cornices of brick courses supported on brick corbels or brackets closely spaced; the tower has a projecting brick "architrave" or wide belt at the eaves supported (visually, at least) by engaged brick posts on corbels; the sides of the tower are panelled, with brick fretwork at the tops of the panels. Round-headed windows are used in the tower, narrowed and paired in a Lombard Italianate manner at the fourth level. The tower, which is meant to soar above the main building like a campanile, has a very steep hipped roof originally topped by metal cresting, and eclectically displaying a metal bull's-eye dormer window of Louis XIII type in its front. At each end of the main building, in the gables, is a series of five round-headed windows, grouped, and growing smaller from centre to ends -- another borrowing from Italy.

Two of the three tall, tapering, square smokestacks of this factory group still stand--simply and monumentally handsome--though few of the steel and wooden bridges once connecting various buildings across lanes and alleys remain. There are some other minor brick buildings or extensions which have not been individually described.

The basic condition of all these buildings is good. Recently vacated, they have been slightly damaged in the vacating process and moderately vandalised since. However, most damage appears limited to broken window glass or sashes and smashed doors. Their rugged masonry is in good order, and where there is wood trim it seems to have survived quite sturdily. The buildings mainly require a housecleaning and the restoration of ordinary continuous maintenance in order to serve or house any new use or uses to which they may be converted. Form 10-300a (July 1969)

UNITED STATES DEPARTMENT OF THE INTERIOR NATIONAL PARK SERVICE

STATE

Providence

ENTRY NUMBER

FOR NPS USE ONL

DATE

Rhode Island COUNTY

NATIONAL REGISTER OF HISTORIC PLACES

INVENTORY - NOMINATION FORM

(Continuation Sheet) -3

(Number all entries) Name.

1.

Common: Moshassuck Square--Additions to Original Nomination And/or Historic: Stillman White Brass Foundry; Fletcher Manufacturing Company Office; 127 Charles Street Commercial Block; Hewes Street Additions to the Bay State Mill.

2. Location.

Street and Number: 1 Bark Street, 47 Charles Street, 127 Charles Street, Hewes Street City or Town: Providence

State: Rhode Island, 02904 Code: 44 County: Providence Code: 007

3. Classification.

Category: District; Ownership: Public; Status: Unoccupied; Acessible to the Public: Yes--Restricted; Present Use: Formerly industrial and commercial; now unoccupied

- Owner of Property: Same as on original nomination 4.
- 5. Location of Legal Description: Same as on original nomination
- 6. Representation in Existing Surveys: Same as on original nomination

7. Description.

Condition: Fair; Integrity: Unaltered; Original Site

This group of brick industrial and commercial buildings is all that now remains of a once-large industrial district surrounding the Moshassuck Square-American Screw Company mills. Some of the American Screw Company structures were entered on the National Register in September, 1970, as part of a large urban renewal project comprising rehabilitation of the mill buildings along the Blackstone Canal as a center for a complex of new housing. All but two of the structures originally entered were destroyed by fire on July 5, 1971. Even now the surviving buildings comprise one of Providence's most visible links with its industrial past. In an effort to help maintain the character of the original innovative plan, adjacent surviving buildings are now to be rehabilitated.

Earliest of the buildings now being nominated is the mill office and warehouse of the Fletcher Manufacturing Company (Building 1 on the accompanying map). Located on a narrow trapezoidal lot between Charles Street and the Moshassuck River, it is the only surviving element of an extensive textile mill complex operated by this firm. The company, founded in 1793, moved to this area in the 1840's, incorporated in 1865 and, in 1869, erected a tall, mansarded, three-story brick office and warehouse. This

(See Continuation Sheet 4.)

UNITED STATES DEPARTMENT OF THE INTERIOR NATIONAL PARK SERVICE	Rhode Island	· ·
NATIONAL REGISTER OF HISTORIC PLACES	COUNTY Providence	
INVENIORI - NUMINATION FORM	FOR NPS USE ON	LY
(Continuation Sheet)-)4	ENTRY NUMBER	DATE
	NATIONAL PARK SERVICE NATIONAL REGISTER OF HISTORIC PLACES INVENTORY - NOMINATION FORM	NATIONAL PARK SERVICE NATIONAL REGISTER OF HISTORIC PLACES INVENTORY - NOMINATION FORM FOR NPS USE ON ENTRY - NUMBER

7. Description.

severe, yet imposing, structure was clearly a "show-piece," surrounded as it was by the plain, squat mill buildings which up to then typified the Fletcher.complex. Its crisp brickwork is relieved by regularly-spaced segmental-arched windows ornamented with brownstone and brick projected caps and sills. A handsome paneled brick frieze runs beneath the moulded wood cornice. The mansard is robustly ornamented with bracketed dormers, patterned slate-work and moulded deck capping. In the attic story of the Charles Street side is a freight door with hoist. The company flagstaff, that once-ubiquitous adjunct to any XIX-century factory complex, rises above a chimney on the narrow north façade. The mill office entrance, at 17 Charles Street, is set in a wood-paneled recess. Above it on a brownstone cartouche is, proudly displayed the name of the firm in bold, projected lettering. A similar plaque on the north façade bears the date of construction--1869. A lower, more modest, three-story brick warehouse abuts the south end of the office. Visually and functionally, it complements the main building.

On the opposite embankment of the Moshassuck River from the Fletcher Manufacturing Company office stands the Stillman White Brass Foundry (Building 2). Separating, yet relating, the two is the Mill Street Bridge. Together, these formidable buildings suggest by their bulk and position a northern gateway into downtown Providence. Passing between them, one senses that he is leaving the outskirts and coming into the city itself.

The foundry occupies a constricted site bounded by Bark Street, the Moshassuck River and the Mill Street Bridge. Stillman White, who became a prominent Providence civic leader, began business here in 1856. The firm continued at this location through 1949. Construction and detail of the extant building, however, suggest that its three sections date in the late XIX and early XX centuries. (External evidence, e. g. the Providence atlases of 1875-1918, supports this assertion.) Though the roof profile varies from section to section, the coherent overall appearance of the building is due to its uniform brickwork, window openings and corbeled cornice. Lintels and sills are cast concrete throughout the building, save in some portions of the middle section where stone may be found. The twostory middle and south sections contained office, storage and work spaces. The north section was the foundry-room proper. It is identified by its tapering square chimney and four large wind-adjustable sheet-metal vents mounted on the roof. Though the interiors are hadly damaged, they retain a series of overhead I-beam tracks used to transport castings to the Bark Street and Mill Street entrances. This straightforward working building is an effective contrast to the ornamented office across the bridge.

North of the bridge, at 127 Charles Street (Building 3) is a threestory brick commercial building. Erected c. 1900, it was designed to have stores on the ground floor and apartments above. Sandwiched between the Moshassuck River and Charles Street, it was originally flanked by numerous and the second second 11

(See Continuation Sheet 5.)

Form 10-300a (July 1969)	UNITED STATES DEPARTMENT OF THE INTERIOR NATIONAL PARK SERVICE	Rhode Island	
,		COUNTY Providence	
	INVENTORI - NOMINATION FORM	FOR NPS USE ON	LY
	(Continuation Sheet)-5	ENTRY NUMBER	DATE
(Number all entri-	ee)	<u> </u>	

7. Description.

structures serving similar ends. Now it stands alone. The Charles Street façade presents two plate-glass store windows on either side of a narrow doorway. The second and third stories have regularly-spaced blind-segmental-arched windows. Finishing the flat roof-line of this modest building is a broad brick band decorated with corbeled string courses and capped with a moulded iron gutter. The side walls of the structure, not intended to be viewed from the street, have irregular fenestration and a stepped roof-line. A two-story wooden back porch projects from east side of the building at second- and third-floor levels. Supported on three massive diagonal braces, this wide porch has square posts with moulded caps and a characteristically simple balustrade with closely-spaced square balusters. The posts on the third-floor level support a sham arcade surmounted by a minimal entablature. This porch-loggia provided tenants of 127 Charles Street with a relatively pleasant open living space, overlooking the canal, markedly contrasting with their cramped indoor quarters.

Northeast of 127 Charles Street stands a large brick industrial building put up in two stages on a roughly triangular lot bounded by North Main Street, Hewes Street, and what was the upper end of Stevens Street. Erected as an addition to the Bay State Mill by the American Screw Company, the first section was completed c. 1882 (Building 6). This three-story brick block has a broad pitched roof and fine corbeled cornice. Its onceregular fenestration and wagon entrance on Stevens Street, illustrated in old wood-engraved views of the American Screw Company complex, are now masked or altered. Cable catwalks which formerly connected the 1882 building with the Bay State Mill have been demolished. Fine proportions and appropriate detailing make this building a worthy reminder of the area s industrial past.

An addition which appears on the insurance maps of 1918 (Building 7) runs north of the 1882 building on Hewes Street and curves around the original building and down its North Main Street side. Its later date is evidenced by the simpler cornice and near-flat roof. The northern end of this XX-century addition forms an impressive arc at the intersection of Hewes and North Main Streets. It is a landmark visible for some distance down North Main Street.

The condition of these buildings is varied: The Fletcher Manufacturing Company's mill office is occupied and in excellent condition. The additions to the Bay State Mill and 127 Charles Street are awaiting redevelopment and are unoccupied; though somewhat vandalized, their condition remains good. The Stillman White Brass Foundry, however, has been gutted by fire; the north wall and several window frames are missing.

(See Continuation Sheet 6.)

Form 10-300a (July 1969)

UNITED STATES DEPARTMENT OF THE INTERIOR NATIONAL PARK SERVICE

STATE

Providence

ENTRY NUMBER

FOR NPS USE ONLY

DATE

GPO 921-724

Rhode Island

NATIONAL REGISTER OF HISTORIC PLACES

INVENTORY - NOMINATION FORM

(Continuation Sheet)-6

(Number all entries)

8. Significance.

Because of restrictions imposed on the extent of the first Moshassuck Square nomination by an already-initiated urban renewal program, the buildings described on these Continuation Sheets 3-8 were not included at that time. Present renewal plans, however, make it possible to safeguard the remaining structures in the area, and they all merit preservation. These buildings, together with the shells of the burned-out American Screw Company mills, are the survivors or the formerly-vast Randall Square industrial district. They stand as a symbol of the diversity and vitality of Providence's industrial heritage.

Historically, the buildings provide an essential physical bond between the present and the origins of Providence's industrial prosperity. The first gristmill in the town of Providence was erected by John Smith in 1616, just north of the Stillman White Brass Foundry. East of the foundry site, Providence's first tannery was established in 1655. By the XIX century the Moshassuck River had become a part of the Blackstone Canal system, and numerous mills, factories and foundries had located in what became known as the Randall Square district. The commercial establishments along Charles Street served these firms and their employees. The Fletcher Manufacturing Company mill office, the Stillman White Brass Foundry, 127 Charles Street and the extant portions of the Bay State Mill complex all have a part in that history.

Rebuilding on cleared portions of the Randall Square area has already begun and makes the importance of retaining these surviving buildings as focal points in the proposed redevelopment fully evident. The sense of "oresence" they lend to the area is remarkable--most tellingly in the visual relationship resulting from the position of the Fletcher office in relation to the White foundry. In their relationship to the Blackstone Canal, which it is hoped will be developed as a linear park amenity extending beyond the bounds of the Moshassuck Square project, the buildings now additionally proposed for nomination reinforce the visual and historical import of the area. Their inclusion in redevelopment plans for this area is, therefore, intended to add these just-mentioned visual and historical dimensions to the new complex.

9. Major Bibliographical References.

Hall, Joseph D., Jr., ed.: Biographical History of the Manufactures and Business Men of Rhode Island ... (Providence, Rhode Island, 1901), pp. 38, 54, 119.

The Providence Directory, and Rhode Island Business Directory, for the years 1856-1950.

The Providence House Directory, for the years 1895-1905.

(See Continuation Sheet 7.) Cady, John Hutchins: The Civic and Architectural Development of Providence, 1636-1950 (Providence, 1957), p. 7, 171.

-		D STATES DEPA NATIONAL	PARK SERVIC	E	3,	ATE Rhode	Island	
• .	NATIONA	L REGISTE	R OF HIST	ORICPLACE	s co	UNTY	·	
		INVENTORY				Provide	ence	
		·					NPS USE ON	LY
		(Continu	ation Sheet)-	-7		ENTRYN	UMBER	DATI
(Number all entr								
10. Geogr	raphical Da	ata.						
(Revised the Prop		e and Long	Ltude Coor	dinates De	fining	g a Recta	angle Loo	cating
-	· · ·	Latitude			-			
Corner	Degrees	Minutes	Seconds	Dea		Longitude Minutes		
NW	41	50	14,21	-	71	24	44.86	
NE	41	50	12.34		71.	24	35.02	
SE	41	49	52.85		71	24	40.38	
ŚW	41	49	51.34		71	24	50.26	
		ge of Nomin	:		•		JVerO	
whht over	NON NOT GOF	20 OT MONTE	aver inop	~10y+ 10				•
11. Form	Prepared t	vr	1					
IOIM	opurou u		-			· ·		
David Ch	ase, Consu	ltant			·			· · · ·
			ervation	Commission		May 2	1972	· · .
		52 Power S			,		• y -12714	÷ .
		Island, 02		. ,		Code:	hh an	
		,≕o⊥uniuj ∪c		او د		- OUTA!	44 92	
12. State	Liaison C	Officer Cer	tificatio	n: Same as	s on c	riginal	nominati	on.**
• •			1	···· _···· .		T TETINT		.•
		-	:				• •	
				, 		-		, ,
					<u> </u>	-		
			HASSUCK S					
		Between	Stevens a	nd Hewes St	reets			
		Between to the n	Stevens a orth and :	nd Hewes St Smith Stree	et to			
		Between to the n the sout	Stevens a orth and ; h; betwee	nd Hewes St Smith Stree n North Mai	et to .n Str	eet		
		Between to the n the sout	Stevens a orth and ; h; betwee	nd Hewes St Smith Stree	et to .n Str	eet		
		Between to the n the sout to the e	Stevens a orth and ; h; betwee ast and C the we	nd Hewes St Smith Stree n North Mai harles Stre st,	et to n Str et to	eet		
		Between to the n the sout to the e	Stevens a orth and ; h; betwee ast and C the we	nd Hewes St Smith Stree n North Mai harles Stre	et to n Str et to	eet		
		Between to the n the sout to the e Pro	Stevens a orth and (h; betwee ast and () the we vidence,)	nd Hewes St Smith Stree n North Mai harles Stre st, Rhode Islan	et to n Str et to	eet		
		Between to the n the sout to the e Pro INVENT	Stevens a orth and (h; betwee ast and C the we vidence, 1 ORY OF BU	nd Hewes St Smith Stree n North Mai harles Stre st, Rhode Islan ILDINGS.	et to In Str et to ed.	eet		
		Between to the n the sout to the e Pro INVENT (Revised	Stevens a orth and (h; betwee ast and C the we vidence, 1 ORY OF BU as of Ma	nd Hewes St Smith Stree n North Mai harles Stre st, Rhode Islan ILDINGS. y, 1972, to	et to In Str et to ed.	reet		
		Between to the n the sout to the e Pro INVENT (Revised structure	Stevens a orth and (h; betwee ast and C the we vidence, 1 ORY OF BU as of Ma es destro	nd Hewes St Smith Stree n North Mai harles Stre st, Rhode Islan ILDINGS. y, 1972, to yed since 1	et to n Str et to ed. excl 970 a	reet. ude nd		
		Between to the n the sout to the e Pro INVENT (Revised structure to inclue	Stevens a orth and (h; betwee ast and C the we vidence, f ORY OF BU as of May es destroy de four bu	nd Hewes St Smith Stree n North Mai harles Stre st, Rhode Islan ILDINGS. y, 1972, to yed since 1 uildings no	et to in Str et to et to excl 970 a w add	ude nd ed 4	ſwe	
		Between to the n the sout to the e Pro INVENT (Revised structury to include to the o	Stevens a orth and (h; betwee ast and C the we vidence, 1 ORY OF BU as of Ma es destro de four bu riginal no	nd Hewes St Smith Stree n North Mai harles Stre st, Rhode Islan ILDINGS. y, 1972, to yed since 1 uildings no omination t	et to n Str eet to d. excl 970 a w add o the	ude nd ed \angle	Jue	
		Between to the n the sout to the e Pro INVENT (Revised structure to inclue to the o National	Stevens a orth and (h; betwee ast and C the we vidence, 1 ORY OF BU as of Ma es destro de four bu riginal no Register.	nd Hewes St Smith Stree n North Mai harles Stre st, Rhode Islan ILDINGS. y, 1972, to yed since 1 uildings no omination t Building	et to n Str eet to d. 970 a w add o the s are	ude nd ed	Jue	
		Between to the n the sout to the e Pro INVENT (Revised structure to inclue to the o National numbered	Stevens a orth and s h; betwee ast and C the we vidence, b ORY OF BU as of Ma es destroy de four bu riginal no Register, below in	nd Hewes St Smith Stree n North Mai harles Stre st, Rhode Islan ILDINGS. y, 1972, to yed since 1 uildings no pmination t Building accordance	et to n Str eet to d. 970 a w add o the s are with	ude nd ed \leftarrow	Jwe	
		Between to the n the sout to the e Pro INVENT (Revised structure to inclue to the o National numbered	Stevens a orth and s h; betwee ast and C the we vidence, b ORY OF BU as of Ma es destroy de four bu riginal no Register, below in	nd Hewes St Smith Stree n North Mai harles Stre st, Rhode Islan ILDINGS. y, 1972, to yed since 1 uildings no omination t Building	et to n Str eet to d. 970 a w add o the s are with	ude nd ed \leftarrow	ſwe	
		Between to the n the sout to the e Pro INVENT (Revised structure to inclue to the o National numbered sketch-ma	Stevens a orth and s h; betwee ast and C the we vidence, h ORY OF BU as of Ma es destroy de four bu riginal no Register, below in ap of the	nd Hewes St Smith Stree n North Mai harles Stre st, Rhode Islan ILDINGS. y, 1972, to yed since 1 uildings no pmination t Building accordance révised di	et to n Str eet to d. 970 a w add o the s are with stric	ude nd ed \leftarrow the t.)	ſwe	
1. Flet	tcher Manuf	Between to the n the sout to the e Pro INVENT (Revised structure to inclue to the o National numbered sketch-ma	Stevens a orth and (h; betwee ast and C the we vidence, ORY OF BU as of Ma es destroy de four bu riginal no Register, below in ap of the Company Of	nd Hewes St Smith Stree n North Mai harles Stre st, Rhode Islan ILDINGS. y, 1972, to yed since 1 uildings no pmination t Building accordance revised di	et to n Str eet to d. 970 a w add o the s are with stric	ude nd ed \leftarrow the t.)	J we	
Brit	sk ollice a	Between to the n the sout to the e Pro INVENT (Revised structure to inclue to the o National numbered sketch-ma facturing (and warehou	Stevens a orth and (h; betwee ast and C the we vidence, ORY OF BU as of Ma es destroy de four bu riginal no Register. below in ap of: the Company Of use buildi	nd Hewes St Smith Stree n North Mai harles Stre st, Rhode Islan ILDINGS. y, 1972, to yed since 1 uildings no pmination t Building accordance révised di	et to n Str eet to d. 970 a w add o the s are with stric	ude nd ed \leftarrow the t.)	J <i>wl</i> , 1869.	
Brit	sk ollice a	Between to the n the sout to the e Pro INVENT (Revised structure to inclue to the o National numbered sketch-ma	Stevens a orth and (h; betwee ast and C the we vidence, ORY OF BU as of Ma es destroy de four bu riginal no Register. below in ap of: the Company Of use buildi	nd Hewes St Smith Stree n North Mai harles Stre st, Rhode Islan ILDINGS. y, 1972, to yed since 1 uildings no pmination t Building accordance révised di	et to n Str eet to d. 970 a w add o the s are with stric	ude nd ed \leftarrow the t.)	J <i>wl</i> , 1869. ying a	
Brit	sk ollice a	Between to the n the sout to the e Pro INVENT (Revised structure to inclue to the o National numbered sketch-ma facturing (and warehou	Stevens a orth and (h; betwee ast and C the we vidence, ORY OF BU as of Ma es destroy de four bu riginal no Register. below in ap of: the Company Of use buildi	nd Hewes St Smith Stree n North Mai harles Stre st, Rhode Islan ILDINGS. y, 1972, to yed since 1 uildings no pmination t Building accordance revised di Sfice, h7 C ing of three)	et to n Str eet to d. 970 a w add o the s are with stric harles e sto	ude nd ed the t.) s Street, ries carr	rying a	
Brit	sk ollice a	Between to the n the sout to the e Pro INVENT (Revised structure to inclue to the o National numbered sketch-ma facturing (and warehou	Stevens a orth and (h; betwee ast and C the we vidence, ORY OF BU as of Ma es destroy de four bu riginal no Register. below in ap of: the Company Of use buildi	nd Hewes St Smith Stree n North Mai harles Stre st, Rhode Islan ILDINGS. y, 1972, to yed since 1 uildings no pmination t Building accordance revised di Sfice, h7 C ing of three)	et to n Str eet to d. 970 a w add o the s are with stric harles e sto	ude nd ed \leftarrow the t.)	rying a	8.)
Brit	sk ollice a	Between to the n the sout to the e Pro INVENT (Revised structure to inclue to the o National numbered sketch-ma facturing (and warehou	Stevens a orth and (h; betwee ast and C the we vidence, ORY OF BU as of Ma es destroy de four bu riginal no Register. below in ap of: the Company Of use buildi	nd Hewes St Smith Stree n North Mai harles Stre st, Rhode Islan ILDINGS. y, 1972, to yed since 1 uildings no pmination t Building accordance revised di Sfice, h7 C ing of three)	et to n Str eet to d. 970 a w add o the s are with stric harles e sto	ude nd ed the t.) s Street, ries carr	rying a	8.)
Brit	sk ollice a	Between to the n the sout to the e Pro INVENT (Revised structure to inclue to the o National numbered sketch-ma facturing (and warehou	Stevens a orth and (h; betwee ast and C the we vidence, ORY OF BU as of Ma es destroy de four bu riginal no Register. below in ap of: the Company Of use buildi	nd Hewes St Smith Stree n North Mai harles Stre st, Rhode Islan ILDINGS. y, 1972, to yed since 1 uildings no pmination t Building accordance revised di Sfice, h7 C ing of three)	et to n Str eet to d. 970 a w add o the s are with stric harles e sto	ude nd ed the t.) s Street, ries carr	rying a	8.)
mans	sk ollice a sard. (See	Between to the n the sout to the e Pro INVENT (Revised structure to inclue to the o National numbered sketch-ma facturing (and warehou	Stevens a orth and s h; betwee ast and C the we vidence, orr OF BU as of Ma es destroy de four bu riginal no Register. below in ap of the Company Of use buildi on above.	nd Hewes St Smith Stree n North Mai harles Stre st, Rhode Islan ILDINGS. y, 1972, to yed since 1 uildings no omination t Buildings no omination t Building accordance revised di fice, h7 C ng of three) (Se	et to n Str eet to d. 970 a w add o the s are with stric harles e sto	ude nd ed the t.) s Street, ries carr	rying a	8.)

. در ا

÷

۰.

ĩ

٦

••

Form	10-300a
Gulv	1969)

UNITED STATES DEPARTMENT OF THE INTERIOR NATIONAL PARK SERVICE

STATE

Rhode	Island
COUNTY	

NATIONAL REGISTER OF HISTORIC PLACES

INVENTORY - NOMINATION FORM

(Continuation Sheet)–g

Providence	
FOR NPS USE ONLY	
ENTRY NUMBER	DATE

(Number all entries)

Moshassuck Square. Inventory of Buildings.

- 2. Stillman White Brass Foundry, 1 Bark Street, 1856 ff. Gable-roofed brick structure with tall chimney. (See description above.)
- 3. 127 Charles Street Commercial Block, c. 1900. Simple brick storeand apartment-building of three stories with wooden porch-galleries across the back elevation. (See description above.)
- 4. Remaining portion of a southerly extension, of brick, of the second--1850's--factory of the Eagle Screw Company, which was gutted by fire in July, 1971, and subsequently razed. (See original nomination.)

5. Shell (roofless) of the original factory building, c. 1840, of the Eagle Screw Company. This was completely burned-out in the fire of July, 1971, but the brick carcass stands firmly, however, and will be re-used. (See original nomination.)

6.-7. Hewes Street Additions to the Bay State Mill (the latter now demolished: see original nomination), c. 1882 ff. Two-story range of brick annex buildings whose considered simplicity achieves distinction. (See description above.)

STATE LIAISON OFFICER CERTIFICATION

As the designated State Liaison Officer for the National Historic Preservation Act of 1966 (Public Law 89-665), I hereby nominate this property for inclusion in the National Register and certify that it has been evaluated according to the criteria and procedures set forth by the National Park Service. The recommended level of significance of this nomination is: State.

Name

Title

Date

APPENDIX B.

AMENDED BOUNDARY OF THE MOSHASSUCK SQUARE HISTORIC DISTRICT

The boundary of the Moshassuck Square Historic District follows the center of Charles Street south from the intersection of Charles Street and Stevens Street to the intersection of Charles Street and Smith Street; then east along the center of Smith Street to North Main Street; then north along the center of North Main Street to Hewes Street; then southwest along the center of Hewes Street to Stevens Street; then west along the center of Stevens Street to Charles

Street.

										(N-	- V1-	10661	
Gree	en, Sam	uel M.	<u>An</u>	erican	Art.	<u>, A H</u>	is	storical	L Surv	ey (New	lork,	1900) 1900 (•
Gree	ene, We	lcome	Arnc	ld: <u>Tr</u>	e Pro	oviden	IC E	e Planta	ations	10r 1W	o Huna	reu an	<u>a</u> .
		Years								. 7		Desceri	
Cady	, John	Hutch	ins:	The C	ivic	and A	re	chitectu	$\frac{1}{121}$	evelop	lent oi	Provi	
m	dence,	, <u>16</u> 36	1950	(Prov)	ridenc	зе, ⊥> №о	10' 2	7), p. , Nove	amber	19. 191	5. Sec	tion 5	
<u>i ne</u>	Provid	lence o	ouri) T • :	, no.		,		_/ , _/-	,,		
													· · ·
						•							•
GEOG	RAPHICA	L DATA				Derezenteri	20		erros e	840 Y 490	6. TA GARAN	Alta a	nn saidhert e
	LATITUDE	E AND LON	IGITU				0			AND LONG			
DEFIN	ING A RE	CTANGLE	LOC	ATING TH	E PROP	ERTY	R			LESS THA	N ONE AC	RE	
CORNER	· · · · · · · · · · · · · · · · · · ·	ATITUDE			NGITUD				ATITUDE			ONGITUD	
N FLM	Degrees N	Ainutes Sec +	onds =	Degrees i o	Minutes : +	Seconds #		Degrees	Minutes]191	Seconds 28 ° N	Degrees 710	2h	Li2" M
N₩ NE	•	•	-	` o	· ,					40 1	1-		
SE	•	,		•	•				+	· ·			•
S₩	\$	•	•	•	••	•						• •	<u>.</u>
	L STATES	AND COU	NTIE	FOR PRO	DPERTI	i		COUNTY	TE OR C	OUNTY BO	DUNDARIE	5	CODE
STATE:		:				CODE	-	COONTY	•				
STATE:				· · · · ·		CODE		COUNTY					CODE
								• .				•	
STATE:						CODE		COUNTY:					CODE
							_	COUNTY	<u></u>				CODE
STATE:						CODE	-	COUNTY:					CODE
EORM	PREPAR	REDBY				1							1
NAME A	ND TITLE	: .									· .		
Ri	chard .	B. Harr	nng	ton, C	onsul	tant	•						
							_						· .
ORGANI		land Hi	sto	rical	Prese	rvati	òn	Commis	sion	;	Jun	ne 18,	1970
organi Rh street	ode Is	BER:					on	Commis	sion	;	i	né 18,	1970
organi Rh street	ode Is	BER:					òn	Commis	sion	;	i	né 18,	1970
ORGANI Rh STREET St	and NUM	use, 90						STATE		;	Jur	né 18,	CODE
ORGANI Rh STREET St CITY OF Pr	ate Ho	use, 90), S	mith S	treet	•		state Rhod	e Isl	and, 02	Jur. 903		соре 38
ORGANI Rh STREET St CITY OF Pr	ate Ho	use, 90), S	mith S	treet	•		state Rhod	e Isl	and, 02	Jur. 903		соре 38
ORGANI Rh STREET St CITY OR Pr STAT	ode Is AND NUM ate Ho Town: roviden E LIAISO	use, 90 ce NOFFICE), S R C	mith S ERTIFIC	treet	,		state Rhod	e Isl	_	Jur. 903		соре 38
ORGANI Rh STREET St CITY OR Pr STAT As th	ode Is <u>AND NUM</u> <u>ate Ho</u> <u>town</u> <u>town</u> <u>town</u> <u>town</u> <u>town</u> <u>town</u> <u>town</u> <u>town</u> <u>town</u> <u>town</u> <u>town</u> <u>town</u> <u>town</u> <u>town</u> <u>town</u> <u>town</u> <u>town</u> <u>town</u> <u>town</u> <u>town</u> <u>town</u> <u>town</u> <u>town</u> <u>town</u> <u>town</u> <u>town</u> <u>town</u> <u>town</u> <u>town</u> <u>town</u> <u>town</u> <u>town</u> <u>town</u> <u>town</u> <u>town</u> <u>town</u> <u>town</u> <u>town</u> <u>town</u> <u>town</u> <u>town</u> <u>town</u> <u>town</u> <u>town</u> <u>town</u> <u>town</u> <u>town</u> <u>town</u> <u>town</u> <u>town</u> <u>town</u> <u>town</u> <u>town</u> <u>town</u> <u>town</u> <u>town</u> <u>town</u> <u>town</u> <u>town</u> <u>town</u> <u>town</u> <u>town</u> <u>town</u> <u>town</u> <u>town</u> <u>town</u> <u>town</u> <u>town</u> <u>town</u> <u>town</u> <u>town</u> <u>town</u> <u>town</u> <u>town</u> <u>town</u> <u>town</u> <u>town</u> <u>town</u> <u>town</u> <u>town</u> <u>town</u> <u>town</u> <u>town</u> <u>town</u> <u>town</u> <u>town</u> <u>town</u> <u>town</u> <u>town</u> <u>town</u> <u>town</u> <u>town</u> <u>town</u> <u>town</u> <u>town</u> <u>town</u> <u>town</u> <u>town</u> <u>town</u> <u>town</u> <u>town</u> <u>town</u> <u>town</u> <u>town</u> <u>town</u> <u>town</u> <u>town</u> <u>town</u> <u>town</u> <u>town</u> <u>town</u> <u>town</u> <u>town</u> <u>town</u> <u>town</u> <u>town</u> <u>town</u> <u>town</u> <u>town</u> <u>town</u> <u>town</u> <u>town</u> <u>town</u> <u>town</u> <u>town</u> <u>town</u> <u>town</u> <u>town</u> <u>town</u> <u>town</u> <u>town</u> <u>town</u> <u>town</u> <u>town</u> <u>town</u> <u>town</u> <u>town</u> <u>town</u> <u>town</u> <u>town</u> <u>town</u> <u>town</u> <u>town</u> <u>town</u> <u>town</u> <u>town</u> <u>town</u> <u>town</u> <u>town</u> <u>town</u> <u>town</u> <u>town</u> <u>town</u> <u>town</u> <u>town</u> <u>town</u> <u>town</u> <u>town</u> <u>town</u> <u>town</u> <u>town</u> <u>town</u> <u>town</u> <u>town</u> <u>town</u> <u>town</u> <u>town</u> <u>town</u> <u>town</u> <u>town</u> <u>town</u> <u>town</u> <u>town</u> <u>town</u> <u>town</u> <u>town</u> <u>town</u> <u>town</u> <u>town</u> <u>town</u> <u>town</u> <u>town</u> <u>town</u> <u>town</u> <u>town</u> <u>town</u> <u>town</u> <u>town</u> <u>town</u> <u>town</u> <u>town</u> <u>town</u> <u>town</u> <u>town</u> <u>town</u> <u>town</u> <u>town</u> <u>town</u> <u>town</u> <u>town</u> <u>town</u> <u>town</u> <u>town</u> <u>town</u> <u>town</u> <u>town</u> <u>town</u> <u>town</u> <u>town</u> <u>town</u> <u>town</u> <u>town</u> <u>town</u> <u>town</u> <u>town</u> <u>town</u> <u>town</u> <u>town</u> <u>town</u> <u>town</u> <u>town</u> <u>town</u> <u>town</u> <u>town</u> <u>town</u> <u>town</u> <u>town</u> <u>town</u> <u>town</u> <u>town</u> <u>town</u> <u>town</u> <u>town</u> <u>town</u> <u>town</u> <u>town</u> <u>town</u> <u>town</u> <u>town</u> <u>town</u> <u>town</u> <u>town</u> <u>town</u> <u>town</u> <u>town</u> <u>town</u> <u>town</u> <u>town</u> <u>town</u> <u>town</u> <u>town</u> <u>town</u> <u></u>	use, 90 ce N OFFICE), S R C Liais	mith S ERTIFIC on Office	treet AllON 	e Na-		STATE Rhod N	e Isl: ationa	_	Jur 903 ER VERIG	FICATIO	соре 38 N
ORGANI Rh STREET St CITY OF PT STAT As th tional	ode Is. AND NUM ate Ho a Town: Poviden E LIAISO e designa I Historic	ted State Preservat), S R C Liais	mith S ERTIFIC on Office act of 196	ATION or for the 6 (Publ	e Na- lic Law		I hereby	e Isl: ationa	L REGIST	Jur 903 ER VERIG	FICATIO	соре 38 N
Rh STREET St CITY OF Pr STAT As th tional 89-66	ode Is. AND NUM ate Ho Town: Poviden E LIAISO e designa I Historic 5), I here	use, 90 ce N OFFICE), S RC Liais tion A te thi	mith S ERTIFIC on Office Act of 196 s propert	treet AllON or for the 6 (Publ y for in	e Na- ic Law clusion		I hereby	e Isl: ationa	L REGIST	Jur 903 ER VERIG	FICATIO	соре 38 N
Rh STREET St CITY OF STAT STAT As th tional 89-66 in the evalu	ode Is. AND NUM ate Ho TOWN: COVIDEN E LIAISO e designa I Historic 5), I here National ated acco	ted State Preservat Register Register	Liais tion A te thi and c	mith S ERTIFIC on Office Act of 196 s propert certify that teria and	ATION ATION or for the 6 (Publ y for in- at it has proced	e Na- lic Law clusion s been ures set	-	I hereby	e Isl: ationa	L REGIST	Jur 903 ER VERIG	FICATIO	соре 38 N
Rh STREET St CITY OR PT STAT As th tional 89-66 in the evalu forth	e designa Historic 5), I here National e National ated acco by the Na	ted State Preservat by nomina t Register ording to th tional Par	Liais tion A te thi and c he cri rk Ser	mith S ERTIFIC on Office act of 196 s propert certify that teria and vice. Th	ATION ATION or for the 6 (Publ y for ine at it has procedule recom	e Na- lic Law clusion s been ures set	-	STATE Rhod N I hereby Nationa	e Isl: ATIONA certify f I Registe	L REGIST	Jur 903 ER VERII	ICATIO	In the
ORGANI Rh STREET St CITY OF PT STAT As th tional 89-66 in the evalu forth level	ode Is: AND NUM ate Ho TOWN: POVICENT E LIAISO e designa I Historic 5), I here e National ated acco by the Na of signifi	ted State Preservat NOFFICE Preservat by nomina Register ording to th tional Par icance of t	Liais tion A te thi and c he cri rk Ser this m	mith S ERTIFIC on Office act of 196 s propert certify that teria and vice. Th	A HON a HON ar for the for ine for ine at it has proced her recom- n is:	e Na- lic Law clusion s been ures set nmended	-	STATE Rhod N I hereby Nationa	e Isl: ATIONA certify f I Registe	LREGIST	Jur 903 ER VERII	ICATIO	In the
ORGANI Rh STREET St CITY OF PT STAT As th tional 89-66 in the evalu forth level	e designa Historic 5), I here National e National ated acco by the Na	ted State Preservat NOFFICE Preservat by nomina Register ording to th tional Par icance of t	Liais tion A te thi and c he cri rk Ser	mith S ERTIFIC on Office act of 196 s propert certify that teria and vice. Th	ATION ATION or for the 6 (Publ y for ine at it has procedule recom	e Na- lic Law clusion s been ures set nmended	-	STATE Rhod N I hereby Nationa	e Isl: ATIONA certify f I Registe	LREGIST	Jur 903 ER VERII	ICATIO	In the
ORGANI Rh STREET St CITY OF PT STAT As th tional 89-66 in the evalu forth level	ode Is: AND NUM ate Ho TOWN: POVICENT E LIAISO e designa I Historic 5), I here e National ated acco by the Na of signifi	ted State Preservat NOFFICE Preservat by nomina Register ording to th tional Par icance of t	Liais tion A te thi and c he cri rk Ser this m	mith S ERTIFIC on Office act of 196 s propert certify that teria and vice. Th	A HON a HON ar for the for ine for ine at it has proced her recom- n is:	e Na- lic Law clusion s been ures set nmended	-	STATE Rhod N I hereby Nationa	e Isl: ATIONA certify f I Registe	LREGIST	Jur 903 ER VERII	ICATIO	In the
ORGANI Rh STREET St CITY OF PT STAT As th tional 89-66 in the evalu forth level	ode Is. AND NUM ate Ho TOWN: COVIDEN E LIAISO e designa l Historic 5), I here e National ated acco by the Na of signifi National	ted State Preservat NOFFICE Preservat by nomina Register ording to th tional Particiance of the	Liais tion A te thi and c he cri rk Ser this m	mith S ERTIFIC on Office act of 196 s propert certify that teria and vice. Th	A HON a HON ar for the for ine for ine at it has proced her recom- n is:	e Na- lic Law clusion s been ures set nmended	-	I hereby Nationa	e Isl: ATIONA certify I Registe	LREGIST	Jur 903 ER VERII	ICATIO	In the
As th tional 89-66 in the level	ode Is. AND NUM ate Ho TOWN: COVIDEN E LIAISO e designa l Historic 5), I here e National ated acco by the Na of signifi National	ted State Preservat NOFFICE Preservat by nomina Register ording to th tional Particiance of the	Liais tion A te thi and c he cri rk Ser this m	mith S ERTIFIC on Office act of 196 s propert certify that teria and vice. Th	A HON a HON ar for the for ine for ine at it has proced her recom- n is:	e Na- lic Law clusion s been ures set nmended	-	I hereby Nationa Chief, C	e Isl: ATIONA certify I Registe	LREGIST	Jur 903 ER VERII	ICATIO	In the
As th tional 89-66 in the level	ode Is. AND NUM ate Ho TOWN: COVIDEN ELIAISO e designa l Historic 5), I here e National ated acco by the Na of signifi National	ted State Preservat NOFFICE Preservat by nomina Register ording to th tional Particiance of the	Liais tion A te thi and c he cri rk Ser this m	mith S ERTIFIC on Office act of 196 s propert certify that teria and vice. Th	A HON a HON ar for the for ine for ine at it has proced her recom- n is:	e Na- lic Law clusion s been ures set nmended	-	I hereby Nationa Chief, C	e Isl: ATIONA certify I Registe	LREGIST	Jur 903 ER VERII	ICATIO	In the
As th tional 89-66 in the evalu forth level Name	ode Is. AND NUM ate Ho TOWN: COVIDEN ELIAISO e designa l Historic 5), I here e National ated acco by the Na of signifi National	ted State Preservat NOFFICE Preservat by nomina Register ording to th tional Particiance of the	Liais tion A te thi and c he cri rk Ser this m	mith S ERTIFIC on Office act of 196 s propert certify that teria and vice. Th	A HON a HON ar for the for ine for ine at it has proced her recom- n is:	e Na- lic Law clusion s been ures set nmended	-	I hereby Nationa Chief, C	e Isl: ATIONA certify f I Registe	Archeolog	Jur. 903 ERIVERIA	included	In the
As th tional 89-66 in the evalu forth level Name	ode Is. AND NUM ate Ho TOWN: COVIDEN ELIAISO e designa l Historic 5), I here e National ated acco by the Na of signifi National	ted State Preservat NOFFICE Preservat by nomina Register ording to th tional Particiance of the	Liais tion A te thi and c he cri rk Ser this m	mith S ERTIFIC on Office act of 196 s propert certify that teria and vice. Th	A HON a HON ar for the for ine for ine at it has proced her recom- n is:	e Na- lic Law clusion s been ures set nmended	-	I hereby Nationa Chief, C	e Isl: ATIONA certify f I Registe	LREGIST	Jur. 903 ERIVERIA	included	In the

I



		UNITED STATES DEPARTMENT OF NATIONAL PARK SERVI		JR	Rhode Island	
		NATIONAL REGISTER OF HIST	ORICPL	ACES	COUNTY Providence	
		PROPERTY PHOTOGRAPH	FORM		FOR NPS USE O	NLY
	((Type all entries - attach to or enclose	se with pho	tograph)	ENTRY NUMBER	DATE
1.	NAME					
	COMMON:	Moshassuck Square				
	AND/OR H	AISTORIC: American Screw Company	ny Factor	ies		
2.	LOCATION	N				
	STREET A	Stevens Street				0
	CITY OR	Providence				
	STATE:	Rhode Island	CODE	Providenc	10	00
3.	PHOTO RI	EFERENCE				
	PHOTO CI	REDIT: Avery Lord				
	DATE OF	рното: C. 1910-1950				
	NEGATIV	E FILED AT: William Warner, 30 Providence, Rhode				
4.	IDENTIFI	CATION	•			3.35
	DESCRIE	BE VIEW, DIRECTION, ETC.			•	
		Air view of Providence, lo (circled) at upper right,				

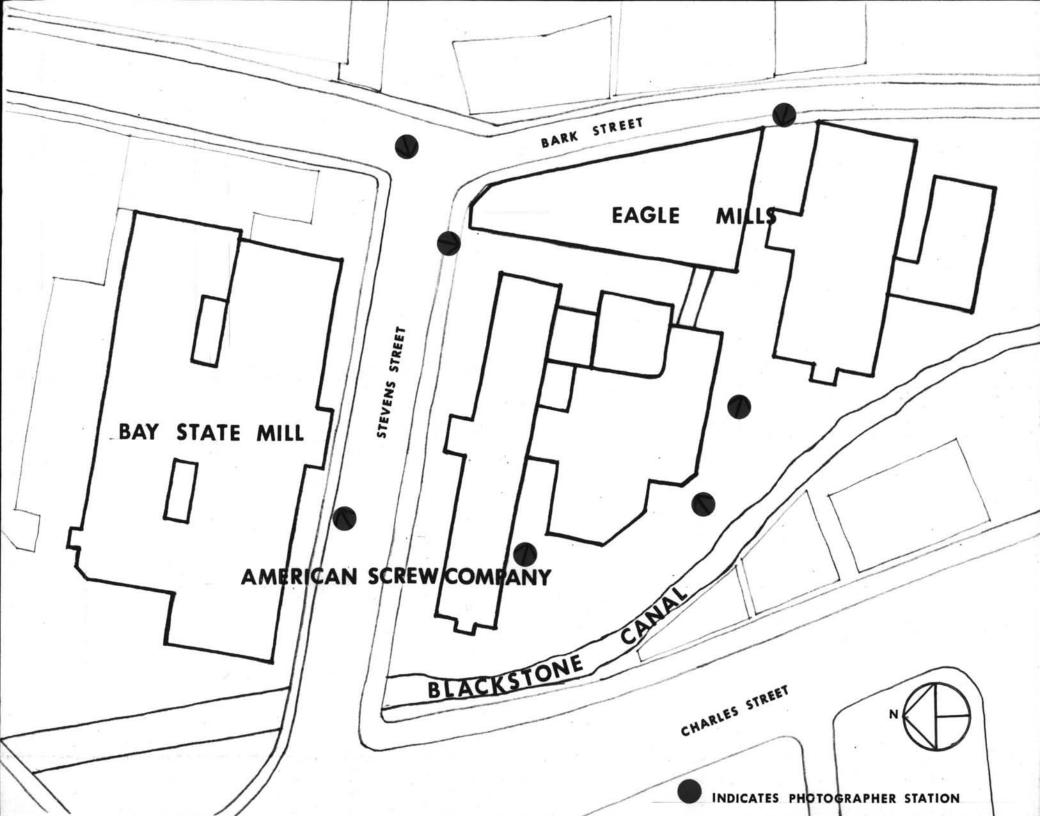
•




	Form 10-301 (Dec. 1968)	UNITED STATES DEPARTMENT OF THE INTE NATIONAL PARK SERVICE	RIOR	Rhode	Island
	X:	NATIONAL REGISTER OF HISTORIC P	LACES	Provid	ence
		PROPERTY MAP FORM		FOR NP	SUSE ONLY
		(Type all entries - attach to or enclose with	h map)	ENTRY NUM	HEER S.
: [I. NAME		· · · · · · · · · · · · · · · · · · ·	1.00	
,	COMMON	Moshassuck Square			
	AND/OR	HISTORIC: American Screw Company Fact	ories		
. [2. LOCATIO	N	NY BERMINE PARTY IN	2.2.2.2.1.1	
	STREET	Stevens Street		·,	
l I	CITY OR	rown: Providence			
	STATE:	Rhode Island 38	Provide	ence	00
. [3. MAP REP	ERENCE	NO. AND THE REAL PROPERTY OF		
	SOURCE	Rhode Island Development Council:	Official High	vay Map, 19	69-70.
6	SCALE:	1 inch: 1/4 mile			
	DATE:	1969			
	REQUIRE	MENTS			
	1. F 2. N	roperty broundaries where required. Jorth orrow.			
	3. 1	atitude and longitude reference.			1997

.

1.



	UNITED STATES DEPARTMEN NATIONAL PARK S		DR	Rhode Islan	d	
	NATIONAL REGISTER OF	HISTORIC PL.	ACES	Providence FOR NPS USE ONLY		
	PROPERTY PHOTOGRA	PH FORM				
	(Type all entries - attach to or e	nclose with pho	tograph)	ENTRY NUMBER	DATE	
1. M	NAME					
	COMMON: Moshassuck Square					
	AND/OR HISTORIC: American Screw Co	mpany Factor	ies			
2. L	LOCATION				<u></u>	
	Stevens Street					
	CITY OR TOWN: Providence					
	STATE: Rhode Island	CODE 38	Provid	vidence 0		
	PHOTO REFERENCE					
	PHOTO CREDIT: City of Providence:	Dept. of Pl	anning and U	rban Development		
	DATE OF PHOTO: 1970					
	NEGATIVE FILED AT: City of Providence: Dept. of Planning and Urban Development, 10. Dorrance Street, Providence, Rhode Island					
4. 1	IDENTIFICATION					
+	Plan of the district, si the bounding streets and Blackstone Canal at lowe	d intervenin	g lanes, sur			
	Blackstone Canal at low	er boundary.				



	UNITED STATES DEPARTM NATIONAL PAR		R	Rhode Island		
1	NATIONAL REGISTER O	NATIONAL REGISTER OF HISTORIC PLACES				
1	PROPERTY PHOTOG	RAPH FORM		FOR NPS USE O	NLY	
	(Type all entries - attach to or	ppe all entries - attach to or enclose with photograph)			DATE	
1.	NAME			1		
	COMMON: Moshassuck Square					
	AND/OR HISTORIC: American Screw (Company Factor	ies		-	
2.	LOCATION					
	STREET AND NUMBER: Stevens Street					
	CITY OR TOWN: Providence	3				
	Rhode Island	CODE 38	COUNTY: Providen	nce	007	
3.	PHOTO REFERENCE					
	PHOTO CREDIT: Welcome Arnold Gre	ene: The Prov	idence Plant	tations.		
	DATE OF MOXX lithograph: 1886			· · · · ·		
	NEGATIVE FILED AT: William Warner		Street,			
	Providence, Rh	node Island, O	290/1			
4.	IDENTIFICATION					
	Over-all view of the A west, showing bridges Blackstone Canal (stil	between the b	uildings and	showing the wal	uth- led	



	UNITED STATES DEPARTMENT OF NATIONAL PARK SERV	OR	STATE			
	NATIONAL REGISTER OF HIS	COUNTY				
	PROPERTY PHOTOGRAPH	FORM		FOR NPS USE ONL		
	(Type all entries - attach to or enclo	se with pho	otograph)	ENTRY NUMBER	DATE	
1.	NAME AMERICAN SCREW CO. (for	merly E	agle Screw	-Co.)		
-	AND/OR HISTORIC:					
2.	LOCATION					
	STREET AND NUMBER:					
	Stevens Street					
	Providence					
	STATE:	CODE	COUNTY:		CODE	
6	Rhode Island		Pro	vidence		
3.	PHOTO REFERENCE					
	PHOTO CREDIT: Philip Seibert					
	DATE OF PHOTO: May, 1970					
	NEGATIVE FILED AT: 30 Benefit S					
4.	IDENTIFICATION Providence,	Rhode I:	sland			
	DESCRIBE VIEW, DIRECTION, ETC.			······································		
	View looking west at the American Screw Co., Eagl					


.



	UNITED STATES DEPARTMENT OF 1 NATIONAL PARK SERVIC		Rhode Island		
	NATIONAL REGISTER OF HIST	ES	COUNTY Providence		
	PROPERTY PHOTOGRAPH F		FOR NPS USE C	NLY	
	(Type all entries - attach to or enclos	e with photog	raph)	ENTRY NUMBER	DATE
1. NA	AME				1
c	OMMON: Moshassuck Square				
A	ND/OR HISTORIC: American Screw Company	y Factorie	S		
	DCATION				
s	TREET AND NUMBER: Stevens Street				
с	Providence			, 1	
s	Rhode Island	CODE CO	Provide	nce	CODE 007
3. PH	IOTO REFERENCE	- <u>I</u>			
P	HOTO CREDIT: Philip Seibert				
D	ATE OF PHOTO: May, 1970				
2	EGATIVE FILED AT: William Warner, 30, Providence, Rhode Is				
	DENTIFICATION				10.00
D	View from south-west of man bay which overlooks the Bla			1865-1870), show	ving



	UNITED STATES DEPARTMENT NATIONAL PARK SI		R	Rhode Islam	1	
	NATIONAL REGISTER OF H	ISTORIC PLA	CES	Providence		
	PROPERTY PHOTOGRA	PH FORM		FOR NPS USE O	NLY	
	(Type all entries - attach to or en	aclose with phot	ograph)	ENTRY NUMBER	DATE	
1.	NAME					
	COMMON: Moshassuck Square					
	AND/OR HISTORIC: American Screw Com	pany Factor	ies			
2.	2. LOCATION					
Stevens Street						
	CITY OR TOWN: Providence					
	STATE: Rhode Island	CODE 38	COUNTY: Provid	lence	00	
3.	PHOTO REFERENCE					
	PHOTO CREDIT: Philip Seibert					
	DATE OF PHOTO: May, 1970					
	NEGATIVE FILED AT: William Warner, Providence, Rho					
				and the second		
4.	IDENTIFICATION					



	UNITED STATES DEPARTMENT OF TH NATIONAL PARK SERVICE	EINTERIOR	Rhode Island	
•	ATIONAL REGISTER OF HISTO	RIC PLACES	Providence	
	PROPERTY PHOTOGRAPH FO	RM	FOR NPS USE	ONLY
(T)	ype all entries - attach to or enclose	with photograp	bh) ENTRY NUMBER	DATE
1. NAME	•			I
COMMON: M	oshassuck Square Additions	to Origina	1 Nomination	
AND/OR HIST	TORIC: Fletcher Manufacturing	Company Of	fice (Building 1)	2
LOCATION			· · · · · · · · · · · · · · · · · · ·	
STREET AND	NUMBER: 7 Charles Street			
CITY OR TOU P	rovidence			1
STATE:	node Island	CODE COUN	rv: rovidence	007
. PHOTO REFI	ERENCE ,	· · · ·		
PHOTO CREE	B. Christopher Bene			
	N 20De			
	ото: Мау, 1972		2	
NEGATIVE F	ILED AT: Rhode Island Historic	al Preserv Creet, Prov	ation Commission idence, Rhode Island.	02906
NEGATIVE F JC 4. IDENTIFICA	Dhn Brown House, 52 Power St TION	al Preserv Creet, Prov	ation Commission idence, Rhode Island,	02906
NEGATIVE F JC 4. IDENTIFICA	Dhn Brown House, 52 Power St	al Preserv creet, Prov	ation Commission idence, Rhode Island,	02906
NEGATIVE F JC 4. IDENTIFICA DESCRIBE FJ	Dhn Brown House, 52 Power St TION	y's buildi	idence, Rhode Island,	


.



UNITED STATES DEPAI NATIONAL	RTMENT OF THE INTERIOR PARK SERVICE	RHODE ISLAND		
NATIONAL REGISTER	NATIONAL REGISTER OF HISTORIC PLACES			
PROPERTY PHOT	OGRAPH FORM	FOR NPS USE ONLY		
		ENTRY NUMBER	DATE	
(Type all entries - attach	to or enclose with photograph)			
1. NAME				
COMMON: Moshassuck Square	Additions to original n	nomination		
AND/OR HISTORIC: Fletcher Manu	facturing Company Offic	e	.1	
2. LOCATION				
STREET AND NUMBER:				
47 Charles Street				
CITY OR TOWN:				
Providence				
STATE:	CODE COUNTY:	Providence	CODE 007	
Rhode Island	44	FIOVIDENCE	1007	
3. PHOTO REFERENCE				
PHOTO CREDIT: Philip Seibert	:			
DATE OF PHOTO: May, 1970				
NEGATIVE FILED AT: William Wa	arner, 30 Benefit Street	, Providence, Rhode	Island	
4. IDENTIFICATION				
DESCRIBE VIEW, DIRECTION, ETC.				
View toward the south	along the east side of	the Fletcher Manu-		
facturing Company off	fice, showing the Blacks	stone Canal.		
언제 이 이 이 것 같아. 정말 수 있는 것 같아.				
	the second se	the second s	the second s	




	UNITED STATES DEPARTMENT OF NATIONAL PARK SERV	OR	Rhode Island county Providence				
	NATIONAL REGISTER OF HIS	ACES					
	PROPERTY PHOTOGRAPH	FORM		FOR NPS USE O	NLY		
0	(Type all entries - attach to or enclo	ose with pho	otograph)	ENTRY NUMBER	DATE		
zſ	1. NAME				1		
`	COMMON: Moshassuck Square						
	AND/OR HISTORIC: American Screw Compa	ny Factor	ries				
- 1	2. LOCATION						
ר ר	Stevens Street						
r L	CITY OR TOWN: Providence						
-	STATE: Rhode Island	CODE 38	COUNTY: Provid	ence	CODE		
zE	3. PHOTO REFERENCE				1		
_	PHOTO CREDIT: Philip Seibert				and the second se		
	DATE OF PHOTO: May, 1970			an and a second second second			
Li I	NEGATIVE FILED AT: William Warner, 30						
μ,	Providence, Rhode	Island, (02904		· ·		
~ I'	4. IDENTIFICATION	<u>Nacional de la composición de la compo</u>					
				le Screw Company			



	UNITED STATES DEPARTMENT OF TH NATIONAL PARK SERVICE	EINTER	IOR	Rhode Island	
	NATIONAL REGISTER OF HISTO		ACES	COUNTY	
			Providence		
PROPERTY PHOTOGRAPH FORM				FOR NPS USE ON	LY
(Type all entries - attach to or enclose with photograph)					
1. 1	AME			· · · · · · · · · · · · · · · · · · ·	1
	COMMON: Moshassuck SquareAdditions	to Ori	iginal No	mination	
	AND/OR HISTORIC: 127 Charles Street Com	mercia	al Block	(Building 3)	
2. 1	OCATION		<u></u>	(Durite Ing))	
	STREET AND NUMBER:				
	127 Charles Street				
	Providence				
	Rhode Island	CODE 41	COUNTY: Prov	ridence	00
3. P	HOTO REFERENCE ,	•			
	PHOTO CREDIT: B. Christopher Bene				
	рате об рното: Мау, 1972				a
	Lohn Brown House 52 Brown St	al Pre	servatio	n Commission	
4	John Brown House, 52 Power St	reet.	Providen	ce, Rhode Island, 0	2906
000000000000000000000000000000000000000	Y				
4 IDENTIFICATION DESCRIBE VIEW, DIRECTION, ETC. 127 Charles Street seen from the northeast, showing rear galleries above the Blackstone Canal.					



	UNITED STATES DEPARTMENT OF THE INTERIOR NATIONAL PARK SERVICE NATIONAL REGISTER OF HISTORIC PLACES PROPERTY PHOTOGRAPH FORM (Type all entries - attach to or enclose with photograph)		ES	Rhode Island COUNTY Providence FOR NPS USE ONLY		
63 - C			aph)	ENTRY NUMBER	DATE	
1.	NAME			I		
	COMMON: Moshassuck SquareAdditions t	o Origin	al Nom	ination		
	AND/OR HISTORIC: Hewes Street Additions	to the Ba	av Sta	te Mill (Building	7 6)	
2.	LOCATION	*			, 0 /	
	STREET AND NUMBER: Hewes Street	47			· · · ·	
	CITY OR TOWN: Providence					
	Rhode Island	CODE COU	Provi	dence		
		0000		dence		
-	Rhode Island PHOTO REFERENCE PHOTO CREDIT: B. Christopher Bene	0000		dence		
3.	Rhode Island PHOTO REFERENCE PHOTO CREDIT: B. Christopher Bene DATE OF PHOTO: May, 1972		Provi			
-	Rhode Island PHOTO REFERENCE PHOTO CREDIT: B. Christopher Bene DATE OF PHOTO: May, 1972 NEGATIVE FILED AT: Rhode Island Historic	al Presen	Provi	n Commission.	00	
3.	Rhode Island PHOTO REFERENCE PHOTO CREDIT: B. Christopher Bene DATE OF PHOTO: May, 1972 NEGATIVE FILED AT: Rhode Island Historic John Brown House, 52 Power Str	al Presen	Provi	n Commission.	007	
3.	Rhode Island PHOTO REFERENCE PHOTO CREDIT: B. Christopher Bene DATE OF PHOTO: May, 1972 NEGATIVE FILED AT: Rhode Island Historic John Brown House, 52 Power Str IDENTIFICATION	al Presen	Provi	n Commission.	007	
3.	Rhode Island PHOTO REFERENCE PHOTO CREDIT: B. Christopher Bene DATE OF PHOTO: May, 1972 NEGATIVE FILED AT: Rhode Island Historic John Brown House, 52 Power Str	al Presen eet, Prov	Provi rvatio ridenc	n Commission, e, Rhode Island, owing the rounded		



UNITED STATES DEPARTMENT OF THE INTERIOR NATIONAL PARK SERVICE				Rhode Island		
NATIONAL REGISTER OF HISTORIC PLACES PROPERTY PHOTOGRAPH FORM (Type all entries - attach to or enclose with photograph)			s ि	COUNTY Providence		
				FOR NPS USE OF	NLY	
			ph)	ENTRY NUMBER	DATE	
1. NA)				•••••		
	MMON: Moshassuck SquareAdditions					
AN	D/OR HISTORIC: Stillman White Brass F	'oundry (E	uildin	g 2)		
2. LOG	CATION					
ST	l Bark Street			_		
CITY OR TOWN: Providence					1	
	11001401100					
ST	Rhode Island	CODE COUR	Provi	dence		
	ATE:	11		dence		
3. PHO	Rhode Island	11		dence		
3. PHC PH	Rhode Island TO REFERENCE OTO CREDIT: B. Christopher Bene TE OF PHOTO: May, 1972	44	Provi			
3. PHC PH	Rhode Island TO REFERENCE OTO CREDIT: B. Christopher Bene	cal Preser	Provi	Commission	00	
3. PHO PH DA NE	ATE: Rhode Island DTO REFERENCE OTO CREDIT: B. Christopher Bene TE OF PHOTO: May, 1972 GATIVE FILED AT: Rhode Island Histori John Brown House, 52 Power St NTIFICATION	cal Preser	Provi	Commission	00 00 02906	
3. PHO PH DA NE	ATE: Rhode Island DTO REFERENCE ото сверит: B. Christopher Bene те об рното: May, 1972 GATIVE FILED AT: Rhode Island Histori John Brown House, 52 Power St	cal Preser	Provi	Commission	00	
3. PHO PH DA NE	ATE: Rhode Island DTO REFERENCE OTO CREDIT: B. Christopher Bene TE OF PHOTO: May, 1972 GATIVE FILED AT: Rhode Island Histori John Brown House, 52 Power St NTIFICATION	cal Preser	Provi vation	Commission , Rhode Island, (00	
3. PHO PH DA NE	ATE: Rhode Island DTO REFERENCE oto CREDIT: B. Christopher Bene TE OF. PHOTO: May, 1972 GATIVE FILED AT: Rhode Island Histori John Brown House, 52 Power St NTIFICATION ISCRIBE VIEW, DIRECTION, ETC.	cal Preser	Provi vation	Commission , Rhode Island, (00	
3. PHO PH DA NE	ATE: Rhode Island DTO REFERENCE oto CREDIT: B. Christopher Bene TE OF. PHOTO: May, 1972 GATIVE FILED AT: Rhode Island Histori John Brown House, 52 Power St NTIFICATION ISCRIBE VIEW, DIRECTION, ETC.	cal Preser	Provi vation	Commission , Rhode Island, (00	



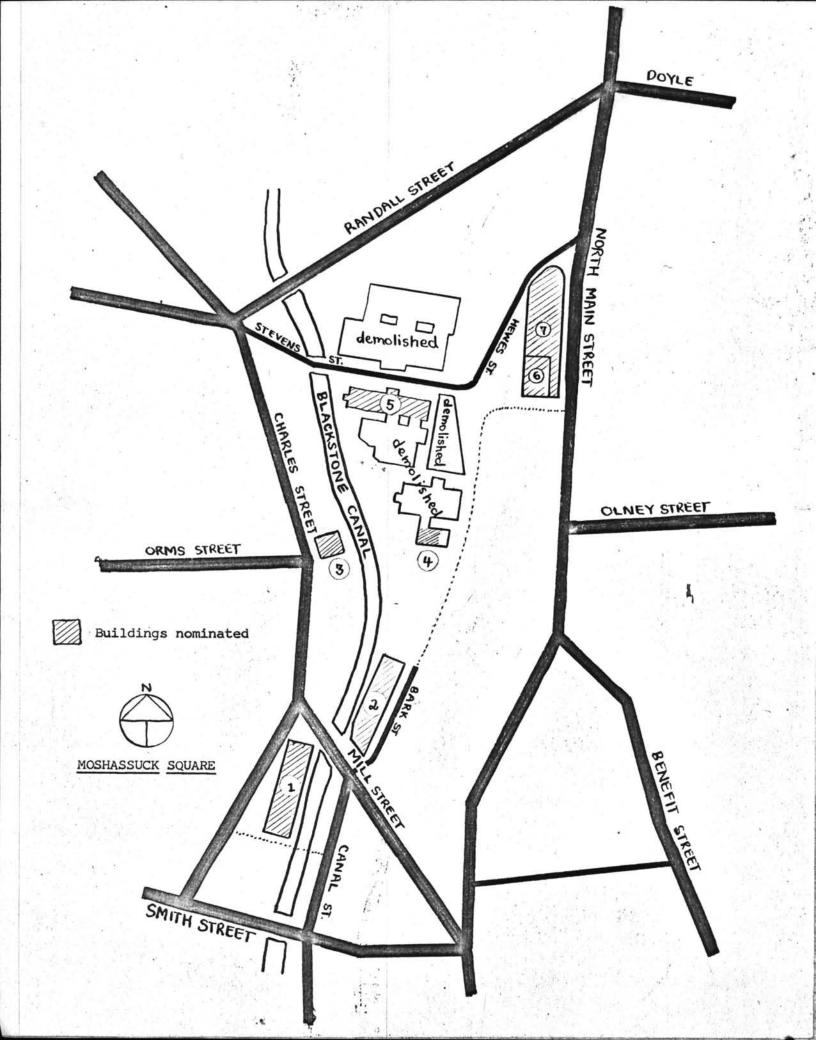
UNITED	NATIONAL PARK SERV		^r R	Rhode Island	f
NATIONA	NATIONAL REGISTER OF HISTORIC PLACES			Providence	
PROP	ERTY PHOTOGRAPH	FORM		FOR NPS USE ONL	
(Type all en	tries - attach to or enclo	se with pho	tograph)	ENTRY NUMBER	DAT
1. NAME			The second	the state of the s	1
COMMON: Moshassu	ck. Square			1	
AND/OR HISTORIC: AT	merican Screw Comp	any Facto	ries		
2. LOCATION					
STREET AND NUMBER: Stevens					
CITY OR TOWN: Providence	ce				
		CODE 38	COUNTY: Provide	ance	cor 00
Providence STATE:		CODE 38	COUNT Provide	ance	
Providence STATE: Rnode Is	land	соре 38	^{coun T} Pro vi de	ance	
Providence STATE: Rnode Is 3. PHOTO REFERENCE PHOTO CREDIT: Philip DATE OF PHOTO: May	ip Seibert y, 1970			ance	
Providence STATE: Rhode Is 3. PHOTO REFERENCE PHOTO CREDIT: Phil DATE OF PHOTO: May NEGATIVE FILED AT: W	land ip Seibert y, 1970 Villiam Warner, 30	, Benefit	Street,	ance	
Providence STATE: Rhode Is 3. PHOTO REFERENCE PHOTO CREDIT: Phil: DATE OF PHOTO: May NEGATIVE FILED AT: M	ip Seibert y, 1970	, Benefit	Street,	ance	
Providence STATE: Rhode Is 3. PHOTO REFERENCE PHOTO CREDIT: Phil DATE OF PHOTO: May NEGATIVE FILED AT: M H 4. IDENTIFICATION	land ip Seibert y, 1970 Villiam Warner, 30 Providence, Rhode	, Benefit Island, O	Street, 2901:		
Providence STATE: Rhode Is 3. PHOTO REFERENCE PHOTO CREDIT: Phil DATE OF PHOTO: May NEGATIVE FILED AT: M 4. IDENTIFICATION DESCRIBE VIEW, DIR The fact	land ip Seibert y, 1970 Villiam Warner, 30	, Benefit Island, O e America	Street, 2901: n Screw Comp		
Providence STATE: Rhode Is 3. PHOTO REFERENCE PHOTO CREDIT: Phil DATE OF PHOTO: May NEGATIVE FILED AT: M 4. IDENTIFICATION DESCRIBE VIEW, DIR The fact	land ip Seibert y, 1970 Villiam Warner, 30 Providence, Rhode	, Benefit Island, O e America	Street, 2901: n Screw Comp		



UNITED STATES DEPARTMENT OF THE INTERIOR NATIONAL PARK SERVICE			STATE	
NATIONAL RE	NATIONAL REGISTER OF HISTORIC PLACES			· · · · · · · · · · · · · · · · · · ·
PROPERTY	PHOTOGRAPH FORM		FOR NPS USE ON	LY
(Type all entries -	attach to or enclose with p	hotograph)	ENTRY NUMBER	DATE
1. NAME AMERICAN SCRE	CW CO. (formerly)	Eagle Sc	rew Co.)	
AND/OR HISTORIC:				
2. LOCATION				
STREET AND NUMBER:		3		And the second second second second
Stevens Str	eet			
		3		
Providence	· · · · · · · · · · · · · · · · · · ·	1		
	CODI	the second s	Dragani da na	CODE
3. PHOTO REFERENCE	a	_	Providence	
	Seibert			
DATE OF PHOTO: May. 1			the second	
	0 Benefit Street			
P	rovidence, Rhode	Island		
4. IVENTIFICATION				
DESCRIBE VIEW, DIRECTION				and the second se
main building	ing the south wal of the Eagle Mil the triangular bu foreground	1 comple	x. It is connec	ted



	UNITED STATES DEPARTMENT OF NATIONAL PARK SERVI		DR	STATE	
	NATIONAL REGISTER OF HIST	ORIC PL	ACES	COUNTY	
	PROPERTY PHOTOGRAPH	FORM		FOR NPS USE O	NLY
S	(Type all entries - attach to or enclose	e with pho	tograph)	ENTRY NUMBER	DATE
	COMMON:	merly I	Cagle Screw	Co.)	1.000
-	AND/OR HISTORIC:				
- 2	LOCATION				
U	STREET AND NUMBER:				
	Stevens_Street				
	CITY OR TOWN:				
₽2	Providence			2	
	STATE:	CODE	COUNTY:		CODE
^ _	Rhode Island		Provi	dence	
z 3	. PHOTO REFERENCE	te later			
-	PHOTO CREDIT: Philip Seibert				
	DATE OF PHOTO: May, 1970				
د	NEGATIVE FILED AT: 30 Benefit S	treet			
	Providence,	Rhode I	sland		
n 4	4. IDENTIFICATION				
		the me	in huilding	of the Deals	
	View of the west side of Mills; the south wall of				2
	section of the original				
	added, and a later addit				3
	on the right.	ion wit	n mansaru r	001 (post 1905	·)



	orm 10-301 UNITED STATES DEPARTMENT July 1969) NATIONAL PARK S		Rhode Isla	nd
	NATIONAL REGISTER OF H	ISTORIC PLAC	ES Providence	
	PROPERTY MAP	FORM	FOR NPS	USE ONLY
,	(Type all entries - attach to o	r enclose with ma	p) ENTRY NUMB	ER DATE
: 17.	NAME		,	I
,	COMMON: Moshassuck SquareRevis	ed District		
	AND/OR HISTORIC:			
. 2.	LOCATION			
)) :	Street to the south; between stevens Street to the south; between street to the west city of town: Providence	North Main St	reet to the east and	d Unarles
	STATE: Rhode Island	<u>соре</u> 44	Providence	cop 00
	MAP REFERENCE	I		
	SOURCE: Eric Hertfelder, Rhode Island	d Historical	Preservation Commiss	sion
	scale: Sketch-map; none given			
	DATE: May, 1972			
			•	

Strates

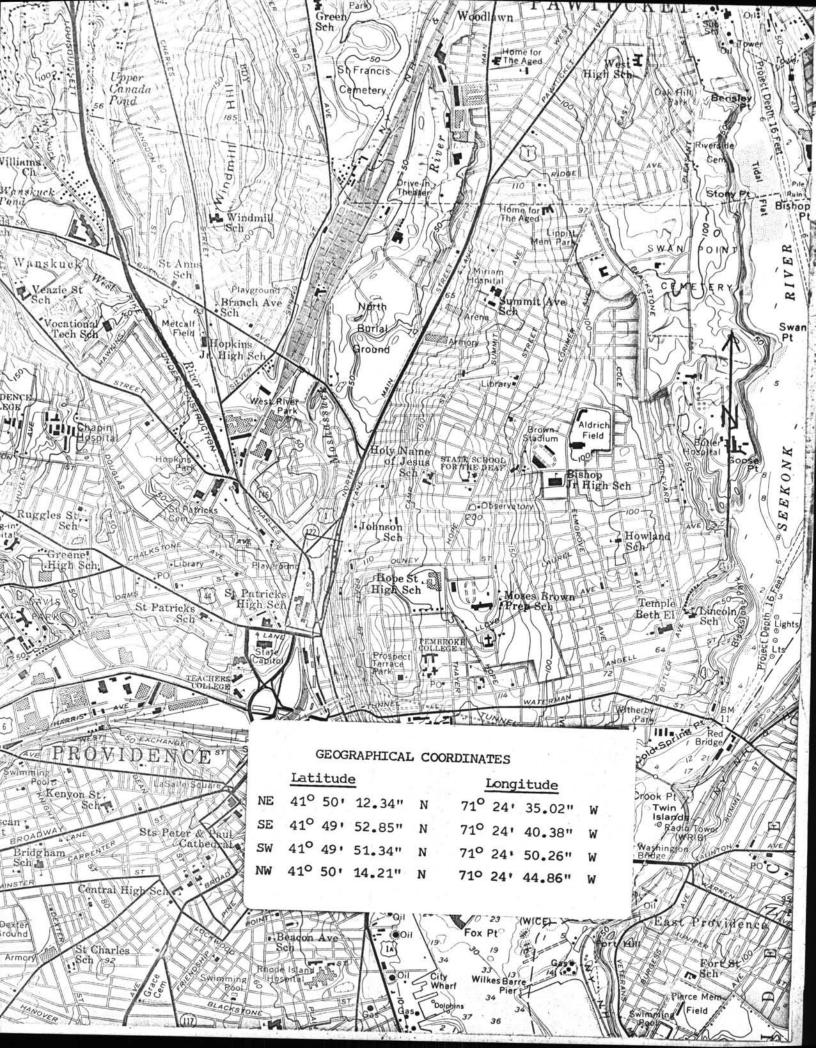
- And

a Alasta and a state of the






PROPERTY PHOTOGRAPH FORM	
(Type all entries - attach to or enclose with photograph) I. NAME COMMON: Moshassuck Square AND/OR HISTORIC: American Screw Company Factories LOCATION STREET AND NUMBER: CITY OR TOWN: Providence STATE: Rhode Island CODE COUNTY: Providence STATE: Rhode Island CODE COUNTY: Providence PHOTO REFERENCE PHOTO CREDIT: Philip Seibert DATE OF PHOTO: May, 1970 NEGATIVE FILED AT: William Warner, 30, Benefit Street,	vidence
(Type all entries - attach to or enclose with photograph) 1. NAME COMMON: Moshassuck Square AND/OR HISTORIC: American Screw Company Factories 2. LOCATION STREET AND NUMBER: Street CITY OR TOWN: CITY OR TOWN: Providence STATE: Rhode Island 3. PHOTO REFERENCE PHOTO CREDIT: Philip Seibert DATE OF PHOTO: May, 1970 NEGATIVE FILED AT: William Warner, 30, Benefit Street,	R NPS USE ONLY
COMMON: Moshassuck Square AND/OR HISTORIC: American Screw Company Factories 2. LOCATION STREET AND NUMBER: Street CITY OR TOWN: Providence STATE: Rhode Island 3. PHOTO REFERENCE PHOTO CREDIT: Philip Seibert DATE OF PHOTO: May, 1970 NEGATIVE FILED AT: William Warner, 30, Benefit Street,	Y NUMBER DATE
AND/OR HISTORIC: American Screw Company Factories 2. LOCATION STREET AND NUMBER: Street CITY OR TOWN: Providence STATE: Rhode Island 3. PHOTO REFERENCE PHOTO CREDIT: Philip Seibert DATE OF PHOTO: May, 1970 NEGATIVE FILED AT: William Warner, 30, Benefit Street,	
2. LOCATION STREET AND NUMBER: Street CITY OR TOWN: Providence STATE: Rhode Island 3. PHOTO REFERENCE PHOTO CREDIT: Philip Seibert DATE OF PHOTO: May, 1970 NEGATIVE FILED AT: William Warner, 30, Benefit Street,	
STREET AND NUMBER: Street CITY OR TOWN: Providence STATE: Rhode Island 3. PHOTO REFERENCE PHOTO CREDIT: Philip Seibert DATE OF PHOTO: May, 1970 NEGATIVE FILED AT: William Warner, 30, Benefit Street,	
CITY OR TOWN: Providence STATE: Rhode Island 3. PHOTO REFERENCE PHOTO CREDIT: Philip Seibert DATE OF PHOTO: May, 1970 NEGATIVE FILED AT: William Warner, 30, Benefit Street,	
STATE: Rhode Island CODE COUNTY: 3. PHOTO REFERENCE 38 Providence PHOTO CREDIT: Philip Seibert DATE OF PHOTO: May, 1970 NEGATIVE FILED AT: William Warner, 30, Benefit Street,	
Rhode Island 38 Providence 3. PHOTO REFERENCE PHOTO CREDIT: Philip Seibert DATE OF PHOTO: May, 1970 NEGATIVE FILED AT: William Warner, 30, Benefit Street,	
PHOTO CREDIT: Philip Seibert DATE OF PHOTO: May, 1970 NEGATIVE FILED AT: William Warner, 30, Benefit Street,	CODE 007
DATE OF PHOTO: May, 1970 NEGATIVE FILED AT: William Warner, 30, Benefit Street,	
NEGATIVE FILED AT: William Warner, 30, Benefit Street,	
4. IDENTIFICATION	
Partial view, looking north, of first Eagle Screw Comp showing monitor roof and west stair tower; the roof of State Mill tower is seen beyond.	any factory, the Bay
	a the second




	Form 10-301 (July 1969)	UNITED STATES DEPARTMEN NATIONAL PARK S		OR	Rhode Island	
		NATIONAL REGISTER OF		ACES	Providence	
		PROPERTY MA	P FORM		FOR NPS USE ON	NLY
'n		(Type all entries - attach to		map)	ENTRY NUMBER	DATE
5	1. NAME				1	
>	COMMON: M	oshassuck SquareRevis	sed District			
	AND/OR HIS	TORIC:				
-	2. LOCATION			1 1		
))	Street	to the north and S o the east and Char	les			
-		rovidence				
-	STATE:		CODE	COUNTY:	ridence	
-	STATE:	rovidence hode Island	соре ЦЦ		ridence	
•	STATE: R] 3. MAP REFER source:	rovidence hode Island			ridence	
-	STATE: RI 3. MAP REFER SOURCE: U	rovidence hode Island ENCE			ridence	00
-	STATE: R) 3. MAP REFER SOURCE: U. SCALE: DATE: 19	rovidence hode Island ENCE S. Geological Survey 24.000 257			ridence	
-	STATE: RI 3. MAP REFER SOURCE: U. SCALE: 1:	rovidence hode Island ENCE S. Geological Survey 24.000 257			ridence	



	UNITED STATES DEPARTMEN NATIONAL PARK	SERVICE	R	Rhode Islar	nd
	NATIONAL REGISTER OF	HISTORIC PL	ACES	Providence	
	PROPERTY PHOTOGR.	APH FORM		FOR NPS USE	ONLY
	(Type all entries - attach to or enclose with photograph)			ENTRY NUMBER	DATE
1.	NAME				
	COMMON: Moshassuck Square		and the second second second		
	AND/OR HISTORIC: American Screw Co	ompany Factor	ies		
2.	LOCATION				
	Stevens Street				
	CITY OR TOWN: Providence	- 1 Å.	i.		
	STATE: Rhode Island	CODE 30	Providenc	e .	007
3.	PHOTO REFERENCE				and the second
·····	PHOTO CREDIT: Rhode Island Histo	rical Societ;	У	and the second	
	DATE OF BHOTO: Pro 1865				
	NEGATIVE FILED AT: William Warner Providence, Rh	, 30, Benefi ode Island,	t Street, 02904		
4.	IDENTIFICATION				
	View towards east, sho Eagle Screw Company wi	wing earlies th Blackston	t factories (I e Canal in cen	1810's) of the atre foreground	ı .



UNITED STATES DEPARTMENT OF THE INTERIOR NATIONAL PARK SERVICE	STATE
NATIONAL REGISTER OF HISTORIC PLACE	COUNTY
PROPERTY PHOTOGRAPH FORM	FOR NPS USE ONLY
(Type all entries - attach to or enclose with photogr	entry number Dat
1. NAME	
COMMON: American Screw Co. (formerly H	gle Screw Co.)
AND/OR HISTORIC:	
2. LOCATION	NAME OF A DESCRIPTION OF A
STREET AND NUMBER:	
CITY OR TOWN: Providence	
STATE: CODE COL	Providence
3. PHOTO REFERENCE	land the second s
PHOTO CREDIT: R. I. Historical Society Scr	pbook material
DATE OF PHOTO:	poon muoor rur
NEGATIVE FILED AT: 30 Benefit Street Providence, Rhode Island	
4. IDENTIFICATION	
DESCRIBE VIEW, DIRECTION, ETC.	
Old engraving done of the Eagle Mi	ls from the same point
of view as the one of the Bay Stat	Mill.




AMERICAN SCREW CO. BAY STATE MILL, PROVIDENCE.

	UNITED STATES DEPARTMENT NATIONAL PARK SE	OR	Rhode Island			
	NATIONAL REGISTER OF H	IISTORIC PL	ACES	Providence		
	PROPERTY PHOTOGRA	PH FORM		FOR NPS USE O	NLY	
Ą.	(Type all entries - attach to or en	close with pho	otograph)	ENTRY NUMBER	DATE	
1,	NAME					
	COMMON: Moshassuck Square				*****	
12731	AND/OR HISTORIC: American Screw Con	mpany Facto	ries			
2.	LOCATION					
0.000	STREET AND NUMBER: Stevens Street					
	CITY OR TOWN: Providence			~,		
	STATE: Rhode Island	CODE 38	COUNTY: Prov	ridence	007	
3.	PHOTO REFERENCE				Selence -	
	PHOTO CREDIT: Rhode Island Historic		•			
	DATE OF XXXXXX Wood-engraving: C.	1875-1885				
	NEGATIVE FILED AT: William Warner, Providence, Rhode	30, Benefit				
4.	IDENTIFICATION					
	View of the Bay State Mi the artist did not includ Eagle Screw Company in the	de the exis	ting buildi		ew,	



	UNITED STATES DEPARTA NATIONAL PAI	DR	Rhode Island		
	NATIONAL REGISTER C	NATIONAL REGISTER OF HISTORIC PLACES			
	PROPERTY PHOTOG	RAPH FORM		FOR NPS USE O	NLY
1.	(Type all entries - attach to o	or enclose with pho	tograph)	ENTRY NUMBER	DATE
1.	NAME				-
	COMMON: Moshassuck Square				
	AND/OR HISTORIC: American Screw	Company Factor	ries		
2.	LOCATION				
	street and number: Stevens Street				
	CITY OR TOWN: Providence	,		~	
	STATE: Rhode Island	CODE 38	COUNTY: Provide	ence	CODE
з.	PHOTO REFERENCE				
11.000	PHOTO CREDIT: Philip Seibert				
	DATE OF PHOTO: May, 1970				
	NEGATIVE FILED AT: William Warne				
		hode Island, (52904		
4.	IDENTIFICATION	thode Island, (52904		



	UNITED STATES DEPARTMENT OF NATIONAL PARK SERV			Rhode Islan	d	
	NATIONAL REGISTER OF HISTORIC PLACES PROPERTY PHOTOGRAPH FORM			COUNTY Providence		
				FOR NPS USE ONLY		
	(Type all entries - attach to or enclo	se with photos	ranh)	ENTRY NUMBER	DATE	
1	NAME					
	COMMON: Moshassuck Square Additic	on to origi	nal no	mination		
1	AND/OR HISTORIC: Eagle Screw Company a	and 127 Cha	rles S	treet Commercial	Block	
2.	LOCATION		· · · · ·			
	STREET AND NUMBER: Stevens Street (Eagle Screw Comp	pany) and 1	27 Cha	rles Street		
	CITY OR TOWN: Providence					
		CODE CO	OUN TY:	Providence		
3.	Providence STATE:	0002	OUN TY:	Providence		
3.	Providence STATE: Rhode Island PHOTO REFERENCE	0002	OUN TY:	Providence	<u>сор</u> 00'	
3.	Providence STATE: Rhode Island PHOTO REFERENCE PHOTO CREDIT: Drawn by Karen Noel	44	OUN TY:	Providence	00	
3.	Providence STATE: Rhode Island PHOTO REFERENCE PHOTO CREDIT: Drawn by Karen Noel DATE OF PHOTO: Copy negative May, 19 NEGATIVE FILED AT:	44			00	
	Providence STATE: Rhode Island PHOTO REFERENCE PHOTO CREDIT: Drawn by Karen Noel DATE OF PHOTO: Copy negative May, 19	44			00	

1.00

11 11 1 1 1 1

.

- ...

1

a Carta

•