DATE OF SURVEY:

CITY OR TOWN:

STREET AND NUMBER:

DEPOSITORY FOR SURVEY RECORDS:

UNITED STATES DEPARTMENT OF THE INTERIOR NATIONAL PARK SERVICE

١	3,				
i			hode	Ta	100
1	i	7.1	ioae	15	Tail

COUNTY: NATIONAL REGISTER OF HISTORIC PLACES Providence. INVENTORY - NOMINATION FORM FOR NPS USE ONLY ENTRY NUMBER DATE (Type all entries - complete applicable sections) 1: NAME . Hope Street Historic District AND/OR HISTORICE 2. LOCATION the south to its intersection with Angell Street at the north Providence STATE COUNTY: CODE Rhode Island, 02906 Providence 7007 44 3. CLASSIFICATION CATEGORY ACCESSIBLE OWNERSHIP STATUS TO THE PUBLIC (Check One) Public Public Acquisition: 1 Yes. District 🚺 Occupied 🗍 Building Restricted ☐ In Process X Private Site Structure Unoccupied 💢 Unrestricted Both Being Considered □ Object Preservation work in progress

Agricultural Commercial Educational Entertaioment	Government Industrial Military Museum	☐ Park ☑ Private ☐ Religiou ☐ Scientifi	•	Other (Specity)	Comments
OWNER OF PROPER	TY 10 10 10 10 10 10 10 10 10 10 10 10 10				· : : : : : : : : : : : : : : : : : : :
OWNER'S NAME:		t	*		
STREET AND NUMBER	₹;	·		•	
CITY OR TOWN:		-	5	TATE:	CODE
LOCATION OF LEGA	L DESCRIPTION	CALLER - I			<u> </u>
City Hall	THY OF DEEDS, ETC:	-			
STREET AND NUMBER Dorrance St	reet at Washing	ton Street			
Providence			1	Rhode Island, 02903	CODE
REPRESENTATION	N EXISTING SURVEY	S _{arre}			33.
Not so repre	esented		•	<u> </u>	

Federal

State

County

☐ Loca

NPS USE

DESCRIPTION		Same and the Company of the Same	
_		(Check One)	
CONDITION	X Excellent Good Fair	☐ Deteriorated ☐ Ruins	Unexposed
	· (Check One)	(Check	k One)
	Altered Unaffered	☐ Moved ·	Original Site
IDESCRIBE THE PR	RESENT AND ORIGINAL (II known) BUYELCAL	1005104905	

The Hope Street Historic District, on the East Side of Providence, extends south-to-north along l_{12} blocks of Hope Street, beginning at its intersection with Benevolent Street and continuing to its intersection with Angell Street. All structures along this stretch of Hope Street or bordering on it at intersections (though having address numbers on the intersecting streets) are included in the district and are noted on a map and list accompanying this nomination.

Hope Street was at first little more than a boundary path at the east of the long, narrow lots that extended up and over College Hill in the XVIII Century. Known as Ferry Lane, it provided access to the ferry landing at India Point near its southerly beginning. It was 1806 before Hope Street was officially so named, and the middle of the XIX Century before it began to resemble a neighbourhood. During the latter half of the XIX Century the street developed towards the north, and the houses became progressively larger and more impressive as this part of the street became a desired section for the wealthy citizens of Providence to live in. This burst of construction produced houses of various styles throughout a period of some seventy years, from the Italianate forms of the 1850's to Georgian adaptations built around the time of World War I.

Certain of the buildings deserve special note here, being both important "cornerstones" to the Historic District and conspicuous landmarks in it, as well as landmarks in the XIX-Century architectural history of the entire city and state:

On a corner, at 151 Hope Street and running east (numbered 105 and 107 Benevolent Street) are three low, rectangular gable- and hip-roofed brick structures--now in part connected--which date from c. 1815-1850 and were stable and other service buildings for the now-de-molished Sprague-Hidden house. Reminiscent of the architecture of Thomas A. Tefft, they are simple yet handsome, displaying Italianate trim consisting of heavy brackets below projecting cornices; wide and heavy moulded window architraves; some round-headed windows and blind panels.

The Robert W. Taft house at 15h Hope Street was designed in 1895 by the local firm of Stone, Carpenter and Willson and is a fine example of the then-emerging Colonial Revival style. A tall two-and-one-half storey house of brick with light-coloured trim of stone and wood carefully placed, it features end gables of ogee form (and adaptation from the Joseph Brown house of 177h in Providence) and an ogee gable on its entrance porch.

(See Continuation Sheets.)

Form (0-300a (July 1949)-

UNITED STATES DEPARTMENT OF THE INTERIOR NATIONAL PARK SERVICE

NATIONAL REGISTER OF HISTORIC PLACES INVENTORY - NOMINATION FORM

(Continuation Sheet)-1'

TATE ,	
Rhode Island	
OUNTY	
Providence	
FOR NPS USE O	NLY
ENTRY NUMBER	DATE

(liumber all entries)

7. Description.

At 169 Hope Street is a massive, three-storey, asymmetrically-planned Italian villa of brick with marble and wood trim, making a play of large projecting and receding rectangular masses, but employing little surface decoration. The south-west has an arcaded porch; and a large arcaded porte-cochère is on the northern side of the house. According to documentation brought to light by Mrs. Gilbert Glass when working upon an M. A. thesis for Brown University, this house was designed for Amos Smith by Richard Upjohn, c. 1860.

At 179 Hope Street stands the Esther Baker house, designed in 1882 by Stone and Carpenter. This is a three-storey, cross-gabled "Queen Anne style" residence of lively outline, with an especially interesting ground plan that takes advantage of its corner site; it is covered and ornamented with a variety of materials (brick, wood, slate, stucco, stone) worked in a variety of ways. It is laid out around a "living-hall," of which the stairway forms an important feature, and interior woodwork is inventive and varied. (See sketch-plan on Continuation Sheet 3.)

The John A. Mitchell house of 1865-1867, 190 Hope Street, is a two-storey-clapboarded residence surmounted by an angular mansard roof. It is formally composed and, with its restrained classical detail, is an excellent example of the correct academicism often characteristic of mansard buildings of the 1860's. A small mansarded stable repeats the detail of the main house.

Beyond the Baker house, opposite the Mitchell house, and numbered lill Waterman Street, the Horatio Campbell house of 1877 occupies an elevated corner location. An ostentaticus, large residence of high Second Empire mansard style and château derivation, it carries out an elaborate decorative scheme in sawn wood, slate, copper, metal cresting. Although in its main part it is essentially a simple central-hall square, a general sense of asymmetrical arrangement is achieved by a projecting turreted tower on the Hope Street side and a lower tower over the entrance on the Waterman Street front. The forced verticality, busy decoration and general aggressiveness are typical of the building style of the late 1870's.

Across Waterman Street, on both sides of the next block of Hope Street, stand three very important houses all built by members of the Lippitt family in the 1850's and 1860's. Number 193, the Robert Lippitt house, c. 1850-1855, was designed by Thomas A. Tefft and is one of his few surviving buildings. This sedate three-storey brick cube, hip-roofed, depends for its dignity and quality upon the spacing of the window openings and their pared-down classical trim and on the simple Tuscan entrance porch. To date, it has been very well cared for as a private residence.

(See Continuation Sheet 2.)

Rarm 16-300a (July 1969)

UNITED STATES DEPARTMENT OF THE INTERIOR NATIONAL PARK SERVICE

NATIONAL REGISTER OF HISTORIC PLACES INVENTORY - HOMINATION FORM

(Continuation Sheet)-2

Rhode Island	
COUNTY	
· Providence	
FOR NPS USE ON	LY
ENTRY NUMBER	DATE
	

(Number all entries)

7. Description.

Tefft's carefully designed stable buildings at the rear also serve 199 Hope Street.

Across Hope Street, and numbered 198-200, is the house Governor Henry Lippitt built in the late 1850's. It is a formal three-storey double house of brick with wood and brownstone trim, designed on a "T" plan (with extensive service and stable quarters behind). The entrances are in the arms of the "T"--one through a small colonnaded porch, the other through a long arcaded one. The cornice has heavy bracketting, and the window openings are variously treated: surmounted by heavy cornices, arched, paired, sheltered by projecting concave hoods. The house demonstrates evolvement from the formal Italianate style into a more freely-adorned Victorian one.

Most important in this enclave is the second house built by Governor Henry Lippitt, set impressively on an embanked site at 199 Hope Street. It dates from 1863 and is attributed to Henry Childs. In the main, it is a large, three-storey, hip-roofed cubical palazzo, but it has a southerly bay, a northern bow, a tucked-in side sitting-porch: it displays a Victorian taste for formality, but also for elaboration and for variation of form where possible. Its front elevation presents an eclectic and impressive composition comprising a semi-elliptical entrance porch with thin Corinthian columns; an aedicular three-part window above the porch; false talusters in panels under windows; quoins on the ground floor; panelled walls above; a prominent central pediment; a bracketed and dentilled entablature of imposing scale. A large porte-cochère with panelled wooden piers extends from the north side of the house. Internally, the house is designed on a central-hall plan with a side stair-hall at the rear left. The whole house has magnificent, intact decoration in which are employed many woods; many types of marble; important chandeliers and hardware of metals; painting and graining of ceilings and ranels; stencilling of walls, gilding etc. -- all either in perfect original state of else meticulously restored. Furniture, ornaments and paintings are all very much "in period" and most are part of the original contents. The owners hope this house will in time be a house-museum, and there perhaps is not another of its period, size, state of preservation and quality of furnishing in the New England states.

As well as the buildings given special note above, there are many more houses, less monumental but of individual quality, that have an important place in the visual context of the whole District.

(See Continuation Sheet 3.)

Form 10-200a (July 1969)

UNITED STATES DEPARTMENT OF THE INTERIOR NATIONAL PARK SERVICE

NATIONAL REGISTER OF HISTORIC PLACES INVENTORY - NOMINATION FORM

(Continuation Sheet)-3

STATE Rhode Island				
COUNTY				
Providence				
FOR NPS USE ON	LY			
ENTRY NUMBER	DATE			

(Number all entries) Description. 7. Esther Baker House, 199 Hope Street. Sketch-plan (not to scale). I I I WC C H E G

- A. Smoking-room.
- B. Stair hall.
- C. Dining-room.

- D. Parlor.
- E. Front hall.
- F. Side hall.

- G. Sitting-room.
- H. Porches.

H

I. Service areas.

		_
	v	
	7	,
	-	۰
	C	_
	-	-
	ŀ	
	L	ر
	Ξ	3
	0	4
	۲	
	u	7
	_	_
	7	4
	_	_
	_	
•	u	u
,	_	
	Ľ	
	_	-

->ERIO	O (Check One or More se A Pre-Columbian) 15th Century	ppropriete) 16th Century 17th Century	18th Century - 🛣 20th Cen	itury ;
<u> </u>		<u> </u>		
SPECII	FIC DATE(5) (If Applicable	and Known) C. 1845	-1925	
AREAS	OF SIGNIFICANCE (Chec	k One or More as App ropri a	(0)	• :
l	Aboriginal	Education :	Political Urban Planni	ing
	Prehistoric	Engineering	Religion/Phi. (1990) - Other (Speci	!fy) .
l	Historic	Industry	losophy	
	Agriculture ' '''	☐ Invention	Science	,
	Architecture	Landscope .	t Sculpture	-, -
· ·	☐ Art	Architecture	Social/Human-	
	Commerce	Literature	itarian	
	Communications	Militory	Theater	
	Conservation	☐ Music	☐ Transportation	

The Hope Street Historic District—this long, straight street, fairly wide and lined by large trees—with its succession of substantial houses (many on emanked sites above retaining—walls) presents an excellent and intact picture of the quiet, well—maintained urban residential areas which were developed in the second half of the XIX Century to house this country's growing prosperous upper and upper—middle classes. For such persons, free-standing and commodious houses were planned, lawn or garden spaces left around them, the necessary carriage houses placed at one side or to the rear; and there were usually plant—

houses placed at one side or to the rear; and there were usually plantings of trees and shrubbery on the sizeable lots, besides shade trees spaced along the sidewalks. The result of the above was generally (and certainly along Hope Street) a serene and handsome visual continuum, interestingly punctuated by the various styles of domestic architecture which succeeded each other in America over a period of about

i seven decades.

This succession of styles is well illustrated in the District, starting with the Italianate palazzo and villa styles of the 1845-1865 period and showing their academic formality gradually dissolved by Victorian innovations of ornament and appendage. Following, come the mansarded houses of the 1860's and 1870's: some sedate under their angular or curved cappings, others of ornate, pretentious—and sometimes explosive—form. With the 1880's came the Richardsonian, "Shingle" and "Queen Anne" styles—frequently emphasising picturesque silhouette or mass, irregular plans and varied exterior facings, to be succeeded in the mid-1890's by a return to rectangular quietude in the Colonial Revival style. By and after 1900, some of the largest and most expensive houses were adaptations of English country houses or French châteaux of the Renaissance.

All of these style trends can be seen in the houses of Hope Street, well executed originally and well preserved now; and their number is impressive. The grouping of houses at and between Waterman and Angell Streets is a particularly important one both visually and from the point of view of architectural history. The area is enhanced by the well-cared-for landscaping on private lots and by the old trees which nearly form an arch over the street.

(See Continuation Sheet N.)

-,5

Form 10-300a (July 1969)

UNITED STATES DEPARTMENT OF THE INTERIOR NATIONAL PARK SERVICE

NATIONAL REGISTER OF HISTORIC PLACES INVENTORY - NOMINATION FORM

Rhode Island	
COUNTY	
Providence	
FOR NPS USE ON	_Y
ENTRY NUMBER	DATE
	1

(Continuation Sheet) Liv

(Number all entries)

*8. Significance.

To-day, although the District is no longer entirely residential, it appears so, for those houses (perhaps one-third to one-half of them) which have been taken over for institutional use have so far suffered little external alteration.

The Hope Street Historic District is nominated to the National Register in the hope that its listing thereon will help in the future preservation of the area and of its particular and very apparent character.

HOPE STREET HISTORIC DISTRICT, PROVIDENCE, RHODE ISLAND.

Hope Street, from its intersection with Benevolent Street at the south to its intersection with Angell Street at the north.

INVENTORY OF BUILDINGS

Buildings with odd numbers are on the east side of Hope Street; those with even numbers are on its west side. Some buildings on corner sites are numbered on other streets, as noted.

Below their addresses, buildings are rated as follows: A--Architecturally important, and conspicuous landmarks in the District. B--Not outstanding pieces of architecture, but helping to define the area and contributing to the visual entity. C--Modern or remodelled structures not in keeping with the original character of the District.

151 Hope Street, 105-107 Benevolent Street. Stable buildings of Sprague-Hidden house, c. 1845-1850. Rectangular, hip-roofed and gable-roofed; brick with stone, brick and wooden trim in Italianate style reminiscent of work of Thomas A. Tefft; handsome grouping.

152 Hope Street.

Kilcup Hall, c. 1950-1960. Angular modern classroom building of brick.

154 Hope Street.

Robert W. Taft house, by Stone, Carpenter & Willson, 1895. Two-and-one-half storeys, brick with stone and wood trim; ogee gable-ends and ogee pediment to entrance porch; notable early example of Colonial Revival adaptation and eclecticism, well handled.

156 Hope Street.

House, c. 1925-1935. Two-and-one-half storeys, brick with wood trim; careful and expensive "Georgian" type; segmental-pedimented doorway; on raised site of earlier house with mid-XIX-Century stone retaining-wall and iron fencing remaining.

195 George Street. B House (now St. Joseph's Convent), c. 1920-1930. Two-and-one-half storeys, brick with high slate roof, stone and wood trim; quiet adaptation of Norman "manoir" type.

165 Hope Street.

Edward D. Pearce house, c. 1890. Two storeys of brick and clapboarding below long gambrel roof; projecting bays, extinguisher-capped tower; free planning of Shingle Style with applied academic Colonial Revival details.

169 Hope Street.

Amos Smith-Rollin Matteson house, c. 1860, by Richard Upjohn. Three storeys under hip roof; brick with marble and wood trim; large, asymmetrical example of Italian villa or palazzo style with arcaded porch and porte-cochere; important.

177 Hope Street.

House, c. 1940-1950. Small, two-storey modern brick house; modest design behind iron fence and green planting.

179 Hope Street.

Esther Baker house, by Stone & Carpenter, 1882. Two-and-one-half storeys, cross-gabled roof; Queen Anne style, with free planning, irregular outline; variety of exterior surface materials and ornament inventively handled; notable for interior "living-hall" and woodwork; important.

39 Manning Street.

Barus & Holley Hall, c. 1960. Tall, modern office, laboratory and classroom building of brick and concrete with lower wing to north.

185 Hope Street.

Stable of the Campbell house on Waterman Street, 1877, now remodelled as apartments.

190 Hope Street.

John A. Mitchell house (now Marston Hall, Brown University), 1865-1867. Two storeys under mansard roof, clapboarded; restrained classical detailing--quoining, Tuscan entrance porch, aedicular centre window in roof; mansarded stable in rear.

141 Waterman Street. Horatio Campbell house, 1877. Two storeys, clapboarded, beneath high, angular mansard roof; towers, elaborate trim, porches and dormers, bays, iron cresting; high Second Empire style.

193 Hope Street.

Robert Lippitt house, by Thomas A. Tefft, 1854. Three storeys, hip-roofed; brick with wood trim; quiet, correct Italianate detailing in palazzo style; stable building by Tefft to the east; important.

198-200 Hope Street. First Governor Henry Lippitt house, c. 1855-1857. Threestorey hip-roofed double house of "T" plan; brick with wood trim in the Victorian Italianate bracketed style; deep cornice, arcaded and columned porches, hoods over windows; extensive stables etc. to the west.

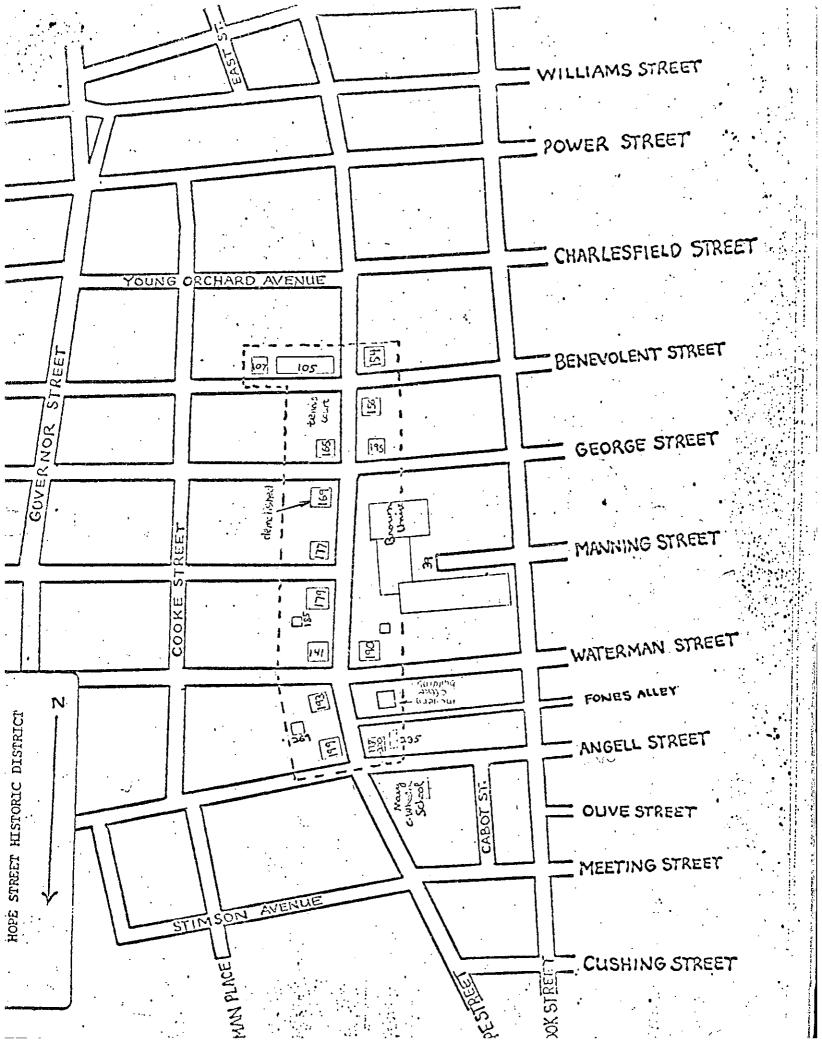
199 Hope Street.

Second Governor Henry Lippitt house, by Henry Childs, c. 1863. Three storeys, hip-roofed; brick with wood and brownstone trim of Victorian Italianate style, elaborated; central front pediment, bays on sides, quoining, wall panelling, elliptical columned entrance porch, aedicular window over porch; highly-decorated, intact interior; very important.

9.	MAJOR	BIBLIOGRAPHICAL F	EFERENCES			St. C. St. St.		2.44
	Cady	. John Hutchins	: The Civi	o and	Δ ~	chitectural Developm	ant of Dece	
	C	dence. 1636-1950	(Providence	e. Pho	de	Island, 1957), pp.	73 111 11.	1 <u>-</u>
·	<u>ה</u>	152, 187, 188, 2	00. 211. 25	1. 276		1919119 1221/2 bb.	אב פודו פרו	·,
	Glas	s, Anita: Earl	y Victorian	Domes	ti	c Architecture on Co	llege Hill	- •
	(Unpublished thi	s for M. A.	degre	e,	Brown University, P	rovidence,	
	Н	Rhode Island, 19	960).					
Ì	Litt	le, Margaret Rut	h: The Arc	hitect	ur	e of a Lamented Geni	us, Thomas	
	A To	lexander Teilt	(Unpublishe	d thes	is	for M. A. degree, B	rown Univer	sity,
		rovidence, Rhod	e Island, 1	.9(1),	рp	• 30, 50.		
10	GEOG	RAPHICAL DATA	2	- + \$ Z + .			1 1 1 1 1	er Company's
		LATITUDE AND LONGIT				LATITUDE AND LONGI DEFINING THE CENTER P		
•					R	OF LESS THAN	TEN ACRES	
•	CORNER	LATITUDE Degrees Minutes Seconds	LONGITU		-	LATITUDE	LONGITUD	<u> </u>
Ì	NW	71° 73, 75°59				Degrees Minutes Seconds	Degrees Minutes	Seconds
	ŊE	49. 49. 42.43		1				
-	SE	41° 49'27.78					Commence of the	
	SW	1:10 1:9.27.85	71 ° 23 ·	<u> 50. 20</u>			. * * .	
	LIST ALL	STATES AND COUNTIE	S FOR PROPERT	ES OVER	<u></u>	PING STATE OR COUNTY BOU	NDAPIES .	
	STATE:		,	CODE	c	OUNTY "	*	CODE
•		,	Straight Free La	ļ	1			
Ì	STATE:	÷.	•	CODE	c	OUNTY:		CODE
	·	· · ·				<u> </u>		
j	STATE:	• '	£ 1	CODE	c	OUNTY:	•	CODE
		•	• .	· !	1		· · · · · · · · · · · · · · · · · · ·	l
•	STATE:	•	•	CODE	۲ ا	OUNTY: " "	·	icone
111	FORM	PREPARED BY	i e same i e e e e e e e	<u> </u> 2008 00	1			SARRE GAR
		D TITLE: Mrs. Geo	rge E. Down	ing C	22	iman: Richard R. Us	nnington Co	**************************************
· [sultant:	B. Christo	oher Be	ים. פחו	s, Surveyor-Researche	errugeou, co	n-
.	ORGANIZ T	ATION hode Island His	torion1 Pro	- ^			•	3.000
		AND NUMBER:	COFICAL Fre	servati	LOI	1 Commission	April 13,	1972
. (ohn Brown House	. 52 Power S	Street				,
ł	CITY OR	· · · · · · · · · · · · · · · · · · ·			51	ATE		CODE
i	P	rovidence	•	-		Rhode Island, 02906		.44
12.	STATE	LIAISON OFFICER C	ERTIFICATION	d: 5 104		NATIONAL REGISTER	VERIFICATION	
		′′		,				
	As the	designated State Liais	on Officer for th	e Na-			Same Same	
	tional	Historic Preservation	Act of 1966 (Publ	ic Law		I hereby certify that this prop		n the
-), I hereby nominate th				National Register,	الهجرم المحادثة فا	`.'-
.		National Register and				n in the second of the second	to the second	
-		ted according to the cr	•			1. *** ********************************		
		y the National Park Se of significance of this r	i i	menaea		Chief, Office of Archeology a	nd Historic Pres	ervation
		ational [State	*	. СП., ,		The will red they are	egni e stav	·
_ ,	$\mathcal{A}^{T}_{i_1}$.		Articles of	· · · ·		the state of the s	John to be to the set	-1,
٠ ا			ner i er i filozofi. Ha	: 3	-	Date	<u> </u>	}
	Name	The state of the s	2 - 13	·		ATTEST:		
]	· •		*	,			inn = r egi	
	Title		·				"	
		•				Keeper of The Nat	ional Register	
- 1					A	• • • • • • • • • • • • • • • • • • • •		l

HOPE STREET HISTORIC DISTRICT

The boundary of the HOPE STREET HISTORIC DISTRICT runs south along the eastern lot lines of the lots on the east side of Hope Street from the center of Angell Street to the center of Benevolent Street (including the entire structure located at 269 Angell Street, Plat 13, Lots 67, 185, 186); then west along the center of Benevolent Street to the western lot line of 156 Hope Street (Plat 13, Lot 126); then north along the western lot lines of 156 Hope Street and 195 George Street (Plat 13, Lots 126 and 125) to the center of George Street; then east along the center of George Street to the center of Hope Street; then north along the center of Hope Street to the southern lot line of 190 Hope Street (Plat 13, Lot 85); then west along the southern lot line of 190 Hope Street to the western lot line of 190 Hope Street; then north along the western lot lines of Plat 13, Lots 85, 265, 266, 61 and 60 to the center of Angell Street; then east along the center of Angell Street to the eastern lot line of 199 Hope Street (Plat 13, Lot 185).





NATIONAL REGISTER OF HISTORIC PLACES PROPERTY PHOTOGRAPH FORM

Rhode Island	
Providence	
FOR NPS USE ON	ILY
ENTRY NUMBER	DATE

(Type all entries - attach to or enclose	with photograph)	ENTRY NUMBER	DATE			
1. NAME			1			
COMMON: Hope Street Historic Distri	ct.					
AND/OR HISTORIC:						
2. LOCATION						
the south to its intersection of the south to its intersection of the providence	ts intersection won with Angell St	with Benevolent St treet at the north	reet a			
Rhode Island	CODE COUNTY:	dence	00			
3. PHOTO REFERENCE						
Рното сверитEric Hertfelder						
DATE OF PHOTO: 1972			-			
John Brown House, 52 Power S	cal Preservation Street, Providence	Commission, ce. Rhode Island.	02906			
4. IDENTIFICATION						
DESCRIBE VIEW, DIRECTION, ETC.	,					
Second Governor Henry Lippit	tt House at 100 H	Iona Street by Ua				

Second Governor Henry Lippitt House at 199 Hope Street, by Childs, c. 1863: detail of entrance porch.



NATIONAL REGISTER OF HISTORIC PLACES PROPERTY PHOTOGRAPH FORM

TATE	
Rhode Island	
OUNTY	
Providence	
FOR NPS USE ON	ILY
ENTRY NUMBER	DATE

	(Type all entries - attach to or enclose wit	h phot	ograph)	ENTRY NUMBER	DATE	
1.	NAME				1	
-	COMMON: Hope Street Historic District					
	AND/OR HISTORIC:					
2.	LOCATION					
	the south to its intersection	inter with	section w	ith Benevolent St	reet a	
	Providence					
	STATE:	ODE	COUNTY:		COD	
	Rhode Island	14	Provid	dence	007	
3.	HOTO REFERENCE		11001	·	1 00	
	рното скеріт: В. Christopher Bene					
	DATE OF PHOTO:April, 1972					
4	John Brown House, 52 Power Stre	Pres	ervation (Providence	Commission, e. Rhode Island.	02906	
	DESCRIBE VIEW, DIRECTION, ETC.					
	View from the north-west of par the Sprague-Hidden residence, r	numbe	red 151 Ho	pe Street and 10	gs of -107	



NATIONAL REGISTER OF HISTORIC PLACES PROPERTY PHOTOGRAPH FORM

STATE			
Rhode Island			
COUNTY			
Providence			
FOR NPS USE ON	LY		
ENTRY NUMBER	DATE		

(Type all entries - attach to or e	enclose with photograph)	ENTRY NUMBER	DATE
1. NAME	3 7 7		
COMMON:Hope Street Historic Dis	strict		
AND/OR HISTORIC:	301100		
2. LOCATION			
the south to its intersective or town: Providence	rom its intersection we ction with Angell Str	ith Benevolent St eet at the north	reet a
Rhode Island	CODE COUNTY:	ence	СОВ
PHOTO REFERENCE	1 44 1		007
РНОТО СВЕДІТ: Eric Hertfelder			
DATE OF PHOTO: 1972			
John Brown House, 52 Pow JENTIFICATION	storical Preservation er Street, Providence	Commission, Rhode Island, 02	2906
DESCRIBE VIEW, DIRECTION, ETC.	<u> </u>		
John A Mitchell house at south-east.	190 Hope Street, 1865	6-1867: view from	the



UNITED	STATES	DEPA	RTMEN	T OF	THE	INTERIC
7	NATI	ONAL	PARK	SERV	CE	

NATIONAL REGISTER OF HISTORIC PLACES

PROPERTY PHOTOGRAPH FORM

(Type all entries - attach to or enclose with photograph)

Providence	
FOR NPS USE ON	ILY
ENTRY NUMBER	DATE

Rhode Island

COMMON: Hope Street Historic District AND/OR HISTORIC:

I. NAME

Z

ш

2. LOCATION STREET AND NUMBER: Hope Street, from its intersection with Benevolent Street at

CITY OR TOWN: Providence STATE:

PHOTO REFERENCE

4. IDENTIFICATION

DATE OF PHOTO: 1972

Rhode Island

DESCRIBE VIEW, DIRECTION, ETC.

PHOTO CREDIT: Eric Hertfelder

NEGATIVE FILED AT: Rhode Island Historical Preservation Commission,

the south to its intersection with Angell Street at the north

CODE

11/1

Providence

STATE

007

CODE

John Brown House, 52 Power Street, Providence, Rhode Island. 02906

John A. Mitchell house at 190 Hope Street: stable building at the rear seen from the south-east.

COUNTY:



NATIONAL REGISTER OF HISTORIC PLACES PROPERTY PHOTOGRAPH FORM

NLY
DATE

1. N	AME .				1
c	common: Hope Street Historic District	5			
	ND/OR HISTORIC:		2000 400		
2. L	DCATION				
3	the south to its intersection				eet at
c	ITY OR TOWN:				
1	Providence				
s	TATE:	CODE	COUNTY:		COD
	Rhode Island	lili	Provid	dence	007
3. PH	HOTO REFERENCE ,	1			,
Р	ното скеріт: В. Christopher Bene				
Б	ATE OF PHOTO: April, 1972				
1	John Brown House, 52 Power St				2906
4. ID	ENTIFICATION			-	
0	ESCRIBE VIEW, DIRECTION, ETC.				
	Horatio Campbell house at 141 on the west side of the house		rman Street	, 1877: top of to	wer



NATIONAL REGISTER OF HISTORIC PLACES PROPERTY PHOTOGRAPH FORM

north-east.

STATE				
Rhode Island				
COUNTY				
Providence				
FOR NPS USE ON	ILY			
ENTRY NUMBER	DATE			

	2222		-	FUR NPS USE ON	ILY	
	(Type all entries - attach to or enclose	with pho	otograph)	ENTRY NUMBER	DATE	
1. NA						
cc	ommon: Hope Street Historic Distric	+				
AN	ND/OR HISTORIC:	, 0				
	CATION					
CI	the south to its intersection of the south to its intersection of the providence	ts inte	ersection was Angell Str	vith Benevolent S reet at the north	treet a	
	Rhode Island	CODE	COUNTY:	lenco	CODE	
	OTO REFERENCE ,	1 44	110010	ence	007	
РН	ото скерит:В. Christopher Bene					
DA	DATE OF PHOTO: April. 1972					
4. IDE	John Brown House, 52 Power Street, Providence, Rhode Island, 02906					
DE	Horatio Campbell house at 141 north-east.	L Water	man Street	, 1877: view from	the	



PROPERTY PHOTOGRAPH FORM

Rhode Island	
COUNTY	
Providence	
FOR NPS USE ON	LY
ENTRY NUMBER	DATE


	(Type all entries - attach to or enclose	with phot	ograph)	ENTRY NUMBER	DAT
1. N	AME				
-	COMMON: Hope Street Historic Distric	t.			
^	AND/OR HISTORIC:				
2. L	OCATION .		•	***************************************	
_	the south to its intersection Try or town: Providence	s inter with A	section wi ngell Stre	th Benevolent Street at the north	reet a
5	Rhode Island	CODE	county: Provide	nce	co
3. PI	HOTO REFERENCE				
P	ното скеріт: Eric Hertfelder		74		
	ATE OF PHOTO: 1972				
-	John Brown House, 52 Power St	cal Pres	servation	Commission, Rhode Island, 02	2906
	ENTIFICATION			<i>-</i>	.,,00
0	ESCRIBE VIEW, DIRECTION, ETC.				
	Esther Baker house at 179 Hope view from the south-west.	Street	t, by Ston	e & Carpenter, 18	382:



NATIONAL REGISTER OF HISTORIC PLACES PROPERTY PHOTOGRAPH FORM

STATE	
Rhode Island	
COUNTY	
Providence	
FOR NPS USE ON	LY
ENTRY NUMBER	DATE

	(Type all entries - attach to or enclose	with pho	tograph) —	ENTRY NUMBER	DATE
1. N	NAME				
100000000000000000000000000000000000000	соммом: Hope Street Historic Distric	t			
	AND/OR HISTORIC:				
***************	OCATION				
	the south to its intersection	ts inte	ersection v	with Benevolent St	treet a
Ī	CITY OR TOWN:	WI UII P	INSETT DOLE	set at the north	
	Providence				
	Rhode Island	CODE	county: Provide	ence	007
3. P	HOTO REFERENCE				1 001
F	рното свеми: Eric Hertfelder				
0	DATE OF PHOTO: 1972				
	John Brown House, 52 Power St	al Pres	ervation C	Ommission,	906
	DENTIFICATION			milodo Ibilanki, oz	.700
1	DESCRIBE VIEW, DIRECTION, ETC.				
	Amos Smith-Rollin Matteson ho Upjohn, c. 1860: view from the	use at e south	169 Hope S -west.	treet, by Richard	



UNITED	STATES DEP	ARTMEN	IT OF	THE	INTERIOR
G.	NATIONA	L PARK	SERV	CE	

NATIONAL REGISTER OF HISTORIC PLACES

PROPERTY PHOTOGRAPH FORM

TATE	
Rhode Island	
OUNTY	
Providence	
FOR NPS USE ON	LY
ENTRY NUMBER	DATE

(Type all entries - attach to or enclose w	vith pho	tograph) —		
1. NAME				1
COMMON: Hope Street Historic District				
AND/OR HISTORIC:				
2. LOCATION				
the south to its intersection city or town: Providence	inte: with	rsection with	th Benevolent St eet at the north	reet at
STATE:	CODE	COUNTY:	,	COD
Rhode Island	44	Provider	nce	007
PHOTO REFERENCE				
рното скеріт: В. Christopher Bene				
DATE OF PHOTO: ADril, 1972				7.
NEGATIVE FILED AT: Rhode Island Historic	ol Dwo		laumd 1	

4. IDENTIFICATION DESCRIBE VIEW, DIRECTION, ETC.

> First Governor Henry Lippitt house at 198-200 Hope Street, c. 1855-1857: east front.



NATIONAL REGISTER OF HISTORIC PLACES

PROPERTY PHOTOGRAPH FORM

(Type all entries - attach to or enclose with photograph)

STATE	
Rhode Island	
COUNTY	
Providence	
FOR NPS USE ON	LY
ENTRY NUMBER	DATE

	COMMON: Hope Street Historic District	
	AND/OR HISTORIC:	
2.	LOCATION	
	the south to its intersection with Angell Street at the north	et a
	Providence	
	Rhode Island code County: Rhode Island Providence	0
3.	PHOTO REFERENCE	.,
	PHOTO CREDIT: B. Christopher Bene	
	DATE OF PHOTO: April, 1972	
	John Brown House, 52 Power Street, Providence, Rhode Island, 0290	06
43	IDENTIFICATION	
	Robert Lippitt house at 193 Hope Street, by Thomas A. Tefft, 1852 view from the north-west.	16



R.LIPHITT'S HOUSE
PROVIDENCE
TATERS, Arch

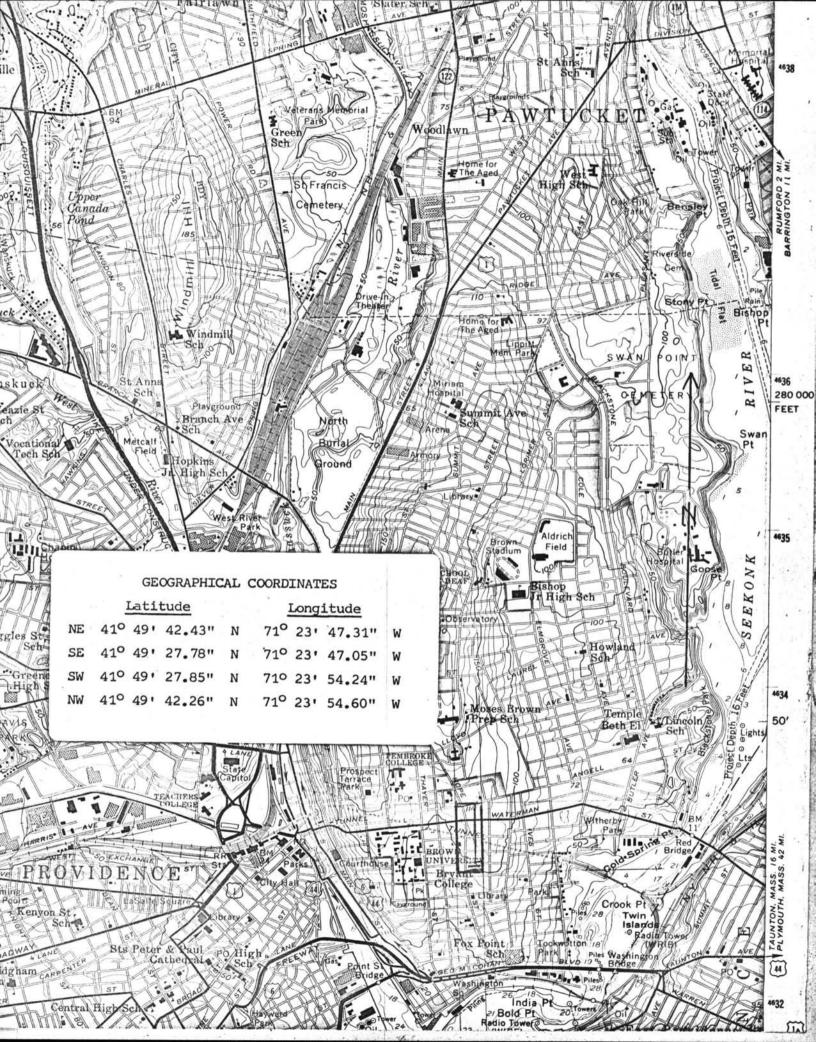
PROPERTY PHOTOGRAPH FORM

Rhode Island

COUNTY
Providence

FOR NPS USE ONLY

(m	· · · · · · · · · · · · · · · · · · ·	- ON IN 5 03E 0	NLI
(Type all entries - attach to or en	close with photograph)	ENTRY NUMBER	DAT
I. NAME			
COMMON: Hope Street Historic Dis	trict		•
AND/OR HISTORIC:	01100		M
2. LOCATION			3
the south to its intersective or town: Providence	om its intersection ction with Angell St	with Benevolent Street at the north	treet
Rhode Island	code county:	dence	cor
3. PHOTO REFERENCE	•	461166	00
Рното скеріт: Brown University Arch	ives		
DATE OF PHOTO: Copy negative: April	1072		
REGATIVE FILED AT: Brown University	Archives, John Hay I	ihrama Passa	
University, Provi	dence. Rhode Island	O2012	
	TO T	- UE 712	
DESCRIBE VIEW, DIRECTION, ETC.	-		
Robert Lippitt house at original perspective renewest) by the architect; to-day.	HELLING OF THE POSSES	/	

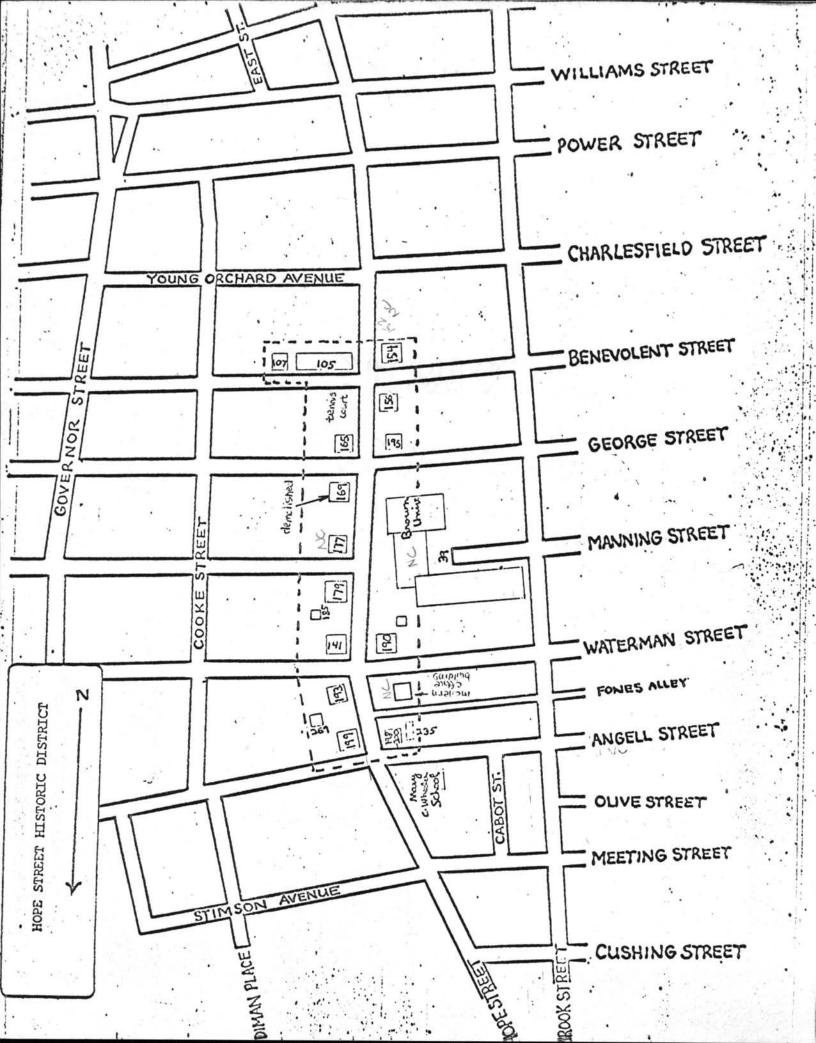


Form	10-301
	1968)

NATIONAL REGISTER OF HISTORIC PLACES PROPERTY MAP FORM

Rhode Island	1
Providence	
FOR NPS USE O	NLY
ENTRY NUMBER	DATE

				TOK HT 3 OSE O	1111
	(Type all entries - attach to or encl	ose with	map)	ENTRY NUMBER	DAT
I. NAM	E				
COM	MON: Hope Street Historic Distric	t		•	
	O/OR HISTORIC:			-	
2. LOC	ATION				
STR	the south to its intersection				et at
CIT	Y OR TOWN:				
	Providence			1.	
STA	TE:	CODE	COUNTY:	#1#F	COD
	Rhode Island	44	Providence		007
3. MAP	REFERENCE				
sou	U. S. Geological Survey				
SCA	LE: 1: 24,000				
DAT					
4. REQI	UIREMENTS			-	
	BE INCLUDED ON ALL MAPS 1. Property broundaries where required. 2. North arrow. 3. Latitude and longitude reference.			•	



Form	10-301
	1969)

NATIONAL REGISTER OF HISTORIC PLACES PROPERTY MAP FORM

(Type all entries - attach to or enclose with map)

1. Property broundaries where required.

3. Latitude and longitude reference.

2. North arrow.

STATE	
Rhode Island	
COUNTY	
Providence	
FOR NPS USE ON	LY
ENTRY NUMBER	DATE

(x) po an emileo anach i	o or encrose with map)		
1. NAME		L	
COMMON: Hope Street Historic	District		
AND/OR HISTORIC:			
2. LOCATION			
the south to its intersection	from its intersection on with Angell Street	n with Benevolent at the north	Street at
Providence			
Rhode Island	CODE COUNTY:	Providence	007
3. MAP REFERENCE			
source: Rhode Island Historica 52 Power Street, Prov	al Preservation Commis idence, Rhode Island	ssion 02906	
SCALE:			
DATE: May, 1972			
4. REQUIREMENTS			
TO BE INCLUDED ON ALL MAPS			