Form 10-300 (July 1969)

UNITED STATES DEPARTMENT OF THE INTERIOR NATIONAL PARK SERVICE

NATIONAL REGISTER OF HISTORIC PLACES INVENTORY - NOMINATION FORM

STATE:	
Rhode Island	
COUNTY:	
Providence	
FOR NPS USE O	NLY
ENTRY NUMBER	DATE

	(Type all ent	ries – complete ap							
Þ	IAME								
	common: Whitman Farm						<u> </u>		9.000
		· · · · · · · · · · · · · · · · · · ·							
	AND/OR HISTORIC: Wi	insor-Swan-Whit	tman F	Parm					
	OCATION : 665								930
	L16 Eaton Str	eet				· ·			
	CITY OR TOWN: Providence							<u> </u>	
.	Rhode Island,	02918		CODE	COUNTY:	Lden ce		007	
c	LASSIFICATION			<u> </u>		-0000		1 001	32000
	CATEGORY (Check One)	, ,	OWNER	SHIP		STATUS	l l	CCESSIBLE	
İ	District 🔯 Building	a C Public	Public	Acquisiti	nn:	込 Occupied		Yes:	
- 1	Site Structur	, o i	1	n Proc		Unoccupied	l	Restricted	1
	☐ Object	☐ Both		Being (Considered	Preservation	wark 🗆	Unrestricted	١
٠						In progres	1 🕁	No	
Ī	PRESENT USE (Check One	or More as Appropriate)	, 1	<u>-</u>					-
	Agricultural 🔲		☐ Park	-	·	Transportation		omments	-
	Commercial	Industrial (Privo			Other (Specify)		···········	
- 1				ite Kesider	100				
	Educational [Relig		1C8		٠		7
	☐ Educational ☐ ☐ ☐ ☐ ☐ ☐ ☐ ☐ ☐ ☐ ☐ ☐ ☐ ☐ ☐ ☐ ☐ ☐ ☐	Military -		ious	·	· (Specify)	·		_
	Entertainment WNER OF PROPERTY	Military -	Relig	ious		· · · · · · · · · · · · · · · · · · ·			_
	Entertainment	Military	Relig Scien	pious Itific					
<u> </u>	Entertainment WNER OF PROPERTY WNER'S NAME:	Museum [Relig Scien	pious Itific		, come (specify)			
20	WNER OF PROPERTY. WNER'S NAME: Prescott Whitn STREET AND NUMBER: L:16 Eaton Stre	Museum [Relig	pious Hific	STATE:		2018	CODE	
0	WNER OF PROPERTY WNER'S NAME: Prescott Whitn STREET AND NUMBER: L:16 Eaton Stre	Museum [Museum] man	Relig Scien	pious Hific	STATE:	e Island, O	2918	CODE	-
0	WNER OF PROPERTY WNER OF PROPERTY WNER'S NAME: Prescott Whitn STREET AND NUMBER: L:16 Eaton Stre CITY OR TOWN: Providence OCATION OF LEGAL DE	Museum [Museum [Man [Relig	pious Hific	STATE:		2918	CODE	
0	WNER OF PROPERTY WNER'S NAME: Prescott Whitn STREET AND NUMBER: L:16 Eaton Stre	Museum [Museum [Man [SCRIPTION [DEF DEEDS, ETC:	Relig	pious Hific	STATE:		2918	CODE	
0	Entertainment WNER OF PROPERTY DWNER'S NAME: Prescott Whitn STREET AND NUMBER: L:16 Eaton Stre EITY OR TOWN: Providence OCATION OF LEGAL DE OURTHOUSE, REGISTRY O Providence Cit	Museum [Museum [Man eet ESCRIPTION F DEEDS, ETC: CV Hall	Relig	pious Hific	STATE:		2918.	CODE	COCC
0	Entertainment WNER OF PROPERTY WNER'S NAME: Prescott Whitn STREET AND NUMBER: 1:16 Eaton Stre ITY OR TOWN: Providence OCATION OF LEGAL DE OURTHOUSE, REGISTRY O Providence Cit	Museum [Museum [Man eet ESCRIPTION F DEEDS, ETC: CV Hall	Relig	pious Hific	STATE:		2918.	CODE	COOC
0	Entertainment WNER OF PROPERTY WNER'S NAME: Prescott Whitn STREET AND NUMBER: 1:16 Eaton Stre Ity or town: Providence OCATION OF LEGAL DE OURTHOUSE, REGISTRY O Providence Cit STREET AND NUMBER: Dorrance Stree ITY OR TOWN:	Museum [Museum [Man eet ESCRIPTION F DEEDS, ETC: CV Hall	Relig	pious Hific	STATE: Rhod	e Island, O		CODE	COCOLA
0 0	Entertainment WNER OF PROPERTY WNER'S NAME: Prescott Whitn STREET AND NUMBER: 1:16 Eaton Stre ITY OR TOWN: Providence OCATION OF LEGAL DE OURTHOUSE, REGISTRY O Providence Cit	Museum [Museum [Man eet ESCRIPTION F DEEDS, ETC: CV Hall	Relig	pious Hific	STATE: Rhod			-114	COCCA
	WNER OF PROPERTY WNER OF PROPERTY WNER'S NAME: Prescott Whitn STREET AND NUMBER: L:16 Eaton Stre EITY OR TOWN: Providence OCATION OF LEGAL DE OURTHOUSE, REGISTRY O Providence Cit TREET AND NUMBER: Dorrance Stree ITY OR TOWN: Providence	Museum [Museum [Man eet ESCRIPTION F DEEDS, ETC: TV Hall et at Washingto	Relig	pious Hific	STATE: Rhod	e Island, O		CODE	COONTY
0 0 2 0	WNER OF PROPERTY WNER OF PROPERTY DWNER'S NAME: Prescott Whitn STREET AND NUMBER: L:16 Eaton Stre L:16 Eaton Stre L:16 Eaton Stre DORATION OF LEGAL DE OURTHOUSE, REGISTRY OF Providence Cit TREET AND NUMBER: DORTANCE Stree ITY OR TOWN: Providence EPRESENTATION IN EXI	Museum [Museum [Man eet ESCRIPTION F DEEDS, ETC: TV Hall et at Washingto	Relig	pious Hific	STATE: Rhod	e Island, O		CODE	COCA
0 0 1 0 1 0 1 1 0 1 1	Entertainment WNER OF PROPERTY DWNER'S NAME: Prescott Whitn STREET AND NUMBER: L:16 Eaton Stre L:16 Eaton Stre Dorovidence OCATION OF LEGAL DE OURTHOUSE, REGISTRY OF Providence Cit TREET AND NUMBER: Dorrance Stree ITY OR TOWN: Providence EPRESENTATION IN EXI	Museum [Mus	Relig	pious Hific	STATE: Rhod	e Island, O		CODE	FO
R	WNER OF PROPERTY WNER OF PROPERTY WNER'S NAME: Prescott Whitn STREET AND NUMBER: L:16 Eaton Stre I:16 Eaton Stre ITY OR TOWN: Providence OCATION OF LEGAL DE OURTHOUSE, REGISTRY OF Providence Cit TREET AND NUMBER: Dorrance Stree ITY OR TOWN: Providence EPRESENTATION IN EXITLE OF SURVEY: Not so represe	Museum [Mus	Relig	reet	STATE: Rhod	e Island, O	2903	CODE	COONTY:
0	Entertainment WNER OF PROPERTY DWNER'S NAME: Prescott Whitn STREET AND NUMBER: L:16 Eaton Stre L:16 Eaton Stre Dorovidence OCATION OF LEGAL DE OURTHOUSE, REGISTRY OF Providence Cit TREET AND NUMBER: Dorrance Stree ITY OR TOWN: Providence EPRESENTATION IN EXI	Museum [Mus	Relig	pious Hific	STATE: Rhod	e Island, O		CODE	Z I R
	WNER OF PROPERTY WNER OF PROPERTY WNER'S NAME: Prescott Whitn STREET AND NUMBER: l:16 Eaton Stre I:16 Eaton Stre ITY OR TOWN: Providence OCATION OF LEGAL DE OURTHOUSE, REGISTRY O Providence Cit ITREET AND NUMBER: Dorrance Stree ITY OR TOWN: Providence EPRESENTATION IN EXI ITLE OF SURVEY: Not so represe	Museum [Mus	Relig	reet	STATE: Rhod	e Island, O	2903	CODE	NTRY NUMB
0 2 0 1 0 D	WNER OF PROPERTY WNER OF PROPERTY WNER'S NAME: Prescott Whitn STREET AND NUMBER: l:16 Eaton Stre I:16 Eaton Stre ITY OR TOWN: Providence OCATION OF LEGAL DE OURTHOUSE, REGISTRY O Providence Cit ITREET AND NUMBER: Dorrance Stree ITY OR TOWN: Providence EPRESENTATION IN EXI ITLE OF SURVEY: Not so represe	Museum [Mus	Relig	reet	STATE: Rhod	e Island, O	2903	CODE	Z I R
0	WNER OF PROPERTY WNER OF PROPERTY WNER'S NAME: Prescott Whitn STREET AND NUMBER: L:16 Eaton Stre L:16 Eaton Stre CATION OF LEGAL DE OURTHOUSE, REGISTRY O Providence Cit STREET AND NUMBER: DOTTANCE Stree ITY OR TOWN: Providence EPRESENTATION IN EXITILE OF SURVEY: Not so represe ATE OF SURVEY: EPOSITORY FOR SURVEY	Museum [Mus	Relig	reet	STATE: Rhod	e Island, O	2903	CODE	NTRY NUMB
2 0 m 0 R	WNER OF PROPERTY WNER OF PROPERTY WNER'S NAME: Prescott Whitn STREET AND NUMBER: L:16 Eaton Stre L:16 Eaton Stre CATION OF LEGAL DE OURTHOUSE, REGISTRY O Providence Cit STREET AND NUMBER: DOTTANCE Stree ITY OR TOWN: Providence EPRESENTATION IN EXITILE OF SURVEY: Not so represe ATE OF SURVEY: EPOSITORY FOR SURVEY	Museum [Mus	Relig	reet	STATE: Rhod	e Island, O	2903	CODE	NTRY NUMB
	Entertainment WNER OF PROPERTY DWNER'S NAME: Prescott Whitn STREET AND NUMBER: L:16 Eaton Stre L:16 Eaton Stre Dorovidence OCATION OF LEGAL DE OURTHOUSE, REGISTRY OF Providence Cit TREET AND NUMBER: Dorrance Stree ITY OR TOWN: Providence EPRESENTATION IN EXI ITLE OF SURVEY: Not so represe ATE OF SURVEY: EPOSITORY FOR SURVEY TREET AND NUMBER:	Museum [Mus	Relig	reet	STATE: Rhod	e Island, O	2903	CODE	NTRY NUMB

•	•	•
ſ	T	1
r	۲	1
	_	
2	_	
ţ	,	,
-	_	1
;	ζ	,
¢	_	=
(_)
-		1
-	_	-
(_)
2	Z	-
L	,	•

				(Check One)		
	X Excellent	☐ Good	☐ Fair	Deteriorated	Ruins	☐ Unexposed
CONDITION		(Check Or	1e)		· (Che	rck One) '
	☐ Alter	ed	🕅 Unaltered	1	Moved.	🛣 Original Site

The Whitman Farm property, once the centre of extensive agricultural lands, but now reduced to the site of the homestead and some small outbuildings, is in a north-western part of the city of Providence, where it is now surrounded by closely-spaced dwelllings erected after World Wars I and II and near the campus of Providence College (whose acreage was once also neighbouring farmland). The fenced, well caredfor and small site facing on busy Eaton Street includes the farmhouse, a wagon-shed, a one-room schoolhouse, a corncrib-cum-hennery structure, a workshop-shed and a small, ornamentally-covered well-head; the cattle and horse barn once across Eaton Street disappeared long ago. While the little early XIX-Century schoolhouse is of much interest, the homestead itself is of course the most important survivor in this contained complex.

The house dates from about 1750 or slightly earlier (at least its site was recorded as being owned by Olney Winsor in 1753, who probably was already living on the property) in its central core, but an important addition was made across the north end--now forming the entrance front of the house--c. 1800-1810, and an ell was extended from the south apparently at the same time or shortly thereafter. So, the whole is made up of three distinctly separate but conjoined parts, best noticed as one views the structure from the south-east. The earliest part (now the middle portion) is one storey and a half in height, timber-framed above a stone cellar, gable-roofed with ridge running north-south, and claphoarded. In plan it has four rooms (one now divided in two) around a central chimney which serves an angled or corner fireplace in each room. One cannot to-day determine the original uses of these four rooms ... for example, which was the kitchen; but presumably there were a kitchen, a parlour or keeping-room and two bedchambers. These are now used as a sitting-room, a dining-room and three bedchambers. A hathroom has been inserted in a corner of one of them and clothes-cuphoards built out into another, concealing within these conveniences two of the original nine-over-nine-sashed windows that now face aupon a wall or a passage of the later front and rear additions. In the deep cellar below this old core of the house is the extremely massive houlder-and-mortar base of the centre chimney; above, and under its gable roof, which is plastered internally and has a western dormer, is additional sleeping-space.

In the early 1800's a two-and-one-half-storey, three-bay-wide, one-room-deep addition with one end chimney was built across the north end of the XVIII-Century house, providing it with a new (north) main entrance, hallways opening to two rooms on the first floor and three on the second, and a garret. This higher addition is also gable-roofed, though its ridge runs east-west while that in the older part of the house runs, as mentioned, north-south. At the same time, or nearly the same time, a one-storey gabled ell, to contain a new kitchen, was stretched out from the rear (south) of the old dwelling. This has not

(See Continuation Sheet 1.)

. Form 10-300a (July 1969)

UNITED STATES DEPARTMENT OF THE INTERIOR NATIONAL PARK SERVICE

NATIONAL REGISTER OF HISTORIC PLACES INVENTORY - NOMINATION FORM

(Continuation Sheet) -1

Rhode Island	
Providence	
FOR NPS USE ON	LY
ENTRY NUMBER	DATE

(Number all entries)

7. Description.

as high a roof-ridge as the original structure, nor is it as wide; it has an inside end chimney which served the cooking-hearth and, later, stoves. At some time this ell was widened on its east side by about two feet, given a small pent from the roof over this two-foot stretch and also given a plain, shallow, shed-roofed porch along that side. None of these progressions in the house's size and shape is to be seen from Eaton Street, where it presents a symmetrical, two-storey, three-hay entrance elevation.

On its exterior the Whitman house shows the plainest of white-clap-boarded walls, the only trim being minimal eaves- and gable-cornices, the capping-cornices on the plain protruded window enframements, the architrave-and-cornice surround of the six-panelled front door and its five-pane transom. Windows are generally of six-over-six sash, though some sash surviving in windows (blocked-up in cupboards) of the XVIII-Century dwelling core have more and smaller panes, and window sash (possibly re-used or brought from elsewhere) in the kitchen ell are varied, including one opening with a twelve-over-eight arrangement of panes.

Interior trim is in general simple and economically used, too. In the old centre portion of the house the four corner fireplaces are nearly the only adornments of its four rooms: two of these have bolection mouldings surrounding the hearth openings with panels and shallow cuphoard onenings above; the other two have simple mantels surmounted by shallow shelves. In this part of the house there is wainscoting of wide, horizontal boarding topped by a moulded rail. (One room, a present sittingroom, in this old portion was given "up-to-date" decor in the form of Greek Revival trim in its simplest, carpenter-executed style for its two windows, probably in the 18/0's.) Old wide-board flooring is still in several of the rooms of both the earlier and later parts of the house. Staircases are--both fore and aft--enclosed and rather cramped. The frontal, 1800's section has two fine Federal mantels in the west rooms of the first and second floors, that on the first floor featuring fluted half-columns and both having crisp, angular mouldings along their mantelshelves.

The house is in an intact, well-maintained condition and shows its history. The only changes made over a long period are minor: the upper part of the centre chimney had to be rebuilt in recent decades; fireplace openings in the centre and rear parts have been closed; a bathroom has been inconspicuously inserted; electricity was not installed until 1922; and "new" flooringwas laid in the sitting-room, dining-room and two bed-rooms in 1932.

Besides the homestead itself, there still exist on this fragment of the farmland some subsidiary structures, although the original large barn (See Continuation Sheet 2.)

V	7
2	
C	
_	
۲	
C	
=	
۵	
⊢	
U	
2	_
_	
L	
Ŀ	
:	•

PERIOD (Check One or More as a	Appropriate) [] 16th Century	(X) 18th Century	20th Century
15th Century	☐ 17th Century	[X] 19th Century	
SPECIFIC DATE(S) (Il Applicabl	e and Known) C. 1750,	c. 1800-1810	
AREAS OF SIGNIFICANCE (Che	ck One or More as Appropria	6)	
Abor iginal	Education ·	Political .	Urban Planning
Prehistoric	Engineering	Religion/Phi.	🛣 Other (Specify)
☐ Historic	☐ Industry	losophy	Unusual remnant of
☐ Agriculture	☐ Invention	Science	early farm propert
☐ Architecture	Landscape	Sculpture	in XX-Century city
☐ Art	Architecture	Social/Human-	
Commerce	Literature	itorian	
Communications	Military	☐ Theater	
☐ Conservation	Music	☐ Transportation	

STATEMENT OF SIGNIFICANCE

The small, compact and picturesque group of dwelling, well-head, wagon-shed, corncrib, schoolhouse and workshop on the Whitman Farm land to-day constitutes one of the last vestiges of a farm property in the city of Providence, whose central area was once ringed by sizeable agricultural lands, all of which are now covered by dense residential and commercial development-usually without a trace of the original homesteads or dependencies.

The Whitman Farm has been traced back more than two hundred years to ownership by Olney Winsor in 1753, and the central part of the house would appear to be of about that date. Its considerable acreage at that time had as its southern boundary the Powdermill Turnpike (now Smith Street) and extended as far north as Admiral Street. Its western boundary was the present Sharon Street (once called Swan Avenue after later owners of the land), and on the east it ran to the present River Avenue. Eaton Street is one of the thoroughfares which now run (east to west) through this property, and the surviving farmhouse fronts directly on the sidewalk of this street, across which there remained into this century the old barn for horses and other livestock.

Later in the XVIII Century the property in its entirety passed into ownership of the Swan family, and in subsequent years and through several generations the large acreage became divided and shared by Swan offspring and heirs and those whom they married (including one Amasa W. Angell, who established a forge and wheelwright operation near the barn), though the homestead site with its close-by ancillary structures remained intact. From 1801 to 1839, two Misses Winsor of the former owning family ran behind their old home a "dame school" for girl students, of whom some were presumably boarders in the house. It is within this period--and probably c. 1810--that the house was enlarged at front and rear and that the schoolhouse to the south was erected. It is of interest to compare the modest Federal-style elegancies of the dwelling's additions to the strong trim mouldings and hold panels seen in its centre portion. In 1839 a large southern part of the property went to C. E. Swan, great-grandfather of the present owner, by whose will it was divided among his five children, a daughter receiving the homestead. From her (who married a Whitman) it has de-

(See Continuation Sheet 2.)

Form 10-300a (July 1969)

UNITED STATES DEPARTMENT OF THE INTERIOR NATIONAL PARK SERVICE

NATIONAL REGISTER OF HISTORIC PLACES INVENTORY - NOMINATION FORM

(Continuation Sheet)-2.

Rhode Island	. <u>. </u>
county Providence	
FOR NPS USE ON	LY
ENTRY NUMBER	DATE

(Number all entries)

7. Description.

across Eaton Street, as said, is gone. Close to the rear of the house is a well-head canonied by a somewhat "Gothick" wooden bonnet on four slim piers. There is a wide, gable-roofed wagon- and wood-shed near this, a corncrib to which a hennery has been attached, a one-room schoolhouse, a small workshop shed. Of these, the schoolhouse, dating from c. 1810, is the most interesting: its function was to house the private education of a small group of girls. It lies just back of the wagon- and wood-house, is of one storey and has a (east-west) gable roof, a plain doorway with transom lights, several windows (again, many-paned and perhaps re-used). It is rough-plastered inside from floor to ceiling and was heated by a primitive central iron stove which is still there, as are one or more of the old school benches. The present owner of the Whitman Farm has rejected offers to sell the schoolhouse to be re-erected and displayed elsewhere; so it remains, still to-day, a part of the small homestead property.

8. Significance.

scended to the present occupants, and thus has long been called the "Whitman Farm," even though land was eventually sold off for bungalows and small houses, and the barn disappeared, and farming operations consisted only in the operation of a hennery.


Except for the closing of some hearths and the replacement of the upper portion of the centre chimney, the dwelling has suffered little alteration. The outbuildings immediately adjacent, including the quaint schoolhouse, have been retained and maintained as well as the house itselfhas been. Thus, in the midst of closely-packed small homes of the 1920's-1930's and ranch-houses of later date, there still remains the architecurally interesting old Winsor-Swan-Whitman dwellingand its contents, protected in front by a decorous picket fence and sharing its site with the smaller outbuildings seen close to it as a grouping. Its like is not to be found elsewhere within the city. It is has been given thoughtful preservation, which should continue.

<u> </u>		Cross cerson ave				
- 1			,			
-	None.		حفاف ببني			,
٠			,			
			· <u>-</u>			- : 1
					•	i i
						'
. '		•	• •		•	
- 1			•			
1					arrage () and sign	
1						
10	GEOGRAPHICAL DATA					
\neg	LATITUDE AND LONGITUDE COORDINATES				STUDE COORDINATI	
. 1	DEFINING A RECTANGLE LOCATING THE PROPE	· · · · · · · · · · · · · · · · · · ·	- 1		POINT OF A PROPE N TEN ACRES	RTY .
	CORNER LATITUDE LONGITUDE	F	₹	ATITUDE	LONGITUDE	
ŀ					·	
۱ ا	Degrees Minutes Seconds Degrees Minutes Se	conds		Minutes Seconds		
ł	NW O , T	*	41 °	50 34.62	71 26 3	4.41"
ļ	NE O TO THE PROPERTY OF THE PARTY OF THE PAR	"]	-	- AF51	in the margin of e	.]
Ī	SE O O	• •	-	' ' '		
- 1	sw o · • o ·	.	-	i		
j	APPROXIMATE ACREAGE OF NOMINATED PROPERT	v: Les	s than	one acre		
ŀ	LIST ALL STATES AND COUNTIES FOR PROPERTIES			TE OR COUNTY BO	UNDARIES	
}	STATE:	CODE	COUNTY			CODE
ĺ	-					
				·		
	STATE:	CODE	COUNTY:			CODE
	, , ,			•	•	
	STATE:	CODE	COUNTY:			CODE
İ	-					
ŀ						
	STATE:	CODE	COUNTY:			CODE
- 1				``		
11	FORM PREPARED BY					
	NAME AND TITLE:					
ļ	Richard E. Harrington, Consul	ltant				
ŀ	ORGANIZATION				DATE	·
	Rhode Island Historical Prese	mrst i	on Comm	iesion	Jan. 15,	1071
- }		T A G C T	OH OOM	1991011	van. 17,	#/ 16h
1	STREET AND NUMBER:					
	John Brown House, 52 Power St	reet				
Ì	CITY OR TOWN:		STATE			CODE
	Providence (1997)		Rhode	Island, 0290	6	44
12	STATE LIAISON OFFICER CERTIFICATION			and the second s	ER VERIFICATION	CONTRACTOR CONTRACTOR CONTRACTOR
	VI.A SE CIADON OF FIGE AS CENSUS CALIFORNION	90 ST. A. C.	IN.		- Veget E River CALLOTT	,
	•				والهيام ووهاي أأحد]
	As the designated State Liaison Officer for the I	Na-				
	tional Historic Preservation Act of 1966 (Public	,			operty is included i	n the
		,,	Nationa	l Register.	1941); 15 (C)	
	89-665), I hereby nominate this property for inclu	•				
	in the National Register and certify that it has b	oeen	·	•		
	evaluated according to the criteria and procedure	es set	·		•	
	forth by the National Park Service. The recomm	ended	<u> </u>			
	· · · · · · · · · · · · · · · · · · ·		Chief, C	Office of Archeolog	y and Historic Pres	ervation
	level of significance of this nomination is:	_	! [-	
	National 🗀 State 🔀 Local [, لـ	(4. 15	may the state of the co	
		:	.			
	, in the second of the second		∥ ^{Date} —			
•	Name		H			
	State Historic Preservation	n ·	ATTEST	:	•	į
		• •		•		ļ
	Officer Title		[]			
			II	·		
	ELTERATE APR 1 191	74		Keeper of The N	lational Register	
	Controllers (12 Mills 1 19)		ll .			İ
*	Date		Date			
			ll			

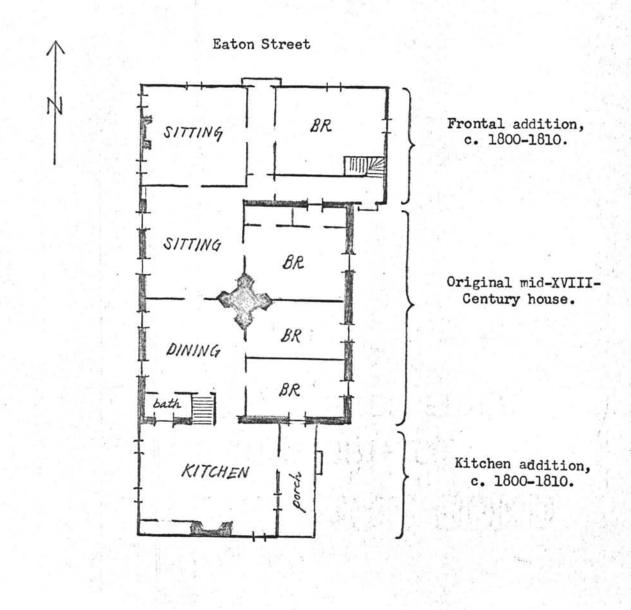
the large acreage became divided and showed by Swan offspring and being and those whom they married (including one Israel Ancell, who established a forge and wheelwright operation near the harn), though the homestead site with its close-by ancillary structures remained intact. From 1801 to 1839, two Eisses Swan ran at their home a "dame school" for girl students, of whom some were presumably boarders. It is within this period -- and probably c. 1810 -- that the house was enlarged at front and rear and that the schoolhouse to its rear was erected. It is of interest to compare the modest Federal-style elecancies of the dwelling's additions to the strong trim ouldings and hold panels seen in its centre portion. In 1839 a Marge southern part of the property went to C. E. Swan, reat-grandfather of the present owner, by whose will and it was divided among his five children, a daughter receiving the homestead. From her (who married a Whitman) it has descended to the present occupants, and thus has long been called the "Whitman Farm," even though land was eventually sold off for buncalows and small houses, and the barn disappeared, and farming operations consisted only in the operation of a hennery.


Nevertheless, the dwelling has not suffered alteration, except for the closing of some hearths and the replacement of the upper portion of the centre chimney--and it was not until 1922 that electricity was introduced. The outbuildings immediately adjacent, including the quaint schoolhouse, have been retained and main tained as well as has the house itself. Thus, in the midst of R closely-packed small hores of the 1920's and ranch-houses of later date, there still remains the architecturally interesting old Winsor-Swan-Whitman dwelling and contents, protected in front by a decorous picket fence% and sharing its site with the smaller outbuildings seen close to it as a grouping. Its like is not elsewhere within the city. It has been given thoughtful preservation, and such should continue.

R. B. Harrington.



lemoved 12/12/91 Ted for AC+ 1.92





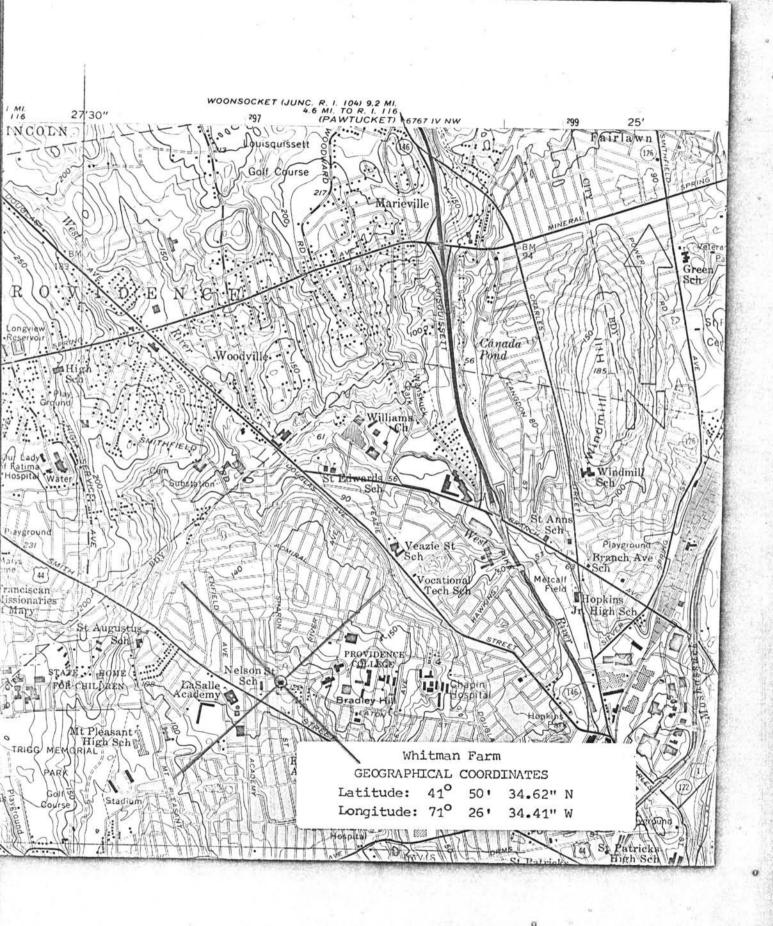
FORM 10-301 A

UNITED STATES DEPARTMENT OF THE INTERIOR NATIONAL PARK SERVICE

PROPERTY PHOTOGRAPH FORM

(Type all entries - attach to or en close with photograph)

1. NAME		
COMMON	AND/OR HISTORIC	NUMERIC CODE (Assigned by NPS)
Whitman Farm		
2. LOCATION		
Rhode Island	Providence	Providence
416 Eaton Street		
3. PHOTO REFERENCE		
PHOTO CREDIT	DATE	NEGATIVE FILED AT Dhode Talant
Richard B. Harrington	January, 1974	Historical Preservation Com
4. IDENTIFICATION		mission, John Brown House,
DESCRIBE VIEW, DIRECTION, ETC.		52 Power Street, Providence
		Rhode Island, 02906
Sketch-plan of the house (not to scale).	and outbuildings	



Form 10-301 (Dec. 1968)

8

SEE

UNITED STATES DEPARTMENT OF THE INTERIOR NATIONAL PARK SERVICE

NATIONAL REGISTER OF HISTORIC PLACES PROPERTY MAP FORM

(Type all entries - attach to or enclose with map)

1. Property broundaries where required.

3. Latitude and longitude reference.

2. North arrow.

Rhode Island

county

Providence

FOR NPS USE ONLY

ENTRY NUMBER DATE

1. NAME					
common: Whitman Farm					
AND/OR HISTORIC:					
2. LOCATION					
STREET AND NUMBER: 416 Eaton Str	eet				
Providence					
STATE: Rhode Island	CODE	Providence	CODE		
3. MAP REFERENCE	44	-101246166	007		
U.S. Geological Surv	ey				
SCALE: 1:24,000					
DATE: 1957; photorevised 1970					
4. REQUIREMENTS					
TO BE INCLUDED ON ALL MAPS					