Form 10-300 (July 1969)

œ

Ш Ш UNITED STATES DEPARTMENT OF THE INTERIOR NATIONAL PARK SERVICE

# NATIONAL REGISTER OF HISTORIC PLACES INVENTORY — NOMINATION FORM

Rhode Island	
Providence	
FOR NPS USE ON	ILY
ENTRY NUMBER	DATE
,	1

(Tuna all antrio		in contro				
(1 ype arr emite	s – complete applicab	TE SECTIO	ns) _			
NAME:						
Congdon Street B	antist Church				•	
AND/OR HISTORIC:		·		<del></del>		
,			•	•		•
LOCATION						
STREET AND NUMBER: 17 Congdon Stree	t					
Providence			• .			
Rhode Island, 02	906	717 CODE	COUNTY:	vidence		007
CLASSIFICATION						
CATEGORY (Check One)	OWNE	RSHIP		STATUS	1	ESSIBLE E PUBLIC
District District	Public Publi	ic Acquisit	ion:	Occupied	Yes	
Site Structure	Private	☐ In Pro-		☐ Unoccupied	₹ Res	stricted restricted
☐ Object .	☐ Both	Being	Considered	Preservation w	Ork M-	estricted
•				in progress		
PRESENT USE (Check One or !	More as Appropriate)					
Commercial In	ndustrial 📑 Priv					
☐ Educational ☐ M	ilitary 🔼 Rel	vate Reside Igious entific		Other (Specify)		
Educational   M   Entertainment   M   OWNER OF PROPERTY	ilitary 🔼 Rel	igious	- L	Orner (Specify)		
Educational M Entertainment M OWNER OF PROPERTY OWNER'S NAME:	ilitary DX Rel	igious				
Educational M Entertainment M OWNER OF PROPERTY OWNER'S NAME: Congdon Street B	ilitary DX Rel	igious	/	J Orner (Specify)		
Educational M Entertainment M OWNER OF PROPERTY OWNER'S NAME: Congdon Street E STREET AND NUMBER:	Baptist Church	igious	/			
Educational M Entertainment M OWNER OF PROPERTY OWNER'S NAME: Congdon Street B	Baptist Church	igious	STATE:			CODE
Educational M Entertainment M  OWNER OF PROPERTY  OWNER'S NAME: Congdon Street B  STREET AND NUMBER: 17 Congdon Stree	Baptist Church	igious	/ STATE:			CODE
Educational M Entertainment M  OWNER OF PROPERTY  OWNER'S NAME: Congdon Street E  STREET AND NUMBER: 17 Congdon Stree  CITY OR TOWN: Providence	Baptist Church	igious	/ STATE:		<u></u>	
Educational M Entertainment M  OWNER OF PROPERTY  OWNER'S NAME: Congdon Street B  STREET AND NUMBER: 17 Congdon Stree  CITY OR TOWN: Providence  OCATION OF LEGAL DESC	Baptist Church	igious	/ STATE:		<u></u>	
Educational M Entertainment M OWNER OF PROPERTY OWNER'S NAME: Congdon Street B STREET AND NUMBER: 17 Congdon Stree City or town: Providence COCATION OF LEGAL DESC COURTHOUSE, REGISTRY OF City Hall	Baptist Church	igious	/ STATE:			
Educational M Entertainment M  OWNER OF PROPERTY  OWNER'S NAME: Congdon Street B  STREET AND NUMBER: 17 Congdon Street  CITY OR TOWN: Providence  COCATION OF LEGAL DESC  COURTHOUSE, REGISTRY OF CITY Hall  STREET AND NUMBER:	Baptist Church  CRIPTION DEEDS, ETC:	igious	/ STATE:		<u></u>	
Educational M Entertainment M  OWNER OF PROPERTY  OWNER'S NAME: Congdon Street B  STREET AND NUMBER: 17 Congdon Stree  City or town: Providence  OCATION OF LEGAL DESC  COURTHOUSE, REGISTRY OF City Hall  STREET AND NUMBER: Dorrance and Was	Baptist Church  CRIPTION DEEDS, ETC:	igious	STATE: Rhoc		. ,	111
Educational M Entertainment M  OWNER OF PROPERTY  OWNER'S NAME: Congdon Street B  STREET AND NUMBER: 17 Congdon Street CITY OR TOWN: Providence  COCATION OF LEGAL DESC  COURTHOUSE, REGISTRY OF CITY Hall  STREET AND NUMBER: Dorrance and Was  CITY OR TOWN:	Baptist Church  CRIPTION DEEDS, ETC:	igious	STATE: Rhod	de Island	·	Lili.
Educational M Entertainment M  OWNER OF PROPERTY  OWNER'S NAME: Congdon Street B  STREET AND NUMBER: 17 Congdon Stree  CITY OR TOWN: Providence  COCATION OF LEGAL DESC  COURTHOUSE, REGISTRY OF CITY Hall  STREET AND NUMBER: Dorrance and Was	Baptist Church  CRIPTION DEEDS, ETC:	igious	STATE: Rhod		·	111
Educational M Entertainment M  OWNER OF PROPERTY  OWNER'S NAME: Congdon Street B  STREET AND NUMBER: 17 Congdon Street  CITY OR TOWN: Providence  COCATION OF LEGAL DESC  COURTHOUSE, REGISTRY OF City Hall  STREET AND NUMBER: Dorrance and Was  CITY OR TOWN: Providence	Baptist Church  CRIPTION DEEDS, ETC:	igious	STATE: Rhod	de Island	·	Lili.
Educational M Entertainment M  OWNER OF PROPERTY  OWNER'S NAME: Congdon Street B  STREET AND NUMBER: 17 Congdon Street  CITY OR TOWN: Providence  COCATION OF LEGAL DESC  COURTHOUSE, REGISTRY OF City Hall  STREET AND NUMBER: Dorrance and Was  CITY OR TOWN: Providence	Baptist Church  CRIPTION DEEDS, ETC:	igious	STATE: Rhod	de Island	·	Lili.
Educational M Entertainment M  OWNER OF PROPERTY  OWNER'S NAME: Congdon Street B  STREET AND NUMBER: 17 Congdon Street  CITY OR TOWN: Providence COCATION OF LEGAL DESC  COURTHOUSE, REGISTRY OF CITY Hall  STREET AND NUMBER: Dorrance and Was  CITY OR TOWN: Providence  REPRESENTATION IN EXIST	CRIPTION DEEDS. ETC: CING SURVEYS	igious entific	STATE: Rhoc	de Island	2903	Lili.
Educational M Entertainment M  OWNER OF PROPERTY  OWNER'S NAME: Congdon Street B  STREET AND NUMBER: 17 Congdon Street  CITY OR TOWN: Providence  COATION OF LEGAL DESC  COURTHOUSE, REGISTRY OF CITY Hall  STREET AND NUMBER: Dorrance and Was  CITY OR TOWN: Providence  REPRESENTATION IN EXIST  TITLE OF SURVEY: College Hill Dem  DATE OF SURVEY: 1959	CRIPTION DEEDS. ETC: CING SURVEYS	igious entific	STATE: Rhoc	de Island	2903	Lili.
Educational M Entertainment M OWNER OF PROPERTY OWNER'S NAME: Congdon Street E STREET AND NUMBER: 17 Congdon Street CITY OR TOWN: Providence LOCATION OF LEGAL DESC COURTHOUSE, REGISTRY OF CITY Hall STREET AND NUMBER: Dorrance and Was CITY OR TOWN: Providence REPRESENTATION IN EXIST TITLE OF SURVEY: College Hill Dem DATE OF SURVEY: 1959 DEPOSITORY FOR SURVEY RE	CRIPTION DEEDS. ETC:  CING SURVEYS  CORDS:	igious entific	STATE: Rhoc	de Island de Island, 02	2903	Lili.
Educational M Entertainment M OWNER OF PROPERTY OWNER'S NAME: Congdon Street E STREET AND NUMBER: 17 Congdon Street CITY OR TOWN: Providence LOCATION OF LEGAL DESC COURTHOUSE, REGISTRY OF City Hall STREET AND NUMBER: Dorrance and Was CITY OR TOWN: Providence  REPRESENTATION IN EXIST TITLE OF SURVEY: College Hill Dem DATE OF SURVEY: 1959 DEPOSITORY FOR SURVEY RE Providence Redev	CRIPTION DEEDS. ETC:  CING SURVEYS  CORDS:	igious entific	STATE: Rhoc	de Island de Island, 02	2903	Lili.
Educational M Entertainment M OWNER OF PROPERTY OWNER'S NAME: Congdon Street E STREET AND NUMBER: 17 Congdon Street City or town: Providence LOCATION OF LEGAL DESC COURTHOUSE, REGISTRY OF City Hall STREET AND NUMBER: Dorrance and Was CITY OR TOWN: Providence  REPRESENTATION IN EXIST TITLE OF SURVEY: College Hill Dem DATE OF SURVEY: 1959 DEPOSITORY FOR SURVEY RE	CRIPTION DEEDS. ETC:  CING SURVEYS  CORDS: Telopment Agency	igious entific	STATE: Rhoc	de Island de Island, 02	2903	Lili.
Educational M Entertainment M OWNER OF PROPERTY OWNER'S NAME: Congdon Street E STREET AND NUMBER: 17 Congdon Street City or town: Providence LOCATION OF LEGAL DESC COURTHOUSE, REGISTRY OF City Hall STREET AND NUMBER: Dorrance and Was CITY OR TOWN: Providence  REPRESENTATION IN EXIST TITLE OF SURVEY: College Hill Dem DATE OF SURVEY: 1959 DEPOSITORY FOR SURVEY RE Providence Redev STREET AND NUMBER:	CRIPTION DEEDS. ETC:  CING SURVEYS  CORDS: Telopment Agency	igious entific	STATE: Rhoc	de Island de Island, 02	2903 . L. XI Local	Lili.

ŧ	,	٠
•		Ī
ſ		•
•	•	ı
r	T	1
_		
2	,	,
4	•	•
ţ	/	,
-		1
		•
_		_
•	ζ	J
(		
c	_	:
	_	:
(		•
(		•
·	_	•
·	_	•
(	_	•
-		•
·		•
-		-
-		-
		- -
-		- -

DESCRIPTION	. 3						g-Wij
				(Check One)		<del>-</del> -	
CONDITION	[∭ Exceilent	☐ Good	☐ Foir	Deteriorated	Ruins	Unexposed	
CONDITION		(Check O	ne)		(Che	ck One)	
	X Alte	red	Unaftered	1	☐ Moved	Original Site	
DESCRIBE THE PI	RESENT AND OR	IGINAL (II km	wn) PHYSICA	L APPEARANCE	```		

The Congdon Street Baptist Church, erected in 1871-1875, is a fine and well preserved example of simple Victorian ecclesiastical architecture. Exterior detailing is in the (North-Italian) Romanesque Revival manner and imitates, in wood, the masonry or brick architecture of the original style. The work strongly reminds one of that of Thomas A. Tefft (1826-1859), prominent Providence architect, although Tefft had died well in advance of the construction of this building.

The structure is basically a one-story rectangular clapboarded box, set on a high brick foundation, with gable roof and tall corner tower. Windows along the length of the structure are tall, nine-over-nine, double-hung sash with segmental arches. They are embellished by flat, wooden label mouldings and very flat, sawn label stops. Sills are projected slightly and rest on simple wooden corbels. (A narrow hand of raspberry-colored etched glass lights surrounds the pale yellow glass in the sashes. Some of the original etched glass has been replaced.) At the gable-end of the building to the south, a large, tripartite, rounded-arch window is similarly adorned with wooden label mouldings and corbelled sills. The opposing wall to the north is pierced by a single bull's-eye window, now boarded-in; and the wall itself has been extensively rebuilt. There is a small modern ell attached at this end.

The eaves and gables of the main structure are decorated with a sawn wooden cornice resembling a brick corbel table. This feature also seems reminiscent of mediaeval machicolations. It is repeated in a double band at the top of the hip-roofed bell tower at the south-west corner of the church. This square tower, pierced by segmentally-arched windows, is three stories tall and projects slightly outside and well above the basic structure. The stylistic influence of such mediaeval Italian buildings as the Palazzo Vecchio in Florence is strong. The upper, wooden exterior of the church has been painted white for some years; one feels, however, that it was originally painted in one color or another imitative of stone, and it is strongly suggested that this treatment be resumed at the next time of painting.

As the church is on the side of a very steep hill, its brick foundation or basement is a full story in height in the front (west). Entrance to the church is gained at this level through a simple recessed double-door at the base of the corner tower. The front wall of the basement is broken by paired, four-over-four, double-hung sash windows set beneath single segmental arches.

Above church-school rooms and a kitchen at ground-level, the interior of the church is basically one large main room, its ceiling a continuous segmental "vault" (achieved in plaster). A stairway from

(See Continuation Sheet.)

Form 10-300a (July 1969) UNITED STATES DEPARTMENT OF THE INTERIOR NATIONAL PARK SERVICE

## NATIONAL REGISTER OF HISTORIC PLACES INVENTORY - NOMINATION FORM

(Continuation Sheet)

ENTRY NUMBER	DATE
FOR NPS USE ON	LY
Providence	
COUNTY	
Rhode Island	
STATE	•

(Number all entries)

#### 7. Description.

tower entrance on the sidewalk leads up to a narrow hall which runs across ....
the southern end of the churchand to a narrow balcony above this hall and
everlooking the main room. At the opposite end of the main room a raised
platform in front of a large, recessed, segmentally-arched niche serves as
the altar and preaching area.

A rich decorative effect has been produced through simple details. The plain Victorian wainscot, window mouldings and doors are stained and treated to imitate rich wood-grain, as are all the woodwork and furniture. Like the other furnishings, the organ-case which projects into the main room, next to the altar, is carved with Gothic detail. The stencilled patterns on the organ pipes, the floral designs etched into the border lights of the windows and the painted mural adorning the niche behind the altar give color to the otherwise soberly-shaded interior.

v	)
2	•
C	)
-	-
۲	_
L	
=	)
0	۷
H	_
u	
7	Z
٠_	_
	,
L	Ú
Ļ	
٠.	

ERIOD (Check One or More as a Pre-Columbian)  15th Century	Appropriate)  16th Century  17th Century	18th Century  X 19th Century	20th Century
PECIFIC DATE(5) (If Applicable	e and Known) 18711-18	75 .	
REAS OF SIGNIFICANCE (Che Aboriginal Prehistoric Historic Agriculture X Architecture Art Commerce	Education Education Engineering Industry Invention Landscape Architecture	ete)  ☐ Political  ☐ Religion/Phi-	Urban Planning Other (Specify)
Conservation	Military Music	☐ Theater ☐ Transportation	

STATEMENT OF SIGNIFICANCE

The design of the Congdon Street Baptist Church is an excellent example of the Italianate-Mediaeval Revival style, effected with great simplicity of plan and detail. The church suggests the work of a local carpenter or builder working from architectural drawings and designs of a slightly earlier period. Details such as the corbel table, the label mouldings, and the window sills are seen in drawings by Tefft done in the 1850's, as well as in surviving structures in the area which are known to date from that decade. In 1874 these details were repeated on this church, but their extreme flatness indicates that the builder was perhaps more influenced by drawings, only, than by existing buildings.

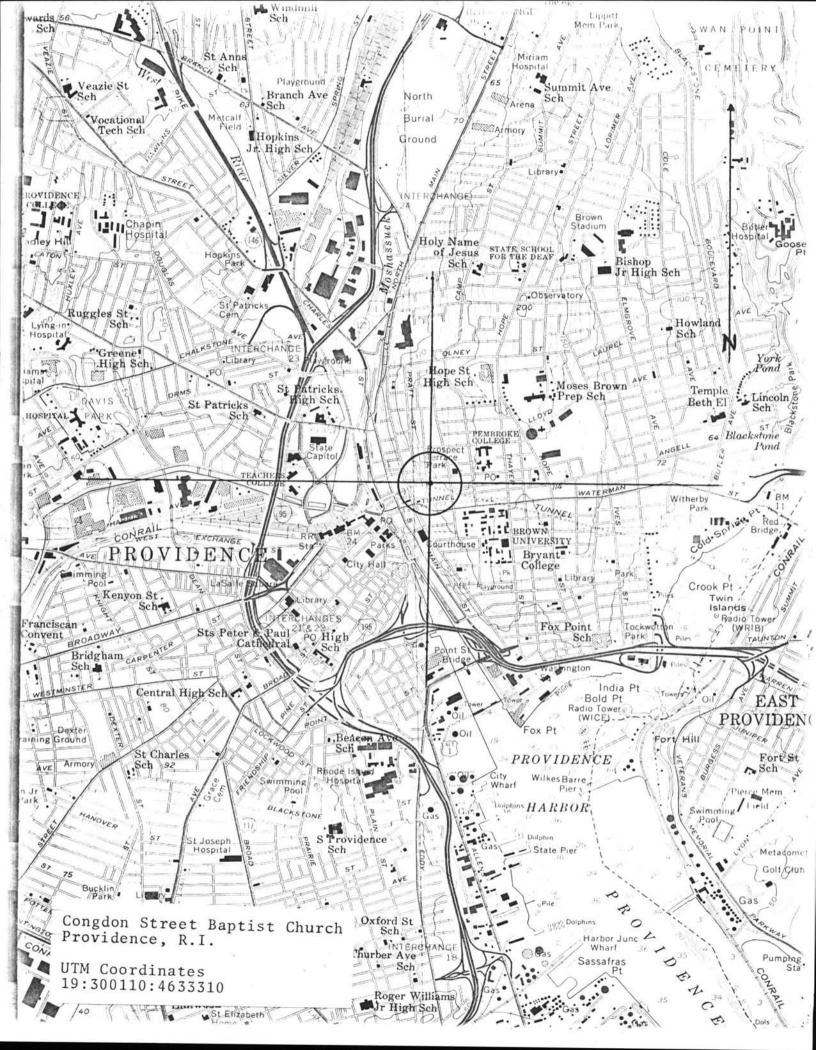
The place of the church in the history of Providence is important and should be remembered. In 1819, Moses Brown gave land on College Hill to "the people of color" for a school-house and meeting-house. The original building stood slightly north of the present structure, just off Meeting Street and a little above Congdon Street; it was built in 1821 and provided the first school-house for black children in Providence. In 1869 this was torn down, without the approval or knowldedge of the congregation, by white neighbors because its proximity displeased them.

The congregation then had to meet wherever it could while an exchange of land was effected and a new meeting-house built. The courts allowed a land exchange in 1871, and the present building at the corner of Congdon Street was undertaken. The vestry was dedicated on April 21, 1871, and the church was completed by July, 1875. The total cost of the structure was approximately \$15,000.

The church is an appreciated landmark in its area, inserted neatly into its carved-out niche in the slope of College Hill. It is in scale with the XIX-Century residential structures facing it and beyond it on Congdon Street, and is a picturesque part of the city scene—especially when it and its tower are seen at an angle as one enters or looks up Congdon Street. It is even more a landmark as a physical or visual reminder of independent achivement, high purposes, tenacity and stability (and excellent architectural taste) in the old black community of Providence, a part of whom form this church's long-established, dignified and respected congregation. They take pride in their building and give it both constant use and very good care.

	John	nson, Rev. Leardi Baptist Church o	rew L.: A I	Brief	Histor	rica	al Ske	tch of	the Co	ngdon	
		graphed manuscri	nt. Provide	ance	Phode	Tai	land	OM 1019	7-1905	(Mime	0-
	1.	W- while with many		31100).	mode	127	, and	1,000)	( pp.		
:	] `										
		•									1
*	1							į			
	٠.										
174.5	<u> </u>	10.000000			20 M No						
[2]	·	RAPHICAL DATA				\$ M.C				La Carlett	
	١,	LATITUDE AND LONGITU		1	1		NING TH	AND LONG E CENTER Less tha	POINT OF	A PROP	
	CORNER	LATITUDE	LONGITUE	E	R	L	ATITUDE			ONGITUD	E
٠.,		Degrees Minutes Seconds	Degrees Minutes	Seconds	Degr	ee 1	Minutes	Seconds	Degrees	Minutes	Seconds
	NW	•	• •	•	4:	Lº	49.	39°N	71°	24.	25° W
	NE			- 1	ļ			,			
	SE			•	Ì						İ
	APPROX	MATE ACREAGE OF NON	INATED PROPER	• 1							<del></del>
	LIST ALL	STATES AND COUNTIES		ES OVER	ss tha	O_C	<u>ne aci</u> Teorc	OUNTY BO	UNDARIES	1	
	STATE:	,		CODE	COUNT						CODE
			,	<del></del>	-						
	STATE:			CODE	COUNT	٧:				<del>-</del>	CODE
					7 ·				•		
,	STATE:			CODE	COUNT	Yı	• ,	•			CODE
1	<u> </u>		· · · · · · · · · · · · · · · · · · ·				. '				
ı	STATE:			CODE	COUNT	<b>Y</b> :					CODE
Sec.				e santiste namenici (c. sis		81.08880	do neconerco color			V20010000000000000000000000000000000000	200000000000000000000000000000000000000
[84]		PREPARED BY									
٠.		ford M. Renshaw	TTT Const	n] tant			•	•			
	ORGANIZ		, III, CONS.	ar oan	<u> </u>	<del>/</del>			DATE	<del></del>	
: .	Rhod	e Island Histori	cal Preser	vation	Comm	Lssi	lon	15.	Apri	15,1	971
		AND NUMBER:		. ,						<del>- /, -</del>	./ -
ا ــ ا	S.tat	e House, 90 Smit	th Street	:			,				
	CITY OR				STATE						CODE
		ridence			Rhoo	le I	sland				44
12	STATE	LIAISON OFFICER CE	RTIFICATION			NA	TIONAL	REGISTE	RVERIF	ICATION	
								•			
Ţ.	As the	designated State Liaiso	n Officer for the	Na-	<b>[</b>		<u>.</u>				
	tional	Historic Preservation Ad	ct of 1966 (Publi	c Law	11			at this pro	operty is i	ncluded	in the
	89-665	), I hereby nominate this	property for incl	lusion	Natio	na 1	Register	. '			` '
	in the l	National Register and co	ertify that it has	been'					1	,	
	evaluat	ted according to the crite	eria and procedu	res set					,		
.		y the National Park Serv		nended	Chia	. 06	lico of A	rcheology	and Histo	nain Dana	
٠. ' ]		f significance of this no	mination is:		Je	, Oi	ce or A	reneorogy	anu misto	ric Fres	ervation .
ļ	Na	tional 🗌 State	X Local				· ^ .				-
			,	•	Date			•			1.
· ;	Name										
-			4:		ATTE	ST:		•			
.				.							
1	Title _				<b>.</b>						
- 1		$\epsilon = 1$ ,		·	<del></del> -	·	Keeper	of The Na	tional Pa	distar	
.	_		•					4 IVA		D.01C!	Ì
ĺ	Date _				Date						

9. MAJOR BIBLIOGRAPHICAL REFERENCES



Form 10-301 (July 1969)

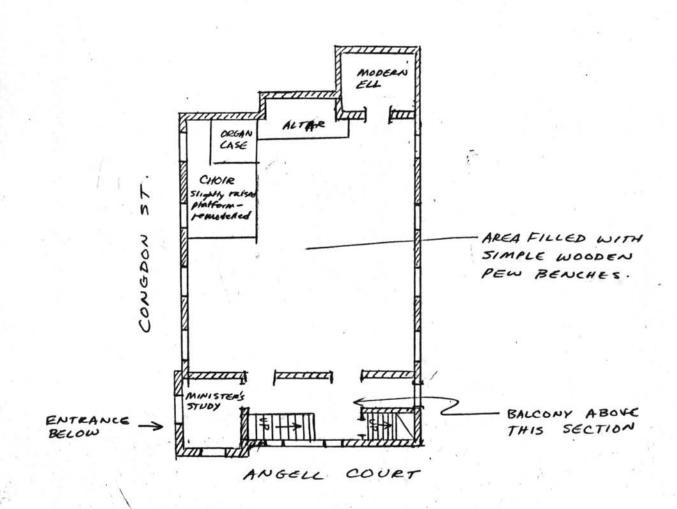
UNITED STATES DEPARTMENT OF THE INTERIOR NATIONAL PARK SERVICE

#### NATIONAL REGISTER OF HISTORIC PLACES PROPERTY MAP FORM

Rhode Island	
COUNTY	
Providence	
FOR NPS USE O	NLY.
ENTRY NUMBER	DATE

1.		
	COMMON: Congdon Street Baptist Church	
	AND/OR HISTORIC:	
2.	LOCATION	
	17 Congdon Street	
	Providence	
	Dhada Ialand	007
3.	MAP REFERENCE	
	SOURCE: U. S. Geological Survey	
	SCALE: 1: 24,000	
	DATE: 1957	
4.	REQUIREMENTS	
	TO BE INCLUDED ON ALL MAPS	
	1. Property broundaries where required.	
	A 11 -1	
	2. North arrow.	

CONGDON STREET BAPTIST CHURCH, 15 CONGDON ST. PROVIDENCE.



PLAN. MAIN FLOOR

UNITED STATES DEPARTMENT OF THE INTERIOR
NATIONAL PARK SERVICE

## NATIONAL REGISTER OF HISTORIC PLACES

#### PROPERTY PHOTOGRAPH FORM

(Type all entries - attach to or enclose with photograph)

ILY
DATE
֡

Rhode Island

cou


Z 1. NAME COMMON: Congdon Street Baptist Church 0 AND/OR HISTORIC: 2. LOCATION STREET AND NUMBER: U 17 Congdon Street CITY OR TOWN: Providence œ COUNTY: OO7 STATE: GODE Providence Rhode Island 11/1 3. PHOTO REFERENCE WHOTE CREDIT: Clifford M. Renshaw, III DATE OF MOOK March. 1971 NEGATIVE FILED At: Xerox copy at Rhode Island Historical Preservation Commission ш State House, Providence, Rhode Island, 02903

4. IDENTIFICATION

ш

ECTION, ETC.

Sketch-plan (not to scale) of main floor.



			Rhode Island		
	NATIONAL REGISTER OF HI	NATIONAL REGISTER OF HISTORIC PLACES			
	PROPERTY PHOTOGRAP	H FORM	FOR NPS USE O	NLY	
	(Type all entries - attach to or enc	PROPERTY PHOTOGRAPH FORM  (Type all entries - attach to or enclose with photograph,  E  MMON: Congdon Street Paptist Church  O'OR HISTORIC:  ATION  REET AND NUMBER:  17 Congdon Street  Y OR TOWN:  Providence  TE:  Rhode Island  TO REFERENCE			
1.	NAME	= 1		Micorda, Liftin	
	COMMON: Congdon Street Baptist Ch	nurch		i e i	
	AND/OR HISTORIC:				
2.	LOCATION				
	street and number: 17 Congdon Street			30 T	
·	Providence	V	2)		
	Rhode Island		Providence .	600F	
3.	PHOTO REFERENCE				
	PHOTO CREDIT: Clifford M. Renshaw,	III			
	DATE OF PHOTO: 1971				
	NEGATIVE FILED AT: Rhode Island History State House, 90 S	torical Preserva Smith Street, Pr	tion Commission, owidence, R. I., 029	03	
4.	IDENTIFICATION		-		
	Exterior seen from the se	outh-west.	,		

STATE



### UNITED STATES DEPARTMENT OF THE INTERIOR NATIONAL PARK SERVICE

# PROPERTY PHOTOGRAPH FORM

Rhode Island	
Providence	
FOR NPS USE ON	LY
ENTRY NUMBER	DATE

200000000000000000000000000000000000000	NAME .					
	COMMON: Congdon Street Baptist Church					
***************************************	AND/OR HISTORIC:	4				
*********	DCATION					
	STREET AND NUMBER:					
	17 Congdon Street					
- 1	CITY OR TOWN:	,				
	Providence					
- 1	STATE:	CODE	OUNTY:	CODE		
	Rhode Island	1,1,1	Providence	007		
3. P	HOTO REFERENCE					
	рното смерит: Clifford M. Renshaw, III					
	DATE OF PHOTO: 1971					
- 1	NEGATIVE FILED At: Rhode Island Historical Preservation Commission,					
	State House, 90 Smit	h Street	, Providence, R. I., C	12003		
7	DENTIFICATION		y 11 ovidence, R. 1., C	270)		