## C NITED STATES DEPARTMENT OF THE INTERIOR ON NATIONAL PARK SERVICE

# NATIONAL REGISTER OF HISTORIC PLACES INVENTORY -- NOMINATION FORM

Į	FOR	NPS	USE	ONL	ŀ.

RECEIVED

INVENTORY	NOMINATIO	N FORM .	DATE ENTERED	
SEEI	NSTRUCTIONS IN HO	W TO COMPLETE S COMPLETE A	ENATIONAL REGISTER FOR PPLICABLE SECTIONS	RMS
1 NAME	,			
HISTORIC	1	•	•	
•	Point Cemetery		· · · · · · · · · · · · · · · · · · ·	
AND/OR COMMON				
2 LOCATION		,		
STREET & NUMBER		· .		,
	85 Blackstone 1	Boulevard	NOT FOR PUBLICATI	
	rovidence	VICINITY OF	#1-Rep. Fernand	J. St.Germain
STATE R	node Island	CODE . 4 4	COUNTY Providence	CODE
3 CLASSIFIC	<del></del>	·- ···································		
GENOO!I TO	7171011		• .	,
CATEGORY DISTRICT BUILDING(S) STRUCTURE SITE OBJECT	OWNERSHIP PUBLIC X_PRIVATEBOTH PUBLIC ACQUISITIIN PROCESSBEING CONSIDERED	STATUS  _\times_OCCUPIED UNOCCUPIED WORK IN PR  ON ACCESSI YES: RESTRI XYES: UNRESNO	AGRICULTUR DCOMMERCIAN OGRESSEDUCATIONA BLEENTERTAINM CTEDGOVERNMEN	LPARK LPRIVATE RESIDENCI ENTRELIGIOUS
STREET & NUMBER	Proprietors of Blackstone Bl		nt Cemetery"	
CITY, TOWN	. DIGGROCOTE D.	.,	STATE	
Pro	ovidence	VICINITY OF	Rhode Isl	and
LOCATION	OF LEGAL DES	CRIPTION		
COURTHOUSE, REGISTRY OF DEEDS,E	nc. Providence	city Hall		•
STREET & NUMBER	25 Dorranc			
CITY, FOWN	<del></del>		STATE	•
· · ·	Providence	·	Rhode Isl	and
REPRESEN	TATION IN EXI	STING SURY	VEYS	
. TITLE Pro	ovidence Broadb	rush: Blac	kstone	٠.
DATE Jul	y 1976		FEDERAL XSTATECOUNTYLO	OCAL
DEPOSITORY FOR SURVEY RECORDS			Preservation Commi	
CITY, IOWN			STATE	
<u> </u>	Providence		Rhode Island	d '

#### CONDITION

**CHECK ONE** 

CHECK ONE

X.EXCELLENT

\_\_DETERIORATED

RUINS

XORIGINAL SITE

\_\_FAIR

\_\_UNEXPOSED

\_\_MOVED DATE\_\_\_\_\_

DESCRIBE THE PRESENT AND ORIGINAL (IF KNOWN) PHYSICAL APPEARANCE

Swan Point Cemetery, located in the northeast corner of Providence, is bounded on the west by Blackstone Boulevard, on the south by Butler Hospital, on the east by the Seekonk River, and on the north by the City of Pawtucket and Riverside Cemetery. (A nomination for Blackstone Boulevard is currently being prepared, and Butler Hospital is already listed on the National Register.) Swan Point was conceived and developed as a rural cemetery, but urban growth has created a twentieth-century upper-middle class residential neighborhood out of the former surrounding farms. This change in the cemetery's environs has not seriously affected the visual quality of the cemetery, for it is enclosed by large stone walls and areas of undeveloped, densely wooded land.

The cemetery, which today includes approximately 210 acres and 36,000 graves, is composed of two distinct parts. The land acquired between 1846, when the cemetery was founded, and 1870 lies to the east of The Old Road -- formerly the Neck Road, the main public highway from Providence to Pawtucket, now owned by Swan Point Cemetery. The area to the west, acquired between 1870 and 1900 and developed only in this century, once extended as far as Hope Street, but now extends only as far as Blackstone Boulevard. The latter was built at the behest of the Proprietors of Swan Point between 1892 and 1894. There is a topographical as well as developmental separation between the eastern and western halves of the cemetery. The eastern section rises sharply from the Seekonk River in a series of steep hills and ravines. This section is particularly hilly, to the south, and becomes more gently rolling to the By contrast, the western half of the cemetery is quite flat. The only body of water on the grounds is Rock Pond, located just to the east of the center of the cemetery.

The main entrance to Swan Point is on Blackstone Boulevard where the massive walls -- constructed entirely of boulders removed from the grounds during the course of road construction, landscaping, and grave digging -- part to allow two gates for automobiles, as well as pathways on either side. A massive boulder bearing the words "SWAN POINT CEMETERY" in bronze letters rises from a naturalistic planting pocket between the two gates. Smaller stones on the outer sides of the gates bear the dates 1847 and 1900, commemorating the founding and expansion of the cemetery. Holly Avenue, the major east-west axis, runs due east from the entrance to The Old Road.

The east part of the cemetery, designed primarily by the Providence surveying firm Atwater and Schubarth between 1847 and 1863, consists of meandering roads designed to employ the beautiful natural topography

(See continuation sheet #1)

Form No. 10-#00a (Pev:10-74)

#### ... UNITED STATES DEPARTMENT OF THE INTERIOR NATIONAL PARK SERVICE

FOR	NPS	LISE	ONLY
	111 0	000	CITEI
-			

RECEIVED

#### NATIONAL REGISTER OF HISTORIC PLACES INVENTORY -- NOMINATION FORM

DATE ENTERED

CONTINUATION SHEET

ITEM NUMBER 7

PAGE

2 ·

to its best advantage: some roads follow the contours of the valleys and ridges, while others cross the natural and man-made hills to provide scenic vistas. These roads are generally irregularly placed, wide loops.

The major exception to the generally random design in this section is the First Unitarian Society Grounds. This area, acquired by that Society in 1848, contains the remains formerly interred in Providence's West Burial Grounds - which was steadily deactivated between the 1840's and 1890's - as well as new graves. Set in a sloping vale, the area is circumscribed by an elliptical road, and concentric elliptical paths and axial roads give access to the interior of the grounds; this pattern breaks down into a somewhat more random pattern in the north and south quadrants.

The roads in the western section, developed only in this century, are more regular. The land is much flatter than that east of The Old Road, and topographical considerations have thus played little part in the development of the design. While the new roads are gently curving, their arrangement is based on a grid system; they do not wander so quixotically as those in the eastern section.

Landscaping throughout the cemetery is designed naturalistically. The dense growth of trees and underbrush, natural to the hills and ravines along the Seekonk River, has been augmented by careful planting. Numerous examples of indigenous flora -- including elms, maples, rhododendron, and laurel -- have been planted throughout the cemetery over the years, and now emulate the random growth of wooded areas. Flowering shrubs are plentiful, and spring and fall flower shows emphasize the abundantly planted tulips and chrysanthemums.

The earliest markers in the cemetery are those transferred from the West Burial Ground to the First Unitarian Society Grounds. These small headstones are primarily slate or marble. Few monuments or tombs exist in this area, and the newer headstones here are generally similar in scale and character to those moved from the West Burial Ground.

Undoubtedly the most impressive monument moved from the West Burial Ground is the Dyer family crypt, which stands just east of the First Unitarian Society Grounds. The brownstone Egyptian Revival tomb, designed by Richard Warren in the late 1830's, is now built into the

(See continuation sheet #2)

Ferm: No. 10-360a ±8ms 10-74i

### UNITED STATES DEPARTMENT OF THE INTERIOR NATIONAL PARK SERVICE

			ONLY
11-11-11-11-11-11-11-11-11-11-11-11-11-	u M	115	( ) DII V
81 <b>()</b> 11 1	• •	000	0114

RECEIVED

DATE ENTERED

## NATIONAL REGISTER OF HISTORIC PLACES INVENTORY -- NOMINATION FORM

CONTINUATION SHEET

.

ITEM NUMBER 7

PAGE 3

eastern slope of a hill overlooking the Seekonk River. Its facade features a central entrance flanked by sturdy columns with acanthus capitals.

At least two monuments designed by the prominent mid-nineteenth century architect Thomas A. Tefft stand in the southeast part of the grounds. Small, simple Italianate sarcophagi mark the graves of Edward B. Bohuszewicz and of Tefft himself.

The late nineteenth-century markers reflect the opulent taste of the many well-to-do families buried in the cemetery. Generally larger and more lavish than early and mid-nineteenth century markers, these monuments, obelisks, ledger stones, and sarcophagi are often of granite or marble, though other stones were occasionally used. The elaborateness of these markers reaches its fullest development with the inclusion of life-size statuary -- portraits, angels, and occasionally gisants -- and a more explicit death iconography, e.g., broken or unraised columns and broken pitchers to symbolize early death. Detailing also becomes more elaborate, and many markers from this period are decorated with deep carving, heavy rustication, or swag ornamentation.

The Sprague lot, just to the south of the center of the cemetery contains two excellent examples of later nineteenth-century funerary art. In the center of the circular lot separated from lots adjacent by a low granite retaining wall, is a substantial granite monument, dating from the late 1860's and designed by the noted Providence architect James Bucklin. Bucklin used as a model the Lysicrates monument in Athens, a motif he had used before in the lantern he designed for Beneficent Congregational Church in the 1830's. The sarcophagus of two of the Sprague children is aderned with a marble gisant sculpture carved by Charles Hemenway in the late 1860's.

The southern end of the eastern section contains a number of extremely handsome late nineteenth-century monuments. The Lockwood lot has two similar sarcophagi with elaborate, deeply carved swag ornamentation. The Grosvenor lot contains a tall but broken Ionic column covered with carved vines. Adjacent to the Grosvenor lot is the brownstone Joseph Brown pyramid which, like so many nineteenth-century monuments, makes reference to historic burial practices.

(See continuation sheet #3)

Form No. 1013(40a (Rev\_10-74)

### UNITED STATES DEPARTMENT OF THE INTERIOR NATIONAL PARK SERVICE

JFOR.	NPS	USE	ONL	ſ.

RECEIVED

DATE ENTERED

## NATIONAL REGISTER OF HISTORIC PLACES INVENTORY -- NOMINATION FORM

**CONTINUATION SHEET** 

· . ITEM NUMBER 7

PAGE 4

Since the turn of this century, a general preference for smaller, simpler markers has returned. Most of the twentieth-century markers are slabs of granite which generally serve only to mark the graves rather than to commemorate individuals or families.

The definition of the boundaries of family plots by fences or planting has been discouraged since the middle years of the nineteenth century, and the practice has never flourished. Boundaries are indicated by markers flush with the ground, and consequently the visual continuity of the landscape has been maintained.

Several service structures spanning the history of the cemetery still stand. The oldest of these is the receiving tomb on Cedar Avenue. Designed by Thomas A. Tefft in 1847, the brownstone Romanesque structure is built into a hillside. The corbelled gable projects from the mound of earth, and is flanked by two heavy corner pilasters; an arched entrance protected by a wrought-iron gate is centered in the facade.

The present office was built near the entrance to the cemetery by the distinguished Providence architectural firm Stone, Carpenter and Willson in 1905. The one-story Gothic Revival structure is faced with Weymouth seamface granite and Indiana limestone. A chapel, designed by John Hutchins Cady, was added to the north of the building in 1932; this was followed by an enlarged chapel and crematorium wing in 1947. Both additions continue the formal treatment of the original structure. In the 1960's, two columbaria and a mausoleum were added to the east of the office building; these employ the sheathing used in the earlier buildings but do not imitate their style.

PERIOD	AR	EAS OF SIGNIFICANCE CH	ECK AND JOSTIES BELOW	
. PREHISTORIC	ARCHEOLOGY-PREHISTORIC	COMMUNITY PLANNING	X LANDSCAPE ARCHITECTURE	RELIGION ·
±.1400-1499	_ARCHEOLOGY-HISTORIC	CONSERVATION .	LAW	SCIENCE X SCULPTURE
1500-1599	AGRICULTURE	_ ECONOMICS	LITERATURE	X SOCIAL/HUMANITARIAN
1600-1699	ARCHITECTURE	EDUCATION	MILITARY	THEATER
1700-1799	ART .	ENGINEERING EXPLORATION/SETTLEMENT	PHILOSOPHY	TRANSPORTATION
<u>X</u> 1800-1899	COMMERCE		POLITICS/GOVERNMENT	_OTHER (SPECIFY)
<u>X</u> 1900	COMMUNICATIONS	INDUSTRY INVENTION		

SPECIFIC DATES

BUILDER/ARCHITECT

#### STATEMENT OF SIGNIFICANCE

As an early exemplar of the rural cemetery movement and because of the high quality of its landscape design and monuments, Swan Point is of great importance to the history of social attitudes, landscape architecture, and sculpture.

The rural cemetery movement of the middle third of the nineteenth century, of which Swan Point is an early and excellent example, arose largely as a result of an era of reconciliation with nature which also included the American school of landscape painting and the Transcendentalist movement. The joining of the awe of nature, exemplified by the Transcendentalists, and a wish for landscape improvement, so well expressed by the work of Andrew Jackson Downing, gave rise to an artistic reform that was conceived to improve the moral character of American life. The first example of the rural cemetery, Mt. Auburn, was begun in Cambridge, Massachusetts in 1831, and soon after a number of other examples, including Swan Point in 1846 were developed in rustic, rural settings.

The shift in social attitudes toward a greater concern with the dead and their final resting place, as well as the Transcendentalist notion of communion with the Almighty through nature, were closely associated with the rural cemetery movement in general, and especially with the creation of Swan Point. Its founder, Thomas C. Hartshorn, a prominent Providence educator and intellectual, called attention as early as 1840 to the "'desolate condition of our burying grounds' and to the need of procuring a new spot for burial purposes which should have 'beauty of situation, amplitude of space, and capacity for improvement.'" In 1846, Mr. Hartshorn was able to purchase fifty-nine and one half acres of land -- approximately the southeast quarter of the present cemetery -- on the Seekonk River. He then induced a group of his friends to form a cemetery association. The General Assembly granted the group a charter as a perpetual-care cemetery, and the grounds were consecrated the following July in an inter-denominational Protestant service. As a contemporary account of the dedication of the cemetery shows, response to the new cemetery was highly favorable:

(See continuation sheet #4)

Form No. 10-300s (Rev. 10-74)

UNITED STATES DEPARTMENT OF THE INTERIOR NATIONAL PARK SERVICE

FOR NPS USE ONLY.

RECEIVED

DATE ENTERED

## NATIONAL REGISTER OF HISTORIC PLACES INVENTORY -- NOMINATION FORM

CONTINUATION SHEET

ITEM NUMBER

PAGE

We remember when we heard that we were to have a pleasant new rural cemetery, we inwardly thanked God that such a spot as Swan Point had been chosen. Besides the beauty of the place, there was something suitable in the name which it had always borne. As well as of purity, the spotless bird was an emblem of peace and repose. And then we remembered how often we had thought with dread of those old lonely places with but little shade in summer, and bleak and exposed in winter, the North and West Burial Grounds. ...we felt that to be laid in one of those mournful places, our last sleep would not be the screne rest which we had loved to imagine it would be, with flowers and trees above and attractive groves around, for the living to visit....

The growing importance of the cemetery for the living as a place to visit and as a place for reflection was emphasized by nineteenth-century moralists and philosophers; the cemetery came to be viewed as an open-air religious site where, though aided by man's guidance, the hand of God as seen through nature would dominate. From its inception, Swan Point was viewed as such a place:

Here are no altars such as heathen worshippers raised, but a genuine sacrifice is still offered. No golden or silver censer is swung, but tossed by the passing wind from many a verdant bough, precious incense rises. From the pure chalices of innumerable flowers, unsullied by false human lips, bees and insects with song shall partake mystic communion. 4

From its inception, Swan Point has been a popular site for drives and walks. Its park-like qualities have been emphasized in Providence guidebooks since the middle of the nineteenth century. Quiet afternoons spent on the grounds continue to be a popular pastime, now further encouraged by the cemetery's semi-annual flower shows.

Once the land was purchased, the development of the cemetery was placed in the capable hands of Messrs. Atwater and Schubarth, who followed the precepts of picturesque, natural planning for such sites established by A. J. Downing. The firm designed the still extant

(See continuation sheet #5)

Form No. 10-300a

### UNITED STATES DEPARTMENT OF THE INTERIOR NATIONAL PARK SERVICE

FOR NPS USE ONLY

RECEIVED

DATE ENTERED

## NATIONAL REGISTER OF HISTORIC PLACES INVENTORY -- NOMINATION FORM

**CONTINUATION SHEET** 

ITEM NUMBER

PAGE 3

scheme for the southeast section, while the First Unitarian Society Grounds were designed by Schubarth and Haines. Niles Bierragaard Schubarth continued to function as a designer for Swan Point as late as 1863. Thus, the elaborate design for the southeast quarter, as well as the general scheme for the less compact northeast quarter, provide excellent examples of Schubarth's designing talent.

In accordance with contemporary aesthetic theory concerning rural cemeteries, the hand of nature rather than human artifice was emphasized. The roadways and lots were arranged to take advantage of the scenic qualities of the land. When more drastic work was required to prepare ground for burials or roadways, an effort was made to emulate natural topography rather than to create an artificial landscape. For example, the numerous boulders removed from the earth over years are used in the large wall that surrounds the grounds. Further, the planting was to appear natural: as early as 1852, the Board of Directors acted to provide the most appropriate indigenous trees for planting in the cemetery. In spite of the intervention of man, nature was to appear as the great architect.

Since the 1870's decisions concerning design at Swan Point have rested with the superintendent, aided by the Board of Directors. A number of prominent Providence architects have been extremely active in the direction of Swan Point, including Thomas A. Tefft, James Bucklin, Alfred Stone, and John Hutchins Cady. Nationally prominent design firms have been consulted from time to time: H. W. S. Cleveland of Chicago was called in by the Board to design the adjacent Blackstone Boulevard; Olmsted and Olmsted of Brookline drew up a scheme for the development of the western section of the grounds, which has been executed (with some minor modifications) since 1911.

Because of the high quality of its landscape design, Swan Point was chosen as the site for the annual meeting of the American Cemetery Superintendents Association in August of 1907. The grounds were highly regarded by the members of that group, and by 1910 Swan Point came to be mentioned in articles on landscape architecture as a nationally prominent example of cemetery planning.

Although the hand of nature was the immediate concern in the layout of the rural cemetery, the movement helped to further other nineteenth-century artistic vogues. Cemetery brochures of the period emphasized the time-honored universal trait of proper respect for the dead, and contained numerous examples of historically and archaeologically allusive monuments. The sculptural monuments that adorn

(See continuation sheet 6 46)2 455

Form No. 40\*350a Rev. 10: 74)

### \*\*: UNITED STATES DEPARTMENT OF THE INTERIOR NATIONAL PARK SERVICE

# NATIONAL REGISTER OF HISTORIC PLACES INVENTORY -- NOMINATION FORM

FOR NPS USE ONLY

RECEIVED

DATE ENTERED

CONTINUATION SHEET

6

ITEM NUMBER . . 8

PAGE 4

the nineteenth-century graves in Swan Point are excellent examples of the interest in perpetuating burial customs of ancient Egypt, Greece, and Rome; the Middle Ages; and the Italian Renaissance. Particularly notable examples of these antiquarian monuments are the Egyptian Temple built for the Dyer Family; the Egyptoid Brown pyramid; the Lockwood sarcophagi, recalling Imperial Roman types; the Sprague gisant memorial, recalling medieval French and English sepulchral forms; and Thomas Tefft's Italianate tombs for himself and Edward B. Bohuszewicz. The high quality of workmanship of these monuments further enhances their significance as examples of nineteenth-century funeral sculpture.

In the century and a quarter since Swan Point was founded the taste for the rural cemetery has remained, though the designs used to implement this goal have changed. Swan Point continues to develop today, and while the passionate love of nature that gave rise to the highly picturesque designs of the mid-nineteenth century has subsided, contemporary growth --as well as the maintenance of older sections --remains consistent with the goals of the founders to provide a handsome park for the burial of the dead.

#### **FOOTNOTES**

Neil Harris, The Artist in American Society (New York: Simon and Schuster, 1966), p. 200.

<sup>2</sup>John Hutchins Cady, <u>Swan Point Cemetery: A Centennial History</u> (Providence, 1947), p. 11.

3"Swan Point," <u>Providence Daily Journal</u>, 14 September 1847, p. 2. 4 ibid.

<sup>5</sup>Harris, p. 202.

(See continuation sheet #7)

ा ज	No.10 300a	
Tinu	10.741	

### UNITED STATES DEPARTMENT OF THE INTERIOR NATIONAL PARK SERVICE

FOR	NPS	USE	ONLY

RECEIVED

DATE ENTERED

NATIONAL REGISTER OF HISTORIC PLACES
INVENTORY -- NOMINATION FORM

**CONTINUATION SHEET** 

7

ITEM NUMBER

8

PAGE

5

Swan Point Cemetery Site Plan

- 1. The Old Road
- 2. Ravines
- 3. Rock Pond
- 4. First Unitarian Society Grounds
- 5. Dyer Family Egyptian Revival Tomb
- 6. Thomas A. Tefft Tomb
- 7. Edward B. Bohuszewicz Tomb
- 8. George Rathbone Dyer Monument
- 9. Sprague Family Group
- 10. Grosvenor Family Plot
- 11. Joseph Brown Pyramid
- 12. Original Receiving Tomb
- 13. Offices
- 14. Service Buildings

(See continuation sheet #8)

500 892 455

im No 10 3(júa let 10-74) -

"UNHTED STATES DEPARTMENT OF THE INTERIOR NATIONAL PARK SERVICE

FOR NPS USE ONLY

RECEIVED

### NATIONAL REGISTER OF HISTORIC PLACES INVENTORY -- NOMINATION FORM

DATE ENTERED

	. *			7				
			1			6		
· ·	•					2		
//							SEEKO	)HK
A							SEEK( RIVE	R
1/8/	3	13			3 A		}	
2	A D			1		5)		
_	V			3		(2)		
					12			
	٠.							
,			 1 <del>1</del>	A			John S	>
•			17		1		11 7	
				·	<u>,                                    </u>			•

Sorm No 10-3೨೦a Rny 10-741 \* "

." UNITED STATES DEPARTMENT OF THE INTERIOR NATIONAL PARK SERVICE.

FOR NPS USE ONLY

RECEIVED

#### NATIONAL REGISTER OF HISTORIC PLACES INVENTORY -- NOMINATION FORM

DATE ENTERED

CONTINUATION SHEET

ITEM NUMBER 9

PAGE

Olmsted Brothers. (Proposed Plan for the Western Section of Swan Brookline. 5th August 1913. Deposited at Swan Point Cemetery). Point Cemetery.

Order of Services at the Consecration of the Swan Point Cemetery.

29th June 1847. Deposited at Rhode Island Historical Society Library.

Providence Daily Journal. Account of the Consecration of Swan Point

Cemetery. 14th September 1847.

Providence Journal. Alfred Stone's speech to the American Cemetery Superintendents Association at Swan Point Cemetery. 22nd August 1907.

Schubarth and Haines. (Plan for Beneficent Congregational Society Burial Ground at Swan Point Cemetery). Providence 1850.

Stone, Edwin. Memorial of the Dead: Being Notices of Monuments in Swan Point Cemetery. Providence: Providence Press Company, 1870.

Annual Report., Providence. 1869. Swan Point Cemetery.

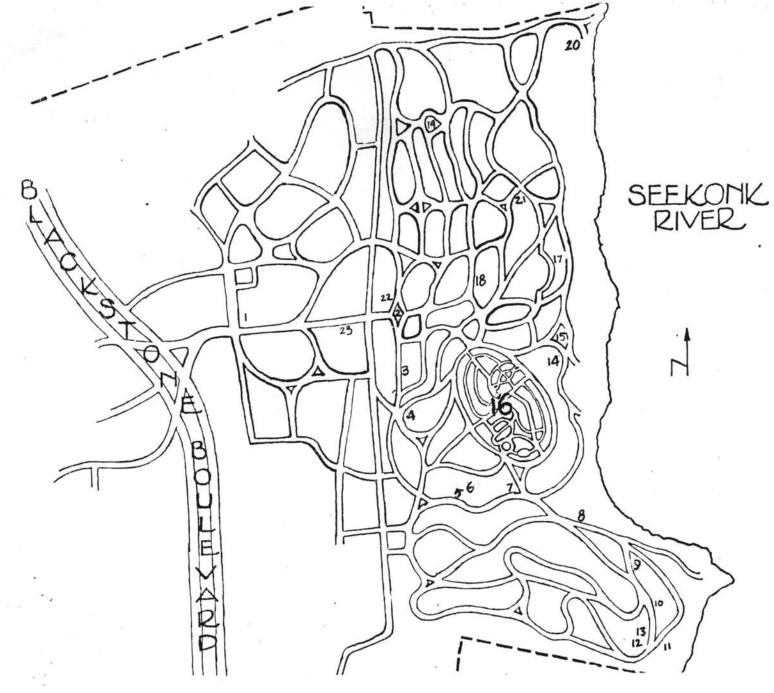
Directors Record. 21st June 1858-8th March 1883. Swan Point Cemetery.

Deposited at Swan Point Cemetery:

1846-1858. Deposited at Swan Point Swan Point Cemetery. Records. Cemetery.

## 9 MAJOR BIBLIOGRAPHICAL REFERENCES

	d of Dhodo	. (Plan for a	Swan Point	Cemetery).	Providence.	.184
Cady, John	Hutchins.	Island Histo Swan Point Co man-Standard	emetery: A	Centennia		
:			·		n sheet #9)	
	APHICAL D	0.7.0				
c[1,9]	3 0, 1 8 2, 0	[4,6]3,6]6,2,0] NORTHING [4,6]3,5]3,0,0]			4.6 3.5 3.3.0 NORTHING 4.6 3.6 3.6.0	· · · · ·
	oundary describe first par	agraph of Des	cription, S	ection 7		·
LIST	ALL STATES AND (	COUNTIES FOR PROPER	TIES OVERLAPPIN	G STATE OR COUN	ITY BOUNDARIES	<del></del>
STATE		CODE	COUNTY		CODE	
STATE	· .	CODE	COUNTY	-	CODE	
11 FORM I		BY zie Woodward		DATE		
STREET & NUM	Rhode Isl	and Historica		TELEPH	ONE	<u>77</u> .
CITY OR TOWN		it Street		401 - 277 - 26 STATE	<u>78 -                                     </u>	
	Providenci	2			n d	··
		PRESERVATIO ATED SIGNIFICANCE OF	N OFFICER	Rhode Isla CERTIFICA	ATION EIS:	······································
As the designate hereby nominat criteria and proc	HISTORIC I  THE EVALU  NATIONAL  ed State Historic Pre e this property for in	PRESERVATIO ATED SIGNIFICANCE OF STA Eservation Officer for the Inclusion in the National the National Park Service	N OFFICER F THIS PROPERTY V TE_X National Historic Pre Register and certify	Rhode Isla CERTIFICA WITHIN THE STATE LOCAL eservation Act of 19	ATION E IS:	
As the designate hereby nominat criteria and prod	THE EVALU NATIONAL ed State Historic Pre e this property for incedures set forth by the second property in th	PRESERVATIO ATED SIGNIFICANCE OF STA Eservation Officer for the Inclusion in the National the National Park Service	N OFFICER F THIS PROPERTY V TE_X National Historic Pre Register and certify	Rhode Isla CERTIFICA WITHIN THE STATE LOCAL eservation Act of 19	ATION E IS:	ne -
As the designate hereby nominat criteria and productive and produc	THE EVALU NATIONAL  ed State Historic Pre e this property for in cedures set forth by the RESENTATIVE SIGNATURE State Historic LY	PRESERVATIO  ATED SIGNIFICANCE OF  STA  Eservation Officer for the Inclusion in the National the National Park Service  IRE	N OFFICER F THIS PROPERTY V TE_X	Rhode Isla CERTIFICA WITHIN THE STATE LOCAL esservation Act of 19 that it has been e	ATION E IS: 066 (Public Law 89-665). Evaluated according to the	ne -
As the designate hereby nominat criteria and productive and produc	HISTORIC I  THE EVALU  NATIONAL  ed State Historic Pre e this property for in cedures set forth by the RESENTATIVE SIGNATU  State Historic LY  RTIFY THAT THIS P	PRESERVATIO  ATED SIGNIFICANCE OF STA  Eservation Officer for the Inclusion in the National Park Service  TIC Preservat	N OFFICER F THIS PROPERTY V TE_X National Historic Pre Register and certify  ion_Officer D IN THE NATIONAL	Rhode Isla CERTIFICA WITHIN THE STATE LOCAL esservation Act of 19 that it has been e	ATION E IS: 066 (Public Law 89-665). Evaluated according to the	ne -



### SWAN POINT CEMETERY \* KEY TO MAP

- Offices
- 2. J. B. Barnaby Monument
- 3. Earle Monument, Thomas Tefft, designer
- 4. Sprague Plot, James Bucklin, designer
- 5. Original Receiving Tomb
- 6. John Rogers Vinton Monument
- 7. Fenced plot, typical of original treatment
- 8. Vose Monument, Tefft, designer
- 9. Thomas Tefft Monument, Tefft designer
- 10. Slocum Monument
- 11. Bohuszcewicz Monument, Tefft designer
- 12. Grosvenor Plot

- 13. Joseph Brown Pyramid
- 14. Dyer Tomb
- 15. Dyer Plot
- 16. First Unitarian Society Grounds
- 17. Hoppin Monument, Tefft Designer
- 18. Sprague Plot
- 19. Sayles Plot
- 20. Marsden Perry Tomb
- 21. Ambrose Burnside Marker
- 22. Isaac Bates Marker
- 23. Alfred Stone Memorial

# Swan Point Addenda

- a. Spragut Mausolum, à la Cavill Sant Angelo
- 6. Marsden Perry Mausoleum, full-scalegenroduction of entrance to John Brown House
- c. Sayles Plot, with statut derived Iron Michelangelo's funerary saupture of Lorenzo de' Medici in the Medici Chapel, San Lorenzo, Florence
  - d. James Rogers Vinton tomb, capped by the cannow ball that killed him @ Vera Cruz
  - e. Hoppin not, with Grounstone monument
- t. Vose monument, by Tefft
- g. Partors' Rest, monument by Russell
- h. Slocumo monument, with military trappings for soldier stain in
- i. Earle monument, by Tefft
- 1. J. B. Barnacy monument
- k. Plot with Grownstone fenct, typical of early and caping & now discouraged/ Juaclowed to ensure easy maintenance, & a Tefft-Cike monument



borrowed 11/5/99 Hist. Landscapes



SWAN POINT CEMETERY PROVIDENCE, RHODE ISLAND

Photographer: William McKenzie Woodward

Date: December 1976

Negative: Rhode Island Historical Preservation

Commission

Entrance to the cemetery, view to the east



Svom Pt. NR.
brunved 11/5/99 for Hostlandscapes
ESW



SWAN POINT CEMETERY PROVIDENCE, RHODE ISLAND

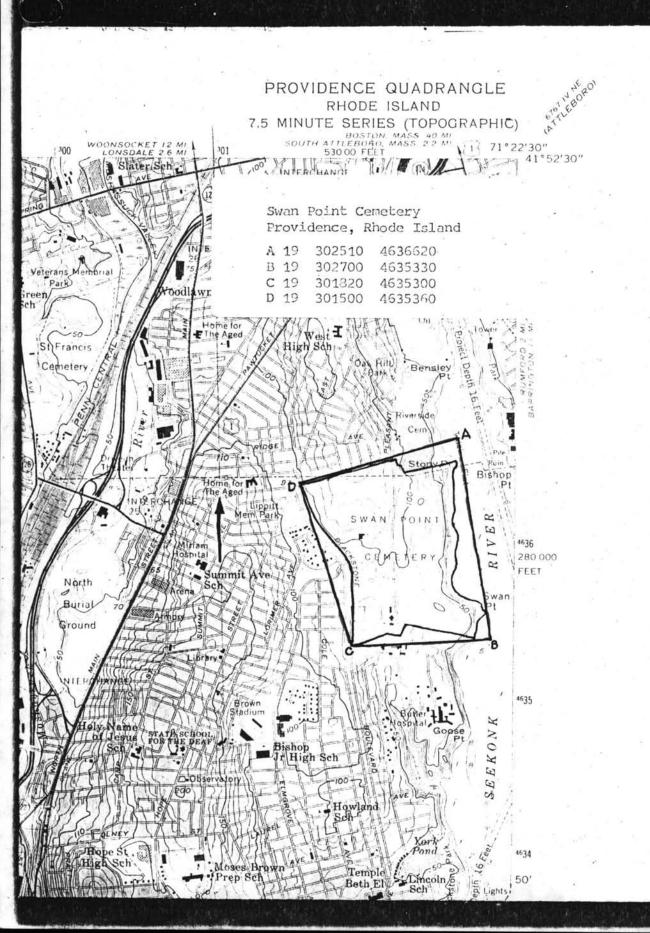
Photographer: C.E. Maguire, Incorporated


Date: 1960's

Negative: Rhode Island Historic Preservation Commission

Aeriel view of the cemetery







SWAN POINT CEMETERY PROVIDENCE, RHODE ISLAND


Photographer: William McKenzie Woodward

Date: December 1976

Negative: Rhode Island Historic Preservation

Commission

Marker for the grave of George Rathbone Dyer



SWAN POINT CEMETERY PROVIDENCE, RHODE ISLAND

Photographer: William McKenzie Woodward

Date: December 1976

Negative: Rhode Island Historic Preservation

Commission

Office and chapel, view to the southeast



SWAN POINT CEMETERY PROVIDENCE, RHODE ISLAND

Photographer: William McKenzie Woodward

Date: December 1976

Negative: Rhode Island Historic Preservation Commission

Receiving tomb designed by Thomas A. Tefft on Cedar Avenue, view to the north



SWAN POINT CEMETERY PROVIDENCE, RHODE ISLAND

Photographer: William McKenzie Woodward

Date: December 1976

Negative: Rhode Island Historic Preservation

Comission

Joseph R. Brown Pyramid, view to the northwest



SWAN POINT CEMETERY PROVIDENCE, RHODE ISLAND


Photographer: William McKenzie Woodward

Date: December 1976

Negative: Rhode Island Historical Preservation

Commission

Rock Pond, view to the southeast from Pond Avenue



SWAN POINT CEMETERY PROVIDENCE, RHODE ISLAND

Photographer: Leslie J. Vollmert

Date: December 1976

Negative: Rhode Island Historical Preservation Commission

Sprague Sarcophagus with gisants

