Form 10-300 (Dec. 1968)

UNITED STATES DEPARTMENT OF THE INTÉRIOR NATIONAL PARK SERVICE.

NATIONAL REGISTER OF HISTORIC PLACES INVENTORY - NOMINATION FORM

Rhode Island

COUNTY:
Providence
FOR NPS USE ONLY
ENTRY NUMBER DATE

(Type all entries - complete applicable sections)

	COMMON: Sixth Distric	t Court Ho	use	·				
	Colony House	or Old Sta	te Hous	30				
2. 1	OCATION	· · · · · · · · · · · · · · · · · · ·			4,0,210000			
	150, Benefit	Street						
	Providence						— 	
	Rhode Island			CODE C	Provid	ence		007
3. (LASSIFICATION (2)							
	CATEGORY (Check One)		OWNER	SHIP		STATUS	ACCES TO THE	
i	District 🖺 Building 🛣	Public X	Public	Acquisitio	n: ·	Occupied 🛣	Yes:	
	Site Structure	_	·- I	Process		Unoccupied 🗍	Restric	ted 📋
	Object [Both . [] B•	oing Conside	ered 🔲	Preservation work in progress	Unresti No:	icted (X)
	PRESENT USE (Check One of M	ore as Appropris	ate)				L	·
4.00	Commercial Industrial Educational Military Entertainment Museum OWNER OF PROPERTY OWNERS NAME:		Private Re Religious Scientific	es ide nce	Othe	er (Specify)		
	State of Rhod	e Island a	and Pro	vi dence	Plantati	ons		
	STREET AND NUMBER:	001 0 111						٠
			C+					 ,,
	State House,	90, Smith	Street		lara es			^
	CITY OR TOWN:	90, Smith	Street		STATE:	e Island	c ·	_
50%1	city or town: Providence		Street			e Island	c. 44	_
5. ° 1	CITY OR TOWN:	RIPTION	Street			e Island		_
5.801	CITY OR TOWN: Providence OCATION OF LEGAL DESC	RIPTION	Street			e Island		_
5. 1	CITY OR TOWN: Providence OCATION OF LEGAL DESC COURTHOUSE, REGISTRY OF D City Hall STREET AND NUMBER:	RIPTION SEEDS, ÉTC:				e Island		_
5.801	Providence Providence OCATION OF LEGAL DESC COURTHOUSE, REGISTRY OF D City Hall STREET AND NUMBER: Dorrance and	RIPTION SEEDS, ÉTC:		ts .	Rhod	e Island		_
5.81	Providence Providence OCATION OF LEGAL DESC COURTHOUSE, REGISTRY OF B City Hall STREET AND NUMBER: Dorrance and	RIPTION SEEDS, ÉTC:		ts .	Rhod		44.	_
5.801	CITY OR TOWN: Providence OCATION OF LEGAL DESC COURTHOUSE, REGISTRY OF D City Hall STREET AND NUMBER: Dorrance and CITY ON TOWN: Providence	RIPTION DEEDS, ÉTC: Washingtor	n Stree		Rhod	e Island	44.	
	CITY OR TOWN: Providence OCATION OF LEGAL DESC COURTHOUSE, REGISTRY OF D City Hall STREET AND NUMBER: Dorrance and CITY OR TOWN: Providence APPROXIMATE ACREAGE OF N	RIPTION DEEDS, ÉTC: Washington	n Stree		Rhod	e Island	44.	
	CITY OR TOWN: Providence COCATION OF LEGAL DESC COURTHOUSE, REGISTRY OF D City Hall STREET AND NUMBER: Dorrance and CITY OR TOWN: Providence APPROXIMATE ACREAGE OF A REPRESENTATION IN EXIST	RIPTION DEEDS, ÉTC: Washington	n Stree		Rhod	e Island	44.	
	CITY OR TOWN: Providence COCATION OF LEGAL DESC COURTHOUSE, REGISTRY OF D City Hall STREET AND NUMBER: Dorrance and CITY OR TOWN: Providence APPROXIMATE ACREAGE OF A REPRESENTATION IN EXIST TITLE OF SURVEY:	RIPTION DEEDS, ÉTC: Washingtor HOMINATED PR	n Stree	Less th	Rhod Rhod an 1 acre	e Island	44.	
6. F	CITY OR TOWN: Providence COCATION OF LEGAL DESC COURTHOUSE, REGISTRY OF D City Hall STREET AND NUMBER: Dorrance and CITY OR TOWN: Providence APPROXIMATE ACREAGE OF A REPRESENTATION IN EXIST TITLE OF SURVEY: College Hill	RIPTION DEEDS, ÉTC: Washingtor HOMINATED PR	operty:	Less th	Rhod STATE Rhod an 1 acre	e Island	44.	
6. F	CITY OR TOWN: Providence COCATION OF LEGAL DESC COURTHOUSE, REGISTRY OF D City Hall STREET AND NUMBER: Dorrance and CITY OR TOWN: Providence APPROXIMATE ACREAGE OF A REPRESENTATION IN EXIST TITLE OF SURVEY:	RIPTION DEEDS, ÉTC: Washingtor HOMINATED PR ING SURVEYS Demonstrat	operty:	Less th	Rhod Rhod an 1 acre	e Island	44.	2011
6. F	CITY OR TOWN: Providence COCATION OF LEGAL DESC COURTHOUSE, REGISTRY OF D City Hall STREET AND NUMBER: Dorrance and CITY OR TOWN: Providence APPROXIMATE ACREAGE OF A REPRESENTATION IN EXIST TITLE OF SURVEY: College Hill DATE OF SURVEY: 1959 DEPOSITORY FOR SURVEY RE	Washingtor	operty:	Less th	Rhod STATE Rhod an 1 acre	e Island	44.	2011
6. F	Providence OCATION OF LEGAL DESC COURTHOUSE, REGISTRY OF D City Hall STREET AND NUMBER: DOTTANCE AND CITY OF TOWE: Providence APPROXIMATE ACREAGE OF A REPRESENTATION IN EXIST TITLE OF SURVEY: College Hill DATE OF SURVEY: 1959 DEPOSITORY FOR SURVEY RE Providence Ci	Washingtor	operty:	Less th	Rhod an 1 acre	e Island	- 44 - 44 - • • • • • • • • • • • • • • • • • • •	

DESCRIPTION	¢-			, 3-C .			14.29.41		
COLUMN TION	(Check One)								
CONDITION	Excellent 🛣	Good 🗀	Fair 📋	Deteriorated	Ruins	Unexposed [
		(Check O	ne)			(Check One)			
INTEGRITY	Altered	(X)	Unaltered [Moved [Original Site [X			
				10051511	c				

This building was constructed in 1760-1762 and is of brick above a stone basement, with quoins and rusticated window trim of brown sandstone, a wide brick belt and additional embellishments of wood. When first built it was a rectangle of about forty by seventy feet, containing two storeys (as it still does) above a basement inserted in a steeply-sloping site between Benefit Street on the east (above) and North Main Street on the west (below). Its roof was and remains of decked, hipped form--interrupted originally on one, if not both, elevations by a central pediment at the eaves containing a circular attic window. This in turn surmounted a large, wide, pedimented window treatment directly over the entrance(s). The hipped roof was topped by a balustraded deck supporting a cupola or clock-belfry. This is the best description that can be made from an old print of the building as seen from the west (a part of Walling's 1851 Map of Providence).

Interior accommodations provided for the offices of colonial government (at that time shared between Providence and Newport) and for the government's library. On the interior, only one room—the north—east one on the 1760-1762 building's second floor—fully retains its original appearance, although throughout additions, alterations and renovations an over-all XVIII—Century manner and type of trim has been maintained.

In 1850-1851 the building was enlarged and altered by Thomas A. Tefft, but in a very sympathetic way. He extended forward a new brick entrance pavilion on the west front, with a long stair rising to a main door of Italianate aedicular form but not out of harmony with the older architecture. Surmounting this pavilion or projecting bay, he placed what looks like an adaptation of the old wooden clock tower and cupola originally in the centre of the main block's roof.

At a still later time in the XIX Century further enlargement was required, and an addition to the east front was made by Alfred Stone. He brought forth from the old east wall--directly onto the Benefit Street pavement--a block containing entrance, foyer and flanking rooms, two bays in depth and matching the original building in height. In his use of brick, of sandstone rustication etc., he was as careful and understanding as Tefft. The result is that few people to-day, unless so instructed, are aware that this building has undergone change since 1762.

This structure has been a property of the colony and state since its inception; it has always been in use and continues to be well maintained.

v	•
7	_
c	
-	-
۲	-
C	
=)
۵	_
H	-
U	7
_	_
7	
	•
	_
Ц	1
ш	J
v	
•	,

SIGNIFICANCE			Significant and the signif			
PERIOD (Check One or More as	Appropriate)					
Pre-Columbian	16th Centu	'Y 🗀	. 18th Centur	у (Х)	20th Century 🔲	
15th Century	17th Centu	ry 🔲	19th Centur	у (Х)		
SPECIFIC DATE(S) (II Applicat	ole and Known)]	760-1	762. 1850 -18 5	î ff		
AREAS OF SIGNIFICANCE (Ch	eck One or More as	Approp.	riatė)			
Abor iginal	Education		Political	X	· Urban Planning 🔲	
Prehistoric:	Engineering		Religion/Phi-		Other (Specity)	
Historic 🔲	Industry		losophy			
Agriculture 📋	Invention		Science			
Art 🗀	Lacodocage		Sculpture			
Commerce [Architecture	(20)	Social/Human-			
Communications [Literature		itari an ,			
Conservation 📋	Military		Theater	□ ·		
,	Music		Transportation			_

STATEMENT OF SIGNIFICANCE (Include Personages, Dates, Events, Etc.)

To most visitors or sightseers the attraction of this building will lie in its historic place as a one-time capitol of the state of Rhode Island, an honour shared until 1900 with the other Colony House in Newbort. It housed the legislature which by a great majority proclaimed Rhode Island as the first free and independent republic in America on May 4, 1776—two months before ratification of the Declaration of Independence in Philadelphia. The building now serves the state daily, though for judicial purposes only.

Others will find the building's architecture alone to be of interest, for it is a good example of an XVIII-Century building which, though not large, was intended to be imposing and expressive of the majesty of government. In this respect it was successful, aided by its siting. While no classical orders or really pompous academic adornments were incorporated into this basically simple building, a certain robust and solid quality was given to the brick elevations by the pronounced quoin treatment of brown stone at the corners and the vigourously rusticated surrounds of the windows. This same form of trim was wisely copied in the later additions.

Changed internal use and space requirements have not permitted all of the interior to remain as first built. However, the one second-floor room already mentioned which has kept its old trim still gives—with its cornice, pilaster and panel decoration—a good idea of an "official chamber" of the mid-XVIII Century. Added and rearranged rooms show in their decor admirable understanding of, and attunement to, the building's known age and style.

/s ·

-		dence,	Hutchins 1636-195 Ph. ntoinette	0 (Prov	iden	ce, Rh	10	de Isla	nd, 19	957), p	p. 37,	38, li	1,
	Dow	1937),	pp. 95,	110, 1 <u>1</u>	8, 1	57.		or knoo	G 151	and (III	ептопа	• ATLK	: III : 1
()(GEOG	RAPHICÁL	. DATA									83337	
	I .		AND LONGITU			-	0 R		NING TH	AND LONG E CENTER LESS THA	POINT O	F A PROP	
	CORNER	LAT	TITUDE	LON	GITUD	E	•		ATITUDE		l l	LONGITUD	E
		Degrees Mir	nutes Seconds	Degrees Mi	nutes S	econds		Degrees		Seconds	_	Minutes	
	NW				•	_		41 °	49 '	30 'N	71 °	24 ,	26 • W
	NE TE				•	. [
	S E SW					- []					
		******	ND COUNTIES					<u> </u>					
	STATE:	- 317163 7	THE COOK ITES	FOR PROP	ERTIE	CODE	-	COUNTY	TE OR C		ONDARIE		CODE
	1		•		ł		┨`	"					CODE
:	STATE:					CODE	†	COUNTY					CODE
	STATE:	•	·			CODE	†	COUNTY:		-			CODE
	STATE:					CODE	╁	COUNTY:	***************************************				CODE
			•		Ī		1						
<u> </u>	FORM	PREPARE	D.BY										6 86.3 S
	NAME AN Rich	ard B.	Harringt	on , Cons	sulta	ant						,	
		de Islan	nd Histor	ical Pre	eser	ration	ı (Commiss	ion		Mar	ch 5,]	L971
		te House	e, 90 Smi	th Stree	et		,						
	CITY OR Prov	rown: ri den c e	-				5	TATE Rhode	Islar	nd			CODE
12	STATE	LIAISON	OFFICER CE	RTIFICAT	ใดท่			N/	TIONAL	REGISTE	RVERI	FICATION	
	tional 89-665 in the evalua forth b level o	Historic Property National Report Red according the National Red significational Red	d State Liaison A nominate this egister and coing to the critical Park Service of this not state	ct of 1966 (s property f ertify that i eria and pr vice. The i omination is	Public or incl it has ocedur ecomm	Law lusion been res set nended	1,50	Nationa 1	Register	nat this pro	and His	toric Pres	
	Title _	I				· · ·		Date	Keepe	r of The N	ational R	Register	


MAJOR MIDLIOGRAPHICAL REFERENCES

UNITED STATES DEPARTMENT OF THE INTERIOR NATIONAL PARK SERVICE

NATIONAL REGISTER OF HISTORIC PLACES PROPERTY PHOTOGRAPH FORM

STATE	
Rhode Island	
COUNTY	
Providence	
FOR NPS USE OF	NLY
ENTRY NUMBER	DATE

	(Type all entries - attach to or enclose with photograph)		oh) ENTRY NUMBER	DATE
1. NAME				
сом	MON: Sixth District Court House			
AND	OR HISTORIC: Colony House or Old St	ate House		
2. LOCA	TION	ade nouse		
STRE	150, Benefit Street	***************************************	*	
CITY	Providence			
STAT	Rhode Island	CODE COUN	rv: Providence	007
3. PHOT	O REFERENCE	1 44	11 OVIGENCE	1 001
РНОТ	o credit: Historic American Buildi	ngs Survey	(Laurence E. Tilley)	
DATE	е ог рното:April, 1958		(Zearonce He littley)	-
NEGA	Washington District	1st Street	and Independence Avenue,	S. E
	TIFICATION	. OL. OOLUMOTA	•	
DES	Exterior from east.			



NATIONAL PARK SERVICE

NATIONAL REGISTER OF HISTORIC PLACES

PROPERTY PHOTOGRAPH FORM

STATE	
Rhode Island	
COUNTY	
Providence	
FOR NPS USE O	NLY
ENTRY NUMBER	DATE

-	MMON: Sixth District Court			
	D'OR HISTORICE Colony House or	Old State Ho	use	
-	CATION			
5 T	150, Benefit Street			
CI	Providence	*	,	¥.
S.T.	Rhode Island	CODE 44	Providence	co
3. PH	OTO REFERENCE		. 19 Butter	
РН	OTO CREDIT: Rhode Island Devel	opment Counc	il .	
DA	те об рното: с. 1969			
NE	Rhode Island De	velopment Corrovidence. R	uncil, Roger William hode Island, 02908	ns Building,
4. IDE	NTIFICATION	V = 17. 18.74.58		
0.0	west elevation, showi	ng entrance	pavilion and tower	added in




UNITED STATES DEPARTMENT OF THE INTERIOR NATIONAL PARK SERVICE

NATIONAL REGISTER OF HISTORIC PLACES PROPERTY PHOTOGRAPH FORM

STATE	
Rhode Island	
COUNTY	
Providence	
FOR NPS USE ON	ILY
ENTRY NUMBER	DATE

-	COMMON: Sixth District Court House		
	AND/OR HISTORIC: Colony House or Old State House		
2.	LOCATION		
	150, Benefit Street		
	CITY OR TOWN: Providence	***************************************	
	Rhode Island code county:	ovidence	007
3.	PHOTO REFERENCE		7 7
	РНОТО CREDIT: Alice Hauck		
	DATE OF PHOTO: 1971		
-	NEGATIVE FILED At: Rhode Island Historical Preservati State House, 90 Smith Street, Prov		3
4.	IDENTIFICATION	200.000, 11, 22, 02 0	
	Court room, south-west portion of first flearly XX Century woodwork in the colonial	oor, showing XIX or manner.	



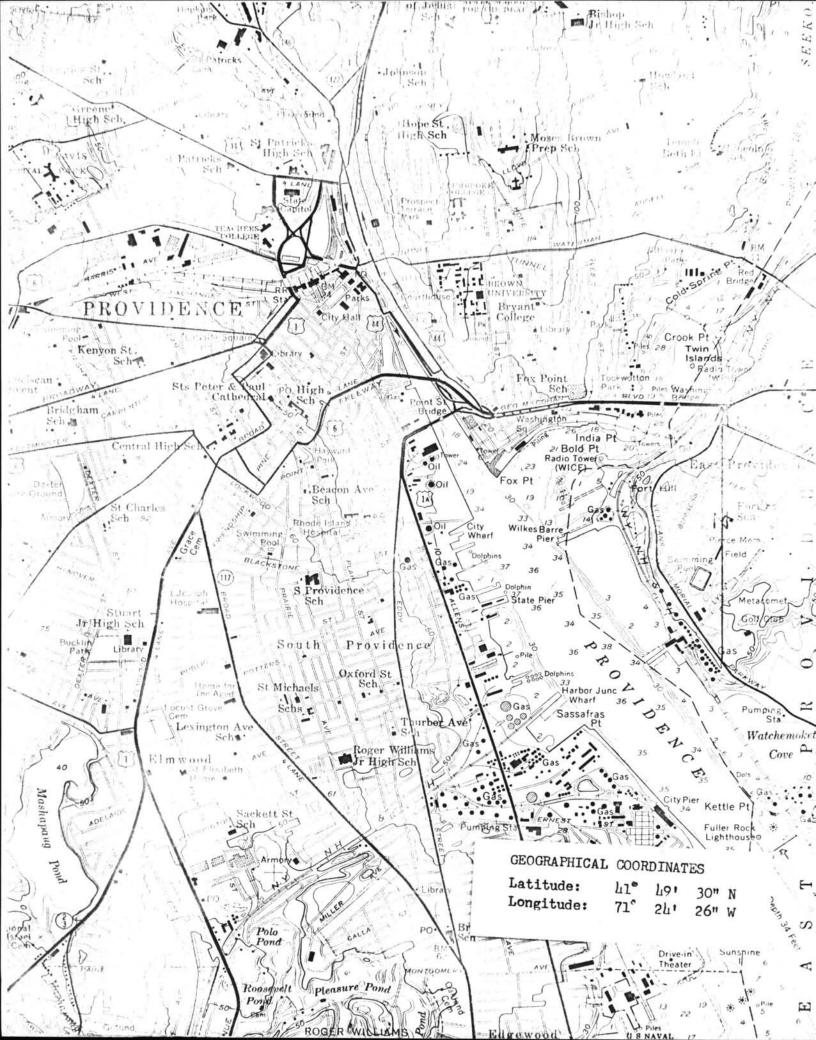
UNITED STATES DEPARTMENT OF THE INTERIOR NATIONAL PARK SERVICE

red-distriction of the law.

PROPERTY PHOTOGRAPH FORM

LY
DATE

PROPERTY PHOTOGRAPH	L	FOR NPS USE ONLY				
(Type all entries - attach to or enclose with photograph)			ENTRY NUMBER	DATE		
NAME	355 475					
COMMON: Sixth District Court House)			**************************************		
LOCATION		-				
150, Benefit Street	,			-3		
Providence						
Rhode Island	CODE		idence	007		
PHOTO REFERENCE						
PHOTO CREDIT: Arthur W. LeBoeuf						
DATE OF PHOTO: C. 1937						
State House, 90, Smith Stre				mmission		
•						
	loor (judge	e's cham	ber), showing orig	ginal		
	COMMON: Sixth District Conrt House AND/OR HISTORIC: Colony House or Old LOCATION STREET AND NUMBER: 150, Benefit Street CITY OR TOWN: Providence STATE: Rhode Island PHOTO REFERENCE PHOTO CREDIT: Arthur W. LeBoeuf DATE OF PHOTO: C. 1937 NEGATIVE FILED AT: Copy negative: Rho State House, 90, Smith Street IDENTIFICATION DESCRIBE VIEW, DIRECTION, ETC. South-west room on second for the street of the st	COMMON: Sixth District Court House AND/OR HISTORIC: Colony House or Old State House LOCATION STREET AND NUMBER: 150, Benefit Street CITY OR TOWN: Providence STATE: Rhode Island PHOTO REFERENCE PHOTO CREDIT: Arthur W. LeBoeuf DATE OF PHOTO: C. 1937 NEGATIVE FILED AT: Copy negative: Rhode Island I State House, 90, Smith Street, Provide IDENTIFICATION DESCRIBE VIEW. DIRECTION. ETC. South-west room on second floor (judge	NAME COMMON: Sixth District Court House AND/OR HISTORIC: Colony House or Old State House LOCATION STREET AND NUMBER: 150, Benefit Street CITY OR TOWN: Providence STATE: Rhode Island PHOTO REFERENCE PHOTO CREDIT: Arthur W. LeBoeuf DATE OF PHOTO: C. 1937 NEGATIVE FILED AT: Copy negative: Rhode Island Historic State House, 90, Smith Street, Providence, Rh IDENTIFICATION DESCRIBE VIEW, DIRECTION, ETC. South-west room on second floor (judge's cham)	NAME COMMON: Sixth District Court House		



Form 10-301 (July 1969)

UNITED STATES DEPARTMENT OF THE INTERIOR NATIONAL PARK SERVICE

NATIONAL REGISTER OF HISTORIC PLACES PROPERTY MAP FORM

3. Latitude and longitude reference.

LY
DATE

1. N/		Sixth District	Court House			
				tato Uo	1100	
-	****	HISTORIC: Colony H	ouse or ord s	tate no	use	
	OCATIO				3	
5	TREET	150, Benefit S	treet			
c	ITY OR	Providence				
s	TATE:	Rhode Island		CODE	COUNTY: Providence	007
3. MA	AP REF	ERENCE				
s	OURCE:	U. S. Geologic	al Survey			
50	CALE:	1: 24.000				
, 0	ATE:	1957		VIII. 2000 00 10 10 10 10 10 10 10 10 10 10 10		
4. RE	QUIRE	MENTS			•	
7		CLUDED ON ALL MAPS roperty broundaries whe	ere required.		,	