Form 10-300 July 1969)

UNITED STATES DEPARTMENT OF THE INTERIOR NATIONAL PARK SERVICE

NATIONAL REGISTER OF HISTORIC PLACES INVENTORY - NOMINATION FORM

(Type all entries - complete applicable sections)

STATE:	
Rhode Island	
COUNTY:	
Newport	
FOR NPS USE O	NLY
ENTRY NUMBER	DATE

•	COMMON: United Congrega	ational Churc	h				-
	AND/OR HISTORIC:						
(A) Sc		500000 00 10 00 0000 11 0000 00 00 00 00	400000°044111000 440000 400000 51000	parano.ca: 30.00001110 quaggara	000000000000000000000000000000000000000	10001 10 x 11 x 10 10 10	di mana sensari
2.3	LOCATION						
	Spring and Pell	am Streets					
	CITY OR TOWN:	iaii 5 01 06 03		· · · · · · · · · · · · · · · · · · ·			
	Newport	•					
	STATE			8411151		······································	
	Rhode Island,	058PO	CODE	сопиту: Хемро ј	rt	ļ-,	005 005
3.8	CLASSIFICATION		1 - 1	<u>.</u>			I.W.W.
	CATEGORY		OWNERSHIP	,	STATUS	ACCESS	BLE
	(Check One)		OWNER STILL		314103	TO THE P	UBLIC
	District K Building	☐ Public	Public Acquisitio	on;	X Occupied	Yes:	
	Site Structure	X Private	☐ In Proce	***	Unoccupied	Restric	ted
	☐ Object	☐ Both	☐ Being C	onsidered	Preservation wa	, k 🔲 Unrestr	icted
			**		in progress	□ No	\ \
	PRESENT USE (Check One or	More es Appropriete)			<u> </u>	<u> </u>	
			Pork				
			_) Private Residen		Transportation	Comment	' "
	1 ' - '	lilitory [Religious	C.	Other (Specify)	/	
	1	· · · · · · · · · · · · · · · · · · ·				/	
	III Chieffainment I i m						
		useum [Scientific				
4.	OWNER OF PROPERTY	useum	Scientific				
4.	OWNER OF PROPERTY				/		
4.,	OWNER OF PROPERTY OWNER'S NAME: United Congrega		sh (
4.	OWNER OF PROPERTY OWNER'S NAME: United Congrega	ational Churc	sh (i				
4.,	OWNER OF PROPERTY OWNER'S NAME: United Congrega STREET AND NUMBER: Spring and Pell	ational Churc	oh (
4.,	OWNER OF PROPERTY OWNER'S NAME: United Congrega STREET AND NUMBER: Spring and Pell CITY OR TOWN:	ational Churc	sh g	STATE:		, coc	
	OWNER OF PROPERTY OWNER'S NAME: United Congrega STREET AND NUMBER: Spring and Pell CITY OR TOWN: Newport	ational Churc	oh (de Island	coc	
	OWNER OF PROPERTY OWNER'S NAME: United Congrega STREET AND NUMBER: Spring and Pell CITY OR TOWN: Newport LOCATION OF LEGAL DESC	ational Churc	sh g		de Island	⊢	
	OWNER OF PROPERTY OWNER'S NAME: United Congrega STREET AND NUMBER: Spring and Pell CITY OR TOWN: Newport LOCATION OF LEGAL DESC	ational Churc	sh g		de Island	⊢	
	OWNER OF PROPERTY OWNER'S NAME: United Congregation STREET AND NUMBER: Spring and Pell CITY OR TOWN: Newport LOCATION OF LEGAL DESC COURTHOUSE, HIGISTRY OF City Hall	ational Churc	sh g		de Island	⊢	
	OWNER OF PROPERTY OWNER'S NAME: United Congregation Street and number: Spring and Pell City or town: Newport LOCATION OF LEGAL DESC COURTHOUSE, HIGISTRY OF City Hall STREET AND NUMBER:	ational Churc	sh g		de Island	⊢	
5.01	OWNER OF PROPERTY OWNER'S NAME: United Congregation Street and number: Spring and Pell City or town: Newport LOCATION OF LEGAL DESC COURTHOUSE, HIGISTRY OF City Hall STREET AND NUMBER: Broadway	ational Churc	sh g	Rhod	le Island	⊢	
5.01	OWNER OF PROPERTY OWNER'S NAME: United Congregation Street and number: Spring and Pell City or town: Newport LOCATION OF LEGAL DESC COURTHOUSE, HIGISTRY OF City Hall STREET AND NUMBER: Broadway CITY OR TOWN:	ational Churc	sh g	Rhod			I ,
5.01	OWNER OF PROPERTY OWNER'S NAME: United Congregation Street and number: Spring and Pell City or town: Newport LOCATION OF LEGAL DESC COURTHOUSE, HIGISTRY OF City Hall STREET AND NUMBER: Broadway	ational Churc	sh g	Rhod	le Island		I ,
5.81	OWNER OF PROPERTY OWNER'S NAME: United Congregation Street and number: Spring and Pelf City or town: Newport LOCATION OF LEGAL DESC COURTHOUSE, HIGISTRY OF City Hall STREET AND NUMBER: Broadway CITY OR TOWN: Newport	ational Churcham Streets RIPTION DEEDS. ETC:	sh g	Rhod			I ,
5.21	OWNER OF PROPERTY OWNER'S NAME: United Congrega STREET AND NUMBER: Spring and Pell CITY OR TOWN: Newport LOCATION OF LEGAL DESC COURTHOUSE, HIGISTRY OF City Hall STREET AND NUMBER: Broadway CITY OR TOWN: Newport REPRESENTATION IN EXIST	ational Churcham Streets RIPTION DEEDS. ETC:	sh g	Rhod) E
5.21	OWNER OF PROPERTY OWNER'S NAME: United Congregation Street and number: Spring and Pell City or town: Newport LOCATION OF LEGAL DESC COURTHOUSE, HI GISTRY OF City Hall STREET AND NUMBER: Broadway CITY OR TOWN: Newport REPRESENTATION IN EXIST	ational Churcham Streets RIPTION DEEDS. ETC:	sh (i)	Rhod) E
5.4.1	OWNER OF PROPERTY OWNER'S NAME: United Congregation Street and number: Spring and Pelity or town: Newport LOCATION OF LEGAL DESC COURTHOUSE, HIGISTRY OF City Hall STREET AND NUMBER: Broadway CITY OR TOWN: Newport REPRESENTATION IN EXIST TITLE OF SURVEY: Historic Americ	ational Churcham Streets CRIPTION DEEDS. ETC:	sh (i)	Rhod	de Island	777 coc	DE L
5.4.1	OWNER OF PROPERTY OWNER'S NAME: United Congregation STREET AND NUMBER: Spring and Pell CITY OR TOWN: Newport LOCATION OF LEGAL DESC COURTHOUSE, HIGISTRY OF City Hall STREET AND NUMBER: Broadway CITY OR TOWN: Newport REPRESENTATION IN EXIST TITLE OF SURVEY: Historic Americ DATE OF SURVEY: 1970 DEPOSITORY FOR SURVEY RE	TING SURVEYS	Survey	Rhod Rhod	le Island		DE L
5.4.1	OWNER OF PROPERTY OWNER'S NAME: United Congregation Street and number: Spring and Pelity or town: Newport LOCATION OF LEGAL DESC COURTHOUSE, HIGISTRY OF City Hall STREET AND NUMBER: Broadway CITY OR TOWN: Newport REPRESENTATION IN EXIST TITLE OF SURVEY: Historic Americ	TING SURVEYS	Survey	Rhod Rhod	de Island	777 coc	DE L
5 .⊘1	OWNER OF PROPERTY OWNER'S NAME: United Congregation Street and number: Spring and Pell City or town: Newport LOCATION OF LEGAL DESC COURTHOUSE, HIGISTRY OF City Hall STREET AND NUMBER: Broadway CITY OR TOWN: Newport REPRESENTATION IN EXIST TITLE OF SURVEY: Historic Americ DATE OF SURVEY: 1970 DEPOSITORY FOR SURVEY RE Library of Cong	TING SURVEYS can Buildings	Survey K Federal	STATE Rhod	de Island	777 coc) E
5 .⊘1	OWNER OF PROPERTY OWNER'S NAME: United Congrega STREET AND NUMBER: Spring and Pell CITY OR TOWN: Newport COLATION OF LEGAL DESC COURTHOUSE, HIGISTRY OF CITY Hall STREET AND NUMBER: Broadway CITY OR TOWN: Newport REPRESENTATION IN EXIST TITLE OF SURVEY: Historic Americ DATE OF SURVEY: 1970 DEPOSITORY FOR SURVEY RE Library of Cong	TING SURVEYS can Buildings	Survey K Federal	STATE Rhod	de Island	777 coc	DE L
5	OWNER OF PROPERTY OWNER'S NAME: United Congregation Street and number: Spring and Pell City or town: Newport LOCATION OF LEGAL DESC COURTHOUSE, HIGISTRY OF City Hall STREET AND NUMBER: Broadway CITY OR TOWN: Newport REPRESENTATION IN EXIST TITLE OF SURVEY: Historic Americ DATE OF SURVEY: 1970 DEPOSITORY FOR SURVEY RE Library of Cong	TING SURVEYS can Buildings	Survey K Federal	STATE Rhod	de Island	777 coc) E

•	_	_
١	•	1
ſ	T	1
5	Ţ	Į
_		
•		-
2		
L	,	,
~	1	ı
>	П	ı
C		•
_	_	
•	1)
_	4	ı
-	Ť	١
C	כ)
7		
U	_	
•		

· · · · · · · · · · · · · · · · · · ·			to graphy access	(Check One)		<u> </u>
CONDITION	X Excellent	☐ Good	☐ Fair	Deteriorated	Ruins	· Unexposed
CONDITION		(Check Or	10)		(Ch	eck One)
	☐ Alter	ad '	Unaltered	l.	☐ Moved	∛ Original Site

The church is a large, rectangular masonry structure, its brown Connecticut sandstone walls laid in random ashlar pattern, with regular quoining at the corners. It is, above a basement, of one high, open story internally, containing there a gallery; exterior walls are divided by a belt course at the gallery level, with a tier of large, single, round-arched windows above and smaller, paired windows below. The gable roof is carried by large timber trusses supported by the outer masonry walls and the nave arcades. The main entrance, in the west gable end framed by corner towers, has triple arched doorways under triple arched windows. The window label mouldings, the eaves and eave brackets—and particularly the arched doorways—all show (Lombardic) Romanesque Revival detail.

The corner towers are square in plan and of unequal height. The south one terminates just above the eaves line, the north one just above the ridge line, of the main roof. Originally the north tower carried a concave, steep pyramidal roof and an open cupola with a weathervane: these were lost in a hurricane but are seen in early views.

The main entrance leads to a shallow narthex; stairs to the galleries are in the corner towers left and right. Beyond the narthex is the main auditorium or sanctuary, with a high nave, single aisles to either side with galleries above, and a very shallow chancel against the east wall framed by a large arch. The sanctuary seats over 1,000. Interior walls are finished with wood wainscoting above which is plaster scored in rusticated patterns. Flat plaster ceilings are carried on deeply projecting beams with large, curved knee braces. Round-arched doorways have mediaeval-type mouldings.

Interior decoration by John LaFarge in 1880 included new colored windows, painting of the altar wall, and painting the ceilings. Blues, greens, reds, and gold predominate, and rich, deep, tapestried patterns run throughout. The east wall is done in oil paint directly on the slightly textured plaster wall. Some of the stained glass windows are signed and dated.

A parish house was added in 1908. It adjoins the original building on the east, and contains offices and meeting-rooms in two floors and a partial basement.

guth lad nioise is e

देवसामांकाचे १० जन्म नेहे

the out of development and the

s In: Lo defedaiG

v	7	۱
2	,	
C	2)
_		
۲	-	•
Ł	,	
`	_	
=)
0	Ľ	
۱		
·	•	
2		
4	_	
-	_	
L	1	1
L	Ł	J
	,	
	,	Į

PERIOD (Check One of More as A) Pre-Columbian 15th Century	ppropriate) 16th Century 17th Century	☐ 18th Century 【为 19th Century	20th Century
SPECIFIC DATE(S) (If Applicable	and Known) 1855-18	57; interior decora	ation 1880
AREAS OF SIGNIFICANCE (Chec.	k One or More as Appropri	etë) [] Political	Urban Planning
Prehistoric Historic	Engineering Industry	X Religion/Phi-	Other (Specify)
☐ Agriculture ☐ Agriculture ☐ ☐ Architecture	Invention Landscape	Science Sculpture	
☐ Art Commerce	Architecture Literature	Social/Human- . itarian	
CommunicationsConservation	☐ Military ☐ Music	☐ Theater ☐ Transportation	
This building formed in 1833 by t parishes in Newport and Ezra Stiles is the churches. The	the union of the . Their histor included in the	y goes back to the list of distinguis	Congregational late 17th century, shed ministers of

(LUMI-1073) of Dr. Thatoner in Newport's history.


The cornerstone of the present building was laid December 5, 1855, and the building was dedicated January 15, 1857. The building was designed by the architect Joseph C. Wells. Builders and contractors included, for carpentry, John Sniffen; for masonry, Samuel McCorkle and Sons; for stone-cutting, William Crommelin. In 1880 the interior of the church was decorated by John LaFarge, and it contains important examples of his mural-painting and stained glass work.

The United Congregational Church is an interesting and well-preserved example of the Romanesque Revival, brownstone churches of the mid-19th century, and as such has a unique spot in the history of Newport's church architecture. It is particularly well sited, and it forms an important architectural accent in a predominately residential or residentially-scaled urban setting.

<u>c</u>	ongregationalism, Church of Newpo	including a	shor	t	Newpon	of the	ne Unit	ed Con	gregat	ional
'	1970).	n v, milode a	STATIO		(Hompoz	i o , i u i v	71 C - TOT	una, o	• 1/0/	
<u>п</u>	ocuments, a colour	and lithour	nh an	a	earlw i	nhotom	ranha o	wned h	v the	
	United Congrega							willou D	y Uno	
			•							İ
	OGRAPHICAL DATA			7			9 (C) (A) (A)	1900 E 1900	4.25	S 244 CS
	LATITUDE AND LONGITU	DE COORDINATE	E 5	0			AND LONG			
DE	FINING A RECTANGLE LOC	ATING THE PROF	PERTY	R			LESS THA	N TEN AC	RES	
CORN	ER LATITUDE	LONGITUE				ATITUDE			ONGITUD	
	Degrees Minutes Seconds	Degrees Minutes	Seconds		Degrees	Minutes 29 *	Seconds 10 " N	Degrees 71 °	Minutes 18 '	L8 W
NW					41.	29	TO M	(1	10	до w
NE SE										
SW					<u> </u>					
APPR	OXIMATE ACREAGE OF NO									
L157	ALL STATES AND COUNTIE	S FOR PROPERTI				ATE OR C	OUNTY BO	UNDARIE		CODE
STAT	E:		CODE	\dashv	COUNTY					CODE
STAT	F:		CODE	\dagger	COUNTY:					CODE
317	L .			1						
STAT	E:		CODE	+	COUNTY:		·			CODE
				7	·.					
STAT	E:	· · · · · · · · · · · · · · · · · · ·	CODE	J	COUNTY:					CODE
-					1 ,				/	
11. FO	RM PREPARED BY									
	AND TITLE:									
	smund R. Overby, F	roject Supe	Prviso	r				DATE		····
	NIZATION	hid I admin - Cu	l	NT				i	·	070
	istoric American E	ourigings of	irvey	Ne	wport r	rojeci	<u>,</u>	LAUR	ist, l	910
L	O Bridge Street	• . •			•					
	OR TOWN:			1	STATE					CODE
	ewport		•	1	Rhode	Teler	d 028h	O		1.1.
	ATE LIAISON OFFICER C	ERTIFICATION					REGIST		FICATIO	THE RESIDENCE OF STREET, STREE
12-331	A :: C : C : A : D : C : C : C : C : C : C : C : C : C			*	1	<u> </u>				
		Off! f 41	. No			•				
	the designated State Liai				I hereby	certify t	hat this p	roperty İs	included	in the
	onal Historic Preservation . -665), I hereby nominate th				Nationa	i Registe	er.			
	the National Register and			-	(C)		:			
	aluated according to the cr				- (. - #					
	th by the National Park Se				1 = 1 1 1			771.	Anda Des	n a resolt on
	vel of significance of this			ŀ	Chief, C	Ullice of	Archeolog	y and mis	noric Fie	Servation
. -	National State	•		-	i '		•	•		
					.					
İ					∵Date					•
N	ame		·	-	ATTEST	г:				1
			•	ļ			•			
	it la									
' '	itle			-		V	er of The l	Vational 1	Padiatas	
	<i>i</i> ,					reeb	er or ane l	TOLICHIAL I	regioner.	
D	ate .				Date					

9. MAJOR BIBLIOGRAPHICAL REFERENCES

Newport Mercury, December 8, 1855.




UNITED STATES DEPARTMENT OF THE INTERIOR NATIONAL PARK SERVICE

NATIONAL REGISTER OF HISTORIC PLACES

PROPERTY PHOTOGRAPH FORM

STATE	
Rhode Island	
COUNTY	
Newport	
FOR NPS USE ON	ILY
ENTRY NUMBER	DATE

	(Type all entries - attach to or enclose with	photograp	h) ENTRY NUMBER	DATE
1.	NAME			
-	COMMON: United Congregational Church			
	AND/OR HISTORIC:			
2.	LOCATION			
	Spring and Pelham Streets			
	CITY OR TOWN: Newport			
		DE COUN	Newport	005
3.	PHOTO REFERENCE		State of the state	
	рното сверит: Historic American Buildings	Survey		
	DATE OF PHOTO: 1970			
	Washington, D. C.	epender	ce Avenue and 1st St.,	S. E.,
4.	IDENTIFICATION			
	DESCRIBE VIEW, DIRECTION, ETC.	1		
	West front.			




UNITED STATES DEPARTMENT OF THE INTERIOR NATIONAL PARK SERVICE

NATIONAL REGISTER OF HISTORIC PLACES PROPERTY PHOTOGRAPH FORM

STATE	
Rhode Island	
COUNTY	
Newport	
FOR NPS USE ON	LY
ENTRY NUMBER	DATE

(Type all entries - attach to or encl	ENTRY NUMBER	DATE	
1. NAME			
COMMON:United Congregational Chur	ch		
AND/OR HISTORIC:			
2. LOCATION			
Spring and Pelham Streets	-		
city or town: Newport			
Rhode Island	CODE COUNTY: Newpo	rt	005
3. PHOTO REFERENCE			
рното сверит: Historic American Bui	ldings Survey		
DATE OF PHOTO: 1970	and and and and and and and and and and		
Washington, D. C.	ss, Independence Av	enue and 1st St.,	S. E.,
4. IDENTIFICATION		-	
Church auditorium, looking choir loft.	towards south-west	, showing organ a	nd



UNITED STATES DEPARTMENT OF THE INTERIOR NATIONAL PARK SERVICE

NATIONAL REGISTER OF HISTORIC PLACES PROPERTY PHOTOGRAPH FORM

Z

2

Z

ш ш S

Rhode Island	
Newport	
FOR NPS USE ON	LY
ENTRY NUMBER	DATE

(Type all entries - attach to or enclose with photograph)		tograph)	ENTRY NUMBER	DATE
1. NAME				
COMMON: United Congregational C	hurch			
AND/OR HISTORIC:				
2. LOCATION				
street and number: Spring and Pelham Stree	ts			-
CITY OR TOWN: Newport				
Rhode Island	CODE	county: Newpor	t	005
3. PHOTO REFERENCE				
рното сверит: Historic American	Buildings Su	rvev		-
DATE OF PHOTO: 1970	9			
NEGATIVE FILED AT: Library of Congression, D.	ress, Indepe	endence Aven	ue and 1st St.,	S. E.,
4. IDENTIFICATION				
DESCRIBE VIEW, DIRECTION, ETC.				
North side.				

THE STATE OF THE S 3 (G)


UNITED STATES DEPARTMENT OF THE INTERIOR NATIONAL PARK SERVICE

NATIONAL REGISTER OF HISTORIC PLACES

PROPERTY PHOTOGRAPH FORM

STATE	
Rhode Island	
COUNTY	
Newport	
FOR NPS USE ON	ILY
ENTRY NUMBER	DATE

	COMMON: United Congregational Chur	rch			
_	AND/OR HISTORIC:				
2.	LOCATION			-	
	Spring and Pelham Streets				
	Newport				
	Rhode Island	CODE	Newport	005	
3.	PHOTO REFERENCE				
	рното сверит: Historic American Buildings Survey				
	DATE OF PHOTO: 1970				
	NEGATIVE FILED AT: Library of Congres Washington, D. C.	s, Indep	endence Avenue and 1st	St., S. E.,	
4	IDENTIFICATION		-		



UNITED STATES DEPARTMENT OF THE INTERIOR NATIONAL PARK SERVICE

PROPERTY PHOTOGRAPH FORM

(Type all entries - attach to or enclose with photograph)

DATE

	COMMON: United Congregational Church				
	AND/OR HISTORIC:				
2.	LOCATION				
	STREET AND NUMBER:				
	Spring and Pelham Streets				
	CITY OR TOWN:				
	Newport				
	Rhode Island	LILI Newport	00		
3.	PHOTO REFERENCE	ttt Nowpord	100		
	рното сверит: Historic American Buildings Survey				
	DATE OF PHOTO: 1970				
	NEGATIVE FILED AT: Library of Congres Washington, D. C.	s, Independence Avenue and 1st	St., S. E.		
4	IDENTIFICATION				



Form 10-301 (July 1969)

UNITED STATES DEPARTMENT OF THE INTERIOR NATIONAL PARK SERVICE

PROPERTY MAP FORM

(Type all entries - attach to or enclose with map)

Rhode Island	
Newport	
FOR NPS USE O	NLY
ENTRY NUMBER	DATE

	COMMON: United Congregational Ch	unah			
	AND/OR HISTORIC:	luren			
-	OCATION				
	Spring and Pelham Street	S			
	Newport				
	Rhode Island	CODE	Newport	copy	
3. M	AP REFERENCE		-		
5	U. S. Geological Survey				
s	SCALE: 1: 24.000	Gr.			
C	DATE: 1957	4	3		
4. R	EQUIREMENTS				
	BE INCLUDED ON ALL MAPS Property broundaries where required. North arrow.				