Form 10-300 (July 1969)

UNITED STATES DEPARTMENT OF THE INTERIOR NATIONAL PARK SERVICE

NATIONAL REGISTER OF HISTORIC PLACES INVENTORY - NOMINATION FORM

(Type all entries - complete applicable sections)

Rhode Island	
COUNTY:	
Newport	
FOR NPS USE ONL	Y
ENTRY NUMBER	DATE

1.	NAME								11 1 1 1 1 1 1 1 1 1 1 1 1 1 1 1 1 1 1	
	COMMON:					•				
	Shiloh Church									_
	Trinity School F	House			•					
a 0.8	LOCATION	nouse	: 49-31 (19-31-93)				anticotarina (in	98.71.2899.88.29.88	897 JAPEN TORSO 884 99	33333
Z:8	STREET AND NUMBER:						0.000000000			3380
	25 School Street	t .								
	CITY OR TOWN:						· · · · · ·			
•	Newport							•		İ
	STATE			CODE	COUNTY:	 -			COD	_
	Rhode Island, 02	28110		44	Newp	ort			005	┧
39	CLASSIFICATION		1,011000000					000000000000000000000000000000000000000	W. J. W. W.	
	CATEGORY	T				<u> </u>	•	ACCE	SSIBLE	
	(Check One)		OWNER	RSHIP	Ì	STATUS	•		E PUBLI	c l
	District (X Building	Public	Public	Acquisiti	ion:	C Occupied		Yes		\neg
	Site Structure	T Private		In Pro	• •	Unoccupied	ļ	☐X Res		
	Object	Both	Ì	_	Considered	Preservation			estricted	
				_		in progre		□ No		
		1								
	PRESENT USE (Check One or M									\dashv
	·	overnment [_			Transportation		[] Сотп	nents	
	1 12	dustrial (-	ote Reside	nce 🗀	Other (Specify)	•			-
	(**X Educational Mi									
	Time to the control of the control o	. 5.		plous 			•			-
	1	. 5.	Scien	-		11511 1	-			-
4.	OWNER OF PROPERTY	. 5.		-	_		- -		(d. 15)	- - - - - - - -
4.	OWNER OF PROPERTY	JEOUM [-		•	-		**	-
4.	OWNER OF PROPERTY CONNERS NAME: Shiloh Paptist S	JEOUM [-			-			- - - -
4.	OWNER OF PROPERTY CONNERS NAME: Shiloh Paptist S STREET AND NUMBER:	Society '		-	· .	•	-		₹ Ý × ·	-
4.	OWNER OF PROPERTY OWNER'S NAME: Shiloh Raptist S STREET AND NUMBER: 25 School Street	Society '		-	· · ·	•	-		¥ 9 ×	- - - - - - - - - - - - - - - - - - -
4.	OWNER OF PROPERTY OWNER'S NAME: Shiloh Raptist S STREET AND NUMBER: 25 School Street	Society '		-	STATE:	a Taland	- - - - -		CODE	1/21
	OWNER OF PROPERTY OWNER'S NAME: Shiloh Paptist S STREET AND NUMBER: 25 School Street CITY OR TOWN: Newport	Society		-	1.	e Island,	0284		CODE Uh	
	OWNER OF PROPERTY OWNER'S NAME: Shiloh Paptist S STREET AND NUMBER: 25 School Street CITY OR TOWN: Newport COCATION OF LEGAL DESC	Society t		-	1.	e Island,	0284			
	OWNER OF PROPERTY OWNER'S NAME: Shiloh Paptist S STREET AND NUMBER: 25 School Street CITY OR TOWN: Newport COCATION OF LEGAL DESC COURTHOUSE, REGISTRY OF D	Society t		-	1.	e Island,	0284			
	OWNER OF PROPERTY OWNER'S NAME: Shiloh Paptist S STREET AND NUMBER: 25 School Street CITY OR TOWN: Newport COCATION OF LEGAL DESC	Society t		-	1.	e Island,	0284			
	OWNER OF PROPERTY OWNER'S NAME: Shiloh Paptist S STREET AND NUMBER: 25 School Street CITY OR TOWN: Newport COCATION OF LEGAL DESC COURTHOUSE, REGISTRY OF D City Hall STREET AND NUMBER:	Society t		-	1.	e Island,	028 <u>1</u>			
	OWNER OF PROPERTY OWNER'S NAME: Shiloh Paptist S STREET AND NUMBER: 25 School Street CITY OR TOWN: Newport COCATION OF LEGAL DESC COURTHOUSE, REGISTRY OF D City Hall	Society t		-	Rhod	e Island,	0284	.0	ПŢ	
	OWNER OF PROPERTY OWNER'S NAME: Shiloh Paptist S STREET AND NUMBER: 25 School Street CITY OR TOWN: Newport COCATION OF LEGAL DESC COURTHOUSE, REGISTRY OF D City Hall STREET AND NUMBER: Broadway CITY OR TOWN:	Society t		-	Rhod	. :		.0	ηή	
	OWNER OF PROPERTY OWNER'S NAME: Shiloh Paptist S STREET AND NUMBER: 25 School Street CITY OR TOWN: Newport COCATION OF LEGAL DESC COURTHOUSE, REGISTRY OF D City Hall STREET AND NUMBER: Broadway	Society t		-	Rhod	e Island,		.0	ПŢ	
5.	OWNER OF PROPERTY OWNER'S NAME: Shiloh Paptist S STREET AND NUMBER: 25 School Street CITY OR TOWN: Newport COCATION OF LEGAL DESC COURTHOUSE, REGISTRY OF D City Hall STREET AND NUMBER: Broadway CITY OR TOWN: Newport	Society t RIPTION DEEDS, ETC:		-	Rhod	. :		.0	ηή	78
5.	OWNER OF PROPERTY OWNER'S NAME: Shiloh Paptist S STREET AND NUMBER: 25 School Street CITY OR TOWN: Newport COCATION OF LEGAL DESC COURTHOUSE, REGISTRY OF D City Hall STREET AND NUMBER: Broadway CITY OR TOWN:	Society t RIPTION DEEDS, ETC:		-	Rhod	. :		.0	ηή	
5.	OWNER OF PROPERTY OWNER'S NAME: Shiloh Paptist S STREET AND NUMBER: 25 School Street CITY OR TOWN: Newport COCATION OF LEGAL DESC COURTHOUSE, REGISTRY OF D City Hall STREET AND NUMBER: Broadway CITY OR TOWN: Newport REPRESENTATION IN EXIST.	Society t RIPTION DEEDS. ETC:) Scien	ntific	Rhod STATE Rhod	e Island,		.0	ηή	
5.	OWNER OF PROPERTY OWNER'S NAME: Shiloh Paptist S STREET AND NUMBER: 25 School Street CITY OR TOWN: Newport COCATION OF LEGAL DESC COURTHOUSE, REGISTRY OF D CITY Hall STREET AND NUMBER: Broadway CITY OR TOWN: Newport REPRESENTATION IN EXIST.	Society t RIPTION DEEDS. ETC:	Scien	. Histo	Rhod STATE Rhod Oric Build	e Island,	O2 8L	0	ηή	
5.	OWNER OF PROPERTY OWNER'S NAME: Shiloh Paptist S STREET AND NUMBER: 25 School Street CITY OR TOWN: Newport COCATION OF LEGAL DESC COURTHOUSE, REGISTRY OF D City Hall STREET AND NUMBER: Broadway CITY OR TOWN: Newport REPRESENTATION IN EXIST. TITLE OF SURVEY: Rhode Island Sta	Society t RIPTION DEEDS. ETC:	Scien	ntific	Rhod STATE Rhod	e Island,	O2 8L	.0	ηή	
5.	OWNER OF PROPERTY OWNER'S NAME: Shiloh Paptist S STREET AND NUMBER: 25 School Street CITY OR TOWN: Newport COCATION OF LEGAL DESC COURTHOUSE, REGISTRY OF D City Hall STREET AND NUMBER: Broadway CITY OR TOWN: Newport REPRESENTATION IN EXIST. TITLE OF SURVEY: Rhode Island Sta DATE OF SURVEY: 1970 DEPOSITORY FOR SURVEY REG	Society t RIPTION DEEDS. ETC: ING SURVEYS atewide Surve	Scient	Histor Federal	Rhod STATE Rhod Oric Build X State	e Island,	O2 8L	0	ПП	
5.	OWNER OF PROPERTY OWNER'S NAME: Shiloh Paptist S STREET AND NUMBER: 25 School Street CITY OR TOWN: Newport COCATION OF LEGAL DESC COURTHOUSE, REGISTRY OF D City Hall STREET AND NUMBER: Broadway CITY OR TOWN: Newport REPRESENTATION IN EXIST TITLE OF SURVEY: Rhode Island Sta	Society t RIPTION DEEDS. ETC: ING SURVEYS atewide Surve	Scient	Histor Federal	Rhod STATE Rhod Oric Build X State	e Island,	O2 8L	0	ПП	
5.	OWNER OF PROPERTY OWNER'S NAME: Shiloh Paptist S STREET AND NUMBER: 25 School Street CITY OR TOWN: Newport COCATION OF LEGAL DESC COURTHOUSE, REGISTRY OF D City Hall STREET AND NUMBER: Broadway CITY OR TOWN: Newport REPRESENTATION IN EXIST TITLE OF SURVEY: Rhode Island Sta DATE OF SURVEY: 1970 DEPOSITORY FOR SURVEY REG Rhode Island His STREET AND NUMBER:	Society t RIPTION DEEDS. ETC: ING SURVEYS atewide Surve	Science Scienc	Histor Federal	Rhod STATE Rhod Oric Build X State	e Island,	O2 8L	0	ПП	
5.	OWNER OF PROPERTY OWNER'S NAME: Shiloh Paptist S STREET AND NUMBER: 25 School Street CITY OR TOWN: Newport COCATION OF LEGAL DESC COURTHOUSE, REGISTRY OF D City Hall STREET AND NUMBER: Broadway CITY OR TOWN: Newport REPRESENTATION IN EXIST. TITLE OF SURVEY: Rhode Island Sta DATE OF SURVEY: 1970 DEPOSITORY FOR SURVEY REG Rhode Island His	Society t RIPTION DEEDS. ETC: ING SURVEYS atewide Surve	Science Scienc	Histor Federal	Rhod STATE Rhod Oric Build X State	e Island,	O2 8L	O Cocal	ПП	
5.	OWNER OF PROPERTY OWNER'S NAME: Shiloh Paptist S STREET AND NUMBER: 25 School Street CITY OR TOWN: Newport COCATION OF LEGAL DESC COURTHOUSE, REGISTRY OF D City Hall STREET AND NUMBER: Broadway CITY OR TOWN: Newport REPRESENTATION IN EXIST TITLE OF SURVEY: Rhode Island Sta DATE OF SURVEY: 1970 DEPOSITORY FOR SURVEY REG Rhode Island His STREET AND NUMBER: State House, 90	Society t RIPTION DEEDS. ETC: ING SURVEYS atewide Surve	Science Scienc	Histor Federal	Rhod STATE Rhod Commission	e Island,	02.814	O C	717	

•		
•	•	1
_	_	
ſ	,	ì
Г	T	Į
-	-	•
2	Č	
L	•)
-	-	ı
7	С	ı
c	-	•
•		
r	_	
ŧ	1	,
-	٦	ı
_		۰
_		
C	,	
	_	
2	_	
U	•	

				(Check One)	······································	
CONDITION	☐ Excellent	X Good	☐ Fair	Deteriorated	Ruins	Unexposed
33113111311		(Check On	(e)		(Che	ck One)
	□X Alter	ed	☐ Unaltered	ļ		□X Original Site

Shiloh Church, originally the Trinity School building, stands at the south-west corner of Mary and School Streets. The site was designated as school land by Walter Clarke, four times governor of the Rhode Island colony. Miss Franklin notes deeds as early as 1712 referring to "ye new school house. Mr. Mason refers to a lot lease made to Mr. Bennett contained in Nathaniel Kay's bequest to Trinity Church. The first Kay-endowed school was built in 17lil; Cornelius Bennett was its first master.

The second Kay school—the present building—was built in 1799. On February 11, 1799, the wardens and vestry of Trinity Church voted "that a school house be built on the lot where the old house stood; that it be 10 ft. long and 25 ft. wide; a tower of eight ft. square, rising out of the body of the building at the east end, eight ft. above the roof; that there be a cellar under the whole; that a chimney be built at the west end in the centre; that there by two arched windows at the west end of 24 squares of 7x9 glass, exclusive of the arch and three such windows on each side, and that the whole be finished in a plain, neat manner ..."

This building was a rectangular Georgian structure, gable-end to the street. The foundation is of fieldstone, and there is a granite stoop. The entrance is flush with the sidewalk on School Street; there is no sidewalk on the Mary Street side. Two small alleys are on the south and west sides of the property. Present wall covering is shingle and clapboard. The entrance was remodelled by Shiloh Church in 1897. Stained glass has been substituted for the original small panes of clear glass in the arched windos. The short tower over the entrance has a boldly projecting classical cornice. Above it the octagonal cupola or belfry has open arches between slender, plain supports. A course of dentils runs directly below its cornice. The cupola has a concave umbrella roof with a turned, ball-capped finial which may originally have held a weathervane.

In 188h an annex structure of greater height than the church was built directly onto its south side. This contains a parish hall at ground-level, with living quarters for the pastor above. It is an adjoined parallel rectangle of two storeys carrying a third floor within a decked mansard roof with bracketted cornice. Above the ground floor, the upper portion of this structure has been projected in "garrison-house" fashion. At the front of the second floor is a central, three-window angular bay or oriel; a dormer with paired windows is at the front of the third, or mansard, floor. The building is clapboarded like the church beside it.

(See Continuation Sheet.)

Form 10-300a (Dec. 1968)

UNITED STATES DEPARTMENT OF THE INTERIOR NATIONAL PARK SERVICE

NATIONAL REGISTER OF HISTORIC PLACES INVENTORY - NOMINATION FORM

STATE ,	
Rhode Isla	and
COUNTY	
Newport	
FOR NPS USE C	NLY
ENTRY NUMBER	DATE

(Continuation Sheet)

(Number all entries)

7. Description.

The interior of the old school-church is open to the roof, forming a plain, barn-like preaching hall. The strong, plain roof timbers of the building proclaim its early construction, though the rafter-ends have been, in the course of renovations, given supposedly-supporting wall brackets of simple, sawn "Gothic" form. At the east end, a small vestibule projects into the building and has at one side stairs leading to a gallery across that end of the building. This gallery is supported on robust, plain wooden piers with knee-brackets given sawn curves on their undersides; it is railed with plain vertical boarding. Probably at the same time that the gallery was introduced, a shallow altar or pulpit area was pushed out at the west end of the building; a high window cut above this area; and paired arched windows cut above the entrance at the east, at gallery level.

ERIOD (Check One or More as .	Appropriate)		C
Pre-Columbian	16th Century	↑8th Century	20th Century
15th Century	17th Century	[X] 19th Century	
SPECIFIC DATE(S) (If Applicable	10 and Known) 1799, 18	373, 1884	
REAS OF SIGNIFICANCE (Che	ock One or More se Appropris	te)	
Abor Iginal	(X) Education	□ Political	Urban Planning
Prehistoric	Engineering '	(X) Religion/Phi	Other (Specify)
Historic	Industry	losophy	·
Agriculture	Invention	Science	· <u>* </u>
Architecture	Landscape	[] Sculpture	
Art	Architecture	Social/Human-	
Commerce	Literature	itarian	
Communications	Military	☐ Theater	<u></u>
Conservation	Music	Transportation	

TEMENT OF SIGNIFICANCE

Nathaniel Kay, collector of customs in Newport in the reign of Queen Anne, died in 1734, bequeathing his entire estate (after his widow's usufruct) to Trinity Church, to found "a school to teach ten poor boys their grammar and the mathematics gratis." The first Trinity School was erected in 1711 and replaced by the present building in 1799. Operation of a day school under the Kay endowment continued here until 1867.

In 1868 the school-house was sold for \$ 2,000 to the Negro congregation of Shiloh Church, which had been founded in 186h by the Rev. Edmund Kelley. In 1873 \$ 1,600 was spent on renovations to the building. The long and constructive pastorship of the Rev. Henry Jeters, highly regarded in Newbort, began in 1875 and encompassed the construction of the adjacent parish hall, with parsonage above, in 188h.

In use for either educational or religious purposes for nearly 175 years, the building of 1799--together with its annex--continues to house the Shiloh congregation, small in number but staunch and spiritually rich, proudly independent yet actively participant in community and cultural affairs.

	Trin	Island, l ity Churc	89L), р h, Newp	in: Annals p. 28, 36, ort, Rhode F., and Scu	71, 75 Island	-78, 83 : Vest	, 8L, 8	37-89, ords, p	201, 2: p. 2-50	12, 219 5.	
				ort, Rhode							
- {		1952), p.					<u> </u>		,,,,,,,,,,,,,,,,,,,,,,,,,,,,,,,,,,,,,,,		,
	Fran	klin, Sus	an B.:	Division S	treet,	a Memo:	ry and	a Warn	ing (i	n Bulle	etin
				istorical S							
				wenty-five							<u>ist</u>
(10)	CEOCÍ	Church RAPHICAL D	Prov	id enc e, Rho	de_Isl	and, 19	01.) , _{- Pl}	5 - 9,	12-18	7000000	
100	,,,,,,,,,,,,,,,,,,,,,,,,,,,,,,,,,,,,,			DE COORDINATE	s			AND LONG			
	DEFIN	IING A RECTA	NGLE LOC	ATING THE PROP		-		CENTER			ERTY
;	CORNER	LATIT	UDE	LONGITUE		R	LATITUDE		L	ONGITUD	E
		Degrees Minut	es Seconds	Degrees Minutes	Seconds			Seconds		Minutes	Seconds
	NA	•			•	41°	29	17 N	71 °	18	45 W
	NE				<u>.</u>						.
	SE										1
	APPROXI			INATED PROPER							
	LIST ALL	L STATES AND	COUNTIES	FOR PROPERTI	ES OVERL	APPING ST	ATE OR C	OUNTY BO	UNDARIE	3	
	STATE:			•	CODE	COUNTY					CODE
		·									
	STATE:	•			CODE	COUNTY:				•	CODE
				<u>.</u>							CODE
	STATE:	•		,	CODE	COUNTY:				*	
			,		CODE	COUNTY:			···		CODE
	STATE:			Γ_{\cdot}	·				•		
1	EOPU	PREPARED	ŖΥ		1						
888.37		ND TITLE:	₩ ; • 000,0000,0000,0000								
	Rutl	h Kennedy	Myers								
	ORGANIZ	ZATION					•		DATE	-0 -	
				<u>ical Preser</u>	vation	Commiss	ion		Feb.	28, 1	.971
		AND NUMBER			-	\			4.5	U	
•	Stat	te House,	90 Smi	th Street	·	STATE	<u>-</u>				CODE
		vidence	+ + +	* * * * * * * * * * * * * * * * * * *			Island	, 0290	3		1111
12	ı		FICEPSC	ERTIFICATION				REGIST		CATION	
100		L LIAIDON OI			7					·····	-
				0451 6 11	***	1					٠
	1	**		on Officer for the act of 1966 (Publ		I hereby	certify t	hat this pr	operty is	included	in the
	I			s property for in		Nationa	1 Registe	г.			'
	1		•	ertify that it hos			,			•	
	ł.			teria and proced							
	L	•	_	vice. The recom			0(()(Archeolog:		taria Pro	a a brus t lon
	level	of significance	e of this n	omination is:		Chief, C	Nince or	Archeolog;	y and mis	ionic ries	Servation
	N	Tational 📋	State	Local	X	∦					j
		•		•		Date	•	1		•	
	,	٠.									——- I
			,								
	Name		<u> </u>		-/1	ATTEST	Γ:				
	Name		· · · · · · · · · · · · · · · · · · ·	· · · · · · · · ·	(7)		Γ:				
	Title.	<u> </u>	• • • • • • • • • • • • • • • • • • • •		.,		Γ:				
			i i		;x			r of The N	lational R	egister .	
		,			***			r of The N	lational R	legister	

9. MAJOR BIBLIOGRAPHICAL REFERENCES



No. 2

UNITED STATES DEPARTMENT OF THE INTERIOR NATIONAL PARK SERVICE

NATIONAL REGISTER OF HISTORIC PLACES

PROPERTY PHOTOGRAPH FORM

TATE	
Rhode Island	
OUNTY	
Newport	
FOR NPS USE ON	LY
ENTRY NUMBER	DATE

(Type all entries - attach to	or enclose with photograph	h) —————	
1. NAME			
common: Shiloh Church			
AND/OR HISTORIC: Trinity Schoo	1 House		
2. LOCATION		-	
25 School Street			
CITY OR TOWN: Newport	x		
Rhode Island	CODE COUNT	v: Newport	00
3. PHOTO REFERENCE	•		
PHOTO CREDIT: John T. Hopf			
DATE OF PHOTO: February, 1971			
NEGATIVE FILED AT: John T. Hopf 10 Red Cross	Terrace, Newport, F	Rhode Island, 02840	
4. IDENTIFICATION			
DESCRIBE VIEW, DIRECTION, ETC.			
View towards south- at left.	west in 1971, showing	ng XIX-Century additi	Lon



No.4

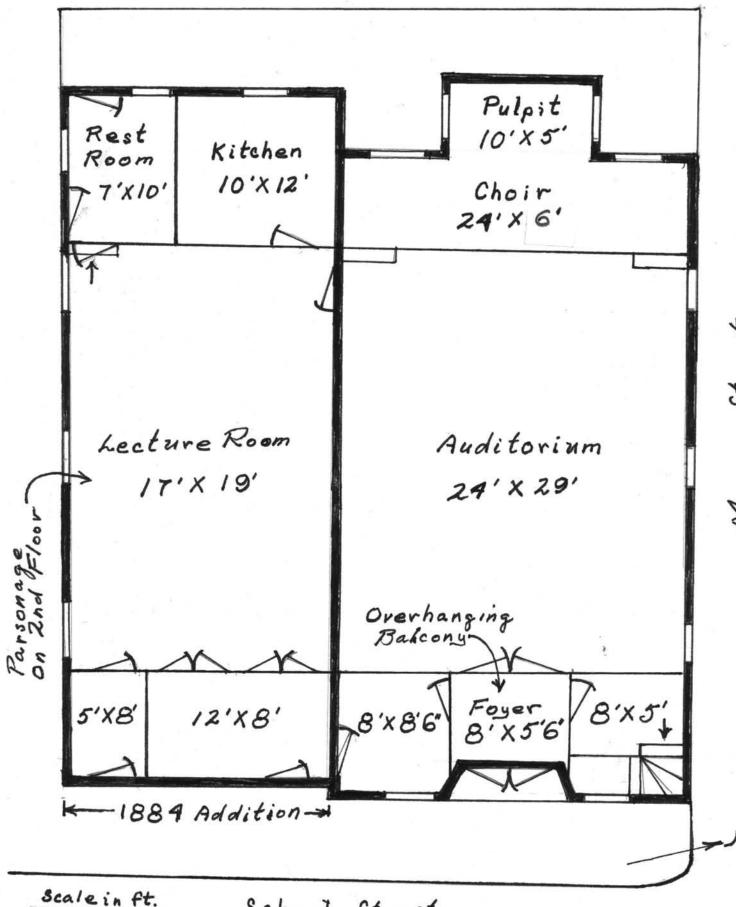
UNITED STATES DEPARTMENT OF THE INTERIOR NATIONAL PARK SERVICE

NATIONAL REGISTER OF HISTORIC PLACES PROPERTY PHOTOGRAPH FORM

Rhode Island	
Newport	
FOR NPS USE ON	ILY
ENTRY NUMBER	DATE

STATE

1. NAME		1		
common: Shiloh Church				
AND/OR HISTORIC: Trinity School Ho	use	00000000000000000000000000000000000000		
2. LOCATION				
street and number: 25 School Street				
Newport				
Rhode Island	CODE	Newport		005
3. PHOTO REFERENCE				
PHOTO CREDIT: John T. Hopf				
DATE OF PHOTO: February, 1971				
NEGATIVE FILED AT: John T. Hopf, 10 Red Cross Te	rrace, Newpo	ort. Rhode	Island. 02840	
4. IDENTIFICATION				
Interior, looking east	towards main	n entrance a	and gallery.	- 3:



Scale in ft.

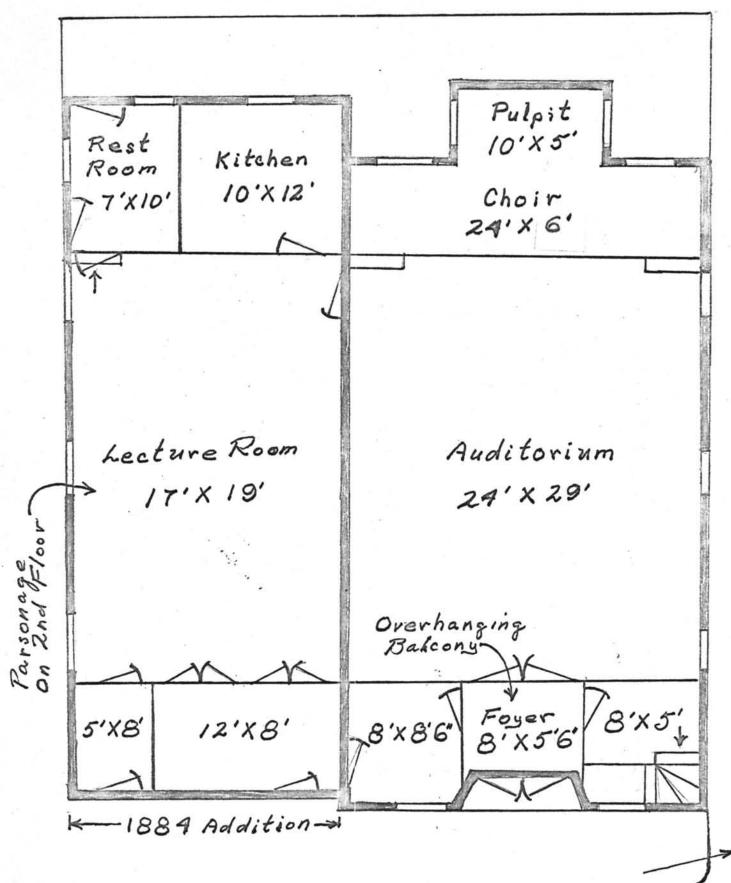
School Street

Trinity School House (Shiloh Baptist Church)

	NATIONAL PARK	SERVICE		Rhode Island	
	NATIONAL REGISTER OF	HISTORIC PLA	CES	Newport	
	PROPERTY PHOTOGR	FOR NPS USE ONLY			
	/T			ENTRY NUMBER	DAT
	(Type all entries - attach to or	enclose with photo	ograph)		
1. N	NAME:			T	
	COMMON: Shiloh Church				
	AND/OR HISTORIC: Trinity School H	ouse			
2. 1	LOCATION				
	STREET AND NUMBER:				
	25 School Street	<u>^</u>			
	CITY OR TOWN:				
	Newport				
	STATE:	0000	COUNTY:		cc
	Rhode Island	44	Newp	ort	0
13	PHOTO REFERENCE				
3. F					
3. F	PHOTO CREDIT:				
3. 1	PHOTO CREDIT: DATE OF PHOTO:				
	1. No. 1. COM (1. COM 10. A) A DA COM (1. COM 10. COM				
	DATE OF PHOTO:				

UNITED STATES DEPARTMENT OF THE INTERIOR

STATE



Scale in ft.

School Street

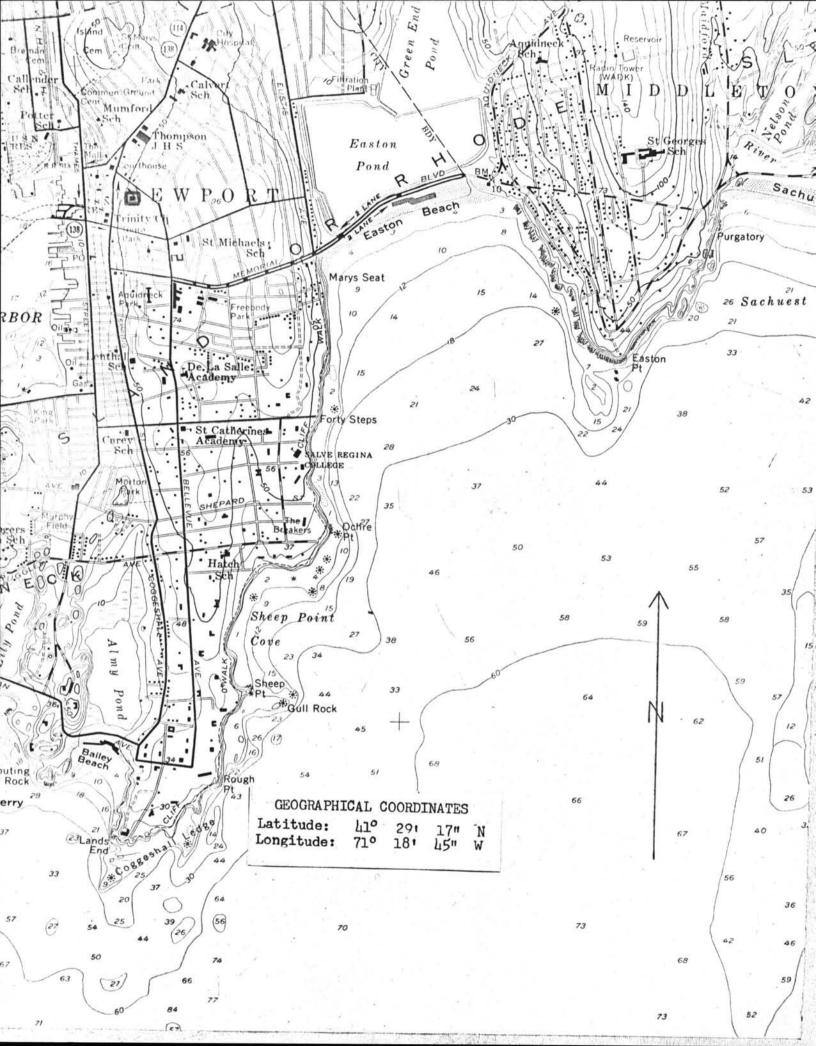
Trinity School House (Shiloh Baptist Church)

NATIONAL PARK SERVICE

NATIONAL REGISTER OF HISTORIC PLACES PROPERTY PHOTOGRAPH FORM

STATE	
Rhode Island	
COUNTY	
Newport	
FOR NPS USE ON	LY
ENTRY NUMBER	DATE
	1

	MMON: Shiloh Church			
	DO R HISTORIC: Trinity School House)		
*****************	CATION			
3 T	REET AND NUMBER:			
L	25 School Street			
CI	TY OR TOWN:			
	Newport			
ST	ATE:	CODE COUNTY:		COD
	Rhode Island	44 Newp	ort	00
3. PH	OTO REFERENCE	<u> </u>		
PH	IOTO CREDIT:			
DA	TE OF PHOTO:			
NE	GATIVE FILED AT:		3	
1,				
			•	
	ENTIFICATION			
4. IDE	ENTIFICATION ESCRIBE VIEW, DIRECTION, ETC.			***************************************
4. IDE		and southern ad		



Form 10-301 (July 1969)

UNITED STATES DEPARTMENT OF THE INTERIOR NATIONAL PARK SERVICE

NATIONAL REGISTER OF HISTORIC PLACES PROPERTY MAP FORM

(Type all entries - attach to or enclose with map)

Rhode Island	
COUNTY	
Newport	
FOR NPS USE ON	ILY
ENTRY NUMBER	DATE

COMMON: Shiloh Church			
AND/OR HISTORIC: Trinity School He	ouse		
LOCATION			
STREET AND NUMBER:			
25 School Street			
CITY OR TOWN:			
Newport			
STATE:	6655	COUNTY:	
Rhode Island	CODE	Newport	1
. MAP REFERENCE			
SOURCE: U. S. Geological Survey	r		
SCALE: 1: 21,00			
DATE: 1957			
REQUIREMENTS			
TO BE INCLUDED ON ALL MAPS			
Property broundaries where required. North arrow.			
TO BE WELLER			