United States Department of the Interior, National Park Service

National Register of Historic Places Registration Form

1. NAME OF PROPERTY

Historic Name: THE ELMS

Other Name/Site Number: Edward J. Berwind House

2. LOCATION

 Street & Number:
 Bellevue Avenue
 Not for publication: N/A

 City/Town:
 Newport
 Vicinity: N/A

 State:
 RI
 County: Newport
 Code: 005

 Zip Code:
 02840

3. CLASSIFICATION

Ownership of Property Private: X Public-Local: Public-State: Public-Federal: Category of Property Building(s): <u>X</u> District: _____ Site: _____ Structure: _____ Object: ____

Number of Resources within Property Contributing

 $\frac{3}{3}$ $\frac{81}{90}$

Noncontributing buildings sites structures <u>1</u> objects <u>1</u> Total

Number of Contributing Resources Previously Listed in the National Register: 90

Name of Related Multiple Property Listing: N/A

THE MANSION: FIRST FLOOR

The plan of The Elms derives its basic formula from the 18th-century Chateau d'Asnieres. A central salon dominates the middle of the building and all main rooms are aligned in

4. STATE/FEDERAL AGENCY CERTIFICATION

As the designated authority under the National Historic Preservation Act of 1966, as amended, I hereby certify that this ______ nomination ______ request for determination of eligibility meets the documentation standards for registering properties in the National Register of Historic Places and meets the procedural and professional requirements set forth in 36 CFR Part 60. In my opinion, the property _____ meets _____ does not meet the National Register Criteria.

Signature of C	Certifying Official	· · · · · · ·	Date	. <u> </u>
ţĩ		_ 1		
NPS Form 10-900 THE ELMS United States Departm	uent of the Interior, National Park Service	USDI/NPS NRHP Registration Form (Re-		OMB No. 1024-001 Page . listoric Places Registration For
	······································			
6. FUNCT	ION OR USE		۲. 	
Historic:	DOMESTIC LANDSCAPE	Garder	Dwelling Turniture/Object	
Current:	RECREATION & CUL LANDSCAPE	Garder		•
7. DESCR	TION	· · · · · · · ·	•	
		ON: Late 19th & 20th Ce	ntury Revivals: Beaux A	Arts
MATERIALS Foundation:				
Walls: Roof: Other:	Indiana Limestone Slag, Slate Copper (Gutters & Lead	lers)		
			•	
			•	
	•			· · · ·
		• • • • • • • • • • • • • • • • • • •	ی ۱۹۰۰ - ۲۰	
	•	4 ^{4 4}	•	
			•	

made of a broche silk executed in Lyons after a piece of old silk selected by Mr. Berwind. The richly carved furniture made of unique models and the marble mantel piece of pavonazzo, enriched in gilt bronze complete the scheme of this room.²

South Alcove

The South Alcove was used to display decorative objects. The display cabinet on the north wall of the alcove contains 18th-century Sevres urns, decorated with Turkish scenes on a brick red color ground. The same purple Breccia marble from Italy, as used in the Stair Hall and Gallery Hall, was used for the door and window trims, and Allard used the same marble in the cabinets for the purpose of maintaining a unified design.

North Alcove

The North Alcove also has display cases. These contain a collection of jade and some fans.

Library

The Library is in the style of Henry IV, with high wainscoting and walls of inlaid walnut hung with red damask. The center table, fireplace mantel, and inlaid bookcases were designed by Allard, and the table in particular displays the exaggerated proportions and classical ornament typical of 16th-century French design. The mantel piece consists of white carved stone with the upper part of richly carved walnut. The walnut carving frames a terra-cotta copy of a bas-relief of the Madonna and Child by Della Robbia from the Church of San Jacopo di Ripoli in Florence.

The most notable appointments of the Library are two terra-cotta portrait busts, one of the French writer Moliere, the other of Racine. They have been attributed to the French sculptor Nicolas Pineau as 19th-century casts of the 18th-century originals. These busts were original to the Chateau d'Asnieres and were later placed on the garden facade of The Elms. In the interest of preserving their pristine appearance, new poly-resin castings have taken the place of these originals on the garden (west) facade of the house.

Conservatory³

The Conservatory was inspired by the orangeries of 18th-century France, and it is here that the relationship between house and garden is most pronounced. Mirrors, placed opposite the windows to reflect the garden view, are framed by trellising done in the 18th-century French manner. The fountain and plant basins are of Rouge Royale marble and are decorated with bronze horses and sea deities.

³ In some sources denoted as "Palm Room."

² *Ibid.*, p. 3.

primary features of the house—foyer, ballroom and major reception rooms—are arranged along an axis that brings the visitor into the garden. This approach to planning the house is an embodiment of the ideals of 18th-century French architecture.

Stair Hall, Gallery Hall

Immediately upon entering The Elms from the East facade, the visitor passes through the foyer or Stair Hall, framed by two large urns of green marble and pink granite, each with four bronze female figures. The urns bear the name of the decorator, Allard et Fils of Paris, who was responsible for crafting the details of the period rooms. The walls are of limestone, with purple Breccia marble pilasters and columns with bronze capitals and bases. The floors are of white marble bordered in green and are the same as those in the Gallery Hall. The stairs are of pure white Italian marble. They rise from the Stair Hall to the Gallery.

On the wall opposite the entrance, on either side of the Ballroom door, are two early 18th-century oil paintings depicting episodes in the history of Scipio Africanus, the ancient Roman general who conquered Carthage. These paintings were part of a series bought by Mr. Berwind from the Ca' Corner in Venice. The painting to the north of the Ballroom door depicts *Scipio Declining Regal Honors*, circa 1706, and is by Paolo Pagani (1661-1716). The one to the south is *The Continence of Scipio*, also circa 1706, and is recognized to be the work of Giovanni Antonio Pellegrini (1675-1741). These two paintings were restored in 1981 to their original quality by the Preservation Society of Newport County.

Over the door to the Ballroom, facing the Main Hall, is a bronze relief of the helmeted Athena, goddess of wisdom and war. Beneath her are Hercules and two cherubs, masquerading as Athena and Hercules. Over the right cherub is the name of the decorator, Allard et Fils.

Ballroom

The Louis XV style Ballroom is at the core of the building, the place occupied by the Salon in the Chateau d'Asnieres. This room was the scene of lavish parties, including the 1901 housewarming party hosted by the Berwinds to announce the formal opening of The Elms to Newport society. Allard et Fils crafted the Louis XV style paneling with plaster shell and floral ornaments. Above the doors are paintings depicting Leda and Io, copies of the originals from Asnieres by Jean-Baptiste Marie Pierre (1713-1789). The white stucco relief decorations of the doors, paneling, and cornice are continued in an elaborate ceiling frieze and center medallion of winged cherubs. The crystal chandelier is original to the room, as are the ormolu wall sconces and Louis XV andirons. The following description from 1901 is still accurate today:

In this gallery, doors open leading into the principal rooms. The wide open door opposite the main entrance opens into a ball room 50 x 45 feet. This room is decorated in the style of Louis XV, by Allard of New York, who has executed all such work there, and the richly-carved woodwork is soberly painted in cream and white with no gilding at all except the mirror frames. All the details of the ornamentation on the walls and cornice have been worked out in the feeling of the period in its minutest detail. The window curtains are

Breakfast Room

The Berwinds required a Chinoiserie Breakfast Room as a setting for Chinese lacquered panels. This style of decoration, which became fashionable in turn of the century America, was originally developed in 18th-century Europe due to the popularity of Oriental porcelains and lacquer-work and is a Western interpretation of Chinese design. The black and gold lacquer wall panels are in the style of the K'ang Hsi period (1662-1722).

The paneling is of oak highlighted with gilding. The sidetables by Allard et Fils combine Western details with Oriental figures, which repeat in the textiles and plaster ornament of the ceiling. The fireplace is of peach marble and matches the room's furnishings.

Main Staircase

The steps of the grand staircase from the Gallery Hall to the Second floor are of Carrara marble and the railing is wrought iron and bronze. The walls, continuing the style of the Stair Hall and Gallery Hall, are of limestone with pilasters made of purple Breccia marble. Eighteenth-century tapestries line the stair wall to the second floor and were woven in the Werniers workshop; they are based on the drawings by Teniers at Lille, France, circa 1740.

The ceiling of the stair hall contains a large ceiling mural from the Palazzo Duodo in Venice, the work of the 18th-century muralist Francesco Fontebasso (1709-1769), "considered to be the finest example of his work in the country."⁵

SECOND FLOOR

The second floor of The Elms contains seven bedrooms, six baths, a sitting room, and a linen closet, all in the style of Louis XV and Louis XVI. The design of the second floor hall "reproduces a disposition of the hall down stairs; it forms a long gallery nearly the entire length of the house where all the bed rooms and apartments open."⁶ Two rare Gothic tapestries, woven in Tournai during the first quarter of the 16th century, hang in the hall; they are from the Widener Collection. The pilasters of the second floor hall are of the same purple Breccia marble as the first floor hall and the walls are of Indiana limestone. The interiors of the second floor bedrooms are described in general in the *Newport Herald* of 1901:

The woodwork has been kept in perfect white, but in each room the character is given by the exquisite choice of the color of the silk hangings selected by Mrs. Berwind. The furniture is of richly carved wood enamelled white with

⁵ Jordy, William H., and Christopher P. Monkhouse. *Buildings on Paper*. Brown University, Rhode Island Historical Society and Rhode Island School of Design, 1982, p. 178.

⁶ Newport Herald, July 1, 1901. p. 3.

In the corners are marble figures representing the seasons. The carved marble urn with dancing cherubs and fawns in full relief was a housewarming gift to the Berwinds from the employees of the Berwind-White Coal Company. The sculpture group between the west windows depicts cherubs playing at music and is by the sculptor Arriglini.

The Brussels tapestry on the north wall (circa 1720) depicts Neptune; it was part of a series of tapestries entitled *The Triumph of the Gods* woven by the Reydams-Leyniers workshop.

Drawing Room

The Drawing Room served as the formal sitting room of The Elms where guests assembled after dinner. The woodwork by Allard is in early Louis XVI style with Neo-Classical ornament in molded plaster. Lunettes of grey monochrome, *en grisaille*, are on the north and south walls and are enclosed by elaborately carved wood frames.

The dominant aspect of the Drawing Room is its 18th-century ceiling painting. It depicts the god of the north wind, Boreas, being driven from the sky by Spring accompanied by the gentle winds, or Zephyrs, and is attributed to the Dutch artist Jacob de Witt (1695-1754). This painting, along with several other 18th-century paintings in The Elms, escaped the auction block by virtue of having been cemented to the ceiling with white lead during its installation, a factor which prevented its precipitous removal. The Newport Herald of July 1, 1901 described the Drawing Room as being "in the same strain of soberness as the ballroom; there is no gilding on the ornamentation, and the room is entirely painted in grey and white, but the carving on woodwork is of the most perfect kind that can be produced in these times."⁴

Dining Room

The Dining Room, to the north of the Ballroom, was designed to display a collection of early 18th-century Venetian paintings purchased by Mr. Berwind from the Ca' Corner in Venice. The paintings (circa 1706) are of the same series as those in The Elms' Gallery Hall and illustrate scenes from the life of the Roman general Scipio Africanus. On the north wall is *The Triumph of Scipio* by Pagani (restored in 1988), and on the south wall is *Syphax Before Scipio*, attributed to Giambattista Piazzetta (1682-1754) (or possibly his teacher Antonio Molinari). The oak paneling and the doors are of San Domingo mahogany and were chosen especially to reproduce the interiors of the room for which the paintings were originally made. The fireplace is of agate (red stone), onyx (white stone) and marble (green), and is framed by a ceiling-high pediment supported by carved Ionic columns.

The coffered ceiling is of molded plaster, grained and painted to imitate oak. Each coffer is decorated with the winged lion of Saint Mark, the patron saint of Venice. Four custom-made crystal chandeliers hang in the four corners of the room.

Newport Herald, July 1, 1901, p. 3.

the variety of shapes and outlines to be found only in the two styles used. The spacious bath room adjoining each bed room are appointed with the luxury and comforts known only in America.⁷

More specific descriptions of particular rooms follow.

Rose Room

The furnishings of the Rose Room—the chamber to the northeast of the stair hall—most of which are original to The Elms, are in the Louis XVI style. The rug is a Spanish Savonnerie made for Sloane and Co.

Satinwood Room

The furniture of the Satinwood Room, to the southeast of the Stair Hall, is made of satinwood. It is in the Neo-Classical style of Robert Adam (1728-1792), an English architect and decorator. Most of the pieces are hand-painted in the manner of Angelica Kauffman (1740-1807), an artist who frequently worked with Adam on interior and furniture designs. The carpet is a late 19th-century Fereghan and the wall covering is a cotton/rayon facsimile of the original silk, reproduced by Schumacher and Co.

Mr. Berwind's Bedroom and Bath

Mr. Berwind's bedroom is located to the south of the Sitting Room and the fireplace is of ox-blood marble with gilt bronze mounts. The walls are covered in red silk and the carpet is a late 19th-century Khorassan. The bath contains a sink of translucent white onyx.

Mrs. Berwind's Bedroom

This room, located in the southwest corner of the floor, is in the Louis XVI style with cream-colored woodwork and is much larger than Mr. Berwind's bedroom. The walls are covered with custom-woven celadon green damask with borders of coordinated green, gold, and cream material. These fabrics are accurate reproductions of the room's original French silks. The elaborate window hangings and bed hangings in the room are of reproduced silk *lisere*. The adjoining bathroom contains a bathtub and porcelain washstand accented in a painted laurel and swag motif. The fireplace on the north wall adjoins Mr. Berwind's fireplace.

The Sitting Room

The Sitting Room, located above the ballroom in the central bay section of the west side of the house, was used as a gathering spot for the Berwinds and their house guests. The Preservation Society of Newport County reproduced the original red silk wall fabrics and draperies in 1985. The room is panelled in Louis XVI woodwork. The rest is very simple. There is a fireplace on the north wall.

¹ *Ibid.*, p. 3.

Gold Bedroom

The Gold Bedroom, located to the north of the Sitting Room, still retains its original silk wallcoverings, as well as the original suite of Louis XV style furniture by Allard et Fils.

There are also two other bedrooms located on the second floor: The Van Alen Room in the southeast corner and the Green Bedroom in the northwest corner. A small maid's room, adjacent to the servant's stair hall, completes the second floor plan.

THIRD FLOOR

The third floor of The Elms was devoted to staff quarters. Horace Trumbauer, to preserve the design of the Chateau d'Asnieres model for the house, concealed these third floor quarters through an exterior balustrade.

BASEMENT

The kitchen, staff dining room, two butler's pantries and staff staircase form a complete view of a state of the art service complex in the early 1900's. The walls and ceilings throughout the service rooms are covered in white enamel tile, the woodwork is of oak, and the windows are screened by ornamental metal grilles.

The kitchen is illustrative of those in other great houses in Newport at the turn of the century. The stove is by the French firm of Duparquet, Moneuse, and Huot and may be operated by coal or wood. The butler's pantry off of the kitchen is part of a two level pantry designed to serve the house. The basement level is for the storage of items and the loading of food. The first level is adjacent to the formal dining room and breakfast room and was used for serving, for the washing and storing of china, and features a safe for silver. White tile was used in the Kitchen for sanitary reasons.

THE GARDENS AND GROUNDS

The gardens of The Elms were developed from 1902 to 1914 under the direction of Horace Trumbauer, who produced the drawings and plans for the grand allee, marble pavilions, and sunken garden. The gardens were originally conceived as a place for staging grand entertainments and as an outdoor sculpture gallery. The terrace outside the Ballroom is dominated by a large sculpture entitled *Madness of Athemas* (1880) by Pio Fede. At the end of the lawn is a copy of the *Fontana delle Tartarugho* (1584) by Taddeo Landini in Rome. Added to this were two animal sculpture groups in bronze, which were modeled after groups in the Tulieres garden, Paris, by the sculptor August Nicolas Cain.

From 1902 to 1907, the gardens were a picturesque park with specimen trees and a small lily pond located near the present sunken garden. After 1907, however, its design was influenced by newer theories in American landscape architecture. In 1893, Charles Adams Platt had published his essay "Italian Gardens" in *Harper's* detailing formal European garden design, which was followed in 1904 by Edith Wharton's *Italian Villas and their Gardens*. Wharton and Platt were known and read in Newport circles, and Trumbauer reworked The Elms' garden to reflect this new emphasis on reviving classical European garden design. Wharton espoused the philosophy that "the garden must be studied in relation to the house,"⁸ and indeed, Trumbauer "related the terraces and the gardens to the residence not only through design but also through function: he made them vital extensions of the house, rooms out-of-doors."⁹ The lily pond that had originally existed provided an ideal natural depression for the Italian sunken garden that succeeded it. The specimen trees still exist in the main garden park.¹⁰

The classical landscape that Trumbauer produced, with ornate fountains and statuary, was inspired by the European gardens of the Renaissance and Baroque periods. The marble pavilions were inspired by 18th-century French garden pavilions. The gardens were not a direct copy of a particular Italian or French garden; rather they were a free interpretation of a classical landscape using elements borrowed from both the Italian Renaissance and 17th- and 18th-century France.

Stable and Garage

The stable and garage were built in 1911 on land owned by Ida Powel Johnson which Berwind later purchased and added to his estate. They are modeled after an 1898 pavilion by the architect Henry Goury (b.1850) for the chateau at Louveciennes, France, built originally for Madame du Barry. The complex has space for ten carriages, stalls for six horses and room for eight automobiles, as well as harness repairs, laundry rooms and living quarters.

General Engineering Facts

Although The Elms was a summer residence, it was heated year-round by an elaborate central heating system. There were three boilers in the basement and the fuel was coal. When the coal was delivered, it was brought to Dixon Street and lowered into small railroad cars that ran on a track in a tunnel extending from the street to the basement. In this way, coal or ash was never transported within public view.

There was no electricity in this part of Newport in 1901, so Berwind had a generator installed in the basement. The light fixtures were made for the house and they were always electrified.

Since the Berwinds had no children of their own, The Elms passed to Mr. Berwind's sister Julia (1865-1961) at the death of Edward in 1936. Julia died childless in 1961 and a nephew, Charles Dunlap, inherited the property and sold many of the furnishings at auction and the estate to a developer. To protect The Elms from alteration, the Preservation Society of Newport County raised the funds to buy the house and opened it to the public in 1962. Today, much of the original furniture has been returned, and missing pieces have been

⁸ Wharton, Edith. "Italian Villas and Their Gardens" New York: Da Capo Press, 1904.

⁹ Perschler, Martin. "The Gardens at The Elms: An Introduction" unpublished report, The Preservation Society of Newport County, 1992, p. 2.

¹⁰ The statuary and fountains are individually listed with the garden sketch map at the end of this nomination.

• - 4

Today, much of the original furniture has been returned, and missing pieces have been replaced with historically appropriate items from other museums and private collections. Every possible effort has been made to restore The Elms to its original appearance.

LIST OF CONTRIBUTING RESOURCES

Buildings

Main House Stable Garage

Structures

2 Marble Garden Pavilions

Sites

Upper Garden Terrace Park of Specimen Trees Lower (Sunken) Garden

Objects

2 Main Entrance Gates

1 Stable Courtyard Gate

29 Garden Sculptures

2 Benches

44 Urns

<u>3 Fountains</u>

81

.

NON-CONTRIBUTING RESOURCES

Structures

Parking Lots

State Significance of Property, and Justify Criteria, Criteria Considerations, and Areas and Periods of Significance Noted Above.

"The Elms," the Edward J. Berwind estate, is significant for its architectural and landscape design of the Classical Revival Style in the period from 1900 through the 1920s. In addition, Edward J. Berwind was a leading figure in the American coal industry, and Horace Trumbauer was one of the outstanding architects of that era.

By the early 1900's, Newport's role as the most fashionable and elite summer resort made it a laboratory for experimenting with the architecture of leisure. Therefore, Newport became the logical site for the construction of the American "maison de plaisance," or pleasure pavilion, a design concept and architectural form of French origin that sought as its ideal a perfect unification of house and garden. The French Chateau d'Asnieres (1750-51), the prototype for The Elms, was a maison de plaisance. It was built by the architect Jacques Mansart (1709-1776), Comte de Sagonne, for the Marquis d'Argenson as a retreat north of Paris, complete with terraced gardens on the Seine. The maison de plaisance was an important building type, appearing in France in the 17th century, and finding its fullest expression by the mid-18th century.¹ The garden pavilions of the French aristocracy were adapted to suit a similar social class in American society at the turn of the century. The Elms exemplifies the use of specific period models in architectural design that was typical of the architecture of the period from 1890 through the 1920s. The academic use of historic sources and the unity of house and garden serving a social function distinguish The Elms as one of the finest French period house and garden complexes in America.

Mark Hewitt notes:

During the late 1880s, both patrons and architects were attracted to French classicism as a new approach for estates and gardens with formal, aristocratic pretensions. So pervasive was the French influence that in 1899 the American Institute of Architects devoted its convention proceedings to the impact of the Beaux-Arts on the architectural profession.²

The gardens of The Elms are also significant as "the best of the surviving Newport palace gardens," due to the classical design of Horace Trumbauer.³ Its eleven acres are laid out in the manner of a series of "snapshots" that leads the viewer on a tour of picturesque scenes, each possessing its own sense of closure in landscape design. The terraces surrounding the house "provided the viewing platform so intrinsic to a French-style garden," raising the visitor to a position whereby he or she could observe the beauty of the garden, while at the

¹ Blondel, Jacques-Francois. Architecture Francoise... Paris: Jombert, 1752.

² Hewitt, Mark. The Architect and the American Country House. New Haven, Connecticut: Yale University Press, 1990, pp. 72-76.

³ Griswold, Mac and Eleanor Weller. "Green Grandeur: American Estate Gardening in the French Style, 1890-1940, from *Antiques* (September, 1991), p. 392.

÷

•

. .

. ' .

•

United States Department of the Interior, National Park Service

.

8. STATEMENT OF SIGNIFICANCE

۰.

Certifying official has considered and the considered and the construction of the cons	dered the significance of this property in relation to other properties: Locally:
Applicable National Register Criteria:	AB <u>XCXD</u>
Criteria Considerations (Exceptions):	A B C D E F G
NHL Criteria: 2 & 4	 A second state of the second stat
NHL Theme [1987]: XVI.	Architecture M. Period Revivals (1870-1940)- 5. Neo-Classical (1890-1915)
XXX.	American Ways of Life F. Industrial Wealth of the Last Half of 19th Century
Areas of Significance: Period(s) of Significance:	Architecture Social History LAND SCAPE AVMITENTURG-? 1899-1936
Significant Dates:	1899-1901, 1902-1914
Significant Person(s):	Edward J. Berwind (1848-1936) Horace Trumbauer (1869-1938)
Cultural Affiliation:	N/A
Architect/Builder:	Horace Trumbauer [house and gardens] J. Allard et Fils [interiors] Alavoine et Cie [interiors] Ernest W. Bowditch [gardens] Bruce Butterton [gardens]

·

1.

. •

4.

ł

٤.,

One such commission would have made the name and fortune of many an architect. What can be said of the man who has had a dozen or more such commissions?⁸

Trumbauer occupies a primary position in the history of American architecture through the monumental body of his work that included not only The Elms, but also the Widener Library at Harvard University, the original campus of Duke University, the Philadelphia Museum of Art (with Zantzinger, Borie, and Medary), the Harrison Estate "Grey Towers" in Pennsylvania (now Beaver College and a National Historic Landmark), Shadowlawn, the estate of Hubert T. Parson in New Jersey (also a National Historic Landmark), and such Newport houses as Miramar, Chetwode, and Clarendon Court.

Horace Trumbauer was the acknowledged finest practioner of the French classical tradition in America, just as Richard Morris Hunt was the premier exponent of the Loire Valley chateaux tradition. The choice of a historical style was the most important decision to be made by architect and client and the newly rich Americans wanted palaces that broadcast their affluence. Modern French or Beaux Arts was one of the most favored styles and Trumbauer was also the best architect working in that opulent idiom at the turn of the century.

In addition to architecture, The Elms was the expression of the power and prestige of its owner, the coal baron Edward J. Berwind (1848-1936). Berwind was a man of national stature who required a residence of equal magnitude, for he served in the critical role of providing coal to the nation's transportation companies and the United States Navy. He was the single most influential owner of coal mines in the northeastern United States at the time The Elms was built, and was considered "a colleague and peer of Henry Clay Frick, Harvey Firestone, Andrew Carnegie, and Henry Ford."⁹ Possessing an unrestrained entrepreneurial resolve, he was president of a firm that "supplied 80,000 tons of coal per week to ships in New York harbor alone, was chief supplier to the U.S. Navy and Merchant Marine, and had outlets along the eastern seaboard, at Caribbean ports, and in France and Italy."¹⁰ He was, along with J. Pierpont Morgan, one of America's "great captains of industry," running the largest individually owned coal-producing firm in the country.¹¹ Mr. Berwind and his associates were the merchant princes of the American Renaissance; their building projects and collections of fine and decorative arts enhanced their financial and social image.

Edward J. Berwind was born in 1848, the second son in a family of five sons and two daughters. By 1870, his father, John Paulus Berwind, was a partner in Prestien and Berwind, a prosperous piano supplier to Wanamaker's department store in Philadelphia. As a young man, Edward chose to pursue his education at the Annapolis Naval Academy,

¹¹ *Ibid.*, p. 6.

⁸ Ferree, Barr. "Talks on Architecture," from Scientific American Building Monthly, (April 4, 1901), No. 4, p. 69.

⁹ The History of Berwind. Philadelphia, Pennsylvania: The Berwind Group, 1993, p. 32.

¹⁰ Benway, Anne. A Guidebook to Newport Mansions, Newport, Rhode Island: The Preservation Society of Newport County, 1984, p. 60.

same time appreciating it as an architectural extension of the house.⁴ The terraces also "eased the transition from the Ballroom to the open air, and, to the credit of their architect, dissolved the theoretical boundary between architecture and nature."⁵ It was intrinsic to the *maison de plaisance* that the boundary between the living areas of the house and the leisure areas of the garden be an indistinct line that emphasized a unified theme best characterized by the word "pleasure."

The landscape beyond the house, successively remodelled between 1902 and 1914, evolved from a picturesque park of specimen trees to a Classical Revival Arcadia with French-style pavilions, stables and Italian Renaissance-style fountains. These features illustrate the development of Classical Italian and French precepts of landscape theory and design in America at the turn of the century. The landscape was a result of the efforts of Horace Trumbauer, the architect of the house, and the Berwind's gardener, Bruce Butterton.

Horace Trumbauer (1868-1938) was commissioned to build The Elms. He was, like Berwind, of Philadelphia extraction and relatively unknown at the time in the world of American architecture. (However, Trumbauer was the only architect of his time to be admired by Ogden Codman, a popular architect and influential tastemaker in Newport and an ardent proponent of Classical design.) Trumbauer began as an apprentice in the offices of D.W. and G.W. Hewitt in Philadelphia.⁶ He ultimately became one of the few major American architects not trained at that prestigious school in Paris, the Ecole des Beaux Arts. Although he never received formal architectural training, he established his own practice at the age of 24. The informality of his training did not affect the monumental style of his work, and although he obtained all his knowledge of architecture and design in the United States, his interpretation of the Chateau d'Asnieres at The Elms is a masterful statement of the proportion, balance and harmony of 18th-century French design.

Trumbauer's specific area of expertise was the interpretation of 18th-century classical French architecture, and it is believed that "The Elms shows his earliest and perhaps fullest grasp of this sophisticated idiom."⁷ In an article written soon after The Elms was formally opened, the author comments,

Mr. Trumbauer has been especially fortunate in having had commissions of the very largest size, sumptuous palaces... environed in spacious and splendid grounds, and furnished within with all the grandeur of gorgeous furnishings.

⁷ *Ibid.*, pp. 177-8.

Ibid., p. 393.

⁵ Perschler, Martin. "The Gardens at The Elms: An Introduction" p. 3.

⁶ Jordy, William H., and Christopher P. Monkhouse. *Buildings on Paper*. Brown University, Rhode Island Historical Society and Rhode Island School of Design, 1982, p. 235.

As Edith Wharton said in 1905, through one of her characters, these sorts of houses were founded on "the desire to imply that one has been to Europe, and has a standard," that in "America, every marble house with gilt furniture is thought to be a copy of the *Trianon*."¹⁴

The Elms, the Newport mansion and garden of Edward J. Berwind, is one of the finest mansions in this style and is also an important contributing resource in the Bellevue Avenue National Historic Landmark district.

¹⁴ Wharton, Edith. The House of Mirth, New York, Scribners, 1905, p. 160.

receiving his diploma directly from the hands of President Ulysses S. Grant upon graduation. Berwind's association with the president was extended when he was assigned to serve as Grant's naval aide.

Edward's older brother, Charles, had begun the Berwind-White coal company in 1874 with an associate, Allison White. After the death of Charles in 1890, Edward took over as president of the company. He maintained that position until the age of 80, serving at its helm for 40 years of great success and profit.

Following the advice of J.P. Morgan, Berwind adopted Morgan's agressive tactics until he was the world's largest individual owner of coal-mining properties. He was president of six coal companies and director of four others. Through his close ties with J.P. Morgan, he diversified into railroads, steamships, docks, lumber and insurance companies. Over the years he became an officer or director of 50 companies. His vast coal-mining interests led him to supply fuel for various businesses, most notably the New York City Rapid Transit which built the Interborough Rapid Transit system (IRT). (For many years, he was the Chief Executive Officer of the IRT.) Throughout his life, Berwind avoided publicity but occasionally his tough policies on labor unions surfaced in the press. "He paid little attention to price competition, and he conducted his labor relations in a cavalier fashion. He refused to bargain with his employees, and his were the last non-union coal fields."¹²

Edward Berwind helped shape the pattern of industrial expansion and the economic course of this country. As the U.S. emerged as the industrial giant of the 20th century, he supported that industrialization by fueling a great share of its enterprises and serving its expanding resources.

Edward Berwind's social stature was enhanced by his wife Herminie, who was from a distinguished Philadelphia Quaker family. The Berwinds were among one of the few couples of American society who took an active role in choosing the works of art that would adorn their living spaces. From the selection of the antique silk for the draperies to the fine Venetian paintings of the life of Scipio Africanus, Mr. and Mrs. Berwind had a hand in the detailed arrangements of The Elms' interiors. In a *Newport Herald* article written just after the formal opening of the house on August 9, 1901, a critic writes that Mrs. Berwind had been

aiming at excellence in every respect throughout the house... no imitation of any kind has been permitted even in the less important apartments... and in excellence of execution the work cannot be surpassed. Mr. and Mrs. Berwind have superintended every detail and suggested all ideas.¹³

¹³ Newport Herald, August 10, 1901.

¹². Krooss, Herman E. "Berwind, Edward Julius," *Dictionary of American Bibliography*, Vol. XXII, Supplement Two. New York, New York: Charles Scribner's Sons, 1958, pp. 37-38.

"The Elms" HABS Survey No. RI 344, National Park Service, 1969.

"The Elms Sunken Garden" PSNC Archives, undated

The History of Berwind. C.G. Berwind, Jr., ed. Philadelphia, Pennsylvania: The Berwind Group, 1993.

Previous documentation on file (NPS):

- Preliminary Determination of Individual Listing (36 CFR 67) has been requested.
- X Previously Listed in the National Register.
- Previously Determined Eligible by the National Register.
- ____ Designated a National Historic Landmark.
- X Recorded by Historic American Buildings Survey: #RI-344
- Recorded by Historic American Engineering Record: #

Primary Location of Additional Data:

- ____ State Historic Preservation Office
- ____ Other State Agency
- Federal Agency
- Local Government
- <u>University</u>
- <u>X</u> Other (Specify Repository): Archives, Prese

Archives, Preservation Society of Newport County, Newport, Rhode Island Archives, Newport Historical Society, Newport, Rhode Island

Newport City Hall, Records of Deeds, Newport, Rhode Island

10. GEOGRAPHICAL DATA

Acreage of Property: 11 acres

UTM References:	Zone	Easting	Northing
	A 19	306920	4594280
	B 19	307030	4594290
	C 19	307040	4594240
	D 19	307210	4594250
	E 19	307240	4594120 ⁻
	F 19	306960	4594030

United States Department of the Interior, National Park Service

MAJOR BIBLIOGRAPHICAL REFERENCES

PRIMARY SOURCES

Trumbauer, Horace. Account books and Drawing Registers, The Philadelphia Athenaeum. Philadelphia, Pennsylvania.

_____. Architectural plans and drawings for "The Elms." Trumbauer papers, The Preservation Society of Newport County Archives, Newport, Rhode Island.

SECONDARY SOURCES

- Benway, Anne. A Guidebook to Newport Mansions, Newport, Rhode Island: The Preservation Society of Newport County, 1984.
- Downing, Antoinette and Vincent J. Jr. Scully, The Architectural Heritage of Newport, Rhode Island, New York: Clarkson N. Potter, 2nd edition, 1967.
- Griswold, Mac and Eleanor Weller. "Green Grandeur: American Estate Gardening in the French Style, 1890-1940," Antiques (September 1991), pp. 388-401.
- Jordy, William H., and Christopher P. Monkhouse. Buildings on Paper. Brown University, Rhode Island Historical Society and Rhode Island School of Design, 1982.
- Krooss, Herman E. "Berwind, Edward Julius," Dictionary of American Bibliography, Vol. XXII, Supplement Two. New York: Charles Scribner's Sons, 1958.

Newport Herald, July 1, 1901.

Newport Journal, November 24, 1900.

_____, September 7, 1901

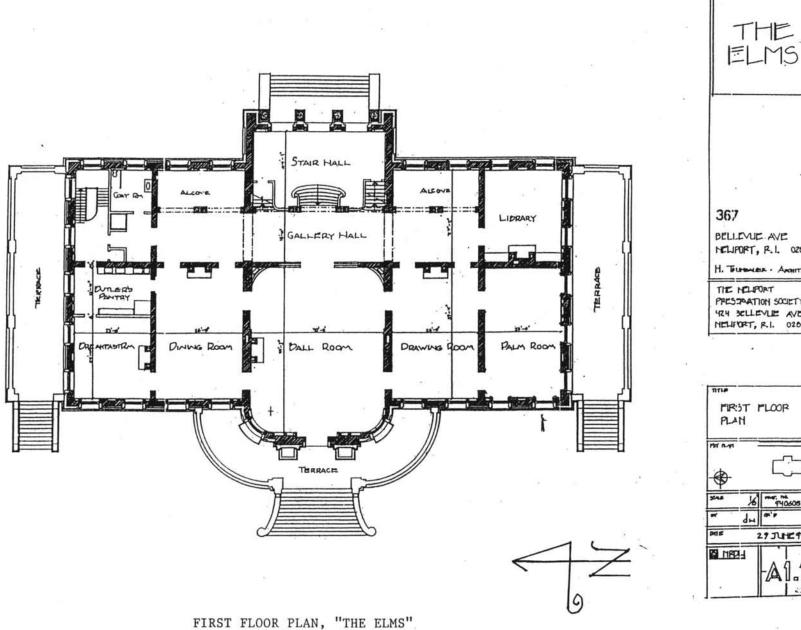
_____, May 17, 1902.


_____, May 16, 1903.

- Perschler, Martin. "The Gardens at The Elms: An Introduction" unpublished report, The Preservation Society of Newport County, 1992, p. 2.
- Rousset-Charnet, Gerard. Les Palais Parisiens de la Belle Epoque. Delegation a l'Action Artistique de la Ville de Paris.

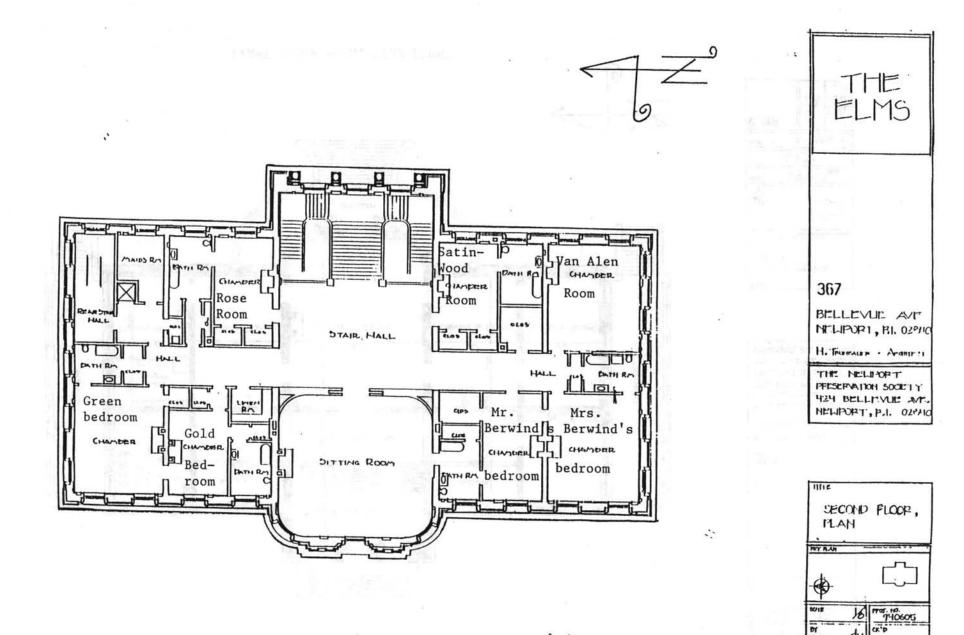
Scientific American Building Monthly. "Berwind House" (4 April 1904): No. 4.

Stanhope, Clarence. Scrapbook "The Elms" pp. 43, 136. Newport Historical Society.





-A1



SECOND FLOOR PLAN, "THE ELMS"

: :

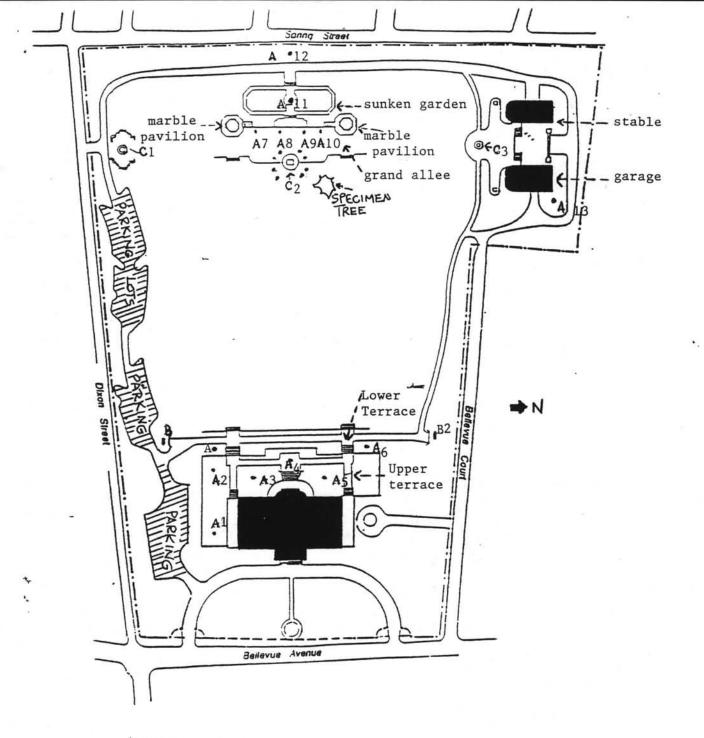
DT

DIE

1 NROW

du

1 JULY 94



⁴ A*****Garden Statuary B=Garden Benches C=Garden Fountains

See attached statuary list for descriptions

SKETCH MAP, "THE ELMS"

As per 1973 map supplied by The City Engineering Office at The City of Newport and from a map titled "Site Plan For New Parking Layout" by Child Associates, Inc., Bostn, MA dated 12 Feo.1991 and as field verified in July 1992. Not from an accurate survey.

Owner: The Preservation Society of Newport County, RI

Scale: 1" = 100" (PSNC; Date: Aug. 1992

THE ELMS: Statuary List

A1 Venus (marble)

A2 Abundance (marble)

A3 Tigress with Cubs (bronze)

A4 The Madness of Athemas (bronze)

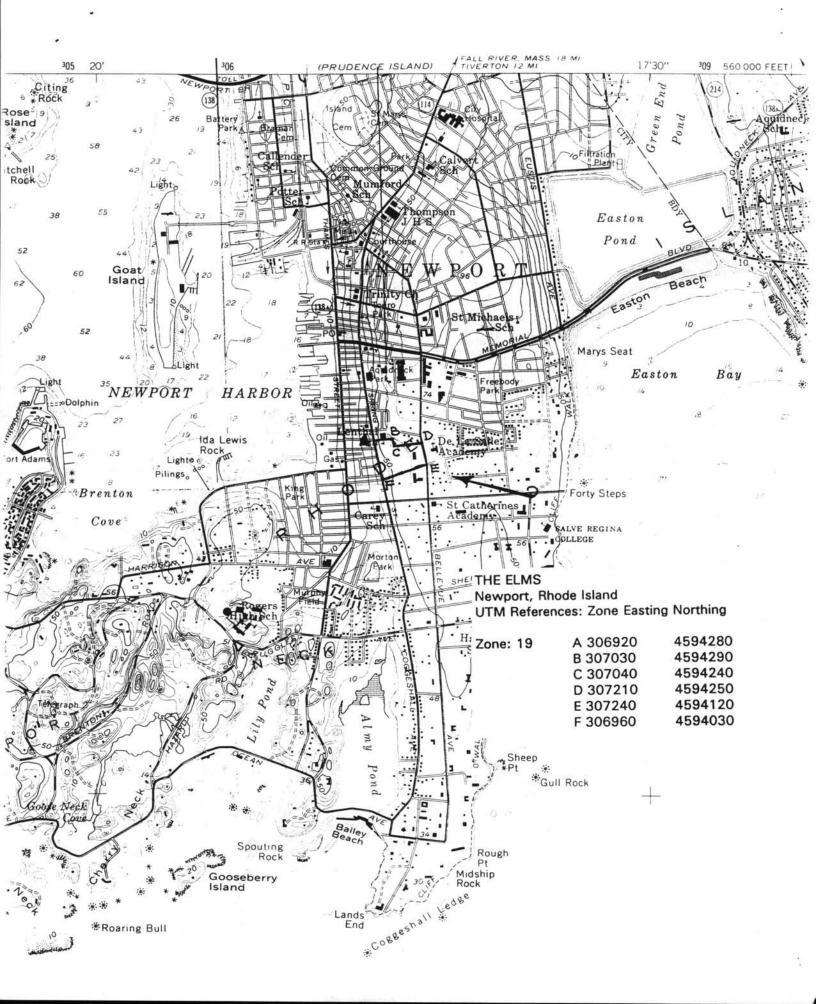
A5 Tigress with Crocodile (bronze)

A6 Female Figure with Torch (marble)

- A7 Bust (marble)
- A8 Bust (marble)
- A9 Bust (marble)
- A10 Bust (marble)
- A11 Wellhead (marble)

A12 Faun (marble)

- A13 Well (marble)
- B1 Bench (marble)
- B2 Bench (marble)
- C1 Aphrodite Fountain (stone)
- C2 Tortoise Fountain (marble and bronze)
- C3 Hercules Fountain (stone and bronze)



Verbal Boundary Description:

The boundary of the property is the same as recorded in the deed of July 23, 1962, Land Evidence Book No. 206, pp. 556-58, held by the City Clerk's Office of Newport County, Rhode Island. The property is located in Plat 35, Lot 48. The property is bounded on the north by Bellevue Court, on the east by Bellevue Avenue, on the south by Dixon Street, and on the west by Spring Street.

Boundary Justification:

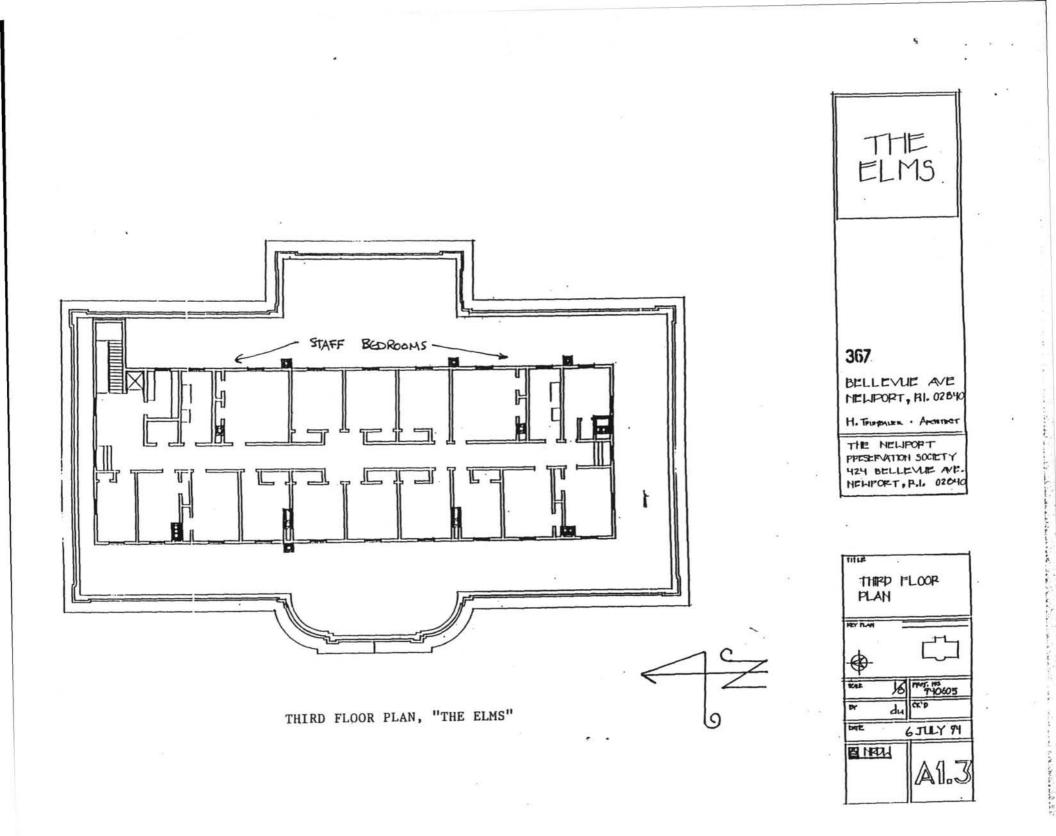
The boundary includes the mansion, gardens, statuary, stable and garage that have historically been part of The Elms estate and that maintain historic integrity.


11. FORM PREPARED BY


John Tschirch, Director of Education and
Maxim Antinori, Assistant
The Preservation Society of Newport County 424 Bellevue Avenue
Newport, Rhode Island 02840
401/847-1000
September 27, 1994
Carolyn Pitts, Architectural Historian
National Historic Landmarks Survey
National Park Service/Washington Office
P.O. Box 37127, Suite 310
Washington, DC 20013-7127
202/343/8166
July 6, 1995

NATIONAL HISTORIC LANDMARKS SURVEY


National Park Service/Washington Office: August 30, 1995








The Elms Newport, Rhode Island East Facade, 1980 Photo: Preservation Society of Newport












The Elms Newport, Rhode Island Satinwood Room, 1980 Photo: Preservation Society of Newport



(Jul)	n 10-300 y 1969)	UNITED ST	ATES DEPART NATIONAL P/			NTERIOR		.	THE Rhode Is	and				
	۰ امبر ۲	NATIONAL F	REGISTER TORY - NO				ES	1	Newport	PS USE	- <u> </u>	~		
						•			ENTRY NUI		UNL	DAT	E	ĺ
		(Type all ent	tries – comp	lete app	licable	e sectio	ns)	-						
12	NAME	· · · · · · · · · · · · · · · · · · ·	5 6 40 6 6 6 6			an en anter				19 - A. S.	140	1. 2. 4	272	
L	The	> Elms									. <u>'</u> ,	, 		
	Ber	HISTORIC: rwind (Edwar												
2.		NC N				37.27	i Line and the second			1998				
	1	ANC NUMBER:	ie. betwee	an Bell	levue	Court	and Di	Lxon	Street		٠.			
	CITY OR									···				
	New	vport									4.			
	STATE		- •	- <u></u>		CODE	COUNTY				,		DOE	
	Rho	ode Island,	02840			<u> </u>	Ne	wpor	<u>ቲ</u>				05	
3.	CLASSIF	ICATION	<u> </u>		3 <i>34,8</i> 2)				<u></u>		<u> </u>	<u> </u>	<u>99980</u> -	1
		CATEGORY (Check One)			OWNER	SHIP			STATUS	5	тот	CESSIBI		
	Distr	. –	1			Acquisit			Occupied			es: estricte	A	1
	Site	Structu			· ·] In Pro-] Unoccupie			Inrestric		
		🔲 Object	🔲 Both			_ Deing	Considered	Ľ	Preservatic [in progr	I	И			Ì
			·		<u> </u>									-
	PRESEN	T USE (Check On							· · · · · · · · · · · · · · · · · · ·					
	1	_	Government	•] Park	•			Transportotio			mments		1
		mercial L	🗋 Industrial	L	J FRIV	ote Reside	nce	ມີ	ther (Specify	7) ·				
			Military	Г	_ ⊐ R≽lt			C 7	tunal or	- nt mo				
] Military [] Museum		- Ralig	gious		_Cul	tural-ce	ntre				
	Ente	ertainment 0	Museum		Ralin	gious	. 1	_Cul	<u>tural-c</u>	ntre				
4	OWNER		K Museum	C	_ Scier	giou s ntific	, I		<u>tural c</u>	entre	 			
4.	OWNER OWNER The	OF PROPERTY S NAME: C Preservation AND NUMBER:	() Mussum Ion Societ	C	_ Scier	giou s ntific	, I			entre 	 			
4.	OWNER OWNER Tho STREET 37	OF PROPERTY S NAME: Preservati AND NUMBER: Touro Stree	() Mussum Ion Societ	C	_ Scier	giou s ntific	nty	· · · ·		entre 	 			
4.	OWNER OWNER The STREET 37	OF PROPERTY S NAME: Preservati AND NUMBER: Touro Stree	() Mussum Ion Societ	C	_ Scier	giou s ntific	nty	· · · ·	<u>.</u> 		 • •	C00E		
· · · ·	OWNER OWNER Tho STREET 37 CITY OF Net	OF PROPERTY S NAME: Preservati AND NUMBER: Touro Stree Touro Stree Town: Jport	K Mussum Lon Societ	ty of N	_ Scier	giou s ntific	nty	· · · ·			 • •			
· · · ·	OWNER OWNER Tho STREET 37 CITY OR NO: LOCATI	OF PROPERTY S NAME: Preservati AND NUMBER: Touro Stree Touro Stree Town: Jport ON OF LEGAL [DOUSE. REGISTRY	K Mussum Lon Societ et DESCRIPTION	ty of N	_ Scier	giou s ntific	nty	· · · ·	<u>.</u> 		 • •			
· · · ·	OWNER OWNER Tho STREET 37 CITY OR NO: LOCATI	OF PROPERTY S NAME: Preservati AND NUMBER: Touro Stree Touro Stree Town: Joort ON OF LEGAL	K Mussum Lon Societ et DESCRIPTION	ty of N	_ Scier	giou s ntific	nty	· · · ·	<u>.</u> 		 • •			
· · · · ·	OWNER OWNER Tho STREET 37 CITY OR NO: EOCATI COURTH CI- STREET	OF PROPERTY S NAME: Preservati AND NUMBER: TOURO Stree TOWN:	K Mussum Lon Societ et DESCRIPTION	ty of N	_ Scier	giou s ntific	nty	· · · ·	<u>.</u> 		 • •			
· · · · ·	OWNER OWNER Tho STREET 37 CITY OF NCT COURTH CI STREET Bro	OF PROPERTY S NAME: Preservati AND NUMBER: TOURO Stree TOWN: JOORT ON OF LEGAL HOUSE, REGISTRY ty Hall AND NUMBER: OAdway	K Mussum Lon Societ et DESCRIPTION	ty of N	_ Scier	giou s ntific	nty STAT R	re: node	<u>.</u> 		 • •	<u> </u>		
· · · ·	OWNER OWNER The STREET 37 CITY OF Hes COURTH CI STREET Bro	OF PROPERTY S NAME: Preservati AND NUMBER: TOURO Stree TOWN: JOOTT ON OF LEGAL I HOUSE, REGISTRY ty Hall AND NUMBER: OadWay TOWN:	K Mussum Lon Societ et DESCRIPTION	ty of N	_ Scier	giou s ntific	nty STAT R	re: node	Island,	028lı	0 0	 		
· · ·	OWNER OWNER The STREET 37 CITY OF Hes COURTH CI STREET Bro	OF PROPERTY S NAME: Preservati AND NUMBER: TOURO Stree TOWN: JOORT ON OF LEGAL HOUSE, REGISTRY ty Hall AND NUMBER: OAdway	K Mussum Lon Societ et DESCRIPTION	ty of N	_ Scier	giou s ntific	nty STAT R	re: node	<u>.</u> 	028lı	0 0	<u> </u>		
5.	CITY OF Brief CURTH COU	OF PROPERTY S NAME: Preservation AND NUMBER: TOURO Stread TOWN: JPORT ON OF LEGAL IN OF LEGAL IN OF LEGAL IN ON NUMBER: Oadway TOWN: MOORT	() Museum Lon Societ et DESCRIPTION OF DEEDS, E	ty of N	_ Scier	giou s ntific	nty STAT R	re: node	Island,	028lı	0 0	 		
5	CITY OF BTREET BTY CITY OF CITY OF CITY OF CITY OF REPRES	OF PROPERTY S NAME: Preservati AND NUMBER: TOURO Stree TOWN: JOOTT ON OF LEGAL I HOUSE, REGISTRY ty Hall AND NUMBER: OadWay TOWN:	() Museum Lon Societ et DESCRIPTION OF DEEDS, E	ty of N	_ Scier	giou s ntific	nty STAT R	re: node	Island,	028lı	0 0	 		
5.	CITY OF BTREET BTY CITY OF CITY OF CITY OF CITY OF REPRES	OF PROPERTY S NAME: Preservati AND NUMBER: TOURO Stree TOURO Stree TOWN: JOOTT ON OF LEGAL I OUSE, REGISTRY ty Hall AND NUMBER: Oadway TOWN: WPORT SENTATION IN E	() Museum Lon Societ et DESCRIPTION OF DEEDS, E	ty of N	_ Scier	giou s ntific	nty STAT R	re: node	Island,	028lı	0 0	 		
5	CITY OF CITY OF CITY OF CITY OF CITY OF CITY OF CITY OF CITY OF CITY OF REPRES	OF PROPERTY S NAME: Preservati AND NUMBER: TOURO Stree TOURO Stree TOWN: JOOTT ON OF LEGAL I OUSE, REGISTRY ty Hall AND NUMBER: Oadway TOWN: WPORT SENTATION IN E	() Museum Lon Societ et DESCRIPTION OF DEEDS, E	ty of N	_ Scier	giou s ntific	nty STAT R	node	Island,	028lı	0 0			
5	CITY OF CITY OF CITY OF CITY OF CITY OF CITY OF CITY OF CITY OF REPRES TITLE C	OF PROPERTY S NAME: Preservation AND NUMBER: Touro Street Touro Street Touro Street Town: ADORT ON OF LEGALI NOUSE, REGISTRY ty Hall AND NUMBER: Oadway Town: Wport ENTATION IN E F SURVEY:	Lon Societ et DESCRIPTION OF DEEDS. E	ty of N	_ Scier	pious ntific rt Cou	nty STAT Rh STAT Rh	node	/ Island, Island,	028lı	0			
5	CITY OF CITY OF CITY OF CITY OF CITY OF CITY OF CITY OF CITY OF CITY OF CITY OF NOT CITY OF NOT CITY OF NOT CITY OF NOT	OF PROPERTY S NAME: Preservation AND NUMBER: TOURO Street TOURO STREET SURVEY: TORY FOR SURVEY	Lon Societ et DESCRIPTION OF DEEDS. E	ty of N	_ Scier	pious ntific rt Cou	nty STAT Rh STAT Rh	node	/ Island, Island,	028lı	0			
5	CITY OF CITY OF CITY OF CITY OF CITY OF CITY OF CITY OF CITY OF CITY OF CITY OF NOT CITY OF NOT CITY OF NOT CITY OF NOT	OF PROPERTY S NAME: Preservation AND NUMBER: Touro Stree Touro Stree Touro Stree Town: Port ON OF LEGAL I NOUSE. REGISTRY ty Hall AND NUMBER: Oadway Town: Wport ENTATION IN E F SURVEY:	Lon Societ et DESCRIPTION OF DEEDS. E	ty of N	_ Scier	pious ntific rt Cou	nty STAT Rh STAT Rh	node	/ Island, Island,	028lı	0			
5	CITY OF CITY OF CITY OF CITY OF CITY OF CITY OF CITY OF CITY OF CITY OF CITY OF NOT CITY OF NOT CITY OF NOT CITY OF NOT	OF PROPERTY S NAME: Preservation AND NUMBER: TOURO Street TOURO STR	Lon Societ et DESCRIPTION OF DEEDS. E	ty of N	_ Scier	pious ntific rt Cou	nty STAT Rh STAT Rh	re node	/ Island, Island,	028lı	0			
5	CITY OF CITY OF CITY OF CITY OF CITY OF CITY OF CITY OF CITY OF CITY OF CITY OF STREET CITY OF STREET	OF PROPERTY S NAME: Preservation AND NUMBER: TOURO Street TOURO STR	Lon Societ et DESCRIPTION OF DEEDS. E	ty of N	_ Scier	pious ntific rt Cou	nty STAT R STAT R STAT	re node	/ Island, Island,	028lı	0			
5	CITY OF CITY OF CITY OF CITY OF CITY OF CITY OF CITY OF CITY OF CITY OF CITY OF STREET CITY OF STREET	OF PROPERTY S NAME: Preservation AND NUMBER: TOURO Street TOURO STR	Lon Societ et DESCRIPTION OF DEEDS. E	ty of N	_ Scier	pious ntific rt Cou	nty STAT R STAT R STAT	re node	/ Island, Island,	028lı	0			

ł

7; DESCRIPTION		· · · · · · ·		
	[X Excellent [] Good [] Fair	(Check One) .	(_) Ruins	🛄 Unexpasèd
CONDITION	(Check One)		• - ·	One) K] Original Site

DESCRIBE THE PRESENT AND ORIGINAL (II known) PHYSICAL APPEARANCE

The Elms was commissioned in 1899 by Edward J. Berwind and was completed in 1901, the architect being Horace Trumbauer of Philadelphia, a devotee and talented exponent of the French neo-classical style of the later XVIII Century, which he employed for the Berwind house. In fact, its quietly elegant, very handsome principal façades are close copies of those of the Château d'Asnières near Paris. Set at the front (east) of a property of 10.h acres, the house is a large, two-storey rectangular structure of beige limestone. The three-bay centre portion of the entrance front has a slight projection, and there is also a three-bay, pedimented projection--with rounded corners--at the centre of the rear elevation. The flanking portions of these two façades are each of four bays, making the house eleven bays wide; it is five bays in depth. Hidden behind a solid parapet of carved stone which rims the house and carries statuary groups at its angles there is, in fact, a third or penthouse storey housing servants' quarters.

In keeping with the style which Trumbauer favoured, exterior ornamentation of the house is modest in quantity but placed with great effect. The walls of the first storey are smooth, those of the second storey chastely panelled between window openings. There are plain quoins at all angles and a cornice which forms a belt-line around the house between first and second floors, as well as the expected eaves-cornice. The segmental-headed French windows of the first floor and the flat-headed ones of the second floor have simple architraves and carved, voluted keystones; all have wrought iron guard-rails. The parapet and its stantuary have been mentioned. The frontal projection, pierced by three arched portals each with a carved cartouche above, is given four free-standing Corinthian columns of one-storey height to enframe these portals; these columns support an entablature and a balustrade with urns just in front of three second-storey windows above. The projecting bay or "pavilion" on the rear (or garden) façade has statuary groups on half-round pedestals applied against the wall spaces on either side of its central first-floor window and busts on consoles flanking the central window of the floor above.

The three eastern doors of glass and wrought iron open into a foyer at ground or driveway level; a few steps up lead, between paired marble columns with gilt-bronze capitals, into a transverse, north-south hall from which an iron-railed double stair over the foyer ascends to the second floor. Off this imposing hall, to the south and along the entire west range of the house, open the principal reception rooms, as well as two large square alcoves used to display objets de vertu. The plan of the second floor in general repeats that of the first, having a long hall, a large sitting-room centred on the west front, a number of bedchambers etc. Interior décor throughout the house is naturally of French inspiration, and so was the furniture made for The Elms; wall décor has never been changed, and some of the original furniture remains.

(See Continuation Sheet.)

ы С

ΩΠ

Z

Ś

70

C

 \mathbf{O}

z

Form 10-300a (July 1969)

UNITED STATES DEPARTMENT OF THE INTERIOR NATIONAL PARK SERVICE

STATE Rhode Island

COUNTY

Newport

INVENTORY - NOMINATION FORM

(Continuation Sheet)

NATIONAL REGISTER OF HISTORIC PLACES

FOR NPS USE ONLY ENTRY NUMBER DATE

GP 0 901-082

(Number all entries) 7. Description.

> The house sits within its own walled and landscaped "park." At the front, it is screened from Bellevue Avenue by fine wrought iron grilles and sates between ornamented stone piers. A slight depression of land hehind the house allows it to appear there upon a stone-terraced and balustraded platform from which steps lead down to a sizeable lawn running to the limits of the rear property. A screen of tall trees (actually directly above a busy city street) closes the western perspective of the lawn area and, together with other now-large trees carefully placed on the lawn long ago, makes the open space seem larger and more rural than it is. Set a distance apart, in front of the west screen of foliage, are two small, conver-domed, stone tea pavilions between which steps lead to a wisely sunken garden of coloured flowers. At a distance to the north of these, on an edge of the property, are a carriage-house and garage which have been treated as two mansarded lodges with a wrought iron clairvoyée between them--thus incorporating utilitarian buildings into the landscape scheme. Discreetly but strategically placed near the main house and near the teapavilion area are a few sculptures on stone pedestals: they make "vista" accents in a small area.

SIGNIFICANCE			· · · · · · · · · · · · · · · · · · ·	
PERIOD (Check One or More us A [] Pre-Columbian) [] 15th Century	16th Century 17th Century	[] 18th Century X] 19th Contury	20th Century	
SPECIFIC DATES (If Applicabl	e and Known) 1899-19	701		
AREAS OF SIGNIFICANCE (Che Aboriginal [] Prehistoric [] Historic [] Agriculture X] Architecture [] Art [] Commerce [] Communications [] Conservation			X) Urban Planning X) Other (Specify) - Social history	

Newport still has many summer houses, but The Elms holds place as one of the great ones, through the sophistication, distinction and sensitivity of its architecture and its landscaping--so much in contrast with the garbled styles of architecture and the tasteless ostentation which the new-rich displayed in Newport in previous decades. It figures importantly in the architectural parade which Newport offers over-all, and it figures with great importance in the marvellous visual continuity of Bellevue Avenue's houses and grounds in particular. It was recently almost tragically lost, but it was rescued at the very last moment by The Preservation Society of Newport County. Since then its beauties have been made available by that organisation for public visitation and appreciation, public and private hospitality and cultural uses.

S

z

0

 \mathbf{O}

 \square

2

S

Z

ш

لئا

 \sim

.

From 1901 until 1961 the house was in its accustomed use every summer by the Berwind family. Following the death of the last of these, it and its contents were put up for sale: there was a sales agreement with a group intending an apartment development on its site; in 1962 an auction of the contents was held. The sales agreement did not achieve consummation, and after a strenuous fund-raising effort The Preservation Society bought the house and grounds. Additionally, the society was able to buy at the auction some of the furnishings belonging in the house; the large gaps left were filled by loans and gifts. Because of these loans and gifts, The Elms now contains much more in the way of authentic XVIII-Century French furniture and decorative items than it did under Berwind ownership.

Since acquisition by The Preservation Society of Newport County, the house has been meticulously maintained, repaired and renovated where necessary; these cares--and, in fact, improvements--have been repeated on the grounds and plantings. Open to the public for a good part of the year, the house and gardens are heavily visited. On occasion they also provide a scene for lectures, concerts, receptions, dances--notably when there are summer music series and when distinguished foreigners are entertained. To-day this mansion remains used, enjoyed, alive, performing its intended functions brilliantly--moreso now than in the later, somewhat reclusive, years of the Berwinds.

Derning Antoinette F., and Scully, Vincent J., Jr.: The Architectural Heritage of Neurort, Ehode Island, 160-1915 (Cambridge, Kassachusetts, 1952), pn. 161-162. Reed, Henry Hope: The Elms (Newport, Rhode Island, 1968), 2h po. Decement, Harry M., and Groly, Herbert: Stately Homes in America (New York, 1903), pp. 201, 205. Medorn Living. Resonts. Housing Problem, in "Time," July 6, 1962 (New York and Chicaro, 1962), p. bl. CEOGRAPHICAL DATA Arrivos Ano Lowervos coomentares Dermine A Ketz Anale Cookernow for Problem Net L12 28: 13- H1 28: 11- 28: 11- H2 28: 37- H1 28: 57- H1 29: 57- H1 20: 57-	Downing Antoinatta E and Caula	173	
1972), pr. 161-162. Read, Honry Hope: The Elms (Newport, Rhode Island, 1968), 21 pp. Occmond, Harry M., and Croly, Herbert: Statoly Homes in America (Mox York, 1903), pp. 201, 205. Modern Liver. Records. Housing Problem, in "Time," July 6, 1962 (New York and Chicago, 1962), p. Ud. GEOGRAPHICAL DATA Artrude And Chicago, 1962), p. Ud. GEOGRAPHICAL DATA Corrented A netrance Locaring file Promement Deriver A netrance Locaring file Prometery Connent Latrude Longitude A netrance Locaring file Prometery Connent Latrude Deriver Minutes Seconds Deriver Minutes Seconds Ne Lie 28: 137 The 18: 13 - 1 Statistic Lie 28: 37. Record Counties for Properties over Lapping state on County Boundaries Cook County List all states and counties for Properties over Lapping state on County Boundaries State: Cook County Cook Cook State: Cook Cook Cook Cook Cook Cook Stat			
Recd, Unniv Kope: The Elms (Newport, Rhode Island, 1968), 2h pn. Desmond, Harry W., And Groly, Herbort: Stately Hores in America (New York and Chicago, 1962), p. Ud. Control Livin: Recorts. Housing Problem, in "Time," July 6, 1962 (New York and Chicago, 1962), p. Ud. CECORAPHICAL DATA		LANO,	1040-1915 (Cambridge, Bassachusetts,
Demond, Harry W., and GroIy, Herbert: Stately Hores in America (New York, 1903), pp. 201, 205. Kedern Livin: Recorts. Housin Problem, in "Time," July 6, 1962 (New York and Chicaro, 1962), p. Ud. GEOGRAPHICAL DATA Antruoz And Chicaro, 1962), p. Ud. GEOGRAPHICAL DATA Connege Lattruce concentrates Dermined a necrance to concentrate to concentrate to concentrate Dermined a necrance to construct the concentrate of the centrate of the centr		ort.	Rhode Island, 1968), 21 pp.
(More York, 1703), pp. 201, 205. Modern Living. Records. Housing Problem, in "Time," July 6, 1962 (New York and Chicago, 1962), p. 10. GEOGRAPHICAL DATA Latitude and Chicago, 1962), p. 10. Latitude and Chicago (Second Marge Derived Mining State of Condonarts) Latitude and Longitude Coondinarts Derived And Longitude Coondinarts Consider United Coondinarts Derived And Longitude Coondinarts Consider United Coondinarts Market Second Degress Minutes Coondinarts State Incommate Coondinarts Coond Coond Coond Coond Coond Coond Coond Coond Coond	Desmond, Harry W., and Crolv, Her	hert:	Stately Homes in America
York and Chicaro, 1962), p. ld. GEOGRAPHICAL DATA LATITUDE AND LONGITUDE COORDINATES DEFINING A RECTANCE LOCATING THE PROPERTY ORIGINAL ATTUDE Derived AND LONGITUDE COORDINATES DEFINING A RECTANCE LOCATING THE PROPERTY DEFINING A RECTANCE LOCATING NE hl 10 28, 37 T1 0 18 30 - 1 TATE CODE STATE CODE FORM PREPARED BY CODE STATE Rhode Island Historical Preservation Commission DATE Asthe designated State Lisison Offic	(New York, 1903), pp. 201, 20	5.	·
GEOGRAPHICAL DATA LATITUDE AND LONGITUDE COORDINATES DEFINING A RECTANCE LOCATING THE PROPERTY OF CONNETUDE LONGITUDE NW L10 L10 28: 41: T10 18: 41: State State COVE COVE COVE COVE State Historical Preservation Cove COVE State State State			lem, in "Time," July 6, 1962 (New
LATITUDE AND LONGITUDE COORDINATES DEFINING A RECTANCIE LOGATING THE PROPERTY DEFINING A RECTANCIE LOGATING THE PROPERTY OF LESS THAT THE ACRES DEFINING A RECTANCIE LOGATING THE PROPERTY OF LESS THAT THE ACRES DEFINING A RECTANCIE LOGATING THE PROPERTY OF LESS THAT THE ACRES DEFINING A RECTANCIE LOGATING THE PROPERTY OF LESS THAT THE ACRES DEFINING A RECTANCIE LOGATING THE PROPERTY OF LESS THATES NE LI1° 28, 13, 'T1° 18 13 1. SE LI1° 28, 38, 'T1° 18 LB. APPROXIMATE ACREACE OF NOMINATED PROPERTY: 10.4 ACTOS Degress Minutes Seconds STATE: CODE COUNTY: CODE COUNTY: CODE COUNTY: CODE COUNTY: CODE COUNTY: CODE FORM PREPAREDIBY FORM	York and Chicago, 1962), p. 4	4.	
LATITUDE AND LONGITUDE COORDINATES DEFINING A RECTANGE LOADING THE PROPERTY DEFINING A RECTARGE OF AND THE PROPERTY DEFINING A RECTARGE OF ADDRESS AND THE LATITUDE DEFINING A RECTARGE OF ADDRESS AND THE LATITUDE LOADING AND LATITUDE DEFINING A RECTARGE OF ADDRESS AND THE LATITUDE LOADING AND LATITUDE DEFINING A RECTARGE OF ADDRESS AND THE LATITUDE LATITUDE LATITUDE LATITUDE CONDUCTION STATES DEFINING A RECTARGE OF ADDRESS AND COUNTIES FOR PROPERTY: 10.4 AOTOS DEFINING A RECTARGE OF ADDRESS AND COUNTIES FOR PROPERTY: 10.4 AOTOS TATE:			
DEFINING ARCTANGE LOCATING THE PROPERTY OF LESS THAN THE CENTER PORTING THE CENTER PORT OF A PROPERTY OF LESS THAN THE CENTER PORTING OF LESS THAN THE CENTER OF LESS THAN THE CENTER OF LESS THAN THE CENTER OF LESS THAN THE CENTER PORTING OF LESS THAN THE CENTER OF LESS THE CENTER OF LE		<u> </u>	
CORMEN LATITUDE LONGITUDE R LATITUDE LONGITUDE NW L10 28 13 - T1 0 18 10 - 28 37 - T1 0 18 18 18 - T1 0 18 - T1 0 18 18 - T1 0 - T1 0 18 - T1 0 - T1 0 18 - T1 0		чтү ∣о	DEFINING THE CENTER POINT OF A PROPERTY
Degrees Minutes Seconds ILI® 28: IJ3 Degrees Minutes Seconds ILI® Degrees Minutes Seconds ILI® Degrees Minutes Seconds ILI® State Seconds ILI® 28: IJ3 ILI® 28: IJ3 ILI® ILI® <td< td=""><td></td><td> R</td><td></td></td<>		R	
NW 1/1 • 28. 1/3 • 71. • 18. 19. • • NE 1/1 • 28. 33. • 71. • 18. 31. • 18. 30. • 11. • 18. 30. • 11. • 18. 30. • 11. • 18. 48. • 11. • 28. 37. • 71. • 18. 48. • 11. • 28. 37. • 71. • 18. 48. • 11. • 28. 37. • 71. • 18. 48. • 11. • 28. 37. • 71. • 18. 48. • 11. • 28. 37. • 71. • 18. 48. • 11. • 28. 37. • 71. • 18. 48. • 11. • 28. 37. • 71. • 18. 48. • 11. • 28. 37. • 71. • 18. 48. • 11. • 28. 37. • 71. • 18. 48. • 11. • 28. 37. • 71. • 18. 48. • 11. • 28. 37. • 71. • 18. 48. • 11. • 28. 37. • 71. • 18. 48. • 11. • 28. 37. • 71. • 18. 48. • 11. • 12. • 11. • 12. • 10.44 acres INTATE: code county code INTATE: code county: code INTATE: code cod		conda	
SE h10 28. 38. 71.0 18.30. SW h10 28.37. 71.0 18.48. ALL 28.37. 71.0 18.48. 10.4 20.75 LIST ALL STATES AND COUNTIES FOR PROPERTIES OVERLAPPING STATE OR COUNTY BOUNDARIES CODE COUNTY CODE STATE: CODE COUNTY: CODE CODE STATE: CODE COUNTY: CODE STATE: Rhode Island, 02903 LI April 25, 1971	NW 41° 28, 43. 71° 18, 4	19 •	
w hio 28. 37. 71.0.18.h8. 1 APPROXIMATE ACREACE OF NOMINATED PROPERTY: 10.4 ACTES 10.4 ACTES 10.4 ACTES LIT ALL STATES AND COUNTIES FOR PROPERTY: OVERLAPPING STATE OR COUNTY BOUNDARIES CODE COUNTY STATE: CODE COUNTY: CODE STATE: STATE April 25, 1971 April 25, 1971 STATE:			
MATE ARREAGE OF NOMINATED PROPERTY: 10.4 acres INTATE: CODE ITATE: STATE			
IST ALL STATES AND COUNTIES FOR PROPERTIES OVERLAPPING STATE OR COUNTY BOUNDARIES ITATE: CODE COUNTY CODE ITATE: CODE COUNTY: CODE ITATE: STATE CODE April .25, 1971 ITREET AND NUMBER: STATE Rhode Island, 02903 I/ll STATE: STATE CODE Rhode Island, 02903 I/ll STATE: Intereby certify that this property for inc	SW CLEV 20 JI		4 acres
TATE: CODE COUNTY CODE ITATE: CODE COUNTY: CODE ITATE: STATE April -25, 1971 ITATE STATE NONGEN: FIL April -25, 1971 ITATE STATE: STATE Rhode Island, 02903 ILI 'STATE: Intereby certify that this property or included in the National Register and certify that the been evaluated according to the			
TATE: CODE COUNTY: CODE STATE: CODE COUNTY: CODE FORM PREPARED BY CODE COUNTY: CODE STATE: CODE COUNTY: CODE Richard B. Harrington, Consultant DATE April 25, 1971 State House, 90 Smith Street STATE Code CITY OF TOWN: Providence Rhode Island, 02903 Idl STATE LIAISON OFFICER CERTIFICATION STATE Code National Register and certify that it has been evaluated according to the criteria and procedures set forth by the National Park Service. The recommended level of significence of this nomination is: Name Date Name Title Date ATTEST: Date			
TATE: CODE COUNTY: CODE STATE: CODE COUNTY: CODE FORM PREPARED BY CODE COUNTY: CODE STATE: CODE COUNTY: CODE Richard B. Harrington, Consultant DATE April 25, 1971 State House, 90 Smith Street STATE Code CITY OF TOWN: Providence Rhode Island, 02903 Idl STATE LIAISON OFFICER CERTIFICATION STATE Code National Register and certify that it has been evaluated according to the criteria and procedures set forth by the National Park Service. The recommended level of significence of this nomination is: Name Date Name Title Date ATTEST: Date			
TATE: CODE COUNTY: CODE FTATE: CODE COUNTY: CODE FREPARED.BY CODE COUNTY: CODE ITATE: CODE COUNTY: CODE Richard B. Harrington, Consultant DATE April 25, 1971 State House, 90 Smith Street STATE Providence Rhode Island, 02903 Lill STATE: Itaison Officer for the National Historic Preservation Act of 1966 (Public Law NATIONAL REGISTER VERIFICATION As the designated State Liaison Officer for the National Historic Preservation Act of 1966 (Public Law National Register and certify that it has been evuluated according to the criteria and procedures set forth by the National Park Service. The recommended level of significance of this nomination is: National Chief, Office of Archeology and Historic Preservation Name	STATE:	CODE	COUNTY:
FORM PREPARED BY CODE COUNTY: FORM PREPARED BY CAME AND TITLE: Richard B. Harrington, Consultant DREGANIZATION Rhode Island Historical Preservation Commission DATE April 25, 1971 ITREET AND NUMBER: State House, 90 Smith Street CITY OR TOWN: Providence STATE: As the designated State Liaison Officer for the National Historic Preservation Act of 1966 (Public Law National Historic Preservation Act of 1966 (Public Law Providence In the National Register and certify that it has been evaluated according to the criteria and procedures set forth by the National Park Service. The recommended level of significance of this nomination is: National [] State [] Local [] Date ATTEST:	· · · · · · · · · · · · · · · · · · ·	CODE	COUNTY
FTATE: CODE CONTIN FORM PREPARED BY TAME AND TITLE: Richard B. Harrington, Consultant SRGANIZATION April 25, 1971 Rhode Island Historical Preservation Commission April 25, 1971 ITREET AND NUMBER: State House, 90 Smith Street State House, 90 Smith Street code CITY OR TOWN: Providence Providence Rhode Island, 02903 STATE: Lill STATE: NATIONAL REGISTER VERIFICATION As the designated State Liaison Officer for the National Historic Preservation Act of 1966 (Public Law 89-665). I hereby nominate this property for inclusion in the National Register and certify that it has been evaluated according to the criteria and procedures set forth by the National Park Service. The recommended level of significance of this nomination is: Name Name Date Date Title Title ATTEST:	STATE:		
FORM PREPARED BY NAME AND TITLE: Richard B. Harrington, Consultant DATE Rhode Island Historical Preservation Commission Providence STATE Providence STATE LIAISON OFFICER CERTIFICATION As the designated State Liaison Officer for the Na- tional Historic Preservation Act of 1966 (Public Law 89-665), I hereby nominate this property for inclusion in the National Register and certify that it has been evaluated according to the criteria and procedures set forth by the National Park Service. The recommended level of significance of this nomination is: National [] I hereit for the Na- tional field of the state liaison officer for the Section in the National Park Service. The recommended level of significance of this nomination is: National [] I hereit for the criteria and procedures set forth by the National Park Service. The recommended level of significance of this nomination is: National [] I hore the criteria and procedures set forth by the National Park Service. The recommended level of significance of this nomination is: National [] Date Name		CODE	COUNTY: CODE
WAME AND TITLE: Richard B. Harrington, Consultant Rhode Island Historical Preservation Commission DATE April 25, 1971 April 25, 1971 STREET AND NUMBER: State State House, 90 Smith Street cooe CITY OR TOWN: STATE Providence Rhode Island, 02903 STATE LIAISON OFFICER CERTIFICATION NATIONAL REGISTER VERIFICATION As the designated State Liaison Officer for the National Historic Preservation Act of 1966 (Public Law NATIONAL REGISTER VERIFICATION As the designated State Liaison Officer for the National Register and certify that it has been National Register. In the National Register and certify that it has been National Register. Island			
Richard B. Harrington, Consultant Date ORGANIZATION April 25, 1971 Rhode Island Historical Preservation Commission April 25, 1971 State House, 90 Smith Street State City on Town: Providence Providence Rhode Island, 02903 State Liaison OFFICER CERTIFICATION NATIONAL REGISTER VERIFICATION As the designated State Liaison Officer for the National Historic Preservation Act of 1966 (Public Law I hereby certify that this property is included in the National Register and certify that it has been evaluated according to the criteria and procedures set forth by the National Park Service. The recommended level of significance of this nomination is: Name Name Date Date Title Title Artesta	FORM PREPARED BY		
ORGANIZATION DATE Rhode Island Historical Preservation Commission April 25, 1971 STREET AND NUMBER: State House, 90 Smith Street CITY OR TOWN: Providence Providence Rhode Island, 02903 STATE LIAISON OFFICER CERTIFICATION NATIONAL REGISTER VERIFICATION As the designated State Liaison Officer for the National Historic Preservation Act of 1966 (Public Law 89-665). I hereby nominate this property for inclusion in the National Register and certify that it has been evaluated according to the criteria and procedures set forth by the National Park Service. The recommended level of significance of this nomination is: National Date Name Date Date Title Title ATTEST:		+	· · · · ·
Rhode Island Historical Preservation Commission April 25, 1971 STREET AND NUMBER: State House, 90 Smith Street CITY OR TOWN: STATE Providence Rhode Island, 02903 STATE:LIAISON OFFICER CERTIFICATION NATIONAL REGISTER VERIFICATION As the designated State Liaison Officer for the National Historic Preservation Act of 1966 (Public Law 89-665), I hereby nominate this property for inclusion in the National Register and certify that it has been evaluated according to the criteria and procedures set forth by the National Park Service. The recommended level of significance of this nomination is: I hereby certify that this property is included in the recommended level of significance of this nomination is: Name			DATE
State House, 90 Smith Street CITY OR TOWN: Providence STATE STATE STATE STATE STATE STATE Providence STATE STATE STATE STATE Core STATE STATE Core Rhode Island, 02903 Iters NATIONAL REGISTER VERIFICATION As the designated State Liaison Officer for the National Historic Preservation Act of 1966 (Public Law Solution and the National Register and certify that it has been evaluated according to the criteria and procedures set forth by the National Park Service. The recommended level of significance of this nomination is: National		tion (Commission April 25, 1971
CITY OR TOWN: STATE CODE Providence Rhode Island, 02903 Ill STATE LIAISON OFFICER CERTIFICATION NATIONAL REGISTER VERIFICATION As the designated State Liaison Officer for the National Historic Preservation Act of 1966 (Public Law I hereby certify that this property is included in the National Register and certify that it has been evaluated according to the criteria and procedures set forth by the National Park Service. The recommended level of significance of this nomination is: Chief, Office of Archeology and Historic Preservation Name	TREET AND NUMBER:		
Providence Rhode Island, 02903 III STATE LIAISON OFFICER CERTIFICATION NATIONAL REGISTER VERIFICATION IIIIIIIIIIIIIIIIIIIIIIIIIIIIIIIIIIII			
STATE LIAISON OFFICER CERTIFICATION NATIONAL REGISTER VERIFICATION As the designated State Liaison Officer for the National Historic Preservation Act of 1966 (Public Law 89-665), I hereby nominate this property for inclusion in the National Register and certify that it has been evaluated according to the criteria and procedures set forth by the National Park Service. The recommended level of significance of this nomination is: I hereby certify that this property is included in the National Register and certify that it has been evaluated according to the criteria and procedures set forth by the National Park Service. The recommended level of significance of this nomination is: National Chief, Office of Archeology and Historic Preservation Name			
As the designated State Liaison Officer for the Na- tional Historic Preservation Act of 1966 (Public Law 89-665), I hereby nominate this property for inclusion in the National Register and certify that it has been evaluated according to the criteria and procedures set forth by the National Park Service. The recommended level of significance of this nomination is: National Local Name Title	State House, 90 Smith Street		
As the designated State Liaison Officer for the Na- tional Historic Preservation Act of 1966 (Public Law 89-665), I hereby nominate this property for inclusion in the National Register and certify that it has been evaluated according to the criteria and procedures set forth by the National Park Service. The recommended level of significance of this nomination is: National State Local Name Title	State House, 90 Smith Street		Rhode Island, 02903
tional Historic Preservation Act of 1966 (Public Law 89-665), I hereby nominate this property for inclusion in the National Register and certify that it has been evaluated according to the criteria and procedures set forth by the National Park Service. The recommended level of significance of this nomination is: National Local Name Title	State House, 90 Smith Street		Rhode Island, 02903
tional Historic Preservation Act of 1966 (Public Law 89-665), I hereby nominate this property for inclusion in the National Register and certify that it has been evaluated according to the criteria and procedures set forth by the National Park Service. The recommended level of significance of this nomination is: National Local Name Title	State House, 90 Smith Street Try on Town: Providence STATE LIAISON OFFICER CERTIFICATION		Rhode Island, 02903
in the National Register and certify that it has been evaluated according to the criteria and procedures set forth by the National Park Service. The recommended level of significance of this nomination is: National Local Name Title	State House, 90 Smith Street CITY OR TOWN: Providence STATE LIAISON OFFICER CERTIFICATION As the designated State Liaison Officer for the h	Na-	Rhode Island, 02903
evaluated according to the criteria and procedures set forth by the National Park Service. The recommended level of significance of this nomination is: National State Local Date Title	State House, 90 Smith Street CITY OR TOWN: Providence STATE LIAISON OFFICER CERTIFICATION As the designated State Liaison Officer for the N tional Historic Preservation Act of 1966 (Public	Na- Law	Rhode Island, 02903 LL NATIONAL REGISTER VERIFICATION I hereby certify that this property is included in the
forth by the National Park Service. The recommended Chief, Office of Archeology and Historic Preservation level of significance of this nomination is: Date National State Local Name ATTEST: Title	State House, 90 Smith Street TY OR TOWN: Providence STATE LIAISON OFFICER CERTIFICATION As the designated State Liaison Officer for the h tional Historic Preservation Act of 1966 (Public 89-665), I hereby nominate this property for inclu-	Na- Law usion	Rhode Island, 02903 LL NATIONAL REGISTER VERIFICATION I hereby certify that this property is included in the
level of significance of this nomination is: National State Local Name	State House, 90 Smith Street Try on Town: Providence STATE LIAISON OFFICER CERTIFICATION As the designated State Liaison Officer for the N tional Historic Preservation Act of 1966 (Public 89-665), I hereby nominate this property for inclu- in the National Register and certify that it has b	Na- Law usion been	Rhode Island, 02903 LL NATIONAL REGISTER VERIFICATION I hereby certify that this property is included in the
Name	State House, 90 Smith Street Try on Town: Providence STATE LIAISON OFFICER CERTIFICATION As the designated State Liaison Officer for the N tional Historic Preservation Act of 1966 (Public 89-665), I hereby nominate this property for inclu- in the National Register and certify that it has b evaluated according to the criteria and procedure	Na- Law usion been cs set	Rhode Island, 02903 LL NATIONAL REGISTER VERIFICATION I hereby certify that this property is included in the National Register.
NameATTEST:	State House, 90 Smith Street Try or rown: Providence STATE LIAISON OFFICER CERTIFICATION As the designated State Liaison Officer for the h tional Historic Preservation Act of 1966 (Public 89-665), I hereby nominate this property for inclu- in the National Register and certify that it has b evaluated according to the criteria and procedure forth by the National Park Service. The recommender	Na- Law usion been cs set	Rhode Island, 02903 LL NATIONAL REGISTER VERIFICATION I hereby certify that this property is included in the National Register.
Title	State House, 90 Smith Street CITY OR TOWN: Providence STATE LIAISON OFFICER CERTIFICATION As the designated State Liaison Officer for the N tional Historic Preservation Act of 1966 (Public 89-665). I hereby nominate this property for inclu- in the National Register and certify that it has b evaluated according to the criteria and procedure forth by the National Park Service. The recommu- level of significance of this nomination is:	Na- Law usion been cs set ended	Rhode Island, 02903 LL NATIONAL REGISTER VERIFICATION I hereby certify that this property is included in the National Register.
Title	State House, 90 Smith Street CITY OR TOWN: Providence STATE LIAISON OFFICER CERTIFICATION As the designated State Liaison Officer for the N tional Historic Preservation Act of 1966 (Public 89-665). I hereby nominate this property for inclu- in the National Register and certify that it has b evaluated according to the criteria and procedure forth by the National Park Service. The recommu- level of significance of this nomination is:	Na- Law usion been cs set ended	Rhode Island, 02903 LL NATIONAL REGISTER VERIFICATION I hereby certify that this property is included in the National Register. Chief, Office of Archeology and Historic Preservation
	State House, 90 Smith Street CITY OR TOWN: Providence STATE LIAISON OFFICER CERTIFICATION As the designated State Liaison Officer for the M tional Historic Preservation Act of 1966 (Public 89-665), I hereby nominate this property for inclu- in the National Register and certify that it has b evaluated according to the criteria and procedured forth by the National Park Service. The recommu- level of significance of this nomination is: National State Local [Na- Law usion been cs set ended	Rhode Island, 02903 LL NATIONAL REGISTER VERIFICATION I hereby certify that this property is included in the National Register. Chief, Office of Archeology and Historic Preservatio Date
	State House, 90 Smith Street CITY OR TOWN: Providence STATE LIAISON OFFICER CERTIFICATION As the designated State Liaison Officer for the M tional Historic Preservation Act of 1966 (Public 89-665), I hereby nominate this property for inclu- in the National Register and certify that it has b evaluated according to the criteria and procedured forth by the National Park Service. The recommu- level of significance of this nomination is: National State Local [Na- Law usion been cs set ended	Rhode Island, 02903 LL NATIONAL REGISTER VERIFICATION I hereby certify that this property is included in the National Register. Chief, Office of Archeology and Historic Preservatio Date
Keeper of The National Register	State House, 90 Smith Street CITY OR TOWN: Providence STATE LIAISON OFFICER CERTIFICATION As the designated State Liaison Officer for the N tional Historic Preservation Act of 1966 (Public 89-665), I hereby nominate this property for inclu in the National Register and certify that it has b evaluated according to the criteria and procedure forth by the National Park Service. The recomme level of significance of this nomination is: National State Local Name	Na- Law usion been cs set ended	Rhode Island, 02903 LL NATIONAL REGISTER VERIFICATION I hereby certify that this property is included in the National Register. Chief, Office of Archeology and Historic Preservatio Date
	State House, 90 Smith Street CITY OR TOWN: Providence STATE LIAISON OFFICER CERTIFICATION As the designated State Liaison Officer for the N tional Historic Preservation Act of 1966 (Public 89-665), I hereby nominate this property for inclu in the National Register and certify that it has b evaluated according to the criteria and procedure forth by the National Park Service. The recomme level of significance of this nomination is: National Name	Na- Law usion been cs set ended	Rhode Island, 02903 III NATIONAL REGISTER VERIFICATION I hereby certify that this property is included in the National Register. Chief, Office of Archeology and Historic Preservation Date ATTEST:

· · ·

i

GP 0 9 0 1 .0 8 7

MEMO RHODE ISLAND HISTORICAL PRESERVATION COMMISSION PAMELA KENNED DEPUTY DIRECTOR Communication Deputy Director Communication Deputy Director Communication Communication Deputy Director Communication Commission

Moto removed 5/13/02

.


۰.



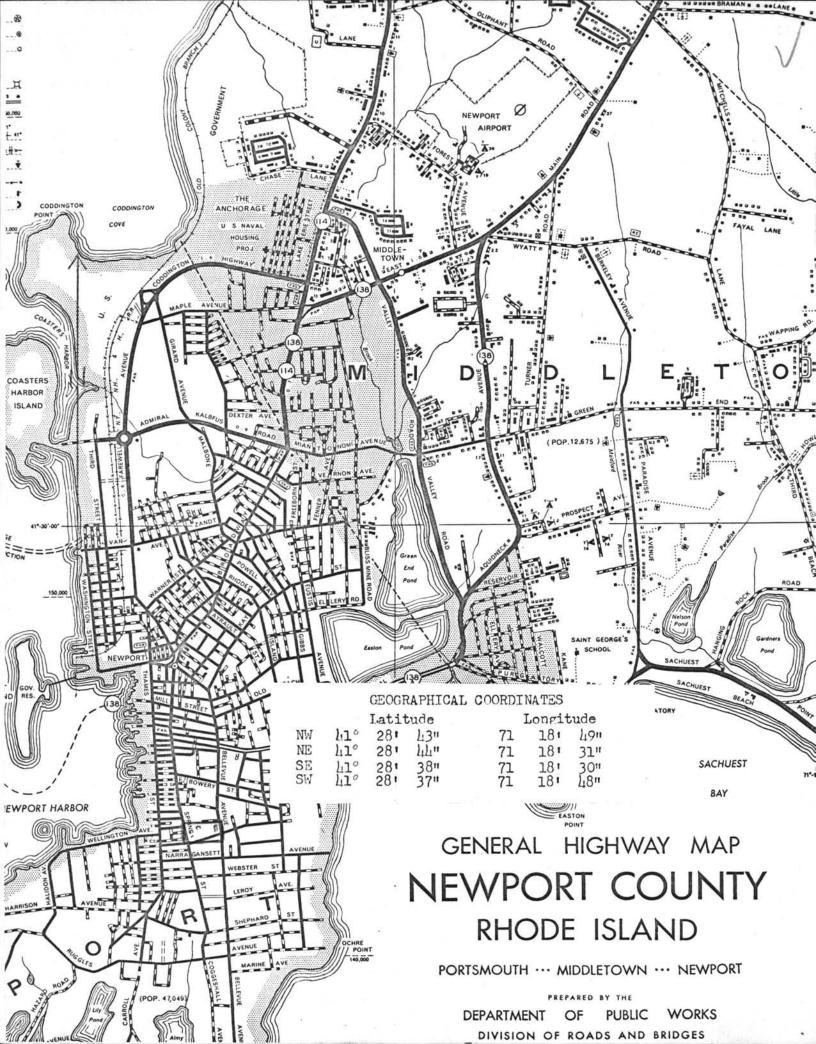
	UNITED STATES DEPARTMENT OF THE INTE NATIONAL PARK SERVICE	RIOR	thode Island	
	NATIONAL REGISTER OF HISTORIC P	lleyport		
	PROPERTY PHOTOGRAPH FORM	FOR NPS USE ONL	Y	
			ENTRY NUMBER	DATE
	(Type all entries - attach to or enclose with p	hotograph)		
1.	NAME			1
Longitu	COMMON: The Elms			
	AND/OR HISTORIC: Perwind (Edward J.) House			
2.	LOCATION			
	Bellevue Avenue			
	CITY OR TOWN: Newport			
	STATE: Rhode Island	-	Newport	005
3.	PHOTO REFERENCE . ,			
	PHOTO CREDIT: The Preservation Society of N	ewport C	ounty	
	DATE OF PHOTO: C. 1968			
	NEGATIVE FILED AT: The Preservation Society 37 Touro Street, Newport	of Newpo	Island, 02840	
4.	IDENTIFICATION			and the second
Barrow Color	DESCRIBE VIEW, DIRECTION, ETC.			-
	a 1 az	the sead of	howing (right) one of	the



UNITED STATES DEPARTMENT O NATIONAL PARK SER		Rhode Island		
NATIONAL REGISTER OF HISTORIC PLACES		COUNTY Newport		
PROPERTY PHOTOGRAP	HEORM	FOR NPS USE ON	LY	
		ENTRY NUMBER	DAT	
(Type all entries - attach to or enc	lose with photograph)	· · · ·		
1. NAME				
COMMON: The Elms				
AND/OR HISTORIC: Berwind (Edward J.) House			
2. LOCATION				
STREET AND NUMBER:				
Bellevue Avenue				
CITY OR TOWN:				
Newport				
STATE:	CODE COUNTY:	ant		
Rhode Island	CODE COUNTY:	port		
Rhode Island	lili News			
Rhode Island 3. PHOTO REFERENCE PHOTO CREDIT: The Preservation Soc	lili News			
Rhode Island 3. PHOTO REFERENCE PHOTO CREDIT: The Preservation Soc DATE OF PHOTO: C. 1962-1970	iety of Newport Co	ounty		
Rhode Island 3. PHOTO REFERENCE PHOTO CREDIT: The Preservation Soc DATE OF PHOTO: C. 1962-1970 DEGATIVE FILED AT: The Preservation	iety of Newport Co	ounty ct County,		
Rhode Island 3. PHOTO REFERENCE PHOTO CREDIT: The Preservation Soc DATE OF PHOTO: C. 1962-1970 NEGATIVE FILED AT: The Preservation	iety of Newport Co	ounty ct County,		
Rhode Island 3. PHOTO REFERENCE PHOTO CREDIT: The Preservation Soc DATE OF PHOTO: C. 1962-1970 NEGATIVE FILED AT: The Preservation 37 Touro Street,	iety of Newport Co	ounty ct County,		
Rhode Island 3. PHOTO REFERENCE PHOTO CREDIT: The Preservation Soc DATE OF PHOTO: C. 1962-1970 NEGATIVE FILED AT: The Preservation 37 Touro Street, 4. IDENTIFICATION DESCRIBE VIEW, DIRECTION, ETC.	iety of Newport Co	ounty ct County,		
Rhode Island 3. PHOTO REFERENCE PHOTO CREDIT: The Preservation Soc DATE OF PHOTO: C. 1962-1970 NEGATIVE FILED AT: The Preservation 37 Touro Street. 4. IDENTIFICATION	iety of Newport Co	ounty ct County,		
Rhode Island 3. PHOTO REFERENCE PHOTO CREDIT: The Preservation Soc DATE OF PHOTO: C. 1962-1970 NEGATIVE FILED AT: The Preservation 37 Touro Street, 4. IDENTIFICATION DESCRIBE VIEW, DIRECTION, ETC.	iety of Newport Co	ounty ct County,		
Rhode Island 3. PHOTO REFERENCE PHOTO CREDIT: The Preservation Soc DATE OF PHOTO: C. 1962-1970 NEGATIVE FILED AT: The Preservation 37 Touro Street, 4. IDENTIFICATION DESCRIBE VIEW, DIRECTION, ETC.	iety of Newport Co	ounty ct County,		



UNITED STATES DEPARTMENT (NATIONAL PARK SEI		Rhode Island	
NATIONAL REGISTER OF H	STORIC PLACES	Heuport	
PROPERTY PHOTOGRAP	H FORM	FOR NPS USE ON	LY
(Type all entries - attach to or end	lose with photograph)	ENTRY NUMBER	DATE
1. NAME		1	
COMMON: The Elms			
AND/OR HISTORIC: Pervind (Edward J.) House		
2. LOCATION			
STREET AND NUMBER: Pellevue Avenue			
CITY OR TOWN: Newport			
Rhode Island	CODE COUNTY:	port	COD
3. PHOTO REFERENCE	I I		
PHOTO CREDIT: The Preservation Soc:	iety of Newport Co	unty	
DATE OF PHOTO: C. 1968		и	
NEGATIVE FILED AT: The Preservation 37 Touro Street,	Society of Newport Newport, Rhode Is	t County, land, 02810	
4. IDENTIFICATION			
Garden front seen from t	ne south-west.		



Form (July			DEPARTMENT OF TH ONAL PARK SERVICE	E INTERIO	DR	Rhode Island	
		NATIONAL REGI	STER OF HISTO	RIC PL.	ACES	Newport	
		PRO	PERTY MAP FORM	4		FOR NPS USE ON	LY
		(Type all entries	- attach to or enclo	se with	map)	ENTRY NUMBER	DATE
1. N	AME					I,	
c	OMMON:	The Elms					
-	ND/OR H	ISTORIC: Berwind	(Edward J.) Hon	use			
	OCATION				;		
s	TREET A	Bellevue Avenu	е				
0	ITY OR						
		Newport					
s	TATE:	Rhode Island		CODE 44	COUNTY:	lewport	005
	AP REFI	Rhode Island				lewport	
3. M		Rhode Island ERENCE Rhode Island.		44	N	-	
3. M	AP REFI	Rhode Island RENCE Rhode Island. Newport County		44	N	-	005
3. M	AP REFI	Rhode Island RENCE Rhode Island. <u>Newport County</u>		44	N	-	005
3. M.	AP REFI	Rhode Island Rhode Island. <u>Newport County</u> <u>1</u> inches: 1 mi 1966	••••_	44	N	-	005