Form 10-300 (Dec. 1968)

### UNITED STATES DEPARTMENT OF THE INTERIOR NATIONAL PARK SERVICE

#### NATIONAL REGISTER OF HISTORIC PLACES INVENTORY - NOMINATION FORM

STATE:	
Rhode Islam	] .
COUNTY:	
Newnort	
FOR NPS USE C	NLY
ENTRY NUMBER	DATE
[	

	(Type all entries		• •						
14	NAME	BOME AND THE SECTION	Gradenia.	~**,*(@)/#\$		ORCH REPORT	Py XV	1.5	
	Whitehall					•		ė.	
	AND/OR HISTORIC:		•						
	Borkeley (Bisho	op George)	House						
2.	LOCATION						Oursell.	- 5 Å	35.465
	STREET AND NUMBER:								
	Ferkeley Avenue	3			· · · -				
•	Middletown								
	STATE			CODE	COUNTY:	•			CODE
	Rhode Island			38	Newpor	t			005
3.%	CLASSIFICATION						Pezz.		
	CATEGORY (Check One)		OWNER	RSHIP		STATUS	7	ACCESSI TO THE PL	
	District Building 🔀	Public [	Public	Acquisitio	n:	Occupied	_ Y	es: ·	
	Site Structure	Private (X	g In	Process		Unoccupied	X	Restricte	d 🗺
	Object _	Both [	)   B.	sing Consid	ered 🖵	Preservation we	!	Unrestric	ted 🔲
						, progress		ło: 	
	PRESENT USE (Check One or M	lore as Appropria	te)						
	Agricultural 🗌 Governm	sent 🗂 I	Park		Tra	nsportation ·		omments	
	Commercial Industria		Private R	esidence	☐ Oth	er (Specify)			
	Educational Military								1
			Religious		<u> </u>				
	Entertainment Museum	[X] S	Scientific						
4.3	Entertainment Museum OWNER OF PROPERTY	[X]	Scientific					. e. (1 ), (4)	
4.8	Entertoinment Museum  OWNER OF PROPERTY  OWNERS NAME: Yale Univ	øersity (le	Scientific Sssor f	o Socie		olonial Dam	  es ir	a Ameri	ca
4.8	Entertoinment Museum  OWNER OF PROPERTY  OWNERS NAME: Yale Univ	[X]	Scientific Sssor f	o Socie		olonial Dam	es ir	Ameri	ca
<b>4.</b> 8	Entertoinment   Museum  OWNER OF PROPERTY  OWNERS NAME: Yale Univ	øersity (le	Scientific Sssor f	o Socie		lonial Dam	es ir	a Ameri	ca
4.8	Entertoinment   Museum  OWNER OF PROPERTY  OWNERS NAME: Yale Univ	øersity (le	Scientific Sssor f	o Socie		olonial Dam	es ir	Ameri	
	Entertainment Museum  OWNER OF PROPERTY  OWNERS NAME: Yale Univ  in the St  STREET AND NUMBER:  CITY OR TOWN:  New Haver	versity (letate of Rho	essor tode Is	o Socie	ety of Co	olonial Dam	es ir	COD	
	Entertainment Museum  OWNER OF PROPERTY  OWNERS NAME: Yale Univ  in the St  STREET AND NUMBER:  CITY OR TOWN:  New Haver  LOCATION OF LEGAL DESC	versity (letate of Rho	essor tode Is	o Socie	ety of Co		es ir	COD	ρε 6
5.	Entertainment Museum  OWNER OF PROPERTY  OWNERS NAME: Yale Univ  in the St  STREET AND NUMBER:  CITY OR TOWN:  New Haver  LOCATION OF LEGAL DESC  COURTHOUSE, REGISTRY OF DESCRIPTION	versity (letate of Rho	essor tode Is	o Socie	ety of Co		es ir		ρε 6
5.	Entertainment Museum  OWNER OF PROPERTY  OWNERS NAME: Yale Univ.  in the St  STREET AND NUMBER:  CITY OR TOWN:  New Haver  LOCATION OF LEGAL DESC.  COURTHOUSE, REGISTRY OF DESCRIPTION Hall	versity (letate of Rho	essor tode Is	o Socie	ety of Co		es ir		ρε 6
5.	Entertainment Museum  OWNER OF PROPERTY  OWNERS NAME: Yale Univ  in the St  STREET AND NUMBER:  CITY OR TOWN:  New Haver  LOCATION OF LEGAL DESC  COURTHOUSE, REGISTRY OF DESCRIPTION	versity (letate of Rho	essor tode Is	o Socie	ety of Co		es ir		ρε 6
	Entertainment Museum  OWNER OF PROPERTY  OWNERS NAME: Yale Univ.  in the St  STREET AND NUMBER:  CITY OR TOWN:  New Haver  LOCATION OF LEGAL DESC.  COURTHOUSE, REGISTRY OF DESCRIPTION Hall	versity (letate of Rho	essor tode Is	o Socie	ety of Co		es ir		6 (****)
5.	Entertainment Museum  OWNER OF PROPERTY  OWNERS NAME: Yale Univ  in the St  STREET AND NUMBER:  CITY OR TOWN:  New Haver  LOCATION OF LEGAL DESC  COURTHOUSE, REGISTRY OF DESCRIPTION Hall  STREET AND NUMBER:  CITY OR TOWN:	versity (letate of Rho	essor tode Is	o Socie	ety of Co	ecticut	es ir		6 6
5.	Entertainment Museum  OWNER OF PROPERTY  OWNERS NAME: Yale Univ in the St  STREET AND NUMBER:  CITY OR TOWN:  New Haver  LOCATION OF LEGAL DESC!  COURTHOUSE, REGISTRY OF DESCRIPTION OF LEGAL DESCRIP	versity (letate of Rho	essor tode Is	o Socie	ety of Co		es ir	0	6 6
5.	Entertainment Museum  OWNER OF PROPERTY  OWNERS NAME: Yale Univ  in the St  STREET AND NUMBER:  CITY OR TOWN:  New Haver  LOCATION OF LEGAL DESC  COURTHOUSE, REGISTRY OF DESCRIPTION OF LEGAL DESCRIP	versity (letate of Rho	essor tode Is	o Socie	ety of Co	ecticut		coc	6 6 8
5	Entertainment Museum  OWNER OF PROPERTY  OWNERS NAME: Yale Univ  in the St  STREET AND NUMBER:  CITY OR TOWN:  New Haver  LOCATION OF LEGAL DESC  COURTHOUSE, REGISTRY OF DESCRIPTION OF LEGAL DESCRIP	versity (letate of Rho	essor tode Is	co Socie	ety of Co	ecticut e Island		coc	6 6 8
5.8	Entertainment Museum  OWNER OF PROPERTY  OWNERS NAME: Yale Univ.  in the St.  STREET AND NUMBER:  CITY OR TOWN:  New Haver  LOCATION OF LEGAL DESC.  COURTHOUSE. REGISTRY OF DESCRIPTION OF LEGAL DESC	versity (letate of Rho	essor tode Is	co Socie	ety of Co	ecticut e Island		coc	6 6 8
5.	Entertainment Museum  OWNER OF PROPERTY  OWNERS NAME: Yale Univ  in the St  STREET AND NUMBER:  CITY OR TOWN:  New Haver  LOCATION OF LEGAL DESC.  COURTHOUSE, REGISTRY OF D  TOWN Hall  STREET AND NUMBER:  CITY OR TOWN:  Middle town  APPROXIMATE ACREAGE OF N  REPRESENTATION IN EXIST  TITLE OF SURVEY:  Historic Americ  DATE OF SURVEY: 1957  DEPOSITORY FOR SURVEY RE	versity (letate of Rho	essor tode Is	co Socie	ety of Co	ecticut e Island		coc	6 6 8
5.	Entertainment Museum  OWNER OF PROPERTY  OWNERS NAME: Yale Univ.  in the St  street and number:  CITY OR TOWN:  New Haver  LOCATION OF LEGAL DESC.  COURTHOUSE, REGISTRY OF D  TOWN Hall  STREET AND NUMBER:  CITY OR TOWN:  Middle town  APPROXIMATE ACREAGE OF N  REPRESENTATION IN EXIST  TITLE OF SURVEY:  Historic Americ  DATE OF SURVEY: 1957  DEPOSITORY FOR SURVEY RE  Library of Cong	versity (letate of Rho	essor tode Is	co Socie	ety of Co	ecticut e Island		coc	6 6 8
5.	Entertainment Museum  OWNER OF PROPERTY  OWNERS NAME: Yale Univ  in the St  STREET AND NUMBER:  CITY OR TOWN:  New Haver  LOCATION OF LEGAL DESC.  COURTHOUSE, REGISTRY OF D  TOWN Hall  STREET AND NUMBER:  CITY OR TOWN:  Middle town  APPROXIMATE ACREAGE OF N  REPRESENTATION IN EXIST  TITLE OF SURVEY:  Historic Americ  DATE OF SURVEY: 1957  DEPOSITORY FOR SURVEY RE	versity (letate of Rho	essor tode Is	co Socie	ety of Co	ecticut e Island		coc	6 6 8
5.	Entertainment Museum  OWNER OF PROPERTY  OWNERS NAME: Yale Univ.  in the St  street and number:  CITY OR TOWN:  New Haver  LOCATION OF LEGAL DESC.  COURTHOUSE, REGISTRY OF D  TOWN Hall  STREET AND NUMBER:  CITY OR TOWN:  Middle town  APPROXIMATE ACREAGE OF N  REPRESENTATION IN EXIST  TITLE OF SURVEY:  Historic Americ  DATE OF SURVEY: 1957  DEPOSITORY FOR SURVEY RE  Library of Cong	versity (letate of Rho	essor tode Is	co Socie	ety of Co	ecticut e Island		coc	6 6 8

CONDITION	(Check One)							
CONDITION	Excellent 🔯 Good 🗍 Fai	r 🔲 Deteriorate	ed 🔲 Ruins 🔲	Unexposed [				
INTEGRITY	(Check One)		(Che	eck One)				
	Altered 📋 Unalte	ered 🔯	Moved [	Original Site 📆				

Whitehall is commonly dated 1729; but it may have had its real beginnings before that year in that portion forming the rear of the present house and resembling a shed-like addition with its own central

chimney. This portion may, on the other hand, have instead been added later to the larger conjoined structure which certainly was erected

in 1729 for Dean (later Bishop) Berkeley.

In any case it is the 1729 structure which forms the more important part of the dwelling. This is of timber and clapboard construction, two storeys in height, topped by a hipped and ridged roof. It interior plan is dictated by its central chimney. This last allows a small entry hall flanked by two major first-floor rooms (Red and Green Parlours) and small storage areas. The kitchen is contained in the rear extension. The stairway—now, at least—is placed in a side entry hall where the hip-roofed main house and shed-roofed rear part join. (It is thought that the quite small front entry could never have conveniently accommodated a stair.)

The only exterior adornments are a modillion cornice (twice replaced or restored) on three sides of the 1729 house and a large pedimented doorway centred between two of its four first-floor windows. This does not centre the entrance in plan, however, and so the door, which is apparently a wide double one, has only one operable leaf, opening into the entry—the inoperable leaf is backed by a parlour wall.

Over a long period of varied tenancies and uses, the house received some minor appendages (now removed) and alterations (now rectified) which did not affect its basic appearance or plan. Since 1899 the house has been under the care of The Society of Colonial Dames in America in the State of Rhode Island and maintenance has been constant. Restoration has been thoughtfully and expertly carried out, particularly in programs undertaken in 1936 and 1966-1968. Most of the interior trim is original (over-mantel panelling, bolection mouldings, fireplace tiles etc.) though a small amount of woodwork and a replacement staircase in the side entry were brought from old houses nearby.

The house is maintained as a museum, suitably furnished with pieces of its period. It has been painted inside and outside in colours of its period. A smaller structure which Berkeley had on his property, specifically to house his library, no longer exists, nor do any other accessory buildings.

Form 10-300a (Dec. 1968)

### UNITED STATES DEPARTMENT OF THE INTERIOR NATIONAL PARK SERVICE

# NATIONAL REGISTER OF HISTORIC PLACES INVENTORY - NOMINATION FORM

COUNTY								
FOR NPS USE C	NLY							
ENTRY NUMBER	DATE							

STATE

(Continuation Sheet)

(Number all entries)

Description (continued)

### From Architectural Heritage of Newport p. 439-440

George Berkeley Dean of Derry and later Bishop of Cloyne, spent three years in Rhode Island waiting for funds voted by Parliament with which to found St. Paul's College in Bermuda for the education of colonials and the New World Indians. Arrived January 23, 1729. On same ship, John Smibert, painter, and John James, architect.

House - Small house standing on site owned by Joseph Whipple. This house may be the present kitchen ell. Berkeley built the front part and perhaps whole house c 1729. Unpretentious center entry and chimney, hip roofed building with long sloping lean to across back that covers the kitchen ell which has its own chimney.

Berkeley left Newport in 1731 and deeded house and grounds to Yale in 1732. Within 12 years it had become an inn, known as Whitehall, and continued to be known as a Newport landmark. A picture drawn by Lieutenant Harwood USN c 1840 was included in Picturesque Illustrations of Rhode Island and the Town of Newport. By the 1870's the house considered a picturesque ruin, was receiving attention by the many summer residents and their architects who were creating a great summer resort in Newport. In this picturesque state, the building deserves mention because it was one of the buildings that aroused interest in the colonial architecture of Newport, and thus was influential in the general turn to Colonial Revival in the 1880's.

In 1899 the Colonial Dames secured a 999 year lease from Yale and at that time undertook a restoration of the building. A second restoration under the supervision of Norman Morrison Isham was begun in 1936. The original modillion cornice was replaced in 1900 and the arrangement of the wide front door and the location of the original stairway are still not fully understood but the house has been restored with great care and the 1936 work has been precisely documented.

Because of its immediate English origin, an original oddity of plan, and later changes, the building presents certain unsolved problems, but it is one of the very fine restorations of the state. The two-story house with its central chimney, high roof hipped back to a ridge, and long lean-to has been painted the old Spanish brown color common to early eighteenth-century dwellings. The peculiarity of the wide divided front doorway, half of which is false and extends beyond the parlor wall at the left is still unexplained. If there has been any change, it must have been made early because Harwood's drawing shows that the arrangement was in existence then.

The original modillion cornice was placed in 1900. The new one is slightly smaller in scale, and is unusual in that the windows are set some six inches below it and do not break into it.

Form 10-300a (Dec. 1968)

### UNITED STATES DEPARTMENT OF THE INTERIOR NATIONAL PARK SERVICE

## NATIONAL REGISTER OF HISTORIC PLACES INVENTORY - NOMINATION FORM

STATE	
OUNTY	
FOR NPS USE (	DNLY
ENTRY NUMBER	DATE

(Continuation Sheet) -2-

(Number all entries)

Description (continued)

#### From Architectural Heritage of Newport p. 439-440

The space in the entry hall where the stairway normally should be is not supposed to be large enough to allow stairs, but a back side hall between the east parlor and the so-called Dean's study has evidently served as a stair hall for many years. Ninyon Challoner's house of 1735 had such a side-hall plan. The staircase now installed here is not original, but it came from an old Newport house.

The red parlor at the right and the green room at the left have been restored to their early appearance, with their early bolection paneled chimney breasts. The seventeenth-century tiles surrounding the fireplace in the red room came from Holland. The framed green tree tiles in the green room were part of the original fireplace tiles that the Berkeleys installed. The old paneling in the study was installed in the 1900 reclamation, but the tiles around this fireplace are original. The present kitchen, with its mammoth brick fireplace in which the oven is set in the back wall, may be the house Joseph Whipple sold the Dean in 1729. The slave quarters for the three slaves Berkeley bought in Newport, and a kitchen fireplace, were located in the cellar. There is also evidence that the Dean's library was housed in a little separate building, the one that the Reverend Andrew Burnaby, writing in his diary in 1759, reported was then being converted into a dairy.

SIGNIFICANCE		,	
PERIOD (Check One of More as	Appropriate) ,		
Pre-Columbian []	16th Century 📋	. 18th Century 📆	20th Century [
15th Century	17th Century 📋	19th Contury	
SPECIFIC DATE(S) (II Applicab	le and Known) 1729		
AREAS OF SIGNIFICANCE (Che	ck One or More as Appropr	iato)	
Abor iginal	Education 🔯	Political	Urban Planning
Prehistoric 🗌	Engineering 📋	Religion/Phi-	Other (Specify)
Historic [	Industry 🔲	losophy [3	
Agriculture	Invention	Science	
Art :	Landscape	Sculpture 🔲	
Commerce [	Architecture 😾	Social/Human-	
Communications .	Literature	itarian 🔲	· · · · · · · · · · · · · · · · · · ·
Conservation	Military	Theater	
	Music 🗌	Transportation 🗌	·

STATEMENT OF SIGNIFICANCE (Include Personages, Dates, Events, Etc.)

### "GEORGE BERKELEY (1685-1753)

"Irish patriot, eminent divine, early American philanthropist, master of English prose, and profound philosopher, at the age of 28, in 1710, George Perkeley completed The Principles of Human Knowledge, one of the most astounding contributions ever made by any man to philosophical thought.' He landed at Newport on Rhode Island in 1729, while on his way to found a college in Bermuda. Remaining at Newport until 1732, he wrote there a refutation of Deism entitled Alciphron, Or, The Minute Philosopher, and helped to found a Bhilosophical Society, which became the basis for the celebrated Redwood Library. During his Rhode Island sojourn, the Dean of Derry lived in a farmhouse in the present Middletown, which he presented to Yale College at the time of his return to England to become Bishop of Cloyne. The divine also made studies of the theory of vision and he distinguished between primary and secondary qualities of matter. 'There is no corporeal or material substance: it remains therefore that the cause of ideas is an incorporeal active substance, or spirit. Perkeley declared that not only matter, but the Newtonian conceptions of time, space, and motion were inconceivable. His principal American disciple was Samuel Johnson of Stratford, Conn., later first president of King's (Columbia) College in New York.

"One of the most distinguished Europeans who ever dwelt in America, George Berkeley figured prominently in our history. Both for its own merits as a fine example of 18th-century rural New England architecture, and as a residence of a truly great world figure, Whitehall deserves to be preserved.

"Carl Bridenbaugh." (signed)

The house also has an importance in having much attracted those architects who visited and sketched around Newport in the late XIX Century, engendering our "Colonial Revival" style.

Form 10-300a (July 1969)

### UNITED STATES DEPARTMENT OF THE INTERIOR NATIONAL PARK SERVICE

# NATIONAL REGISTER OF HISTORIC PLACES INVENTORY - NOMINATION FORM

(Continuation	Sheet)_	ર
•	′ <b>-</b>	3-

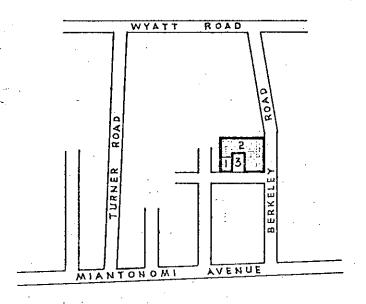
STATE	
Rhode Island	
COUNTY	
Newport	
FOR NPS USE ONL	_Y
ENTRY NUMBER	DATE

(Number all entries)

#### Description: Addendum

Whitehall was built by Bishop Berkeley expressly as a country retreat on 96 pastoral acres. Today only a little more than half an acre of the original tract of land has been preserved along with the house by the National Society of Colonial Dames in the State of Rhode Island (both house and land are on lease until the year 2000 from Yale University, Berkeley's legatee in his will). The Colonial Dames have successfully landscaped this property in keeping with the period of the house, and they have recently arranged for visitors' parking on the south side of the entrance drive so that automobiles will not come up to the house itself.

Most of Bishop Berkeley's original and sizeable tract of land has been altered by real estate development, and unfortunately a highly incongruous modern house stands adjacent to the eastern property line of the present Whitehall land. However, to the north and east of the half-acre on which Whitehall is located there remain approximately eight acres of open, unspoilt country land which enhance the Whitehall site and give an indication of the rural area it once dominated. As these acres provide a good period background for Whitehall and provide some protection against encroaching development. the 1969 National Register nomination (which gives no acreage figure) should be amended to specifically include this land.



NO SCALE

~ KEY

2 EIGHT ACRES OF UNDEVELOPED LAND

3 PRIVATELY OWNED PROPERTY

VICINITY MAP ~ WHITEHALL ~ MIDDLETOWN, R. I.

Form 10-300a (July 1969)

#### UNITED STATES DEPARTMENT OF THE INTERIOR NATIONAL PARK SERVICE

## NATIONAL REGISTER OF HISTORIC PLACES INVENTORY - NOMINATION FORM

(Continuation Sheet)\_3-

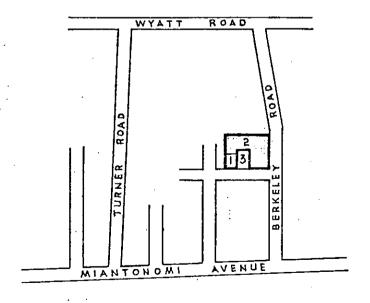
STATE	
Rhode Island	
COUNTY	
Newport	
FOR NPS USE ONL	Υ.
ENTRY NUMBER	DATE

(Number all entries)

#### 7. Description: Addendum

Whitehall was built by Bishop Berkeley expressly as a country retreat on 96 pastoral acres. Today only a little more than half an acre of the original tract of land has been preserved along with the house by the National Society of Colonial Dames in the State of Rhode Island (both house and land are on lease until the year 2000 from Yale University, Berkeley's legatee in his will). The Colonial Dames have successfully landscaped this property in keeping with the period of the house, and they have recently arranged for visitors' parking on the south side of the entrance drive so that automobiles will not come up to the house itself.

Most of Bishop Berkeley's original and sizeable tract of land has been altered by real estate development, and unfortunately a highly incongruous modern house stands adjacent to the eastern property line of the present Whitehall land. However, to the north and east of the half-acre on which Whitehall is located there remain approximately eight acres of open, unspoilt country land which enhance the Whitehall site and give an indication of the rural area it once dominated. As these acres provide a good period background for Whitehall and provide some protection against encroaching development. the 1969 National Register nomination (which gives no acreage figure) should be amended to specifically include this land.



**☆** 

WHITEHALL

2 EIGHT ACRES OF UNDEVELOPED LAND

PRIVATELY OWNED PROPERTY

~ KEY ~

VICINITY MAP ~ WHITEHALL ~ MIDDLETOWN, R. I.

Form 10-300a (Dec. 1968)

### UNITED STATES DEPARTMENT OF THE INTERIOR NATIONAL PARK SERVICE

# NATIONAL REGISTER OF HISTORIC PLACES INVENTORY - NOMINATION FORM

Continuatio	n Shoot)	-2
Conunuatio	n sneeti	-6

STATE	
COUNTY	
FOR NPS USE O	DNLY
ENTRY NUMBER	DATE

(Number all entries)

Description (continued)

#### Prom Architectural Beritage of Essport p. 439-440

The space in the entry hall where the stairway normally should be is not supposed to be large enough to allow stairs, but a back side hall between the east parlor and the so-called Dean's study has evidently served as a stair hall for many years. Winyon Challener's house of 1735 had such a side-hall plan. The staircase now installed here is not original, but it came from an old Eswport house.

The red parlor at the right and the green room at the left have been restored to their early appearance, with their early bolection paneled chimney breasts. The seventeenth-century tiles surrounding the fireplace in the red room came from Holland. The framed green tree tiles in the green room were part of the original fireplace tiles that the Berkeleys installed. The old paneling in the study was installed in the 1900 reclamation, but the tiles around this fireplace are original. The present kitchen, with its massorth brick fireplace in which the oven is set in the back wall, may be the house Joseph Whipple sold the Dean in 1729. The slave quarters for the three claves Berkeley bought in Hewport, and a kitchen fireplace, were located in the cellar. There is also evidence that the Dean's library was housed in a little separate building, the one that the Reverend Andrew Burnaby, writing in his diary in 1759, reported was then being converted into a dairy.

ļ	Benjamin Rand: Berkeley's American Sojourn. (Cambridge, Mass., 1932.)											
ļ	John Wild: George Perkeley; a study of his life and his philosophy.											
	(Cambridge, Hass., 1936.)											
	Antoinette F. Downing: Early Homes of Rhode Island (Richmond, Virginia,											
1	1937), pp. 107, 113; 85, 128, 132, 13h, 175, 177.											
			•	ng and Vinc	-				The A	nahitaa	.+	
				ng and vince, Rhode Isla								
ł				• 85, 86, 19		.0.	とい ーエッエン	· (Oanic	r TO be	mass	エッフとフェ	,
	pp•	011, 11	2-1-1-1-1-1-1-1-1-1-1-1-1-1-1-1-1-1-1-1	• 0), 00, ±,	/ ) •						. 4	
10	*GEOG!	RAPHICAL	DATA:				43 Miles 6.8	100000	www.r.C	-30/90.38%	( 1	
				DE COORDINATE	5	0			AND LONG			
ļ	DEFIN	ING A REC	TANGLE LOC	ATING THE PROP	ERTY	R	, ,,,,		CENTER LESS THA			ERTY
Į	CORNER	LA.	TITUDE ·	LONGITUD	E	•		ATITUDE		L	ONGITUD	E
		Degrees Mi.	nutes Seconds	Degrees Minutes	Seconds				Seconds			Seconds
	NW	٥		. • •	n		L1°	30'	47 N	71 °	16 '	19 W
	NE	•	• -	. • •	* )				ч	•	• •	
- }	SE	°	• •		• 1							}
ļ	\$W	o o				_,	ļ					
ĺ		STATES A	AND COUNTIE	FOR PROPERTI	r			ATE OR C	OUNTY BO	UNDARIE	5	
	STATE:				CODE	╣,	COUNTY					CODE
	STATE:	<del></del>			CODE		COUNTY:					5055
	SIA IE:		••			┨,	COUNTY:					CODE
	STATE:				CODE	+	COUNTY:	'3				CODE
-						-		٠				
	STATE:		<u> </u>		CODE	+,	COUNTY:			· · · · · · · · · · · · · · · · · · ·	·	CODE
						1						
31	FORM	PREPARE	DBY		1							
		ID TITLE:										
	F	Richard	P. Harri	ngton								
-	ORGANIZ				11.5		e	1 11		DATE		
1				te Historic	al Pre	25	ervatio	n Comm	ission	roM ·	r. 22,	1969
		AND NUMB										
			ting Stre	et								
	CITY OR			,	. ,	5	TATE	<b>~</b>				CODE
12		rovider		COTTIC TO ASSIGN	(5.03 ) (6.00	1		Island		: . -5:2-5:		38
. 4	SIAIE	LIAISON	OFFICER	ERTIFICATION		#	N	AHUNAL	SKEGIST	EKSVERII	TUATIO	N-4 900
-				•								
		_		on Officer for the			I horoby	cortify th	nat this ne	operty is	included	in the
				ct of 1966 (Publi		I hereby certify that this property is included in the					In the	
		-		s property for inc		National Register.						
ļ				ertify that it has					٠,			
			-	teria and procedu		· ·						
		=	ance of this n	vice. The recom	mended	Chief, Office of Archeology and Historic Preservation					servation	
		ational		Local								,
				L						•		
			•	•			Date			<del></del>		
	Name			· · · <u>- · · · · · · · · · · · · · · · ·</u>		-	ATTEST	·.				
								•				
Ì	23.44		1									İ
ļ	1 itle	<del>-</del>	*									
		•						Keepe	r of The N	lational R	egister	
	Date		;				Date	•				}
						- II						


9. MAJOR BIBLIOGRAPHICAL REFERENCES



	NATIONAL REGISTER OF HISTORIC PLACES	COUNTY	Newport FOR MPS USE ONLY			
	PROPERTY PHOTOGRAPH FORM					
	(Type all entries - attach to or enclose with photograph)	ENTRY NUMBER	DAT			
1.	NAME					
	common: Whitehall					
	AND'OR HISTORIC: Berkeley (Bishop George) House					
2.	LOCATION	7 1 1 1 1 1 1 1 1 1 1 1 1 1 1 1 1 1 1 1				
	Berkeley Avenue					
	CITY OR TOWN: Middletown					
	Rhode Island CODE COUNTY:	rt	005			
3.	PHOTO REFERENCE		1 00)			
000000	PHOTO CREDIT: Bob Hyssong					
	DATE OF PHOTO: C. 1955					
	NEGATIVE FILED AT: Copy negative: Whitehall, Berkley Avenue, Middletown, Rhode Island					
4.	IDENTIFICATION	eneral de la la				
- 100 met	exterior from south-west	······································				
	·					

Rhode Island

NATIONAL PARK SERVICE



UNITED STATES DEPARTMENT OF THE INTERIOR -			STATE					
		HATTOHAE FARR SERVICE	Rhode Island					
		NATIONAL REGISTER OF HISTORIC PLACES	COUNTY					
			Newport					
		PROPERTY PHOTOGRAPH FORM	FOR NPS USE ONLY					
2		(Type all entries - attach to or enclose with photograph)	ENTRY NUMBER	DATE				
٦ [	1,	NAME:	(F-21-07-1)					
)		common: Whitehall						
	AND OR HISTORIC: Berkeley (Bishop George) House							
- [	2.							
ر		STREET AND NUMBER:						
0		Berkeley Avenue	<u></u>					
		CITY OR TOWN:						
4		Middletown						
-		STATE: CODE COUNTY:		CODE				
Ω,	14	Rhode Island 38 Newport	;	005				
2 6	3.							
- PHOTO CREDITS OCIETY of Colonial Dames in America in the State of Rho								
		DATE OF PHOTO: C. 1898						
ı		NEGATIVE FILED AT: Roberts Studio, The Arcade, Providence, Rhode Island						
	4 IDENTIFICATION							
-		view from west before restoration						
		14						

STATE



	NATIONAL REGISTER OF HISTORIC PLACES		ACES	Newport		
	PROPERTY PHOTOGRAPH FORM			FOR NPS USE ONLY		
	(Type all entries - attach to or enclose	with pho	tograph)	ENTRY NUME	SER DAT	
1.	NAME					
	COMMON: Whitehall					
	AND OR HISTORICE Forkeley (Bishop Georg	e) Hou	99			
2.	LOCATION	V Z IINA	M. V.			
******	Berkeley Avenue					
Middletown						
	Rhode Island	38	COUNTY	t	005	
3.	PHOTO REFERENCE			Not describe		
	PHOTO CREDIT: Preservation Society of	Nempor	t County, Ne	wport, R. I.		
	DATE OF PHOTO: 1958					
	NEGATIVE FILED AT: John T. Hopf, 10, Red	Cross	Terrace, Ne	wport, R. I.		
4.	IDENTIFICATION			90 (		
	DESCRIBE VIEW, DIRECTION, ETC.		<del></del>			
	Red Parlour				,	
	N. Carlotte					

Rhode Island

NATIONAL PARK SERVICE



UNITED STATES DEPARTME	STAIL						
NATIONAL PARK	Rhode Island						
NATIONAL REGISTER OF HISTORIC PLACES			Newport				
PROPERTY PHOTOGR	PROPERTY PHOTOGRAPH FORM						
(Type all entries - attach to or	otograph)	ENTRY NUMBER	DATE				
1. NAME	rasjaken iyi ili suga	7 1 2 2 1 2 2 1 1 1 1 1 1 1 1 1 1 1 1 1					
COMMON: Whitehall							
	AND/OR HISTORIC: Berkeley (Pishop George) House						
2. LOCATION							
STREET AND NUMBER:	STREET AND NUMBER:						
Berkeley Avenue	Berkeley Avenue						
CITY OR TOWN:							
Middletown							
STATE:	CODE	COUNTY:		CODE			
Rhode Island	38	Newport	*	005			
3. PHOTO REFERENCE				1			
PHOTO CREDIT: Preservation Society of Newport County, Newport, R. I.							
DATE OF PHOTO: C. 1958-1960							
NEGATIVE FILED AT: John T. Hopf,	10, Red Cross	Terrace, N	ewport, R. I.				
4. IDENTIFICATION STORE STATES AND ASSESSED AND ASSESSED ASSESSED.	narodnije, o svije	Page 6 Fee springs	region of				
Green Parlour	ii i						

S

C

8

ш

ш