Form 10-300 (July 1969)

UNITED STATES DEPARTMENT OF THE INTERIOR NATIONAL PARK SERVICE

NATIONAL REGISTER OF HISTORIC PLACES INVENTORY - NOMINATION FORM

Y
DATE

	Little Compton Co	ommon Histor	ic Di	strict	<u> </u>			
	AND/OR HISTORIC:					•		
2.	LOCATION		J. 1557.555					
•	STREET AND NUMBER:	see continua	ation	sheet	#1		i '*	
	Little Compton						-	
	Rhode Island, 028	337	•	CODE	Newpor	t		005
3.	CLASSIFICATION	rak probabi	40 V. VIII.	1163742				4 1000
···········	CATEGORY (Check One)		OWNER	SHIP		STATUS	ACCESS TO THE P	
	⚠ District	Public Private Both		: Acquisit In Pro Being		Occupied Unoccupied Preservation work	Yes: Restrict Unrest	- 1
	PRESENT USE (Check One or A	More as Appropriate)						
	Commercial In	idustrial [Park Priva	nte Reside		Transportation Other (Specify)	Commen	ts
	_	· ·		, i ou s				
	[Cuieridiument	useum , [Scien	ntific		·		
100000			Scien	ntific				
4.	OWNER OF PROPERTY		Scien	ntific	_			
4.	OWNER OF PROPERTY		Scien	itific			-	
4.	OWNER OF PROPERTY		Scien	ntific				
4.	OWNER OF PROPERTY		Scien	ntific	STATE:	•	co	DE
	OWNER OF PROPERTY OWNER'S NAME: STREET AND NUMBER: CITY OR TOWN: LOCATION OF LEGAL DESC	multiple	Scien	nific	STATE:	•	co	DE
	OWNER OF PROPERTY OWNER'S NAME: STREET AND NUMBER: CITY OR TOWN: LOCATION OF LEGAL DESC	multiple CRIPTION DEEDS, ETC:	Scien	ntific	STATE:	•	co	DE
	OWNER OF PROPERTY OWNER'S NAME: STREET AND NUMBER: CITY OR TOWN: LOCATION OF LEGAL DESC COURTHOUSE, REGISTRY OF I	multiple CRIPTION DEEDS, ETC:	Scien	rific	STATE:	•	Co	DE
	OWNER OF PROPERTY OWNER'S NAME: STREET AND NUMBER: CITY OR TOWN: LOCATION OF LEGAL DESC COURTHOUSE, REGISTRY OF I	multiple CRIPTION DEEDS. ETC: wn Hall	Scien	ntific	STATE:	•	co	DE
	OWNER OF PROPERTY OWNER'S NAME: STREET AND NUMBER: CITY OR TOWN: LOCATION OF LEGAL DESC COURTHOUSE, REGISTRY OF I Little Compton To STREET AND NUMBER: School House Lane	multiple CRIPTION DEEDS. ETC: wn Hall	Scien	ntific		•		
	OWNER OF PROPERTY OWNER'S NAME: STREET AND NUMBER: CITY OR TOWN: LOCATION OF LEGAL DESC COURTHOUSE, REGISTRY OF I	multiple CRIPTION DEEDS. ETC: wn Hall	Scien	rific	STATE	e Island, O28	COI	DE
5.	OWNER OF PROPERTY OWNER'S NAME: STREET AND NUMBER: CITY OR TOWN: LOCATION OF LEGAL DESC COURTHOUSE REGISTRY OF IL Little Compton To STREET AND NUMBER: School House Lane CITY OR TOWN: Little Compton	multiple CRIPTION DEEDS. ETC: WN Hall	Scien	ntific	STATE		COI	DE
5.	OWNER OF PROPERTY OWNER'S NAME: STREET AND NUMBER: CITY OR TOWN: LOCATION OF LEGAL DESC COURTHOUSE, REGISTRY OF TO STREET AND NUMBER: School House Lane CITY OR TOWN:	multiple CRIPTION DEEDS. ETC: WT Hall ING SURVEYS		,	STATE		COI	DE
5.	OWNER OF PROPERTY OWNER'S NAME: STREET AND NUMBER: CITY OR TOWN: LOCATION OF LEGAL DESC COURTHOUSE REGISTRY OF I Little Compton To STREET AND NUMBER: School House Lane CITY OR TOWN: Little Compton REPRESENTATION IN EXIST	multiple CRIPTION DEEDS. ETC: WT Hall ING SURVEYS	urvey	,	STATE	e Island, 028	COI	DE
5.	OWNER OF PROPERTY OWNER'S NAME: STREET AND NUMBER: CITY OR TOWN: LOCATION OF LEGAL DESC COURTHOUSE REGISTRY OF I Little Compton To STREET AND NUMBER: School House Lane CITY OR TOWN: Little Compton REPRESENTATION IN EXIST TITLE OF SURVEY: Historic American DATE OF SURVEY: 1956 DEPOSITORY FOR SURVEY RE	CRIPTION DEEDS. ETC: WN Hall ING:SURVEYS Buildings St	urvey	,	STATE	e Island, 028	37 Lul	DE
5.	OWNER OF PROPERTY OWNER'S NAME: STREET AND NUMBER: CITY OR TOWN: LOCATION OF LEGAL DESC COURTHOUSE REGISTRY OF IT LITTLE COMPTON TO STREET AND NUMBER: School House Lane CITY OR TOWN: LITTLE OF SURVEY: HISTORIC American DATE OF SURVEY: 1956 DEPOSITORY FOR SURVEY RE Library of Congres	CRIPTION DEEDS. ETC: WN Hall ING:SURVEYS Buildings St	urvey	,	STATE	e Island, 028	37 Lul	DE
5.	OWNER OF PROPERTY OWNER'S NAME: STREET AND NUMBER: CITY OR TOWN: LOCATION OF LEGAL DESC COURTHOUSE REGISTRY OF I Little Compton To STREET AND NUMBER: School House Lane CITY OR TOWN: Little Compton REPRESENTATION IN EXIST TITLE OF SURVEY: Historic American DATE OF SURVEY: 1956 DEPOSITORY FOR SURVEY RE Library of Congres STREET AND NUMBER:	ERIPTION DEEDS. ETC: WN Hall ING SURVEYS Buildings St	urvey	Federal	STATE Rhod	e Island, 028	37 山山	DE
5.	OWNER OF PROPERTY OWNER'S NAME: STREET AND NUMBER: CITY OR TOWN: LOCATION OF LEGAL DESC COURTHOUSE, REGISTRY OF IT Little Compton To STREET AND NUMBER: School House Lane CITY OR TOWN: Little Compton REPRESENTATION IN EXIST TITLE OF SURVEY: Historic American DATE OF SURVEY: 1956 DEPOSITORY FOR SURVEY RE Library of Congres STREET AND NUMBER: Independence Avenue	ERIPTION DEEDS. ETC: WN Hall ING SURVEYS Buildings St	urvey	Federal	STATE Rhod	e Island, 028	200 37 प्री	DE !
5.	OWNER OF PROPERTY OWNER'S NAME: STREET AND NUMBER: CITY OR TOWN: LOCATION OF LEGAL DESC COURTHOUSE REGISTRY OF I Little Compton To STREET AND NUMBER: School House Lane CITY OR TOWN: Little Compton REPRESENTATION IN EXIST TITLE OF SURVEY: Historic American DATE OF SURVEY: 1956 DEPOSITORY FOR SURVEY RE Library of Congres STREET AND NUMBER:	ERIPTION DEEDS. ETC: WN Hall ING SURVEYS Buildings St	urvey	Federal	STATE Rhod	e Island, 028	37 H	DE

r'orm 10-300a (July 1969)

UNITED STATES DEPARTMENT OF THE INTERIOR NATIONAL PARK SERVICE

NATIONAL REGISTER OF HISTORIC PLACES INVENTORY - NOMINATION FORM

STATE		
	Rhode Islan	d
COUNTY		·
	Newport	
	FOR NPS USE ON	LY
EN	TRY NUMBER	DATE

(Continuation Sheet) - 1

(Number all entries)

2. Location

Little Compton Common Historic District may be delineated as follows: Beginning at the northern side of the intersection of Simmons Road and Willow Avenue the district continues south along Willow Avenue (which becomes South Commons Road) to the intersection of South Commons Road and Meeting House Lane. Both Schoolhouse Lane and Meeting House Lane are included in the district from their intersection on the east with Willow Avenue and South Commons Road to their conjunction at the western end of the Common. The district continues south along West Road for 150 feet from the point where it turns sharply away from the Common. The boundaries of the district extend back 150 feet from both sides of the thoroughfares delineating the district to include the buildings and areas shown on the district map.

	•		
	١,		•
	ſ	٦	ľ
	•		•
	ſ	1	ľ
	٠	Ī	
	_		
	2	,	,
•	-	۰	
- (L	,	1
	_		
•			į
	1	_	
•	•	4	
(-		•
١	_	٠	•
(-	١	Ŀ
•		٠	•
-		ł	
		•	
_			
Ξ		_	
	·		
C	3	١	
_			
_			
7	_	,	
u	_		
•	ı.	•	•

DESCRIPTION							88 (18 h)
	X Excellent	☐ Good	☐ Fair	(Check One)			
CONDITION		(Check On	_=		Ruins (Che	Unexposed	
DESCRIBE THE PR	Alter		Unaltered ■		Moved	Original Site	

Little Compton Common Historic District is a small area in a some-what elevated part of the spread-out, rural and seashore township of Little Compton in the south-eastern part of Rhode Island and forms the "headquarters" of the township. It is, however, not like most other New England commons in that it has no real town or village development-streets, lanes etc.—surrounding it or radiating from it, though roads from the countryside parts of the township lead to the Common, skirt it, or pass close by. It forms instead an isolated plat which is nevertheless the focal point of Little Compton as a whole.

This Historic District is a long triangular one, with its base to the east on a road which comes in from the northern countryside and quickly passes out to further countryside at the south; from this short stretch of roadway two longer streets, School House Lane to the north of the Common and Meeting House Lane to its south, form its boundaries and run down to meet at the apex of the triangle, from which West Road branches off.

The Common itself is an embanked, flat, grassed area with some large old trees and, at its west end, some plantings of shrubbery; at its east end stands a conspicuous landmark, the white-painted, spired United Congregational Church, and about half of the Common is taken up by an old, stone-walled burying-ground: there are no other buildings upon the Common proper. The roadway and the two "Lanes" which form the Common's three sides also have large old trees and have a number of buildings, and another cemetery, facing upon the Common. The bordering road to the east has a small library, two dwellings and some XIX-Century commercial buildings on it; School House Lane to the north has mostly the township's few public buildings, while Meeting House Lane on the south side has dwellings, a cemetery and some shop and loft buildings, some embanked above stone retaining-walls.

Surely never heavily-trafficked, the entire Common area is one of picturesque quietude, dominated by the bulk and spire of the Congregational Church and the grey ranks of vertical old stone markers in the adjacent burying-ground. The bordering streets, with their various but not domineering structures, all fortunately well maintained, form a visually interestins perimeter to the Common and are very important parts of the Historic District's totality. This "totality" consists of only the handsome green Common and less than thirty buildings etc. upon it or facing on it (excluding subsidiary structures such as garages, barns and annexes), and these are listed on an inventory and shown on a map which accompany this nomination. A few may be given special mention:

To the east of the Common (No. 2 on map) is the Alfred Bodington house of 1850, a commodious two-and-a-half-storey, gable-roofed residence in the early Victorian bracketted style. It displays originality

(See Continuation Sheet 2.)

Form 10-300a (July 1969)

UNITED STATES DEPARTMENT OF THE INTERIOR NATIONAL PARK SERVICE

NATIONAL REGISTER OF HISTORIC PLACES INVENTORY - NOMINATION FORM

4	Con	tinus	ation	Shee	·/)_	2
ł		umuc	uion	Jue	:: /-	_

FOR NPS USE ON	LY
Newport	
Rhode Island	

(Number all entries)

Representation in Existing Surveys.

Statewide Survey of Historic Buildings: Little Compton. 1971 State
Rhode Island Historical Preservation Commission,
John Brown House, 52 Power Street,
Providence, Rhode Island, 02906.

7. Description.

in its window treatment and has a fine, ornate cast-iron fence along its street frontage, and there are cast-iron anthemia interestingly used as crestings on the main entrance porch and across the porch of a side ell.

On the same roadway, south of some old commercial buildings, is the Ida W. Smith house (No. 6 on map), said to date from 1800 originally—three bays wide, two and-a-half storeys high, with the door at one end of the street elevation. This now presents a ladylike Victorian front, with a one-storey porch supported by sawn, pierced and fretted posts.

The Old (Methodist) Meeting House (No. 8 on map) at the south-east corner of the Common is a sizeable, gabled, two-and-a-half-storey building with a lower, later rear ell and dates from 1825. Now shingled and apparently always simply-trimmed, its main decorative feature is a Greek Revival entrance porch supported by panelled Doric piers.

Quite dominating the Cormon is the United Congregational Church (No. 7 on map), which to-day has its entrance facing south. Such was not always the case, for this large clapboarded, gabled structure was built in 1832 in traditional meeting-house form, presumably in simple Greek Revival style: a high, one-storey church auditorium with three tall triple-sashed windows along each side. Around 1872, however, the meeting-house was raised to allow for the insertion of a new ground storey; its pulpit-end was reversed from south to north, and its south end was given a projecting frontal in vernacular Victorian Gothic style, complete with a bonnetted belfry, upon which in 1876 a tall spire was erected. This church and its sizeable cemetery area to the west (No. 19 on map), dating from 1675, form the chief landmark and visual attraction of Little Compton Common and, indeed, of the whole surrounding township.

Just off the west end of the Common sits the low, long Brownell house of 1823 (No. 19 on map) behind its low stone wall. In its main portion this is a traditional Rhode Island centre-chimney, storey-and-a-half, clapboarded cottage five hays wide. However, there is a four-hay extension stretching to the north, giving a lengthy and picturesque front-age, and the ends of both the original house and its extension are shingled. Inside, the principal stair is unusual for a house of this modest type, for

*Note: doorway is c. 1840, and roof has been replaced.

(See Continuation Sheet 3.)

S
z
0
_
—
O
\supset
α
-
S
z
_
ш
لنا

PERIOD (Check One or More as	Appropriate)	•	•
Pre-Columbian	Tóth Century	■ 18th Century	20th Century
☐ 15th Century	☐ 17th Century	19th Century	-
SPECIFIC DATE(S) (If Applicat	ole and Known)		·
REAS OF SIGNIFICANCE (Ch	eck One or More as Appropri	ate) .	
Abor iginal	☐ Education	Political	Urban Planning
Prehistoric	■ Engineering	Religion/Phi.	Other (Specify)
☐ Historic	☐ Industry	losophy	Unspoilt town
Agriculture	Invention	Science	common
X Architecture	🔀 Landscape	Sculpture	
☐ Art	Architecture	Social/Human	
Commerce	Literature	itarian	
Communications	Military		
Conservation	Music	☐ Theater ☐ Transportation	,

Little Compton township's history as a colonial settlement goes back to 1674 or earlier, and originally it was an Indian domain (Saughkonet or Sakonnet) presided over by a female sachem named Awashonks, who was friendly to the newly-arriving white people before, during and after King Philip's War. With her acquiescence, these settlers laid out and allotted among themselves farmland properties which now fill or define the township, which was at first included in the Plymouth (Massachusetts) Colony but was annexed to Rhode Island in 1747. While this township is about twenty square miles in area, its centre or focal point has ever since the 1670's been that small triangle called Little Compton common, and here since then has been the seat of local government and the rusiness- and meeting-place of inhabitants from round about. As a marker at the edge of the Common informs, a "town house" or hall where the elders or council could meet existed there as early as 1683, and the burying-ground on the Common is said to date from 1675-1677.

So, this was and is the centre of Little Compton--its only compactly built-upon section, though none of the buildings upon or around : it is truly "antique" -- in an otherwise spread-out community interlaced by rural roadways or lanes to the seashore and Sakonnet harbour. Over three centuries, the buildings of the Common area have been replaced many times, so that what we now see are all XIX- or XX-Century structures rather than any remaining from Indian War or Revolutionary War times. There are dwellings, a public school, the Town Hall, the post office, a library, a church, meeting-halls, a little fire-house, two cemeteries and some modest commercial structures. This is the place to which people still come to pay their taxes, to post their mail and buy "General Merchandise" at the old shop of "Est. of C. R. Wilbur," and where the young go to school: it remains the heart of the township and, with its church and hurying-ground, a delighting "island" of visual pleasure in its area.

Here, in the centre of the cemetery on the Common is the memorial to Elizabeth Alden Pabodie, supposed to be the first white woman born in the New England colonies, and at the west end of this stone-walled cemetery are bronze memorial plaques commemorating the war dead of recent decades; in the Union Cemetery above Meeting House Lane stands

(See Continuation Sheet 3.)

Form 10-300a (July 1969)

UNITED STATES DEPARTMENT OF THE INTERIOR NATIONAL PARK SERVICE

NATIONAL REGISTER OF HISTORIC PLACES INVENTORY - NOMINATION FORM

STATE Rhode Island	
COUNTY Newport	
FOR NPS USE ONL	Υ
ENTRY NUMBER	DATE
	L

(Continuation Sheet) - 3

(Number all entries)

7. Description.

instead of taking the usual cramped turn at landing-level, it branches off there to left and right. This building is to-day a house museum.

Facing the Common on its north are most of the townships's "official" buildings, including the Town Hall (No. 26 on map), a large, rectangular clapboarded structure of two-and-a-half storeys, built in 1880 in quite retardataire Victorian style, its chief adornment being a hooded main doorway. Next it (No. 25 on map) is the former village schoolhouse, now housing an American Legion post. This dates from 1840 and has had some front-al remodelling, though otherwise it retains its simple and pleasing Greek Revival aspect and trim, except that the simple, louvred cupola for the school-bell at some point received a Victorian bracketted cornice.

8. Significance.

a Civil War memorial.

Pecause Rhode Island among the New England states has few handsome green commons, the preservation of this one, beloved and much acclaimed, is especially important.

	ŧ	_	
	r	T	1
	_		
	F	I	
	-	-	
٠	7	,	•
	t	•	1
	-		ı
	;	τ	j
	¢		
	(_	١
		-	
	-	_	
	C	Ξ	
٠			
	2	•	
	L	,	1

ŀ	Island. A Guide (Bost			sachusetts, 1937), pp.		σθ
				and the second s		,
ŀ				and the second s		
	·	:			• •	
		• •		• .		
	;					ł
10	GEOGRAPHICAL DATA					
10.	LATITUDE AND LONGITUDE COORDINAT	ES	1	LATITUDE AND LONGIT		
	DEFINING A RECTANGLE LOCATING THE PRO	PERTY	R			ERTY
	ORNER LATITUDE LONGITU	DE	"	LATITUDE	LONGITUE	E
Γ	Degrees Minutes Seconds Degrees Minutes			Degrees Minutes Seconds D	egrees Minutes	Seconds
	44 00 07 504 74 40	33.33'' 14.91''	1	•	. • .	` -
	NE 41 ° 30 ' 37.55" 71° 10 '				•	, "
-	sw 41 • 30 · 29.34 71 • 10 ·					
	APPROXIMATE ACREAGE OF NOMINATED PROPE	-				
ji	LIST ALL STATES AND COUNTIES FOR PROPERT		_		IDARIES	
- '	STATE:	CODE	4	COUNTY		CODE
		CODE	4	COUNTY:	· · · · · · · · · · · · · · · · · · ·	CODE
	STATE:	1 0002	┥	000417		
-	STATE:	CODE	+	COUNTY:	·	CODE
			-			
ļ.	STATE:	CODE		COUNTY:		CODE
	FORM PREPARED BY					
'	NAME AND TITLE: Richard B. Harrington, Consul	tant				'
ŀ	DESCRIZATION				DATE	
ľ	Rhode Island Historical Prese	rvatio	n	Commission	Nov. 18,	1973
	STREET AND NUMBER:				<u> </u>	,
	John Brown House, 52 Power St	reet		,		<u> </u>
Ī	CITY OR TOWN:			STATE DANGE COOK		CODE
	Providence			Rhode Island, 02906	NESSEISSEIS	
12.	STATE LIAISON OFFICER CERTIFICATION			NATIONAL REGISTER	VERIFICATIO	N
-		•				
	As the designated State Liaison Officer for the		ŀ	I hereby certify that this prop	erty is included	in the
.	tional Historic Preservation Act of 1966 (Pub			National Register.	-	
i	89-665), I hereby nominate this property for in in the National Register and certify that it ha		l			•
- 1	evaluated according to the criteria and proces					
	forth by the National Park Service. The reco		E		. 1771-1-1-7-	
	level of significance of this nomination is:			Chief, Office of Archeology a	na Historic Pre	servation
ļ	National 🗍 State 🔀 Local		1	·		
				Date		
	Name					
	State Historic Preservat	ion	•	ATTEST:		,
	Officer			·		. 1
	Title	·	.			j
	APR 12 19	74		Keeper of The Nat.	ional Register	
		• •		Date		.
	Date		. 1	Pare		

9. MAJOR BIBLIOGRAPHICAL REFERENCES

LITTLE COMPTON COMMON HISTORIC DISTRICT, LITTLE COMPTON, RHODE ISLAND.

Inventory of Buildings.

No. on map.


- Brownell Library, by Charles Loring, 1929. Georgian Revival style; one-and-one-half storeys, four bays wide, gable roof, brick wall cover, entrance in pedimented, projecting wooden vestibule.
- 2. Alfred Bodington house, c. 1850. Simple Italianate bracketed style; three bays wide plus side ell of two bays, two-and-one-half storeys-ell slightly lower, gable roofs, clapboard wall cover, central bracketted one-storey entrance porch with square piers on pedestals, cast-iron cresting on entrance porch and on porch across front of ell, cast-iron frontal fence.
- 3. Commons Restaurant, c. 1840. Simple Greek Revival style; now moderately altered; three bays wide on first floor, two windows on second, gable-end to the street, modern wood-shingle wall cover (probably replacing clapboards, flat-roofed extension to the north, main entrances on west side, extensive old ells to the east facing on a driveway.
- four bays wide, two-and-one-half storeys, gable roof, bowed and plain shop-windows on first floor, pseudo-Colonial-style entrance between shop-windows, linked by one-storey connector with No. 5 on map.
- Est. of C. R. Wilbur (store), c. 18hO. Simple Greek Revival style, moderately altered; three bays wide, two-and-one-half storeys, gable-roofed with end to the street, clapboarded, central entrance between modern, enlarged plate-glass shop-windows.
- 6. House, c. 1800 ff. Simple late Colonial style with Victorian sawn and bracketted adornments and enlargements (two-storey southern bay); three bays wide, two-and-one-half storeys, chimney at north end, one-storey porch with jig-saw work across front, entrance on west in southernmost bay.
- 7. United Congregational Church, 1832, 1872, 1874. Greek Revival style with Victorian Gothic additions; two storeys (the lower one inserted in 1872), three bays wide and three long bays from front to back, gable-roofed with end to the street, clapboarded; originally a plain meeting-house, revised and enlarged 1872, 187h with "Gothic" frontal addition, belfry-tower, spire.
- 8. Old (Methodist) Meeting House, 1825, 1839. Greek Revival style with addition of Victorian brackets; two-and-one-half storeys, five bays wide, gable roof, clapboarded, central one-storey front entrance porch with panelled Doric piers, long two-storey ell at south.

No. on map.

- .9. "Art Shop," XX Century? Small, one-storey, gable-roofed shed-like structure, clapboarded.
- 10. House (now United Congregational Church Parish House), c. 1850-1860. Victorian bracketted style; two-and-one-half storeys, five bays wide, gable roof, clapboarded, central one-storey entrance porch, barn etc. across rear.
- 11. Cottage, XX Century. Nondescript style; one-and-one-half storeys, shingled, entrance on north side.
- 12. Union Cemetery, 1850. Long lot above embankment, enclosed by low iron fence, numerous grave monuments, Civil War Memorial on pedestal.
- 13. House, 1935. Cape Cod cottage style; one-and-one-half storeys, five bays wide, gable roof, shingled, centre doorway with sidelights on north side.
- 14. Cottage, XX Century. Nondescript style; one-and-one-half storeys, gable roof, shingled, entrance on north side.
- 15. House, c. 1870. Nondescript style, two storeys, gable roof with end to street, clapboarded.
- Wheelwright and blacksmith shop (now Pottery Shop), 1870. Nondescript style; two-and-one-half storey loft building, three bays wide, gable roof with end to street, clapboarded, entrance near centre of north side with large studio window above.
- 17. Post Office building, 1960. Nondescript-cum-Cape Cod cottage style; one-and-one-half storeys, three bays wide with one-and-one-half storey ell at south-west, clapboarded, shed dormer across front.
- 18. House, 1860. Early Victorian, one-and-one-half storey, gable roof with end to street, raised dormers, clapboarded.
- 19. Brownell House, 1823. Cape Cod cottage style; one-and-one-half storeys, five bays wide with four-bay extension to the north, clapboarded with ends shingled, entrance with sidelights in centre of main house, secondary front entrance in extension.
- 20. United Congregational Church Cemetery or Town Burying Ground, c. 1675.
 Partially surrounded by low stone wall, on embanked Common site, numerous thin, old vertical grave markers, memorial plaques in stone wall and shrubbery plantings at west end.
- Julia Wilbur School, 1929ff. Pseudo-Georgian style; long one-storey hip-roofed structure with stone wall cover, modern addition at west, main entrance within one-storey wooded portico with paired columns on south front, small central cupola.

No. on map.

- 22. Fire House, 1870. Nondescript style; one-storey, gable roof with end to the street, shingle wall cover, wide frontal door.
- Sakonnet Lodge, I. O. O. F. (originally Methodist Church), 1840. Greek Revival style; two storeys, above a high basement, three bays wide, gable roof with end to street, clapboarded, panelled corner pilasters, ground-level central entrance on south with Victorian hood on sawn brackets.
- 24. Grange Hall, 1904. Shingle style; two-and-one-half storeys, six bays wide, gable-and-hipped roof, shingle wall cover, varied window placement, two entrances-one recessed-on south side.
- American Legion Post (originally school-house), 1850. Greek Revival style; one-and-one-half storeys, gable roof with end to street, clapboarded, paired windows at centre front with entrance door to their right, fanlight in gable, square louvred belfry at front of building with later Victorian bracketted cornice.
- 26. Town Hall, 1880. Simple Victorian style; two-and-one-half storeys, gable roof with end to street, three bays wide, clapboarded, central main entrance under bracketted hood with paired windows above.
- 27. Cottage, XX Century. Nondescript style; one-and-one-half storeys, gable roof, shingled, entrance on south side.
- 28. Cottage, XX Century. Nondescript style; one-and-one-half storeys, gable roof, shingled, one-storey porch across front; stands on site of a burnt XVIII-Century house, has old barns and sheds at rear.



Form No. 10-301 Rev. 7-72

UNITED STATES DEPARTMENT OF THE INTERIOR NATIONAL PARK SERVICE

NATIONAL REGISTER OF HISTORIC PLACES PROPERTY MAP FORM

(Type all entries - attach to or enclose with map)

Rhode Island	
Newport	
FOR NPS USE ON	ILY
ENTRY NUMBER	DATE

	to or cherose with map)		DATE
1. NAME			
COMMON	: Little Compton Common Historic District		
	HISTORIC:		
2. LOCATIO	ON .		
STREET	see Continuation Sheet #1		
CITY OR	Little Compton		
STATE:	Rhode Island CODE COUNTY	Newport	CODE
3. MAP REF	ERENCE		00
SOURCE:	R.I. Historical Preservation Commission, Providence, R.I.	, 52 Power Street,	
SCALE:	sketch map; not to scale		
DATE:	March, 1974		
4. REQUIRE	MENTS		
TO BE IN	CLUDED ON ALL MAPS		
	roperty broundaries where required.		
2. No	orth arrow.		
	atitude and longitude reference.		
	1		



PROPERTY PHOTOGRAPH FORM

(Type all entries - attach to or enclose with photograph)

STATE	Rhode Isl	and
COUNT		
COUNT	Newport	
	Memborc	
F	OR NPS USE O	NLY
ENT	RY NUMBER	DATE

1. NAME		1	1
COMMON: Little Compton Historic	District .		
AND/OR HISTORIC:			
2. LOCATION			
See Continuation	n Sheet #	1	
Little Compton		5 20	
STATE:	CODE	COUNTY:	CODE
Rhode Island	44	Newport	005
3. PHOTO REFERENCE			
рното сверит: Eric Hertfelder			
DATE OF PHOTO: March, 1974			
NEGATIVE FILED AT: R.I. Historical Providence, R.I.	Preservat	ion Commission, 52 Pow	er Street,
4. IDENTIFICATION			
View from the western end of the Congregational Church. In the the Alfred Bodington House and Block at the head of Meeting Hand the United Congregational	background the state to be be to be	nd are (to the left of right of the Church) t , the Old Methodist Me	the Church)



NATIONAL REGISTER OF HISTORIC PLACES


PROPERTY PHOTOGRAPH FORM

(Type all entries - attach to or enclose with photograph)

STATE	Rhode Is	land
COUNTY	Newport	
F	OR NPS USE O	NLY
ENTE	RY NUMBER	DATE

	AND/OR HISTORIC:	
2.	LOCATION	
	See Continuation Sheet # 1	
	Little Compton	
	Rhode Island CODE COUNTY: Newport	00
3.	PHOTO REFERENCE	
	PHOTO CREDIT: Eric Hertfelder	
	DATE OF PHOTO: March, 1974	
	NEGATIVE FILED AT: R.I. Historical Preservation Commission, 52 Power Street Providence, R.I.	,
4.	IDENTIFICATION	
	United Congregational Church Parish House, c.1850-1860 (#10 on map). View of the exterior from the northeast also showing the barn.	

REMOVED FOR LITTLE COMPTON SURVEY REPORT, 19. IX. 89. WMW



NATIONAL REGISTER OF HISTORIC PLACES PROPERTY PHOTOGRAPH FORM

STATE Rhode Island COUNTY Newport FOR NPS USE ONLY ENTRY NUMBER


(Type all entries - attach to or enclose with	photograph)	ENTRY NUMBER	DAT
1. NAME		•	
COMMON: Little Compton Historic District			
AND/OR HISTORIC:	<u> </u>		
2. LOCATION			
STREET AND NUMBER: See Continuation Sheet	# 1		
Little Compton		7 7	
Rhode Island con		t	COD
3. PHOTO REFERENCE			00
PHOTO CREDIT: Eric Hertfelder	······································		
DATE OF PHOTO: March, 1974			
R.I. Historical Preserve Providence, R.I.	ation Commission,	52 Power Stre	et,
4. IDENTIFICATION			
DESCRIBE VIEW, DIRECTION, ETC.			
Grange Hall, 1904 (#24 on map). View of the exterior from the east, sh the street (southern) elevation.	owing		



NATIONAL REGISTER OF HISTORIC PLACES PROPERTY PHOTOGRAPH FORM

Rhodel	sland
COUNTY	-
Newport	
FOR NPS US	E ONLY
ENTRY NUMBER	DATE


(Type all entries - attach to or enclose with photograph)	ENTRY NUMBER DA
1. NAME	
COMMON: Little Compton Common Historic District	
AND/OR HISTORIC:	
2. LOCATION	•
See Continuation Sheet # 1	
Little Compton	
Rhode Island CODE COUNTY:	oort co
3. PHOTO REFERENCE	00
PHOTO CREDIT: Eric Hertfelder	*
DATE OF PHOTO: March, 1974	
R.I. Historical Preservation Commiss Providence, R.I.	ion, 52 Power Street,
4. IDENTIFICATION	-
DESCRIBE VIEW, DIRECTION, ETC.	
Brownell House, 1823 (#19 on map). Interior view, showing the branching principal sta	r. ·



NATIONAL REGISTER OF HISTORIC PLACES PROPERTY PHOTOGRAPH FORM

STATE	Rhode Is	sland
COUNTY	Newport	11 [1.]
F	OR NPS USE O	NLY
ENTE	RY NUMBER	DATE

	COMMON: Little Compton Historic D	istrict		-
	AND/OR HISTORIC:			
2. 1	LOCATION			
	See Continuation	Sheet #	1	
	Little Compton		E - 1	17 17
	Rhode Island	CODE 44	COUNTY: Newport	005
3. F	PHOTO REFERENCE			
	PHOTO CREDIT: Eric Hertfelder			
	DATE OF PHOTO: March, 1974			
	Providence, R.I.	eservati	on Commission, 52 Power	r Street,
4.	IDENTIFICATION		-	
	House, c.1800ff. (#6 on map). View of the exterior from the w			



REMOVED FOR LITTLE COMPTON SURVEY REPORT, 19 IX. 89 · WMW


NATIONAL REGISTER OF HISTORIC PLACES PROPERTY PHOTOGRAPH FORM

(Type all entries - attach to or enclose with photograph)

STATE		
	Rhode	Island
COUNTY	,	
	Newpor	ct
F	OR NPS US	E ONLY

ENTRY NUMBER

COMMON:	Little Compton Commor	Historic Dist	rict	
2. LOCATION	ORIC:			
STREET AND	NUMBER:			
		ation Sheet #	1	
CITY OR TOW	Little Compton	00		
STATE:	Rhode Island	CODE CO	Newport	005
3. PHOTO REFE	RENCE	1	<u>.</u>	
D	Eric Hertfelde	×		
PHOTO CRED	TITTE LIET CLETGE	1		
DATE OF PHO	ото: March, 1974			
DATE OF PHO	March, 1974 LED AT: R.I. Historical Providence, R.	l Preservation	Commission, 52 Por	wer Street,
DATE OF PHONE PROPERTY OF PHONE PHON	March, 1974 LED AT: R.I. Historical Providence, R.:	l Preservation	Commission, 52 Por	wer Street,
DATE OF PHONE OF PHON	March, 1974 LED AT: R.I. Historical Providence, R.	l Preservation	Commission, 52 Por	wer Street,
DATE OF PHONE OF PHON	Providence, R.I. Historical Providence, R.I. Historical Providence, R.I. Historical Providence, R.I. Historical Providence, R.I. House, 1823, (#19 on	l Preservation	Commission, 52 Por	wer Street,



REMUNSO POR LC SURVEY REPORT

NATIONAL REGISTER OF HISTORIC PLACES

PROPERTY PHOTOGRAPH FORM

(Type all entries - attach to or enclose with photograph)

STATE		
	Rhode	Island
COUNTY		

Newport FOR NPS USE ONLY

ENTRY NUMBER DATE

	COMMON: Little Compton Historic District			
_	AND/OR HISTORIC:			
2.	LOCATION			
	See Continuati	on Sheet #	1	
	Little Compton			
	Rhode Island	44	Newport	0
3.	PHOTO REFERENCE			
	PHOTO CREDIT: Eric Hertfelder			
	DATE OF PHOTO: March, 1974			71
	NEGATIVE FILED AT: R.I. Historical Previdence, R.I.		on Commission, 52 Power	Street,
4.	IDENTIFICATION		-	
	United Congregational Church,	1832ff. (#7 on map).	



NATIONAL REGISTER OF HISTORIC PLACES PROPERTY PHOTOGRAPH FORM

-		
ATE		15 2000 0015 000
	Rhode	Island
ראטכ	ry	
	Newpor	ct
- 1	FOR NPS U	SE ONLY
ENT	TRY NUMBI	ER DATE

(Type all entries - attach to d	or enclose with photograph)	ENTRY NUMBER	DAT		
1. NAME					
common: Little Compton Histo	ric District	, ,	***************************************		
AND/OR HISTORIC:					
2. LOCATION	LOCATION				
Street and number: See Contin	Street and number: See Continuation Sheet # 1				
Little Compton	the second secon				
Rhode Island	CODE COUNTY: New	port	00		
3. PHOTO REFERENCE					
PHOTO CREDIT: Eric Hertfeld	PHOTO CREDIT: Eric Hertfelder				
DATE OF PHOTO: March, 1974					
NEGATIVE FILED AT: R.I. Historical Preservation Commission, 52 Power Street, Providence, R.I.					
IDENTIFICATION					
DESCRIBE VIEW, DIRECTION, ETC.					
Old Methodist Meeting Hous View of the exterior from					
s i l					



NATIONAL PARK SERVICE

NATIONAL REGISTER OF HISTORIC PLACES

PROPERTY PHOTOGRAPH FORM

STATE Rhode Island COUNTY Newport FOR NPS USE ONLY

COMMON: Little Compton Historic District AND/OR HISTORIC: 2. LOCATION STREET AND NUMBER: See Continuation Sheet # 1 CITY OR TOWN: Little Compton STATE: Rhode Island A4 Newport 3. PHOTO REFERENCE PHOTO CREDIT: Eric Hertfelder DATE OF PHOTO: March, 1974 Negative Filed AT: R. I. Historical Preserv ation Commission, 52 Power Str. Providence, R. I. 4. IDENTIFICATION DESCRIBE VIEW, DIRECTION, ETC.	
See Continuation Sheet # 1 CITY OR TOWN: Little Compton STATE: Rhode Island 3. PHOTO REFERENCE PHOTO CREDIT: Eric Hertfelder DATE OF PHOTO: March, 1974 Negative Filed AT: R.I. Historical Preserv ation Commission, 52 Power Str Providence, R.I. 4. IDENTIFICATION	
See Continuation Sheet # 1 CITY OR TOWN: Little Compton STATE: Rhode Island 2 CODE COUNTY: Rhode Island 44 Newport 3. PHOTO REFERENCE PHOTO CREDIT: Eric Hertfelder DATE OF PHOTO: March, 1974 NEGATIVE FILED AT: R.I. Historical Preserv ation Commission, 52 Power Str Providence, R.I. 4. IDENTIFICATION	
Little Compton STATE: Rhode Island CODE COUNTY: 44 Newport 3. PHOTO REFERENCE PHOTO CREDIT: Eric Hertfelder DATE OF PHOTO: March, 1974 NEGATIVE FILED AT: R.I. Historical Preserv ation Commission, 52 Power Str Providence, R.I. 4. IDENTIFICATION	
Rhode Island 3. PHOTO REFERENCE PHOTO CREDIT: Eric Hertfelder DATE OF PHOTO: March, 1974 NEGATIVE FILED AT: R.I. Historical Preserv ation Commission, 52 Power Str. Providence, R.I. 4. IDENTIFICATION	
PHOTO CREDIT: Eric Hertfelder DATE OF PHOTO: March, 1974 NEGATIVE FILED AT: R.I. Historical Preserv ation Commission, 52 Power Str Providence, R.I. 4. IDENTIFICATION	00
DATE OF PHOTO: March, 1974 NEGATIVE FILED AT: R.I. Historical Preserv ation Commission, 52 Power Str Providence, R.I. 4. IDENTIFICATION	
NEGATIVE FILED AT: R.I. Historical Preserv ation Commission, 52 Power Str Providence, R.I. 4. IDENTIFICATION	
4. IDENTIFICATION	
4. IDENTIFICATION	eet,
DESCRIBE VIEW, DIRECTION, ETC.	
Alfred Bodington House, c.1850 (#2 on map). View of the exterior from the southwest.	

REMOVED FOR LITTLE COMPTON SURVEY REPORT, 19 IX. 89. WMW

9	u		
	•	•	۰
1	7	,	,
4	-	-	•
	ò		
1	•		J
9			
ì	۲	-	•
1	L)
٠			١
•			•
	٥	ú	,
٠	۰	•	•
	+		
ł	۲		•
•	4	•)
•	2	Z	
٠	-		•
ı	4		į
1			
1	1	Ш	ı

NATIONAL REGISTER OF HISTORIC PLACES

PROPERTY PHOTOGRAPH FORM

(Type all entries - attach to or enclose with photograph)

STATE		
	Rhode I	sland
COUNT		
•	Newport	
F	OR NPS USE	ONLY
ENT	RY NUMBER	DATE

	COMMON: Little Compton Historic District						
	AND/OR HISTORIC:						
2.	LOCATION	OCATION					
	STREET AND NUMBER: See Continuat	Street and Number: See Continuation Sheet # 1					
	Little Compton						
	Rhode Island	CODE C	OUNTY: Newport		005		
3.	PHOTO REFERENCE				1 333		
	PHOTO CREDIT: Eric Hertfelde	r					
8	DATE OF PHOTO: March. 1974						
	NEGATIVE FILED AT: R.I. Historical Preservation Commission. 52 Power Street.						
	Providence. R.J	I •		IDENTIFICATION			
4.	Providence, R.J	· .		-			
4.	Providence, R.	[•		_			
4.	IDENTIFICATION DESCRIBE VIEW, DIRECTION, ETC.	I •					
4.	IDENTIFICATION DESCRIBE VIEW, DIRECTION, ETC. American Legion Post, 1850	(#25 on map).					
4.	IDENTIFICATION DESCRIBE VIEW, DIRECTION, ETC.	(#25 on map).		<u>.</u> (*)			



NATIONAL REGISTER OF HISTORIC PLACES

PROPERTY PHOTOGRAPH FORM

STATE		
	Rhode Is	land
COUNT	Y	
	Newport	
F	OR NPS USE O	NLY
ENT	RY NUMBER	DATE

	COMMON: Little Compton Historic I	district	
	AND/OR HISTORIC:		
2.	LOCATION	<u> </u>	
	See Continuation	Sheet # 1	
	Little Compton		
	STATE:	CODE COUNTY:	co
	Rhode Island	44 Newport	00
3.	PHOTO REFERENCE		
	PHOTO CREDIT: Eric Hertfelder		
27	DATE OF PHOTO: March, 1974		
	Providence, R.I.	reservation Commission, 52 Power	Street,
4.	IDENTIFICATION		
4.	IDENTIFICATION DESCRIBE VIEW, DIRECTION, ETC.		
4.			



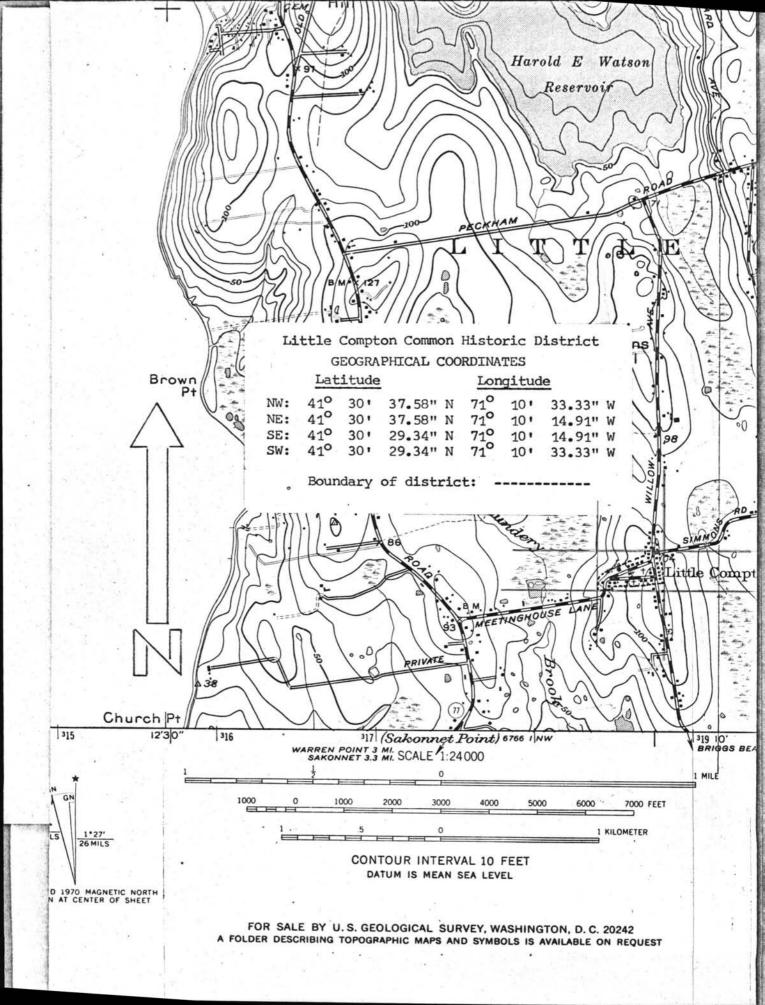
NATIONAL REGISTER OF HISTORIC PLACES

PROPERTY PHOTOGRAPH FORM

STATE	Rhode	Island
COUNT	Y	

Newport FOR NPS USE ONLY ENTRY NUMBER

	common: Little Compton Historic	District						
	AND/OR HISTORIC:							
2.	LOCATION							
	See Continuat	ion Sheet	# 1					
	Little Compton							
,	Rhode Island	44	COUNTY:	Newport		00		
3.	PHOTO REFERENCE							
1894 (19	PHOTO CREDIT: Eric Hertfelder							
	DATE OF PHOTO: March, 1974							
	NEGATIVE FILED AT: R.I. Historical Providence, R.I.		on Commiss	ion, 52 Pow	er Stree	t,		
4.	IDENTIFICATION							
	DESCRIBE VIEW, DIRECTION, ETC.				udna the			
	View from the United Congregation buildings facing on Schoolhouse	ational Chu	rcu Tookii	ig west, she	Town Hal	1		
	buildings facing on School hot	use Lane.	From right	to leit:	TOWII Hal	9		



Form No. 10-301 Rev. 7-72

UNITED STATES DEPARTMENT OF THE INTERIOR NATIONAL PARK SERVICE

NATIONAL REGISTER OF HISTORIC PLACES PROPERTY MAP FORM

(Type all entries - attach to or enclose with map)

Rhode Island	×'_ =
COUNTY	
Newport	
FOR NPS USE ON	LY
ENTRY NUMBER	DATE

	COMMON:	Little Compton Common Hi	storic Di	strict				
	AND/OR HI	STORIC: 0						
2.	LOCATION							
	STREET AN	see Continuati	on Sheet	#1				
	CITY OR TOWN: Little Compton							
	STATE:	Rhode Island	CODE 44	COUNTY: New	port	005		
3.	MAP REFE	RENCE	1	1				
	SOURCE:	U.S. Geological Survey						
	SCALE:	1:24,000						
	DATE:	1949; photorevised 1970)					
4,	REQUIREM	ENTS						
0		DUDED ON ALL MAPS sperty broundaries where required.			1.0			