					12 DAY 1234 12			DATE TO	CALL!	
3473	UNITED STATE	S DEPARTMENT TIONAL PARK SI	OF THE INTE	RIOR		hode#Jsl	and			
4	NATIONAL REC	SISTER OF H	ISTORIC P	LACES	COU	NTY.	EFF AND ST			7.
/		RY - NOMIN			·	rovidenc FOR N		H V		
		•				Y DATE	. J DJE OK	1		
····	(Type all entries	s - complete a	pplicable se	ctions)	200		`			
17.5	NAME Common:		-2 CF########							
	Limerock Village H	istoria Dia	·J·wi ab				f	,		
	AND/OR HISTORIC:	TSCOFFE DIS	- TTCE		4,					
					***		7	•		
2.	LOCATION			200			Service Control	99 J. M. S.	400	
	STREET AND NUMBER:									
	See Continuation S	neet #1	· 	CONG	RESSIONAL	DISTRICT:	· ·	 .		
	Lincoln		. ,		St. Ge			• •		
	STATE		COS			THGTH		l co	DE	
	Rhode Island	:	4.		vidence	<u> </u>	•	00	~	
3.	CLASSIFICATION									
	CATEGORY		OWNERSHIP		T	STATUS	i	CCESSIBL	#	
	(Check One)			* .		· ·		THE PUBI	LIC	
	District Building Site Structure	Public		Process .		Occupied		Yes: Restricted	**************************************	
	Site Structure	Both	. –	ring Consider		Unoccupied	LÆX	Unrestricte		
	Object	30.,,				Preservation in progre	work	No .	- 1	
-	PRESENT USE (Check One or N		<u> </u>			-	· ·			
,	Agricultural G	overnment	☐ Park	sidence		ransportation	c	omments		
,	Agricultural Ga		<u> </u>	sidence		ransportation	c	omments		
,	Agricultural Go	overnment dustrial litary	□ Park Ň Private Re	sidence		•	c	omments (**)		
4.8	Agricultural Go Commercial In Educational Mi Entertainment Mac	overnment dustrial litary	☐ Park Й Private Re ☐ Religious	sidence		•		jan.		-
4.	Agricultural Go Commercial In Educational Mi Entertainment Mu OWNER OF PROPERTY	overnment dustrial litary	☐ Park Й Private Re ☐ Religious	sidence		•	c	jan.		
4	Agricultural Ga Commercial In Educational Mi Entertainment Mu OWNER OF PROPERTY OWNER'S NAME: Fultiple	overnment dustrial litary	☐ Park Й Private Re ☐ Religious	sidence		•	c	jan.	Rhoc	
4.	Agricultural Go Commercial In Educational Mi Entertainment Mu OWNER OF PROPERTY	overnment dustrial litary	☐ Park Й Private Re ☐ Religious	sidence		•	c	jan.	Rhode	
4	Agricultural Ga Commercial In Educational Mi Entertainment Mu OWNER OF PROPERTY OWNER'S NAME: Multiple STREET AND NUMBER:	overnment dustrial litary	☐ Park Й Private Re ☐ Religious	·	. Otl	•	c		Rhode Is	
4	Agricultural Ga Commercial In Educational Mi Entertainment Mu OWNER OF PROPERTY OWNER'S NAME: Fultiple	overnment dustrial litary	☐ Park Й Private Re ☐ Religious	·		•	_ c	1 (1 (1 (1 (1 (1 (1 (1 (1 (1 (1 (1 (1 (1	Rhode Islar	
	Agricultural Ga Commercial In Educational Mi Entertainment Mu OWNER OF PROPERTY OWNER'S NAME: Multiple STREET AND NUMBER:	overnment dustrial litary useum	☐ Park Й Private Re ☐ Religious	·	. Otl	•	c		Rhode Tsland	
	Agricultural Ga Commercial In Educational Mi Entertainment Mu OWNER OF PROPERTY OWNER'S NAME: Multiple STREET AND NUMBER: CITY OR TOWN:	dustrial litary seum	☐ Park Й Private Re ☐ Religious	·	. Otl	•	c		Rhode Island P	
	Agricultural Ga Commercial In Educational Mi Entertainment Mu OWNER OF PROPERTY OWNER'S NAME: Multiple STREET AND NUMBER: CITY OR TOWN: LOCATION OF LEGAL DESC	Covernment dustrial litary useum RIPTION DEEDS, ETC:	Park Private Re Religious Scientific	·	. Otl	•	c		Rhode Island Pro	1002
	Agricultural Go Commercial In Educational Mi Entertainment Mu OWNER OF PROPERTY OWNER'S NAME: Multiple STREET AND NUMBER: LOCATION OF LEGAL DESC COURTHOUSE, REGISTRY OF C REGISTRY OF Deeds, STREET AND NUMBER:	RIPTION DEEDS. ETC:	Park Private Re Religious Scientific	·	. Otl	•			Rhode Island Provid	COUNTY
	Agricultural Ga Commercial In Educational Mi Entertainment Mu OWNER OF PROPERTY OWNER'S NAME: Multiple STREET AND NUMBER: CITY OR TOWN: LOCATION OF LEGAL DESC	RIPTION DEEDS. ETC:	Park Private Re Religious Scientific	ST	ATE:	•	c	CODE	Rhode Island Providen	COUNTY
	Agricultural Garage Commercial In Educational Mile Entertainment Multiple STREET AND NUMBER: CITY OR TOWN: COURTHOUSE, REGISTRY OF ERGISTRY OF Deeds, STREET AND NUMBER: 100 Old River Road CITY OR TOWN:	RIPTION DEEDS. ETC:	Park Private Re Religious Scientific	ST	. Otl	•	c		Rhode Island Providence	COUNTY:
	Agricultural Garage Commercial In Educational Mile Educational Mile Entertainment Multiple STREET AND NUMBER: CITY OR TOWN: LOCATION OF LEGAL DESC COURTHOUSE, REGISTRY OF Deeds, STREET AND NUMBER: 100 Old River Road	RIPTION DEEDS. ETC:	Park Private Re Religious Scientific	ST	ATE:	her (Specify)	c	CODE	Rhode Island Providence	COCKIT
5.	Agricultural Garage Commercial In Educational Mile Entertainment Multiple STREET AND NUMBER: CITY OR TOWN: COURTHOUSE, REGISTRY OF ERGISTRY OF Deeds, STREET AND NUMBER: 100 Old River Road CITY OR TOWN:	RIPTION DEEDS, ETC: Lincoln To	Park Private Re Religious Scientific	ST	ATE:	her (Specify)	c	CODE	Rhode Island Providence	COUNTY:
5.	Agricultural Garage Commercial In Educational In Mile Educational In Mile Entertainment Multiple STREET AND NUMBER: CITY OR TOWN: LOCATION OF LEGAL DESC COURTHOUSE, REGISTRY OF Deeds, STREET AND NUMBER: 100 Old River Road CITY OR TOWN: Lincoln REPRESENTATION IN EXIST TITLE OF SURVEY:	RIPTION DEEDS, ETC: Lincoln To	Pork Private Re Religious Scientific	ST	ATE:	her (Specify)	c	CODE	Rhode Island Providence	COUNTY
5.	Agricultural Garicultural Garic	RIPTION DEEDS, ETC: Lincoln To	Pork Private Re Religious Scientific	ST R	ATE:	her (Specify)		CODE	1 1	CRTY:
5	Agricultural Garicultural Garic	RIPTION DEEDS, ETC: Lincoln To	Pork Private Re Religious Scientific	ST R	ATE:	her (Specify)		CODE		CNTY: ENTRY
5	Agricultural Garicultural Garic	RIPTION DEEDS. ETC: Lincoln To	Pork Private Re Religious Scientific	ST R	ATE:	her (Specify)		CODE		CNTY: ENTRY
5	Agricultural Garage Commercial In Educational Mile Educational Mile Entertainment Multiple STREET AND NUMBER: CITY OR TOWN: LOCATION OF LEGAL DESC COURTHOUSE, REGISTRY OF ERGISTRY OF ERGISTRY OF TOWN: LOCATION OF LEGAL DESC COURTHOUSE, REGISTRY OF ERGISTRY OF ERGISTRY OF ERGISTRY OF ERGISTRY OF TOWN: LINCOLD REPRESENTATION IN EXIST TITLE OF SURVEY: Historic American DATE OF SURVEY: 1955 DEPOSITORY FOR SURVEY RE	RIPTION DEEDS. ETC: Lincoln To	Pork Private Re Religious Scientific	ST R	ATE:	her (Specify)		CODE		CNTY: ENT
5	Agricultural Gray Commercial Mine Educational Mine Educational Mine Entertainment Management Management Management Mine Entertainment Management Mine Management Mana	RIPTION DEEDS. ETC: Lincoln To ING SURVEYS Buildings S CORDS: S	Pork Private Re Religious Scientific	ST R	ATE:	her (Specify)		CODE		NTRY

ATTEST State Historic Preservation Officer. Keeper of The National Register APR-1 = 1974 2. 电影影响

Ş	
ш	
П	
_	
z	
S	
-	
æ	
=	
റ	
-1	
0	
Z	
Ş	

/DESCRIPTION %		
	☐ Excellent XX Good □ Fair	Check One) Ruins Unexposed
CONDITION	(Check One)	(Check One)
		Moved Original Site

DESCRIBE THE PRESENT AND ORIGINAL (II known) PHYSICAL APPEARANCE

The Limerock Historic District comprises twenty architecturally or historically significant buildings, three lime quarries, and the ruins of three lime kilns. Dating from the late seventeenth through the nine-teenth centuries, these structures reflect the history of Limerock during its prominence and form the center of this old village. The district begins on the east at the intersection of Simon Sayles Road with Great Road to include the Greek Revival house built by the Whipple family and distinguished by a fine Doric portico, wide corner pilasters, and heavy cornice.

The historic district follows Great Road northwesterly to the commercial center of the village where the later of two taverns, two stores, one bank building, and a Masonic Lodge still stand. The Mowry Tavern, built c.1800, was originally five bays wide with a central, pedimented doorway framed with fluted pilasters and fanlight. This building was doubled in size with the addition of five bays (the western one of which is a pilastered doorway) on the east, and later a porch with some scrollwork across the front. The earlier store, the present Great Road Studio, is a one-and-a-half-story, gable roofed, clapboarded structure while the late nineteenth-century store was located on the first floor of a twoand-a-half story eighteenth-century house. Between the two stores stands a small Greek Revival house, with Doric portico and doorway framed by transom and sidelights, built in 1823 for the President, Directors, and Company of the Smithfield Lime Rock Bank. The Mount Moriah Lodge No. 8, F. and A.M. is a two-story brick building which was originally a onestory school house. The Lodge enlarged the building for its own purposes in 1804 but permitted the school to continue on the first floor.

The historic district then extends northward on Anna Sayles Road to include the Nathaniel Mowry House, a c.1830 Greek Revival with heavy cornice and corner pilasters. Returning to Great Road, the district continues northwesterly with two more mid-nineteenth century houses and a Victorian barn with cupola built by Dean Nickerson after 1870. Where the Hinckley House of c.1834 now stands there were in the eighteenth century buildings erected for the manufacture of potash. The district follows Great Road as far north as Whalen Drive to include the Valentine Whitman House, a Rhode Island stone-ender built in 1694 on a four-room widened ground plan. Here the first town meeting of the newly-incorporated Town of Smithfield was held in March of 1730.

The western part of the historic district follows Wilbur Road south-westerly from the intersection of Great Road with Wilbur Road across the Old Louisquisset Pike including some distance on the Pike to the north and south, and finally up Jeremiah Smith Road. On the south side of Wilbur Road is the Limerock Baptist Church, a wooden building erected in 1886 with circular window and "Stick Style" detail in the front gable. Across from the church is the David Wilbur House, built in the third quarter of the eighteenth century on the site of a skirmish during King Philip's War. The main part of the house is two-and-a-half stories,

See continuation sheet 1

Rom 10-300a (July 1969)

UNITED STATES DEPARTMENT OF THE INTERIOR

NATIONAL REGISTER OF HISTORIC PLACES INVENTORY - NOMINATION FORM

(Continuation Sheet) -1

ENTRY NUMBER	DATE
→公本品をFOR NPS USE ONLY	10.14
Providence	
	Server Development
Rhode Island	

(Number all entries)

2. Location

The southern boundary of Limerock Village Historic District is defined by a straight line from the intersection of Simon Sayles Road and Great Road to the intersection of Louisquisset Pike (Rte. 146) and Old Louisquisset Pike. From this latter point the district continues north along Old Louisquisset Pike to a point 1400 feet beyond the intersection of Smith Road and Old Louisquisset Pike and west along Smith Road to a point 1000 feet from this same intersection. Between these points the district includes the land 500 feet to the west of Old Louisquisset Pike and on both sides of Smith Road, and the land 1000 feet to the east of Old Louisquisset Pike north of its intersection with Wilbur Road.

Continuing east along Wilbur Road to its intersection with Great Road the district includes the land to a distance of 250 feet north and west of Wilbur Road. The district continues along Great Road both west and east from its intersection with Wilbur Road, from Whalen Drive in the west to Simon Sayles Road in the east, and including the adjoining land to a distance of 250 feet to the north and east of Great Road. The district also includes the section of Anna Sayles Road from its intersection with Great Road to a point 800 feet north of this intersection, and including the adjoin ing land to the east for a distance of 250 feet from the road.

Description cont.

gable-roofed, and has a central, pedimented entrance with fluted pilasters and seven-light transom. Each window is capped by a splayed lintel. Attached on the east is a one-story ell with gambrel roof and Doric porch. To the west of the Wilbur House is the Wilbur Road Schoolhouse, a c.1850 wood and brick building with Greek Revival detail. Further along Wilbur Road to the west is the eighteenth-century Harris House, built by the family which controlled the lime business in this village. It has lost its original doorway, portico, and clapboarding but has retained its five-bay, two-and-a-half story, gabled form. Adjacent to the Harris House is a small Greek Revival house in poor condition, probably the one sold by the Harris family to Daniel Bartlett in 1835.

Directly opposite the Harris House is the present Conklin Limestone Company, which is quarrying the limestone in what has always been referred to as South Hill. The crusher of the Conklin Company, a complex of wooden, gable-roofed rectangular forms, is the largest structure in the district and the dominant element seen from Louisquisset Pike. West of the Harris House is the Middle Hill, now a water-filled quarry hole, and the remains of a shale lime kiln, modernized over the years with brick, cut stone, sheet iron, and fine brick. North of this kiln and quarry are the ruins of two lime houses, presumably used to store casks of burned lime. These houses appear to have been two and a half stories high, gabled, entered by at least two doors, and entirely of shale jointed by lime containing horse hair. There is evidence at one house that an earthen ramp existed

Horm: 10:300a) Liuly: 1969) UNITED STATES DEPARTMENT OF THE INTERIOR

NATIONAL REGISTER OF HISTORIC PLACES
INVENTORY - NOMINATION FORM

(Continuation	Sheet)	-2

ENTRY NUMBER	DATE
FOR NPS USE ON	LY ·
Providence	
The Rhode Islan	nd de de la company
STATE OF A	NATURE AND ADDRESS OF THE PARTY

Number all entries) 7. Description cont.

from ground level to a second story opening. The North Hill or Jointa Hole, now filled with water, is on the west side of the Old Louisquisset Pike across from the lime houses. The name "Jointa" was given to this limerock by early quarrymen to describe the presence of hornblende rock of a dark brownish green color; limestone in contact with hornblende rock is called Hard Jointer or Granular Dolomite. Just north of the Jointa Hole are the ruins of two old lime kilns. The earlier is a single-arched kiln cut into the edge of a steep embankment and faced with stone. The second kiln was originally rubble stone to which was added brick, granite, and sheet iron. It has two small, arched openings opposite each other and two larger, arched openings opposite each other on ground level. In these kilns the limestone was placed in alternate layers with wood and burned at high heat for one and a half to two days to produce quicklime. Openings at the bottom of the kiln were used to ignite the fire, admit air, and remove the burned lime. The Harriskilns were large and built to burn sufficient limestone to fill 500 casks. Parallel to the Old Louisquisset Pike north of these kilns are the foundations of five small buildings cut into the hill on the east and free standing on the west.

At the crossroads formed by the Old Louisquisset Pike, Wilbur Road, and Jeremiah Smith Road is the Jonathan Harris House, a two-and-a-half story, center chimney house built in 1742. Over each of the first story windows is a splayed lintel with keystone while the second story windows are capped by the dentilled main cornice. The keystone motif is then repeated on the arched openings of the carriage shed. A pedimented and dentilled portico supported by two fluted Doric columns frames the central entrance with transom. On the souteast corner of the crossroads is the Limerock Grange, built in 1807 as a tollhouse by the Turnpike Company and presently the headquarters of the Blackstone Valley Historical Society. The original 20' by 26', two-story building was enlarged with a kitchen in 1810 by the tollkeeper and then with additional space on the south and a plazza across the front by the Grange in the twentieth century. South on the Old Louisquisset Pike is the Simon Aldrich House of c.1800, a twoand-a-half story, central-chimney house with a pedimented and pilastered entrance and splayed window lintels. A well, carriage house, two barns, and various sheds remain adjacent to the house. The historic district then follows Jeremiah Smith Road as far west as the Jeremiah Smith Homestead, built c.1790 by a local gunsmith. This house also has a pedimented and pilastered entrance and splayed window lintels, but over the door there is a leaded arrow-pattern fanlight.

Inventory of Historic Structures Located Within the Limerock Village Historic District

- 1. Jesse Whipple House: Greek Revival, 1½ stories, clapboarded Doric portico
- 2. Nathaniel Mowry Tavern: Late 18thc, 19thc doubled in size with 5 bays on the east, 2 stories, shingled, west doorway has fanlight, broken pediment, fluted pilasters.

See continuation sheet 3

orei 10:300 (July 1969):

UNITED STATES DEPARTMENT OF THE INTERIOR NATIONAL PARK SERVICE

NATIONAL REGISTER OF HISTORIC PLACES

TATE (Rhode Island

一年一部一个阿特拉	可是自然下西	1. 15 · 10 · 10
MVENTODV		

COUNTY DESCRIPTION Providence

Title Car	Jacob.			A
c. 53 4	₹ FOR	Nb2	03E	ONLI

(Continuation Sheet) -3

(Number all entries) Description cont.

- Barn: 1 stories, shingled.
- Store: 11/2 stories, clapboarded.
- House of Smithfield Lime Rock Bank: 1823, Greek Revival, 12 stories, clapboarded, Doric portico.
- 6. Perkins General Store: 18thc, 2½ stories, clapboarded, store and post office in west.
- 7_ Mount Moriah Lodge No. 8, F. and A.M.: 1804 one-story schoolhouse enlarged for lodge, brick, 2 stories, circular emblem in each gable.
- 8. Nathaniel Mowry House: c.1830, Greek Revival, 12 stories, clapboarded.
- Dean Nickerson Barn: Late 19th c, 2 stories, clapboarded, cupola. 9.
- 10. Leonard S. Mowry House: 1846, Greek Revival, 12 stories, clapboarded, 20thc porch.
- Hinckley House: c.1834, Greek Revival, 12 stories, clapboarded, site of 18thc potash business.
- 12. Valentine Whitman House: 1694, Rhode Island stone-ender, 2 stories, shingled.
- David Wilbur House: between 1750-1775, 2½ stories, clapboarded, 1½ story ell on east with Doric porch, pedimented entrance, splayed window lintels.
- Limerock Baptist Church: 1886, clapboarded, "Stick Style" detail in front gable.
- Wilbur Road Schoolhouse: c.1850, Greek Revival, 12 stories, clapboarded, high brick foundation.
- Harris House: 18thc, 21/2 stories, shingled, originally had portico. 16.
- 17. Greek Revival House: 1% stories, clapboarded.
- Stephen Wright Kiln: cylinder on base with 4 arched openings, stone, brick, iron.
- 19. MiddleHill Quarry: water-filled lime quarry.
- 20. Conkline Limestone Company: site of Harris Lime Rock Company buildings.
- South Hill Quarry: presently being quarried by Conklin Limestone Company.
- Limerock Grange: built in 1807 as a tollhouse, 20thc additions on south end, 2 stories, shingled.
- Simon Aldrich House: c.1800, 22 stories, clapboarded, pedimented doorway, splayed window lintels, original outbuildings.
- Jonathan Harris House: 1742, 21/2 stories, clapboarded, pedimented Doric portico, splayed window lintels with keystone on first story.
- North Hill Quarry or "Jointa Hole": water-filled lime quarry named for hornblende rock in the limestone.
- 26. Lime Kiln: cylinder on base with 4 arched openings, made of rubble stone, brick, cut stone, sheet iron. The state of the state of The state of the
- Lime Kiln: earlier than #26, single-arched, cut into edge of embankment and faced with stone.
- Lime Houses: ruins of two 21/2 story stone buildings used for storing lime casks.
- 29. Jeremiah Smith House: c.1790, 21/2 stories, clapboarded, pedimented entrance with fanlight, splayed window lintels, ell on west

L		
·	•	3
-	2	_
-	-	•
	_	
C	_	3
-	_	_
		_
-		_
r	-	-
-		
(1
•	_	,
-		٠.
-	-	•
1	3	•
۰	•	•
٠		
	_	-
•		
٠	,	-
•	•	•
•	2	_
•	•	_
_		_
	_	_
٠		٠
1	1	1
		_
	,	
ι	:	J

Ş	IGNIFICANCE!		X 7 2 7	¥	W. O. Ca		ARK YES
1	PERIOD (Check One or More as Pre-Columbian) 15th Century	Appropriate) 16th Century 17th Century		18th Centur	And the second of	□ 20th Centur	
١	SPECIFIC DATE(S) (II Applicat	ole and Known)	•			· · ·	
	AREAS OF SIGNIFICANCE (Ch Aboriginal Prohistoric Historic Agriculture Architecture Art Commerce	eck One or More as Appropri	P R S S	Political Religion/Phi- losophy cience culpture ocial/Human- itarian	-	Urban Planning Other (Specity)	
	Communications Conservation	☐ Military ☐ Music		heater tansportation	_		

STATEMENT OF SIGNIFICANCE

Within one square mile there are in the village of Limerock good examples of New England vernacular architecture from the late seventeenth through nineteenth centuries. The Valentine Whitman House possesses the massive fireplaces, chamfered timber frame, and floor plan characteristic of late seventeenth-century building. The Jonathan Harris House (1742), the David Wilbur House (between 1750-1775), the Jeremiah Smith House (c.1790), and the Simon Aldrich House (c.1800) span over half a century in their dates of construction, but their form and classical detail are remarkably similar. All are two-and-a-half story, gabled, five-bay wide buildings, and each exhibits some combination of splayed lintels, pediment, and fluted pilasters. The Greek Revival Style reached Limerock in the 1820's and successfully influenced the design of several small houses in the village. The Doric portico with its fluted, tapered columns monumentalizes the one-and-a-half story bank building as do the heavy cornice, corner pilasters, and elongated windows on the Nathaniel Mowry House.

The village of Limerock is located along Great Road, laid out northward to Mendon in 1683. It is eight miles north of Providence and seven miles south of Woonsocket, thirty-seven miles from Worcester, and forty miles from Boston. Limerock naturally became a well-known place for travelers between Rhode Island and Massachusetts. The first Mowry tavern was licensed by Jeremiah Mowry in 1747 in the former Eleazer Whipple House. The second Mowry tavern was run by Nathaniel Mowry from 1817 to 1841 and later by his son-in-law, William A. Bradley. The stages which ran daily during this period between Providence and Worcester, and Providence and Woonsocket all stopped at the Mowry Tavern to change horses.

Major Nathaniel, as he was called due to his rank in the state militia, gave legal advice at his tavern, served as auctioneer when the occasion arose, and owned considerable real estate in the eastern part of Limerock. The first Mowry in the Limerock area owned a share of 2,000 acres "lying from Loquessit Northward" as early as 1666. His descendants remained influential in town affairs and local business into the mid-nineteenth century. There were among the charter members of the Masonic Lodge in 1804 three Mowrys, among the charter members of the Turnpike Company in 1807 one Mowry, and among the charter members

see continuation sheet

Form 10-300a (July 1969)

UNITED STATES DEPARTMENT OF THE INTERIOR

NATIONAL REGISTER OF HISTORIC PLACES INVENTORY - NOMINATION FORM

1	Сo	nt	inuati	on Sheet) =4	1

ij.	TO THE THE NUMBER SET STATE
۲,	大道温度なFOR NPS USE ONLY (学会)
1	Providence
	COUNTY FOR THE PARTY OF THE PAR
N.	Rhode Island
젊	STATE

(Number all entries) 8. Significance cont.

of the Smithfield Lime Rock Bank in 1828 four Mowrys. There are three buildings remaining in Limerock which are associated with the Mowry family: the Mowry Tavern, the Nathaniel Mowry House (c.1830), and the house of Leonard S. Mowry, nephew of Major Nathaniel, built in 1846; but the family owned at one time or another much of the land and most of the buildings in eastern Limerock.

In 1807 the newly formed Turnpike Company voted to erect a gate of tollat Limerock for the purpose of housing the tollkeeper and holding meetings of the company. The traffic to Massachusetts from Providence and the commercial activity due to the lime business must have been great enough to promise large revenues, for members of all of the leading families in Limerock invested in the company. The company did permit, however, the teams drawing lime rock on the pike and turning off onto Wilbur Road to pay only half of the lawful toll.

Limerock's greatest significance lies in its lime business, "probably the oldest continuous industry in America". It is believed that the first limestone quarried and burned in America was in 1662 at Manton, a village four miles west of Providence. Reverend Gregory Dexter, an associate of Roger Williams, owned land containing limerock southeast of the present village of Limerock. His son, Stephen, settled there in the 1670's and began burning lime at what became known as Dexter Ledge. It was the Harris family, though, which first settled and burned lime in the late seventeenth century in Limerock. The descendants of Thomas Harris controlled this industry until 1823 when the Harris Lime Rock Company was incorporated. The Dexter Lime Rock Company, incorporated in 1854, later merged with Harris to form what is today the Conklin Limestone Company.

The lime industry, and the village of Limerock, thrived for a period of roughly one hundred years between 1750 and 1850. David Harris (1714-1797) was responsible for transorming the part-time efforts of a few individuals in Limerock into the area's major industry. He inherited a sizable amount of land from his father, Richard Harris, and then added to it by purchasing land and lime interests from his brothers Preserved and Jonathan Harris. Although Jonathan maintained a farm in Limerock, he sold David all the limestone in and upon that land together with a lime kiln and permission to quarry, burn, and cart away the lime to market. In 1773 of the eight kilns in operation in the area, only one was owned by the Dexter family while David Harris owned two and his brother Preserved owned one. David Harris developed the lime business not only by controlling his family's interest but by enlisting the services and resources of his neighbors in Limerock. Local residents were paid for quarrying stone, burning lime, making hogsheads, and carting the lime to market. They also sold or leased the rights to the limestone on their land, interests in lime kilns, and the rights to cut timber in their wood lots, as the lime kilns consumed wood in large quantities. William Whipple and his

See continuation sheet 5

in 10 300 2

UNITED STATES DEPARTMENT OF THE INTERIOR

NATIONAL REGISTER OF HISTORIC PLACES INVENTORY - NOMINATION FORM

(Continuation Sheet) -5

Rhode Islan	duning
COUNTY Providence	a virtua
A PARTY OF PROPERTY OF THE PRO	HAST (M
→ 管体 電子FOR NPS USE ONL	
NOW ENTRY NUMBER	DATE

(Number all entries) 8. Significance cont.

nephew Jesse Whipple, who lived on Great Road in the eastern part of the Village, owned lime rock, part interest in a kiln, and a cooper's shop; but their product was undoubtedly sold to David Harris who delivered the Whipple lime along with his own to market. This arrangement permitted the farmers of Limerock to supplement their income and David Harris to develop a monopoly over the lime business in the years prior to the Revolution.

When David Harris died in 1797 Smithfield lime was being sold from Boston and Nantucket to the southern states and the West Indies, and at a good price because of its high quality. His sons Joseph (1752-1823) and Stephen (1753-1817) inherited three lime kilns: North Harris, Middle Harris, and South Harris, a number of lime houses, and much still-to-be quarried stone. Under their management the Harris "Lime-rock manufactories" sold 1700 to 1900 casks of lime each year up until the War of 1812 and continued a high volume business after the slump caused by the war.

In 1823 ten owners of lime rock joined to form the Harris Lime Rock Company under the leadership of Samuel B. and Daniel G. Harris, sons of Joseph Harris and Benjamin L. Harris, son of Stephen Harris. The company sold common, jointa, and first quality lime to local individuals, sloops, and Fort Adams. The Company's "Counting House" stood where the present Conklin Company is located and near the "Lime Cask Manufactory" owned by Daniel G. Harris. The company not only quarried limestone on its own property but leased the rights to quarry on other lands on a yearly basis. The need for wood to burn the kilns seems to have increased during these years, for the company constantly had to pay substantial sums for cutting rights.

With the completion of the Providence and Worcester Railroad in 1849, the village of Limerock ceased to be a busy waystation. Both the Harris Lime Rock Company and the Dexter Lime Rock Company continued to produce large quantities of superior quality lime, but as Portland cement became widely used in America in the late nineteenth century, the lime industry, which had been so much a part of life in this community for almost two centuries, slowly declined. Today lime is being quarried only in the South Hill by the Conklin Limestone Company, the merged Harris and Dexter Companies.




UNITED STATES DEPARTMENT OF THE INTERIOR NATIONAL PARK SERVICE

NATIONAL REGISTER OF HISTORIC PLACES PROPERTY PHOTOGRAPH FORM

(Type all entries - attach to or enclose with photograph)

TATE	
Rhode Isl	and
OUNTY	
Providenc	е
FOR NPS USE ON	LY
ENTRY NUMBER	DATE

common: Lime	rock Village Historic	District		14.
AND/OR HISTORIC:				
2. LOCATION				
STREET AND NUME	See Description	(#7)	, , , , , , , , , , , , , , , , , , ,	
CITY OR TOWN:	Lincoln			
STATE:	Rhode Island	CODE COL	Providence	007
3. PHOTO REFEREN	CE .			
PHOTO CREDIT:	Eric Hertfelder			
DATE OF PHOTO:	March 1974			
NEGATIVE FILED	AT: R. I. Historical Providence, R. I.		n Commission, 52 Power	street,
4. IDENTIFICATION				
Exterior v	omprise the original	building, e	the southeast. The na rected as a tollhouse Grange is presently 1	in 1807




UNITED STATES DEPARTMENT OF THE INTERIOR NATIONAL PARK SERVICE

NATIONAL REGISTER OF HISTORIC PLACES

PROPERTY PHOTOGRAPH FORM

the state which waste totally being beauty deposits.	The second second
TATE	
Rhode Isla	and
COUNTY	
Providence	9
FOR NPS USE ON	LY
ENTRY NUMBER	DATE

1. NAME						
COMMON:	Limerock Village Histori	ic Distric	+			
AND/OR HIS	AND/OR HISTORIC:					
2. LOCATION						
STREET AN	D NUMBER: See Description	(#7)				
CITY OR TO	Lincoln					
STATE:	Rhode Island	44	COUNTY: Providence	00		
3. PHOTO REP	ERENCE					
PHOTO CRE	DIT: Eric Hertfelder					
	ното: March 1974					
NEGATIVE	FILED AT: R. I. Historical Providence, R. I.		ion Commission, 52 Power	Street,		
4. IDENTIFICA	ATION					
	VIEW, DIRECTION, ETC.			,,,,,,,,,,,,,,,,,,,,,,,,,,,,,,,,,,,,,,,		
kiln i	-stone lime kiln updated s north of the Jointa Hol	e and adj	k, granite, and sheet ire acent to an earlier, sing ment and faced with stone	gle-arche		



INSTRUCTIONS

115

UNITED	STATES	DEPA	RTMEN	TOF	THE	INTERIOR
	NATI	ONAL	PARK	SERVI	CF	

NATIONAL REGISTER OF HISTORIC PLACES

PROPERTY PHOTOGRAPH FORM

(Type all entries - attach to or enclose with photograph)

STATE	
Rhode Island	
COUNTY	
Providence	
FOR NPS USE ON	ILY
ENTRY NUMBER	DATE

٦.	NAME				-
	соммом:	Limerock Village Hist	oric Distri	ct	
	AND/OR HI				
2.	LOCATION				
	STREET AN	ID NUMBER:			
		See Continuation She	et #1		
	CITY OR TO	OWN:			
		Lincoln			
	STATE:		CODE	COUNTY:	CODE
		Rhode Tsland	44	Providence	007
3.	PHOTO RE				
	PHOTO CRE	EDIT: Eric Hertfelder			
	DATE OF P	ното: Магсh, 1974			
	Provide	FILED AT: R.I. Historical ence. R.I.	Preservation	on Commission, 52 Pou	wer Street,
4.	IDENTIFIC				
	DESCRIBE	VIEW, DIRECTION, ETC.			***************************************
	Exteri	or view of the Conklin Hill Quarry is just so	Limestone (uth of this	Company from the west building.	t. The




UNITED STATES DEPARTMENT OF THE INTERIOR NATIONAL PARK SERVICE

NATIONAL REGISTER OF HISTORIC PLACES PROPERTY PHOTOGRAPH FORM

(Type all entries - attach to or enclose with photograph)

STATE			
	Rhode	Isla	ind
COUNT	Υ		
	Provid	dence	<u> </u>
F	OR NPS L	JSE ON	LY
ENT	RY NUMB	ER	DATE

	common: Limer	ock Village Historic	District		***************************************
_	AND/OR HISTORIC:				
2.	LOCATION				
	STREET AND NUMBE	see Description	J#A # 12		
	CITY OR TOWN:	Lincoln			
	STATE:	Rhode Island	CODE COUN	Providence	007
3.	PHOTO REFERENCE				1 007
	PHOTO CREDIT:	Cric Hertfelder			
	DATE OF PHOTO: N	March 1974			
	NEGATIVE FILED AT	R. I. Historical Providence, R. I.	Preservation	Commission, 52 Power	Street,
4.	IDENTIFICATION	7			
	Exterior vi	ew of Valentine Whi	tman House or of this 1694	n Great Road from the Rhode Island stone-e	south.



EINSTRUCTIONS

UNITED STATES DEPARTMENT OF THE INTERIOR NATIONAL PARK SERVICE

NATIONAL REGISTER OF HISTORIC PLACES

PROPERTY PHOTOGRAPH FORM

(Type all entries - attach to or enclose with photograph)


Rhode Island

county
Providence
FOR NPS USE ONLY

DATE

ENTRY NUMBER

	,	1
1,	NAME	1
	COMMON: Limerock Village Historic District	
	AND/OR HISTORIC:	
2.	LOCATION	
	STREET AND NUMBER:	
	See Description (#7)	
	CITY OR TOWN: Lincoln	
	Rhode Island CODE COUNTY: Rhode Island 44 Providence	CODE
3	PHOTO REFERENCE	007
٥.		
	DATE OF PHOTO: March, 1974	
	Providence, R. I. Historical Preservation Commission, 52 Power Street	et,
4.	IDENTIFICATION	
	Exterior view of the Jonathan Harris House (1742) from the southeast. This house is located across the Old Louisquisset Pike from the Middl Hill lime quarry and was built by a brother of David Harris, the man responsible for developing the lime industry in the second half of the eighteenth century.	.e



UNITED STATES DEPARTMENT OF THE INTERIOR NATIONAL PARK SERVICE


NATIONAL REGISTER OF HISTORIC PLACES

PROPERTY PHOTOGRAPH FORM

(Type all entries - attach to or enclose with photograph)

Rhode Island
county
Providence
FOR NPS USE ONLY
ENTRY NUMBER DATE

COMMON: Lime	erock Village Historic	District	-	
AND/OR HISTORIC		DISCILCE		
2. LOCATION				
STREET AND NUM	BER: See Description	(#7)		
CITY OR TOWN:	Lincoln			
STATE:	Rhode Island	CODE 44	COUNTY: Providence	007
3. PHOTO REFEREN	ICE			1 001
PHOTO CREDIT:	Eric Hertfelder			
DATE OF PHOTO:			5	
NEGATIVE FILED	AT: R. I. Historical Providence, R. I.	Preservat	ion Commission, 52 Pow	er Street,
4. IDENTIFICATION				
North sid	d the Greek Revival h	ouse buil	Mowry Tavern, showing t by the Smithfield Li neral stores, and an o	me Rock



UNITED STATES DEPARTMENT OF THE INTERIOR NATIONAL PARK SERVICE

NATIONAL REGISTER OF HISTORIC PLACES

PROPERTY PHOTOGRAPH FORM

STATE			
	Rhode	Isl	.and
COUNTY			
	Provid	lenc	e
FC	R NPS US	E ON	LY
ENTR	Y NUMBE	R	DATE

S	(Type all entries - attach to or enclose with photograph)	Y NUMBER	DATE
Z	1. NAME		
0	COMMON: Limerock Village Historic District		
-	AND/OR HISTORIC:	* ****	
<u> </u>	2. LOCATION		
CO	Street and number: See Description (#7)		
2	CITY OR TOWN: Lincoln		
-	STATE: CODE COUNTY:		CODE
S	Rhode Island 44 Providence		007
Z	3. PHOTO REFERENCE		337
-	PHOTO CREDIT: Eric Hertfelder		
	DATE OF PHOTO: March 1974		
Ш	Negative Filed at: R. I. Historical Preservation Commission, 52 P Providence, R. I.	ower Stre	et,
	4. IDENTIFICATION		
	View looking northwest on Great Road showing winding qualit road and the Nickerson Victorian barn.	y of the	



UNITED STATES DEPARTMENT OF THE INTERIOR NATIONAL PARK SERVICE

NATIONAL REGISTER OF HISTORIC PLACES

PROPERTY PHOTOGRAPH FORM

village.

Rhode	Isla	ind
OUNTY		
Provi	dence	2
FOR NPS	USE ON	LY
ENTRY NUME	BER	DATE

STATE

(Type all entries - attach t	o or enclose with photograph)	ENTRINOMBER	DAI
1. NAME			
COMMON: Limerock Village H	istoric District		
AND/OR HISTORIC:		1.4	
2. LOCATION			
STREET AND NUMBER: See Descri	ption (#7)		
CITY OR TOWN: Lincoln		,	
Rhode Island	code county: 44 Prov	ridence	00
3. PHOTO REFERENCE			
рното скеріт: Eric Hertfeld	er		
рате об рното: March 1974			
NEGATIVE FILED AT: R. I. Hist Providence	orical Preservation Commiss, R. I.	ion, 52 Power Str	eet,
4. IDENTIFICATION			
DESCRIBE VIEW, DIRECTION, ETC.		ACCOUNT OF THE PARTY OF THE PAR	
Exterior view of Nathan	iel Mowry Tavern from the n	ortheast. The we	ster
five bays of the tavern	(with the center doorway)	comprise the original	inal
building. In the backg	cound can be seen the open	valley south of the	he



UNITED STATES DEPARTMENT OF THE INTERIOR NATIONAL PARK SERVICE

NATIONAL REGISTER OF HISTORIC PLACES

PROPERTY PHOTOGRAPH FORM

Z

ш

(Type all entries - attach to or enclose with photograph)

STATE			
	Rhode	Isla	and
COUNT	Y		
	Provid	dence	2
F	OR NPS L	SE ON	LY
ENT	RY NUMB	ER	DATE

1. NAME				
соммон: Limer	ock Village Historic	Distric		
AND/OR HISTORIC:				
2. LOCATION				
STREET AND NUMB	See Description	(#7)		
CITY OR TOWN:	Lincoln			
STATE:	Rhode Island	CODE 44	Providence	007
3. PHOTO REFERENC	E			
PHOTO CREDIT:	Eric Hertfelder			
DATE OF PHOTO:	March 1974			
NEGATIVE FILED A	r: R. I. Historical Providence, R. I.	Preserva	tion Commission, 52 Power	Street,,
4. IDENTIFICATION				
Louisquisse was commonl	he east of the North t Pike. This is pro y referred to as the	bably the	ow filled with water, on e oldest quarry in Limero Hole. North of this quar it are the ruins of two	ck and ry are



UNITED STATES DEPARTMENT OF THE INTERIOR NATIONAL PARK SERVICE

NATIONAL REGISTER OF HISTORIC PLACES PROPERTY PHOTOGRAPH FORM

(Type all entries - attach to or enclose with photograph)

STATE		
	Rhode	Island
COUNT	Υ	
	Provid	dence
F	OR NPS L	SE ONLY

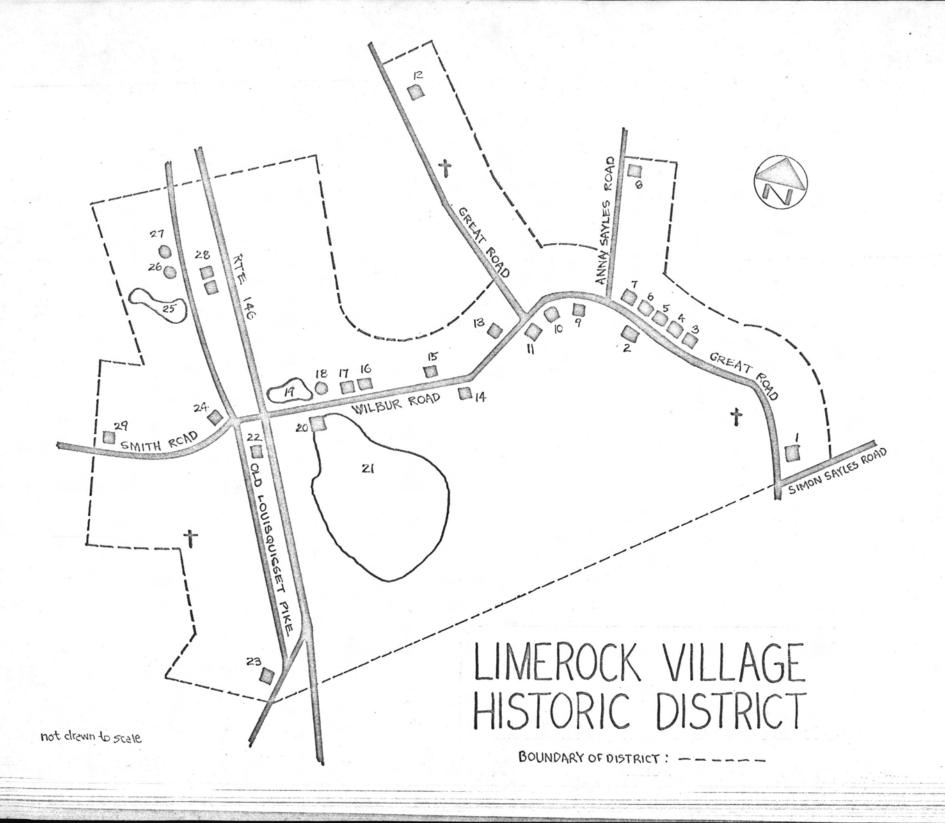
DATE

ENTRY NUMBER

1,	NAME				
	соммом: Lime	rock Village Historic	District		
	AND/OR HISTORIC:				
2.	LOCATION			_	
	STREET AND NUME	See Description	(#7)		
	CITY OR TOWN:	Lincoln			1
	STATE:	Rhode Island	CODE COL	Providence	007
3.	PHOTO REFEREN	CE ,			1
	PHOTO CREDIT:	Eric Hertfelder			
	DATE OF PHOTO:	March 1974			
	NEGATIVE FILED	Providence, R. I.		n Commission, 52 Power	Street,
4.	IDENTIFICATION				

DESCRIBE VIEW, DIRECTION, ETC.

View from the south of the quarry presently being dug by the Conklin Limestone Company. This area was known as South Hill during the many years it was owned and quarried by the Harris family. In the background can be seen the buildings of Limerock along Great and Wilbur Roads.



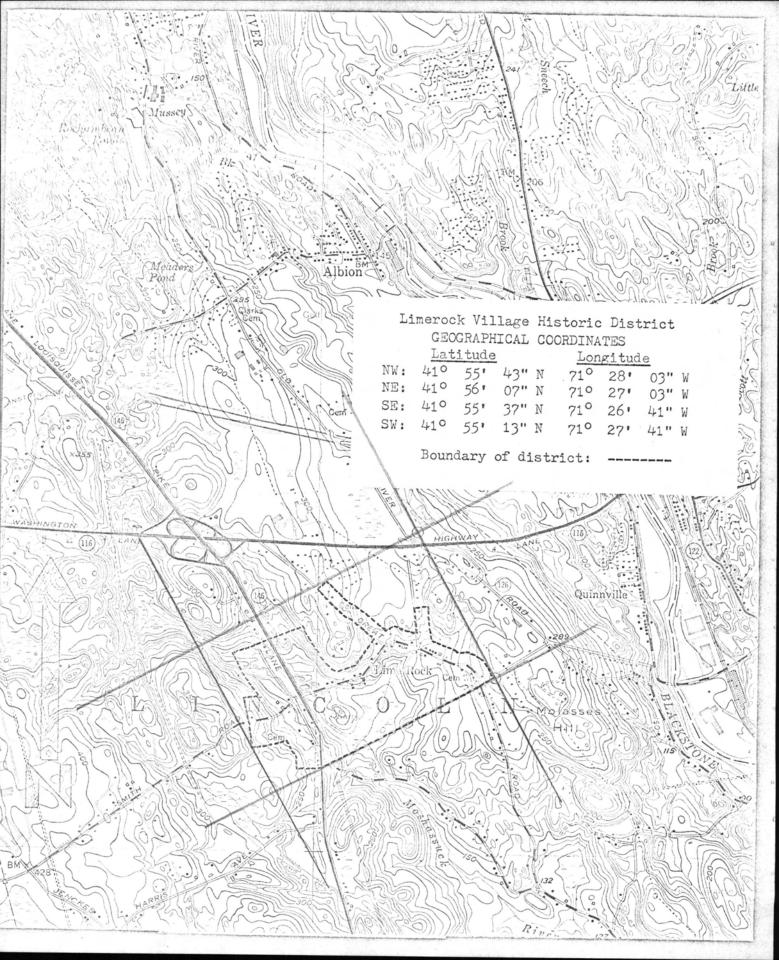
Form No. 10-301 Rev. 7-72

UNITED STATES DEPARTMENT OF THE INTERIOR NATIONAL PARK SERVICE

NATIONAL REGISTER OF HISTORIC PLACES PROPERTY MAP FORM

Rhode Island	
COUNTY	
Providence	
FOR NPS USE ONL	Y
ENTRY NUMBER	DATE

,	(Type all entries - attach to or end	close with	map)	ENTRY NUMBER	DATE
1. N	AME		.,		
	соммом: Limerock Village Historic D	istrict			
[AND/OR HISTORIC:				
2. L	OCATION				
	STREET AND NUMBER:				
	See Continuation Sheet #1				
-	CITY OR TOWN:				
L	Lincoln				
s	TATE:				
-	Rhode Island	CODE	Providence		CODE
3. M	AP REFERENCE	7.1	LIOATGEIG	.e	007
	OURCE:				
	J. Sullivan				
S	Not to Scale				
D	ATE: April 1. 1974				
D	NOT TO PCSTE				
4, RE	ATE: April 1, 1974 QUIREMENTS				
4, RE	ATE: April 1, 1974 QUIREMENTS O BE INCLUDED ON ALL MAPS				
4, RE	ATE: April 1, 1974 QUIREMENTS				



Form 10-301 (Dec. 1968)

2. North arrow.

3. Latitude and longitude reference.

UNITED STATES DEPARTMENT OF THE INTERIOR NATIONAL PARK SERVICE

Rhode Island

NATIONAL REGISTER OF HISTORIC PLACES

PROPERTY MAP FORM

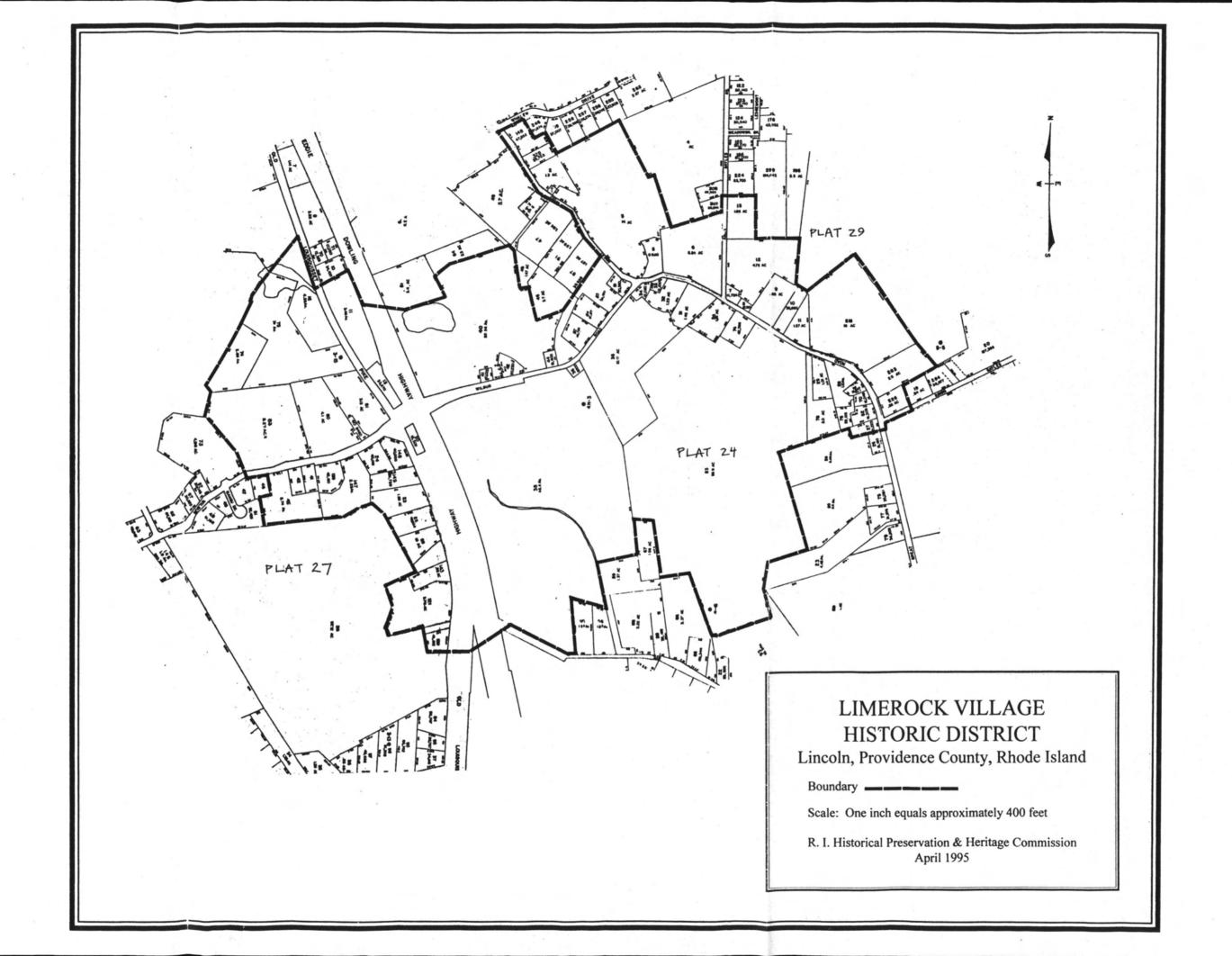
Providence

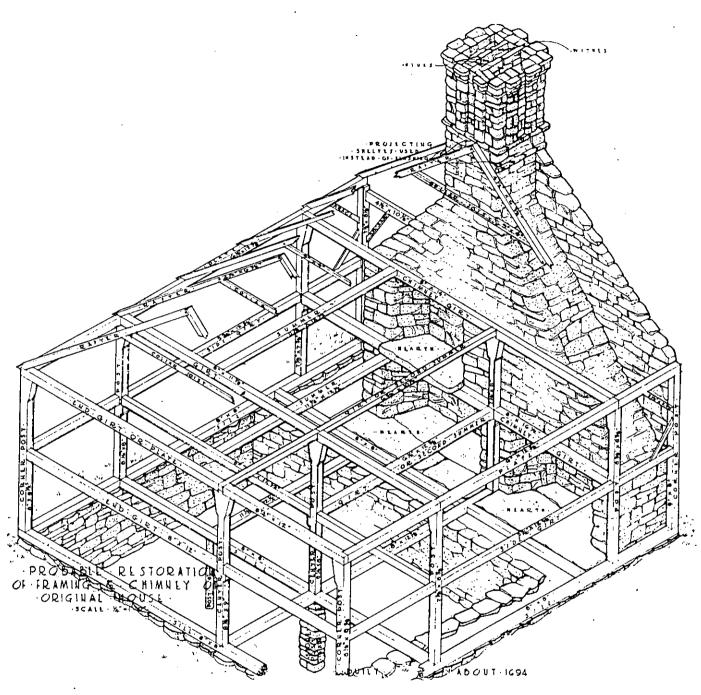
FOR NPS USE ONLY

(Type all entries - attach to or enclose with map)

ENTRY NUMBER DATE

	COMMON: Limero	ock Village Historic Di	is tric	ct		
	AND/OR HISTORIC:					
2. 1	LOCATION					
	STREET AND NUMBE	see Continuation Sh	neet #1	-		
	CITY OR TOWN:	Lincoln				
	STATE: Rhod	e Island	CODE	COUNTY:	Providence	007
3. 1	MAP REFERENCE			1		-
	SOURCE: U.	S. Geological Survey				
	SCALE: 1:	24,000				
	DATE: 19	49; photorevised 1970	\			





Drawing 14.

Valentine Whitman House, Limerock, 1694, drawing of the frame.