Form 10-300 (Rev. 6-72) UNITED STATES DEPARTMENT OF THE INTERIOR NATIONAL PARK SERVICE

#### NATIONAL REGISTER OF HISTORIC PLACES INVENTORY - NOMINATION FORM

STATE:	
Rhode	Island
COUNTY:	
Provid	lence
FOI	R NPS USE ONLY
NTRY DATE	

	complete applicable	le section	ns)		<del></del>	1
I. NAME						1
COMMON:						1
Great Road Histor	ic District		•	,	,	١.
AND/OR HISTORIC:				•		1
"Quinsnickett"	•	•	·			1
2. LOCATION						İ
STREET AND NUMBER:						1
Great Road	•					
CITY OR TOWN:			CONGRESSION			1
Lincoln			#1: Hon.	Fernand J. S	t. Germain	
STATE .	··· · · · · · · · · · · · · · · · · ·	CODE	COUNTY:		CODE	1
Rhode Island	•	44	Provide:	nce	007	1
3. CLASSIFICATION		19.00.31.65				•
CATEGORY					ACCESSIBLE	1
(Check One)	OWNER	K2H1P		STATUS	TO THE PUBLIC	
District Building	Public Public	c Acquisiti	ion:	T Occupied	Yes:	1
Site Structure		☐ In Proc		Unoccupied	Restricted	
Object C	,	 ☐ Being	Considered	Preservation work	🕱 Unrestricted	1
			,	in progress	□ No	
		<u> </u>	· · · · · · · · · · · · · · · · · · ·			1
PRESENT USE (Check One or Mor		· · · · · · · · · · · · · · · · · · ·				1
☐ Gove			<del>-</del>	Transportation	Comments	
Commercial Indus		ate Reside	nce 🔲	Other (Specify)		
Educational Milit	_	•		· · · · · · · · · · · · · · · · · · ·		ļ
Entertainment X Muse	rum '_ Scien	ntific '	<del></del>	<del></del>		
OWNER OF PROPERTY						1
OWNER'S NAME:	1					?
Multiple				:	1	<u> </u>
+			•	· · · · · · · · · · · · · · · · · · ·		<u>S</u> T≽1
STREET AND NUMBER:					_	STATE:
STREET AND NUMBER:	;			· · · · · · · · · · · · · · · · · · ·	-	STATE.
+			STATE:		CODE	STATE
STREET AND NUMBER:			STATE:		CODE	STATE.
STREET AND NUMBER:  CITY OR TOWN:  5. UOGATION OF LEGAL DESCRI			STATE:		CODF	STATE
STREET AND NUMBER:  CITY OR TOWN:  SECONTION OF LEGAL DESCRI	EDS, ETC: /	**************************************	STATE:		ÇODF	STATE: CO
STREET AND NUMBER:  CITY OR TOWN:  5. LOCATION OF LEGAL DESCRI COURTHOUSE, REGISTRY OF DE Lincoln Town Clerk	EDS, ETC: /		STATE:		CODF	STATE
STREET AND NUMBER:  CITY OR TOWN:  SWUGGATION OF LEGAL DESCRITE COURTHOUSE, REGISTRY OF DE Lincoln Town Clerk  STREET AND NUMBER:	EDS, ETC:	3	STATE:		CODF	STATE: COUNTY:
STREET AND NUMBER:  CITY OR TOWN:  SECONDATION OF LEGAL DESCRICULATION OF LEGAL DESCRICULATION OF DE Lincoln Town Clerk  STREET AND NUMBER:  100 Old River Road	EDS, ETC:	•				STATE: COUNTY:
CITY OR TOWN:  5. UOCATION OF LEGAL DESCRI COURTHOUSE, REGISTRY OF DE Lincoln Town Clerk  STREET AND NUMBER: 100 Old River Road  CITY OR TOWN:	EDS, ETC:	•	STATE		CODE	STATE: COUNTY:
STREET AND NUMBER:  CITY OR TOWN:  SECONDATION OF LEGAL DESCRICULATION OF LEGAL DESCRICULATION OF DE Lincoln Town Clerk  STREET AND NUMBER:  100 Old River Road	EDS, ETC:	•	STATE	de Island		STATE COUNTY:
STREET AND NUMBER:  CITY OR TOWN:  5. LOCATION OF LEGAL DESCRI  COURTHOUSE REGISTRY OF DE  Lincoln Town Clerk  STREET AND NUMBER:  100 Old River Road  CITY OR TOWN:  Lincoln	EDS, ETC:	•	STATE	de Island	CODE	STATE COUNTY:
STREET AND NUMBER:  CITY OR TOWN:  SWLOGATION OF LEGAL DESCRITED TOWN CLERK  COURTHOUSE REGISTRY OF DE Lincoln Town Clerk  STREET AND NUMBER: 100 Old River Road  CITY OR TOWN:  Lincoln  REPRESENTATION IN EXISTIN	EDS, ETC:	•	STATE	de Island	CODE	STATE: COUNTY:
STREET AND NUMBER:  CITY OR TOWN:  5. LOCATION OF LEGAL DESCRITURED FOR TOWN Clerk  STREET AND NUMBER:  100 Old River Road  CITY OR TOWN:  Lincoln  S. REPRESENTATION IN EXISTIN	EDS, ETC:	•	STATE	de Island	CODE	STATE: COUNTY: EN1
CITY OR TOWN:  S. LOCATION OF LEGAL DESCRICE COURTHOUSE REGISTRY OF DE Lincoln Town Clerk  STREET AND NUMBER:  100 Old River Road  CITY OR TOWN:  Lincoln  S. REPRESENTATION IN EXISTING TITLE OF SURVEY:  See continuation is	EDS. ETC: /	<b>3</b> .	STATE		CODE 44	STATE: COUNTY: ENTRY
CITY OR TOWN:  S. LOCATION OF LEGAL DESCRICE COURTHOUSE REGISTRY OF DE Lincoln Town Clerk  STREET AND NUMBER:  100 Old River Road  CITY OR TOWN:  Lincoln  CITY OR TOWN:  TITLE OF SURVEY:  See COntinuation is DATE OF SURVEY:	sheet	•	STATE Rhoe		CODE 44	STATE COUNTY: ENTRY NL
CITY OR TOWN:  S. LOCATION OF LEGAL DESCRICE COURTHOUSE REGISTRY OF DE Lincoln Town Clerk  STREET AND NUMBER:  100 Old River Road  CITY OR TOWN:  Lincoln  S. REPRESENTATION IN EXISTING TITLE OF SURVEY:  See continuation is	sheet	<b>3</b> .	STATE		CODE 44	STATE COUNTY: ENTRY NUMB
CITY OR TOWN:  CUCATION OF LEGAL DESCRI COURTHOUSE, REGISTRY OF DE Lincoln Town Clerk  STREET AND NUMBER: 100 Old River Road  CITY OR TOWN:  Lincoln  SERPRESENTATION IN EXISTIN  TITLE OF SURVEY: See Continuation of Date of Survey: DEPOSITORY FOR SURVEY RECO	sheet	<b>3</b> .	STATE Rhoe		CODE 44	STATE: COUNTY: ENTRY NUMBER
CITY OR TOWN:  CUCATION OF LEGAL DESCRICULATION OF LEGAL DESCRICULATION OF LEGAL DESCRICULATION TOWN Clerk  STREET AND NUMBER:  100 Old River Road  CITY OR TOWN:  Lincoln  REPRESENTATION IN EXISTIN  TITLE OF SURVEY:  See COntinuation is  DATE OF SURVEY:  DEPOSITORY FOR SURVEY RECO	sheet	<b>3</b> .	STATE Rhoe		CODE 44	STATE: COUNTY: ENTRY NUMBER
CITY OR TOWN:  CUCATION OF LEGAL DESCRICULATION OF LEGAL DESCRICULATION OF LEGAL DESCRICULATION TOWN Clerk  STREET AND NUMBER:  100 Old River Road  CITY OR TOWN:  Lincoln  PREPRESENTATION IN EXISTIN TITLE OF SURVEY:  See Continuation of Date of Survey:  Depository for survey reconstruction of Survey r	Sheet	Federal	STATE Rhos		CODE 44	STATE: COUNTY: ENTRY NUMBER
CITY OR TOWN:  CUCATION OF LEGAL DESCRICULATION OF LEGAL DESCRICULATION OF LEGAL DESCRICULATION TOWN Clerk  STREET AND NUMBER:  100 Old River Road  CITY OR TOWN:  Lincoln  REPRESENTATION IN EXISTIN  TITLE OF SURVEY:  See COntinuation is  DATE OF SURVEY:  DEPOSITORY FOR SURVEY RECO	sheet	Federal	STATE Rhoe		CODE 44	STATE COUNTY: ENTRY NUMBER DAT

U	1
П	П
П	Π
-	-
Z	2
Ų	7
-	1
_	
Z	
C	=
c	
•	)
_	1
_	
C	)
z	
•	•

				(Check One)		
CONDITION	★ Excellent	☐ Good	☐ Fair	Deteriorated	Ruins	Unexposed
		(Check Or	10)	;	(Che	ock One)
	X Alter	ed	Unaltered		Moved	🔼 Original Site

DESCRIBE THE PRESENT AND ORIGINAL (If known) PHYSICAL APPEARANCE

The section of the Great Road between the villages of Saylesville to the southeast and Limerock to the northwest is a narrow, two-lane road which follows the course of the Mosshassuck Twisting through the valley, between dams, ponds, and mill runs of an early textile industry, the Great Road to Mendon is bordered by broad, hilly fields, farmed for more than 300 years, and by dense woodland. The Great Road Historic District is approximately 0.6 miles long. To the south it is bounded by the Lincoln Woods State Reservation, east to the rear of the lots on Preserved Arnold Road, north to the Great Road, east to the eastern edge of the Eleazer Arnold House property, north along the property line to the top of the ridge of hills, northwest along this ridge behind the Great Road properties, continuing across the northwest branch of the Great Road to include the Butterfly Pond, then southeast along the edge of the pond, across Breakneck Hill Road to the edge of the Lincoln Woods.

Architecturally the Great Road Historic District is a fabric of structures from the seventeenth through the early nineteenth centuries, tightly woven and little interrupted by more modern construction. Built in 1687, the "splendid mansion of Eleazer Arnold" stands as a landmark as one approaches the district from the east. Built by the progenitor of the Arnold family which settled widely in the area, this National Historic Landmark has been reconstructed in a twentieth century image of what domestic architecture of the seventeenth century might have been. Although much of the present detail dates from this reconstruction, and although the front peaked gable is now missing, this two-story house retains its fine pilastered stone chimney and its exposed stone end, typical of seventeenth century houses in Rhode Island.

Two-fifths of a mile west of the Eleazer Arnold House, the Israel Arnold House at 600 Great Road is remarkably well-preserved and restored. The house is a two-story, gable roofed, clapboard structure of the five-room, central chimney type. The partially exposed brick chimney on the south end of the gambrel roofed ell has courses of burned headers (laid in common bond), a feature rarely found in Rhode Island. Both the kitchen of the main portion of the house and the first-floor room of the ell retain extremely large brick fireplaces, each with a bee-hive oven. Although construction of the ell has formerly been thought to have pre-dated that of the main portion, the framing exposed during recent restoration has revealed that the entire structure must have been built as a whole, probably before 1740. The house is listed on the National Register of Historic Places.

From its wooded, hilltop site, the Israel Arnold House over-looks the Moffett Mill complex. Built in 1812, the mill served as a machine shop, and later as a shoe-lace and braid factory. It is a narrow, two-story, gable-roofed structure of weathered clapboards and horizontal sheathing. Built close to the road, it stands beside its still intact dam and pond. Although many of its windows are boarded up, the mill remains in original condition. Of the several small cottages clustering around the mill,

(continued)

Form 10-300a (July 1969)

#### UNITED STATES DEPARTMENT OF THE INTERIOR NATIONAL PARK SERVICE

## NATIONAL REGISTER OF HISTORIC PLACES INVENTORY - NOMINATION FORM

TATE	
Rhode Island	•
OUNTY	
Providence	
FOR NPS USE ONL	Υ
ENTRY NUMBER	DATE
	1

(Continuation Sheet) -1

(Number all entries)

6. Structures Listed in Existing Surveys:

National Register of Historic Places

Eleazer Arnold House, 1687 (National Historic Landmark)

Israel Arnold House, c.1740

"Hearthside" (Stephen H. Smith House). 1810

Historic American Building Survey

"Hearthside," HABS RI-47

Eleazer Arnold House, HABS RI-87

Israel Arnold House, HABS RI-91

Croade Tavern, HABS RI-88

Moffett Mill, HABS RI-90

7. Description (continued)

one just east at 571 Great Road is from the settlement's earliest years. Thought to have been an Arnold House, this small, two-story, clapboarded building with its simple Federal detail remains well preserved. Together with an old barn and a modest Italianate house built by the mill owner on the hill above in 1862, these structures are an intact, early industrial settlement.

West of the Moffett Mill stand the house and mill of Stephen H. Smith. Although from the same period as the Moffett Mill, this group is of quite a different character. With \$50,000 winnings from the Louisianna Lottery, Smith built his elegant country seat, "Hearthside," in 1810. With its unusual ogee gable ends and colossal portico, this two-and-one-half story stone house is one of the most elegant country houses of the period in Rhode Island and has been listed on the National Register. It is built well back from the road, surrounded by fields still farmed. In 1811 Smith erected his textile printing factory, the "Butterfly Mill," on the riverbank across the Great Road from "Hearthside." Built of the same cut stone as the mansion, it received its name from a formation of stones in an exterior wall which resembled a large butterfly. Once a long, two-story structure, it has been lowered and much altered into a one-story residence. However, with the adjacent dam, pond, and fragments of the old mill race, some of the original character of this complex remains.

Several additional eighteenth century houses, a fine Italianate house of the 1870's, and a few scattered, modest houses of the nineteenth and twentieth centuries complete the district. Form 10-300c (July 1969)

(Number all entries)

## UNITED STATES DEPARTMENT OF THE INTERIOR NATIONAL PARK SERVICE

# NATIONAL REGISTER OF HISTORIC PLACES INVENTORY - NOMINATION FORM

TATE	
Rhode Island	
OUNTY	
Providence	
FOR NPS USE ONL	Υ
ENTRY NUMBER	DATE

(Continuation Sheet)

. · ·				STRUCTU	RES
	1.	<del></del>	Great	Road,	"Butterfly Mill," 1811, 1 story, cut-stone, altered into private residence.
• •	2.		Great	Road,	"Hearthside" (Stephen H. Smith House), 1810, Federal, 2½ story, cut-stone, original condition, National Register, HABS.
	3.	660	Great	Road,	Moshassuck Mill, early 19th century, 2 story, shingle, much altered.
•	`4•	∙600	Great	Road,	"Israel Arnold House," c.1740, 2 story, clapboard, gambrel ell with brick end chimney restored, National Register, HABS.
	5.	575	Great	Road,	"Moffett House, ! 1862, Italianate, 2 story, clapboard, original condition.
	6.		Great	Road,	"Moffett Mill," c.1812, 2 story, natural finished clapboards, original condition, HABS.
	7.	571	Great	Road,	"Arnold-Lincoln House," early 19th century, Federal, 2 story, clapboard, original condition.
	8.	563	Great	Road,	"J. Smith House," Greek Revival, 1½ story, clapboard, original condition.
	9.	<b>5</b> 28	Great	Road,	"J. Conley House," late 18th century, 2-story, clapboard, original condition, "half-a-house."
	10.	500	) Great	Road,	"A.E. Arnold House," 18th century, 11 story, clapboard, gambrel-roofed saltbox, altered.
	11.	503	Great	Road,	"A.E. Sherman House," c.1870, Italianate, 2½ story, clapboard.
•.	12.		Great	Road,	"Old Croade Tavern," c.1700, 1½ story, clapboard, gambrel-roof, framed-in overhang, moved from Pawtucket (R.I.) to rear of Eleazer Arnold House, HABS.
ŕ	13.	·	_ Great	Road,	"Eleazer Arnold House," 1687, 2 story, clapboard, "stone-ender" with massive pilastered chimney, restored, museum, National Historic Landmark, HABS.

Form 10-300a (July 1969)

### UNITED STATES DEPARTMENT OF THE INTERIOR NATIONAL PARK SERVICE

## NATIONAL REGISTER OF HISTORIC PLACES INVENTORY - NOMINATION FORM

STATE	
Rhode Island	
COUNTY	
Providence	
FOR NPS USE ON	LY
ENTRY NUMBER	DATE

(Continuation Sheet) -2

(Number all entries)

7. Description (continued)

Although protected by the Lincoln Woods to the south and by open fields and a golf course to the north, recent suburban development has encroached upon the eastern edge of the district and now almost surrounds the Eleazer Arnold House. Today the character of this exceptionally rich historic district is seriously threatened by heavy traffic which now overloads the narrow, winding Great Road.

9. Bibliography (continued)

Klyberg, Albert T., Once in a Hundred Years (Introduction). Town of Lincoln (R.I.), 1971.

PERIOD (Check One or More as A	Appropriaté)		
Pre-Columbian	☐ 16th Century	■ 18th Century 20th Century	• •
☐ 15th Century	17th Century	19th Century	•
SPECIFIC DATE(S) (If Applicabl	e and Known) 1683,	1687, 1810, 1811, 1812	
REAS OF SIGNIFICANCE (Che	ck One or More as Appropriat	OF THE RESERVE OF THE	
Abor iginal	Education	Political Urban Planning	٠.
Prehistorie	er 🔲 .Engineering	Religion/Phi. Other (Specify)	
Historic +	Industry 143	· · · · · · · · · · · · · · · · · · ·	
<b>☆</b> Agriculture	☐ Invention	Science	<u> </u>
X Architecture	 Landscape	Sculpture	
☐ Art	Architecture	Social/Human-	
☐ Commerce	Literature	itarian	
Communications	Military		
Conservation	Music	Theater  Transportation	

Although many of the important structures of the Great Road Historic District belong to an early textile industry, the importance of the area stems from the long history of the road itself. Built in 1683 through the Moshassuck River valley, the Great Road was part of a colonial road running north to the once flourishing center of Mendon, Massachusetts. Connecting a series of rural Quaker communities with the marketplace of Provi dence, the road also served as a transportation link for the Dexter Limerock Quarry in the hills just north of the district. Established in 1640, the quarry itself is one of the oldest industries still operating in the nation.


The Eleazer Arnold House, built in 1687, dates from the earliest years of the area. Its stone chimney is the best extant example of the early Rhode Island pilastered type, and its fireplaces are among the largest in New England. Known as Mr. Arnold's "splendid mansion," it is evidence of properous rural life in the area in the seventeenth century. Also a substantial house, the Israel Arnold House was probably built c.1740, and is among the best preserved houses of the period in the state.

By the turn of the eighteenth century the upper Moshassuck was found to be an excellent source of power for the textile mill industry, introduced by Moses Brown in Pawtucket in the 1780's. By 1850 more than a dozen small cotton, flax, and printing mills flourished on the river. A number of these small factories with their concomitant workers' cottages, tightly woven into the earlier architectural fabric of the district, remain today. Both the Moffett Mill (1812), the first machine shop in the state, and the Butterfly Mill (1811), an early textile-printing mill, are important examples of such complexes.

During the last half of the nineteenth century, large-scale factory operations along the Blackstone and lower Moshassuck Rivers preempted the small mills of the upper Moshassuck, and the Great Road gradually returned to its former rural tranquility. Although the district is bordered by a protected woodland and by fields still under cultivation, suburban development to the east and excessive traffic through the area threatensthis tranquility, a quality essential to the character of the Great

Road Historic District.

9.	MAJOR	BIBLIOGRAPHICAL RE	FERENCES	(21.64) (22.64)				
•	Brown Valle	n, Frank C., " ey," The Monog	Rhode Isla raph Serie	and H es, <u>P</u>	oı er	uses Along the Bl acil <u>Points</u> , Apri	Lackstone R il, 1935.	iver
	Down:	ing, Antoinett ): Garrett and	e F., <u>Ear</u> Massie,	ly Ho 1937.	me	es of Rhode Islar	nd. Richmo	nd
	Ishan Provi	n, Norman F., idence: Presto	and Alber n and Row	t F. :	B1 18	rown, Early Rhode	Island Ho	• • •
10	GEOGI	RAPHICAL DATA			1000			
		LATITUDE AND LONGITU ING A RECTANGLE LOCA		ERTY	0	LATITUDE AND LONG DEFINING THE LENTER OF LESS THA		
	CORNER	LATITUDE	LONGITUD		R	LATITUDE	LONGITUD	E.
	NW	Degrees Minutes Seconds 41° 54'41.54"		Seconds 1.76"		Degrees Minutes Seconds O s e	Degrees Minutes	Seconds
	NE SE	41° 54'14.18". 41° 54'0.0"		20.29		*	for day projection	. 5 . 6
	SW APPROXI	41 º 54 27.364		14.561	<u>00</u>	acres	<del></del>	
	LIST ALL	STATES AND COUNTIES	FOR PROPERTI			PPING STATE OR COUNTY BO	UNDARIES .	
	STATE:	,	r šķ	CODE	٦	OUNTY		CODE
; ~.					퇶			ļ <u>.                                 </u>
	STATE:		•	CODE	- '	COUNTY:	•	CODE
	STATE:			CODE	-	COUNTY:		CODE
Ì	STATE:			CODE	-	COUNTY:		CODE
	EOPU	PREPARED BY		l	l			1
		D TITLE:		90011 TOOL 9900 TES	100000		·.i	
. [	Clif	ford M. Rensh	aw III, Co	nsul	ta	nt		
	Rhod		orical Pre	eserve	at	ion Commission	/ 1/10/74	
- 1		AND NUMBER:						
. ]		ower Street			_			
	CITY OR		-		1	TATE  Discourse Table 2 2		44
170		idence LIAISON OFFICER CÉ	OTICICATION			Rhode Island	PUEDICITION	
12.	JIAIE	CIAISON OF FICER CE	RIFICATION		-	NATIONAL REGISTE	REVENIER	
					1	, ,	•	
٠.		designated State Liaise			$\ $	I hereby certify that this pro	operty is included	in the
		Historic Preservation A		-	1	National Register.		
•		), I hereby nominate this National Register and c		,				
		ted according to the crit	-					ì
		y the National Park Serv	-					
		of significance of this n				Director, Office of Archeology	and Historic Preserv	ation
_	N	ational 🏋 State	Local					.`
•				,			or Paris of Lynn	/ ;
			· .	•	╢,	Date	<u> </u>	<del></del>
•	Name	· . 1				ATTEST:		
			• "	,	╢.	•		
	Title							
						Keeper of The N	ational Register	
	1		•			•		ĺ
	Date	<del></del>				Date	•	
		· · · · · · · · · · · · · · · · · · ·	<del></del>		٠	☆ U.S. GOVERNMENT PRINTING O	FFICE: 1973-729-14	7/1442 3-1



STATE UNITED STATES DEPARTMENT OF THE INTERIOR Rhode Island Form No. 10-301a NATIONAL PARK SERVICE (7/72)NATIONAL REGISTER OF HISTORIC PLACES Providence FOR NPS USE ONLY PROPERTY PHOTOGRAPH FORM ENTRY NUMBER (Type all entries - attach to or enclose with photograph) 1. NAME Great Road Historic District COMMON: "Quinsnickett" AND/OR HISTORIC: LOCATION STREET AND NUMBER: Great Road CITY OR TOWN: Lincoln CODE COUNTY STATE: Providence 44 Rhode Island 3. PHOTO REFERENCE Clifford M. Renshaw PHOTO CREDIT: DATE OF PHOTO: July. 1973 SEGATIVE FILED AT: Preservation Commission, 52 Power St., Providence, R.I. R.I. Historical 4. IDENTIFICATION DESCRIBE VIEW, DIRECTION, ETC.

Moffett Mill

north side

Great Road Historic District Great Road, Lincoln, R. I.

☆ U.S. GOVERNMENT PRINTING OFFICE: 1973-729-152/1446 III-I

DATE

CODE

007



Form No. 10-301a (7/72)

#### UNITED STATES DEPARTMENT OF THE INTERIOR NATIONAL PARK SERVICE

#### NATIONAL REGISTER OF HISTORIC PLACES PROPERTY PHOTOGRAPH FORM

STATE Rhode Island COUNTY Providence FOR NPS USE ONLY ENTRY NUMBER DATE

(Type all entries - attach to or enclose with photograph)

соммон: Great Road Hi	istoric District		
AND/OR HISTORIC: "Quinsn	ickett"		
2. LOCATION			
STREET AND NUMBER:			
Great Road			
CITY OR TOWN:	•		
Lincoln	/		
STATE:	CODE	COUNTY:	CODE
Rhode Island	44	Providence	007
3. PHOTO REFERENCE			
PHOTO CREDIT: Cliffor	d M. Renshaw		
DATE OF PHOTO: July. 1	973		
R.T. Historical Prese	ervation Commission.	52 Power St., Providence	. R.I.
TO TO THE COLLEGE TECH			
4. IDENTIFICATION			
	, ETC.		
4. IDENTIFICATION  DESCRIBE VIEW, DIRECTION  Arnold-Linco  Great Road H			



Form No. 10-301a (7/72)

#### UNITED STATES DEPARTMENT OF THE INTERIOR NATIONAL PARK SERVICE

## NATIONAL REGISTER OF HISTORIC PLACES

_Y
DATE

PROPERTY PHOTOGRAPH FORM  (Type all entries - attach to or enclose with photograph)		FOR NPS USE ONLY		
		ENTRY NUMBER	DATE	
1. NAME				
COMMON: Great Road Historic District	:			Τ,
AND/OR HISTORIC: "Quinsnickett"				
2. LOCATION				
STREET AND NUMBER:		* 1		
Great Road				
CITY OR TOWN:				
Lincoln				
STATE:	CODE	COUNTY:		COD
Rhode Island	44	Proves	dence	
3. PHOTO REFERENCE		FLOVI	dence	1 00
рното сверит: Eric Hertfelder				
DATE OF PHOTO: February, 1973				
R.I. Historical Preservation Commiss	sion.	52 Power	St. Providence R	
4. IDENTIFICATION		•		
DESCRIBE VIEW, DIRECTION, ETC.				
"Butterfly Mill"				
Great Road Historic District				
Great Road, Lincoln, R. I.				
North (front) and East sides				



/7 /72\	
(7/72)	

### UNITED STATES DEPARTMENT OF THE INTERIOR NATIONAL PARK SERVICE

# PROPERTY PHOTOGRAPH FORM

STATE	•
Rhode Island	
COUNTY	
Providence	
FOR NPS USE ON	LY
ENTRY NUMBER	DATE

PROPERTIFICIO	JOKAPH POKM	FUR NPS U	FOR NPS USE ONLY	
(Type all entries - attach to	o or enclose with photog	graph) ENTRY NUMBER	R DATE	
1. NAME				
common: Great Road Historic	District			
AND/OR HISTORIC: "Quinsnickett	11			
2. LOCATION				
STREET AND NUMBER:			· ·	
Great Road				
CITY OR TOWN:				
Lincoln				
STATE:	CODE	OUNTY:	con	
Rhode Island	44	Providence	007	
3. PHOTO REFERENCE				
PHOTO CREDIT: Eric Hertfelde	r			
DATE OF PHOTO: February, 1973				
NEGATIVE FILED AT:				
R.I. Historical Preservat	ion Commission, 52	Power St., Providence	e R. I.	
4. IDENTIFICATION				
DESCRIBE VIEW, DIRECTION, ETC.				
"Hearthside" (Stephen	H. Smith House)			
Great Road Historic Di				
Great Road, Lincoln, I	R. I.			
South (front) and West	: sides			



Form	No.	10-301	a
(7/72	)		

### UNITED STATES DEPARTMENT OF THE INTERIOR NATIONAL PARK SERVICE

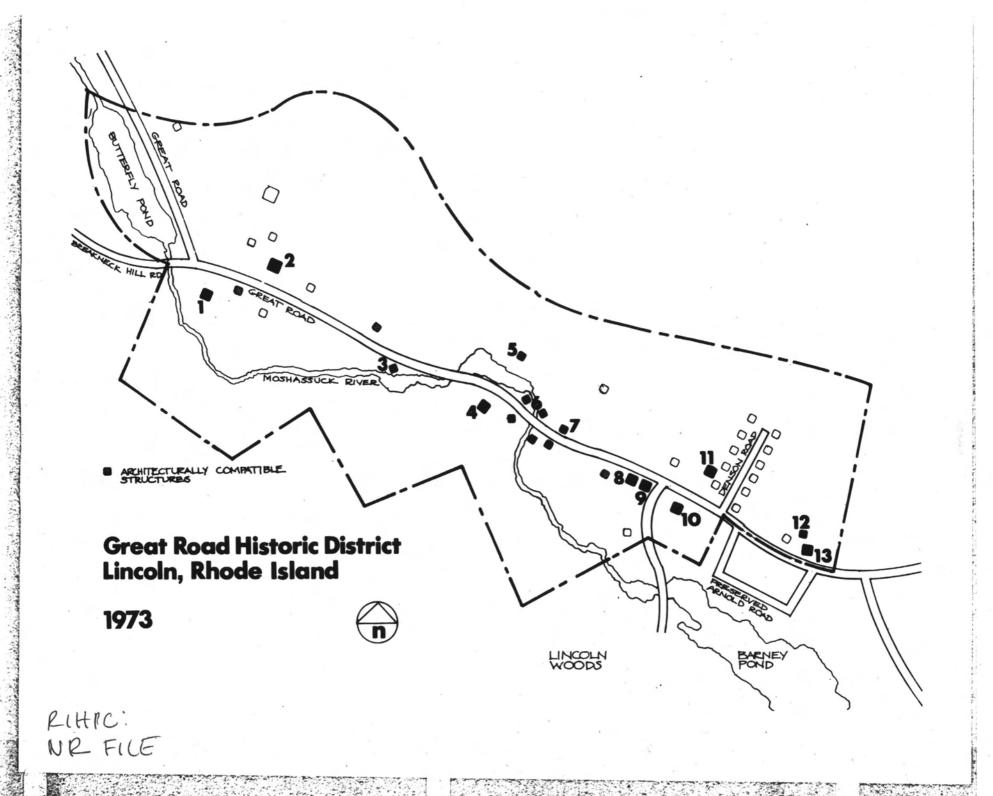
# PROPERTY PHOTOGRAPH FORM

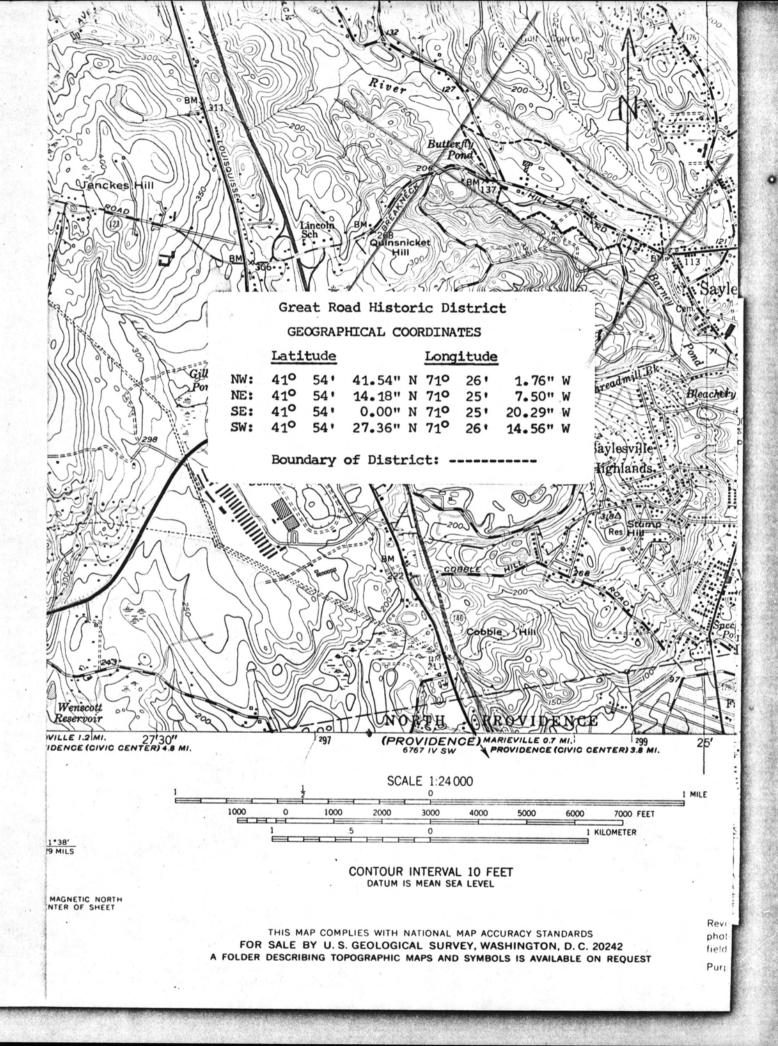
(Type all entries - attach to or enclose with photograph)

STATE	
Rhode Island	
COUNTY	
Providence	
FOR NPS USE ON	LY
ENTRY NUMBER	DATE
	1

☆ U.S. GOVERNMENT PRINTING OFFICE: 1973-729-152/1446 III-I

1. NAME		<u> </u>	1
COMMON: Great Road Historic D	istrict		
AND/OR HISTORIC: "Quinsnickett"			
LOCATION '	· · · · · · · · · · · · · · · · · · ·		
STREET AND NUMBER:			
Great Road			
CITY OR TOWN:			
Lincoln			
STATE:	CODE	COUNTY:	CODE
Rhode Island	44	Providence	007
. PHOTO REFERENCE			
PHOTO CREDIT: Clifford M. Rens	haw		
DATE OF PHOTO: July. 1973			
NEGATIVE FILED AT:			
R.I. Historical Preservation	Commission.	52 Power St., Provider	ice, R. I.
4. IDENTIFICATION	·		
DESCRIBE VIEW, DIRECTION, ETC.			
Moffett House			
Great Road Histor	ic District		
575 Great Road, L	incoln, R. I.		
West (front) and	South sides		





Form 10-301 (July 1969)

Z

8

Z

ш

#### UNITED STATES DEPARTMENT OF THE INTERIOR NATIONAL PARK SERVICE

# NATIONAL REGISTER OF HISTORIC PLACES PROPERTY MAP FORM

(Type all entries - attach to or enclose with map)

3. Latitude and longitude reference.

Rhode Island	
COUNTY	
Providence	
FOR NPS USE ONL	Y
ENTRY NUMBER	DATE

NAME			
COMMON: Great Road Historic Distri	ct		
AND/OR HISTORIC: "Quinsnickett"			
LOCATION			
STREET AND NUMBER: Great Road			
CITY OR TOWN: Lincoln			
STATE: Rhode Island	CODE	COUNTY:	cor
Knode Island	44	Providence	0
MAP REFERENCE			•
U.S. Geological Survey			
SCALE: 1: 24,000			
DATE: 1949 (photorevised 1970)			
REQUIREMENTS		•	
1. Property broundaries where required.			

STATE UNITED STATES DEPARTMENT OF THE INTERIOR Form No. 10-301a NATIONAL PARK SERVICE Rhode Island COUNTY NATIONAL REGISTER OF HISTORIC PLACES Providence PROPERTY PHOTOGRAPH FORM FOR NPS USE ONLY ENTRY NUMBER DATE (Type all entries - attach to or enclose with photograph) II. NAME common: Great Road Historic District AND/OR HISTORIC: "Quinsnickett" 2. LOCATION STREET AND NUMBER: Great Road CITY OR TOWN: Lincoln COUNTY: 4 CODE CODE STATE: Rhode Island Providence 007 3. PHOTO REFERENCE Clifford M. Renshaw PHOTO CREDIT: DATE OF PHOTO: July. 1973 ш NEGATIVE FILED AT: R.I. Historical Preservation Commission. 52 Power St., Providence, R. I. 4. IDENTIFICATION DESCRIBE VIEW, DIRECTION, ETC. Moffett Mill & Falls Great Road Historic District Great Road, Lincoln, R. I. View from North

☆ U.S. GOVERNMENT PRINTING OFFICE: 1973-729-152/1446 U-1

Form No (7/72)	UNITED STATES DEPARTMENT OF THE INTERIOR NATIONAL PARK SERVICE  NATIONAL REGISTER OF HISTORIC PLACES  PROPERTY PHOTOGRAPH FORM  (Type all entries - attach to or enclose with photograph)	Rhode Island county Providence FOR NPS USE ON ENTRY NUMBER	LY
z	. NAME	1	
0 "	COMMON: Great Road Historic District		
	AND/OR HISTORIC: "Quinsnickett"		
<b>⊢</b> [2	. LOCATION		
U	STREET AND NUMBER:		
<b>–</b>	Great Road	· · · · · · · · · · · · · · · · · · ·	
œ	Lincoln		
<b>}</b>	STATE: CODE COUNTY:		CODE
S	Rhode Island 44 Prov	idence	007
<b>z</b> [	. PHOTO REFERENCE		
_	PHOTO CREDIT: Clifford M. Renshaw		
	DATE OF PHOTO: July, 1973		:
ш .	NEGATIVE FILED AT:	<u>.</u>	
ш	R.I. Historical Preservation Commission, 52 Power	<u> St., Providence, F</u>	R.I.
S E	DESCRIBE VIEW, DIRECTION, ETC.		
:	Israel Arnold House Great Road Historic District Great Road, Lincoln, R. I.	٠.	•

South (front) and West sides

☆ U.S. GOVERNMENT PRINTING OFFICE: 1973-729-152/1446 III-1