Form 10-300 (July 1969)

UNITED STATES DEPARTMENT OF THE INTERIOR NATIONAL PARK SERVICE

NATIONAL REGISTER OF HISTORIC PLACES INVENTORY - NOMINATION FORM

STATE:	
Rhode Island	
COUNTY:	-
Providence	
FOR NPS USE ON	_Y
ENTRY NUMBER	DATE

(True all autoins and the state of	ENTRY NUMBER	DATE
(Type all entries - complete applicable sections)		1
NAME		
COMMON:		
Brown Avenue Historic District		
AND/OR HISTORIC:	. 4 . 1	
LOCATION		
STREET AND NUMBER:		
Brown Avenue		
	•	
Johnston	·	•
CODE COUNTY:		CODE
Rhode Island 44 Prov	vidence	007
CLASSIFICATION	1	
CATEGORY	AC	CESSIBLE
(Check One) OWNERSHIP	I STATUS I	THE PUBLIC
🔯 District 🔲 Building 🔲 Public Public Acquisition:		es:
Site Structure Private In Process	NOT D	Restricted
Object & Both Being Considered	Unoccupied .	Inrestricted
Coplect 120 South	The section work	
	in progress	.
PRESENT USE (Check One or More as Appropriate)		
□ Agricultural □ Government ☑ Park ,	☐ Transportation □ ☐ Co	mmente
The Committee of the Co	Other (Specify)	mments
⊠ Educational	Other (Specify)	
☐ Entertainment ☐ Museum ☐ Scientific		
OWNER OF PROPERTY		
Multiple	•	
STREET AND NUMBER:		
		.
CITY OR TOWN: 5TATE:		CODE
LOCATION OF LEGAL DESCRIPTION	-	
COURTHOUSE, REGISTRY OF DEEDS, ETC:		
Town Hall	<u>_</u> , • • • •	
STREET AND NUMBER:		
1205 110 115 6 1 3 3 1 1 1 1 1]
1385 Hartford Avenue	-	
	3. 7.3	CODE
Johnston	de Island	44
PEPPESENTATION IN EVICTOR A SALE		
REPRESENTATION IN EXISTING SURVEYS		
THE OF BORYESS		
	<u> </u>	
DATE OF SURVEY: Federal State	County 🔲 Loca	
DEPOSITORY FOR SURVEY RECORDS:		3
		0
STREET AND NUMBER:		
		-1 1
		} I
CITY OR TOWN: STATE:		CODE
CITY OR TOWN: STATE:		CODE

S
т
m
_
z
S
-
20
\subseteq
\circ
\dashv
_
0
z
is

DESCRIPTION							
				(Check One)			
CONDITION	☐ Excellent	⊠ Cood	Foir	Deteriorated	I 🔲 Ruins	Unexposed	•
CONDITION		(Check Or	10)		(Che	ck One)	
,	□ Alter	e d	Unaltered		☐ Moved	Original Site	

ESCRIBE THE PRESENT AND ORIGINAL (II known) PHYSICAL APPEARANCE

Brown Avenue cuts through gently rolling countryside in the northwestern section of Johnston. It connects Hartford Avenue (Route 6) and Greenville Road (Route 5). The Pocasset River -- a small stream at this point -- transects the avenue. Despite its name; Brown Avenue Historic District encompasses a section of the road running from Boyd Hill to the Brown cranberry bog, a distance of one mile (see map).

The district comprises approximately 500 acres of farm land -- woodlots, orchards, pastureland and fields. Since the late eighteenth century this land has been divided into five farms. Today Dame farm is the functional and visual focal point of the district. Brown Avenue inscribes an irregular arc around the property, so that as one travels along the road the buildings, fields and activities of Dame Farm are presented in ever changing aspect. The barn, sheds and dwelling ("A" thru "D" on the site plan), set well back from the road, form a compact nucleus surrounded by fields where hay, corn and vegetables are grown. Two family cemetaries ("E" and "F") are located in a corn field beside the farm buildings. A dairy herd grazes in the hillside pastures, and beyond the pastureland and fields are woodlots and orchards.

Buildings on Dame Farm range in date from the late eighteenth through the early twentieth century. The farm-house ("A"), though altered, follows a characteristic eighteenth century format. It is a two-and-a-half-story frame structure with clapboard siding, pitched roof and central chimney. (The present chimney is a stove vent. The original chimney stack was removed to make room for bathrooms on the first and second floors.) A one and a half story kitchen ell with "farmer's porch" extends from the east side of the house. The five bay main facade has a central entrance. The second floor of the interior retains its original five room plan. Interesting finish remains on the staircase and in the second floor southwest chamber.

Dame Farm's shingle clad gambrel roof barn ("B") was built in 1910 by the Dames with the aid of local carpenters. The building's heavy chestnut wood frame was fashioned from lumber cut on the farm. Extending from the west end of the barn is a cow shed and an ice house and storage shed. Beside the cow shed stand two silos ("C", erected 1925). Completing the Dame Farm complex are two small sheds east of the farmhouse ("D"). Their construction suggest that they date from the eighteenth century. One is a carriage and wood shed, the

(See Continuation Sheet)

*Brown Avenue is and has always been a rural farm road.

Form 10-300e (July 1969)

UNITED STATES DEPARTMENT OF THE INTERIOR NATIONAL PARK SERVICE

NATIONAL REGISTER OF HISTORIC PLACES INVENTORY - NOMINATION FORM

TATE	
Rhode Islan	d
OUNTY	•
Providence	
FOR NPS USE ON	_Y
ENTRY NUMBER	DATE

(Continuation Sheet)

(Number all entries)

7. Description

other a workshop.

North of Dame Farm is the former Waterman Farm. The fields and orchards of this farm are now overgrown; the farm buildings have been demolished. However, the extensive Waterman cemetary ("G") remains beside Brown Avenue and the Snake Den'Quarry ("H"),part of the Waterman property, was used into recent times as a source of trap-rock. Granite blocks from the Snake Den Quarry were used to construct the First Congregational Church in Providence in 1814.

On the west side of Brown Avenue at the north end of the proposed district is the Thomas Brown Farm. All that remains of the farm complex is the house ("I"). This house is similar to the Dame farmhouse and also dates from the eighteenth century. It is better preserved, however, retaining its original massive brick central chimney. The steps at the entrances, fashioned from over-sized slabs of granite, are an interesting feature. Set behind the Thomas Brown farmhouse is a rambling "ranch style" house ("J") of recent date. Before it is the Brown cranberry bog.

South of the Thomas Brown farmhouse is a well preserved late nineteenth century clapboard dwelling ("K"): behind it are two dilapitated barns. Further south is a small early twentieth century bungalow ("L") built by the Dames. The picturesque Winsor: Farm is located west of this bungalow. The house and barns ("M") are set well back from Brown Avenue; access is via a lane which runs across open fields and through an orchard. The red painted central chimney of the eighteenth century Winsor farmhouse is visible above the fruit trees from Brown Avenue. Last of the buildings within the district is the Cyrus Brown farmhouse ("N"), a one and a half story gambrel roofed structure also dating from the eighteenth century. It has a five bay front with central entrance; a kitchen ell with farmer's porch and end chimney extends east from the house. South of the Cyrus Brown farmhouse is the hillside pasture land of the former Boyd farm. Boyd Hill acts as a buffer, screening the proposed Brown Avenue Historical District from a recent subdivision and providing visitors an appropriately bucolic introduction to the area.

The buildings within the proposed district are in good condition and are generally well preserved. The Winsor, Cyrus Brown, Thomas Brown and Dame houses, their associated farm buildings, the surrounding land, and Brown Avenue itself

MAJOR BIBLIOGRAPHICAL REFERENCES

SEE INSTRUCTION

Form 10-300a (July 1969)

UNITED STATES DEPARTMENT OF THE INTERIOR NATIONAL PARK SERVICE

NATIONAL REGISTER OF HISTORIC PLACES INVENTORY - NOMINATION FORM

STATE	. •
Rhode Island	
Providence	,
FOR NPS USE ONL	Y
ENTRY NUMBER	DATE
	

(Continuation Sheet) 3.

(Number	all	entries)
---------	-----	----------

9. Bibliography

Census of 1850:North Providence, Cranston, Johnston;
Ms., R.I. Historical Society Library; pp. 346-436,
passim.

; Representative Men and Old Families of Rhode Island; J. H. Beers & Co., Chicago, 1908; v. III, p. 1739.

Bayles, Richard M.; History of Providence County;
W.W. Preston Co., N. Y., 1891; v. I, p. 811.

Beers, D.G. & Co.; Atlas of Rhode Island; Philadelphia, 1870,p.19.

Dame, James, Sr.; Interview; July, 1972.

McCabe, Carol; "Some of the last real people lived and worked here'" in <u>Providence Sunday Journal</u>, Rhode Islander Section; Nov. 5, 1972.

McCarron, Helen (Mrs. James J.); Interviews; July, 1972, January, 1973.

Simister, Florence P.; Streets of the City: Radio Broadcast over Station WEAN; bound typescripts, R.I. Historical Society Library; v. XIII, 1964-65, p. 55.

Walling, Henry F.; Map of Providence County; Providence, 1851.

PERIO	OD (Check One or More as Appl Pre-Columbian)	Toth Century	. DG 18th Centur	ry 🔼 20th Century
	☐ 15th Century	☐ 17th Century	23 19th Centu	_
SPECI	IFIC DATE(S) (If Applicable a	nd Known)		
REA	OF SIGNIFICANCE (Check	One or More se Appropriet	o)	
	Aboriginal [Education ,	Political .	Urban Planning
	Prohistoric	Engineering	Religion/Phi-	Other (Specify)
į	☐ Historic	Industry	losophy ,	
	Agriculture [Invention	Science	
	⊠ Architecture [Landscape	Sculpture	
	☐ Art	Architecture	Social/Human-	
. •	Commerce	Literature	itarian	
	Communications (— □ Militory	Theorer	
	Conservation	Music	. Transportation	

STATEMENT OF SIGNIFICANCE

In 1850 the section of Brown Avenue within the proposed district contained five farms. On the west side of the avenue were the Brown, Winsor and Boyd farms, on the east side the Waterman and Dame farms (the latter known at the time as the Steere Farm). These farms date back to the eighteenth century and all were under cultivation well into the twentieth century. The history of the Dame Farm may be taken as representative of farms on Brown Avenue. In 1786 Emor Olney sold his "homestead farm" to Samuel Steere for \$600. Members of the Steere family farmed the property for over a century. In 1890 William R. Steere sold it to Don and James Dame. Four generations of the Dame family have operated the farm since then.

Dame Farm has supplied diversified crops to the local market for at least a century and a quarter. Census figures for 1850 reveal that the farm produced 120 bushels of Indian corn and 300 bushels of Irish potatoes; the milk of seven cows yielded 600 lbs. of butter and 100 lbs. of cheese; slaughtered meat products were valued at \$65; sale of vegetables from the market garden was worth \$50; 30 bushels of rye, 30 lbs. of wool and 50 tons of hay were also produced. Livestock, aside from the cows and "four other cattle", included two horses, a pair of oxen, sixteen sheep and three pigs. Production at Dame Farm remains geared to the local market. Milk, apples and vegetables are sold; corn and hay are grown for fodder. Now, as for two hundred years, firewood cut on the property is used to heat the farmhouse.

Dame Farm is a family farm. So were the other farms in the area. Each was farmed by its owner aided by his children, relatives, in-laws and a few hired hands. A study of the geneology of the families resident on and near Brown Avenue in the nineteenth century reveals considerable intermarriage: the Boyds were related to the Steeres, the Steeres to the Winsors and Watermans, the Watermans to the

(See Continuation Sheet)

Form 10-300a (July 1969)

UNITED STATES DEPARTMENT OF THE INTERIOR NATIONAL PARK SERVICE

NATIONAL REGISTER OF HISTORIC PLACES INVENTORY - NOMINATION FORM

STATE	
Rhode Island	3
COUNTY	
Providence	• • •
FOR NPS USE ON	LY
ENTRY NUMBER	DATE

(Continuation Sheet) 2

(Number all entries)

7. Description

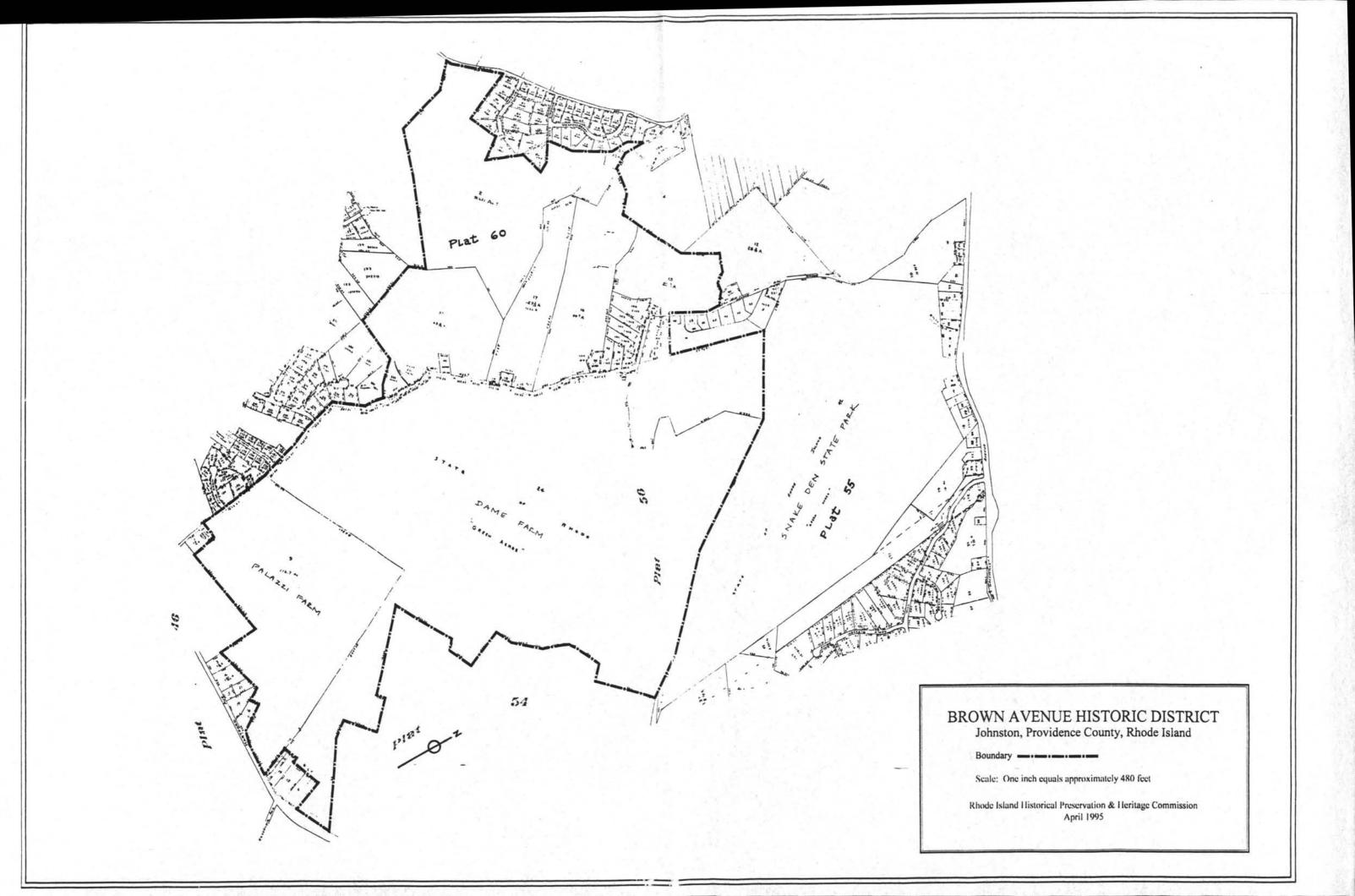
are all important aspects of this nomination. The later dwellings ("J" and "L" on the site plan) do not make a major contribution to the proposed district. Property west of Brown Avenue is privately owned; property east of the avenue is in the Snake Den Green Acres area.

8. Significance

Browns, and the Browns to the Dames. Thirty-eight people lived on the five farms in the proposed district in 1850, including the family of Mr. and Mrs. Cyrus Brown, Sr. with their ten children.

The Brown Avenue Historic District recalls an aspect of Rhode Island life which is fast disappearing — the moderate sized family farms, owned and worked by generations of old-line Yankee farmers, which provided food for the state's cities and towns during the nineteenth and early twentieth centuries. Preservation of the Brown Avenue Historic District, and most particularly Dame Farm which is open to the public as an educational exhibit, will enable visitors to see and, hopefully, to understand this aspect of their heritage.

The topography of Brown Avenue itself is an important element of this nomination. Brown Avenue follows the natural terrain — it bends and weaves to skirt rocky out croppings and fields, it rises and falls according to the contour of the land. It is narrow because there was little traffic when it was built, road building was expensive, and because making it wider would necessitate wasting more farm land as roadway. Brown Avenue is a well preserved rural farm road, retaining not only its form but also the stone walls and fences which bound it, and the woodlots, fields, cemetaries and farm buildings which surround it.



Form 10-300a (July 1969)

UNITED STATES DEPARTMENT OF THE INTERIOR NATIONAL PARK SERVICE

NATIONAL REGISTER OF HISTORIC PLACES INVENTORY - NOMINATION FORM

STATE	
Rhode Island	
COUNTY	
Providence	
FOR NPS USE ON	NLY
ENTRY NUMBER	DATE

(Continuation Sheet) 4

(Number all entries)

BROWN AVENUE HISTORIC DISTRICT, JOHNSTON -- KEY TO SITE PLAN:



Granite Quarry

Pastures





Woodlands

Orchards



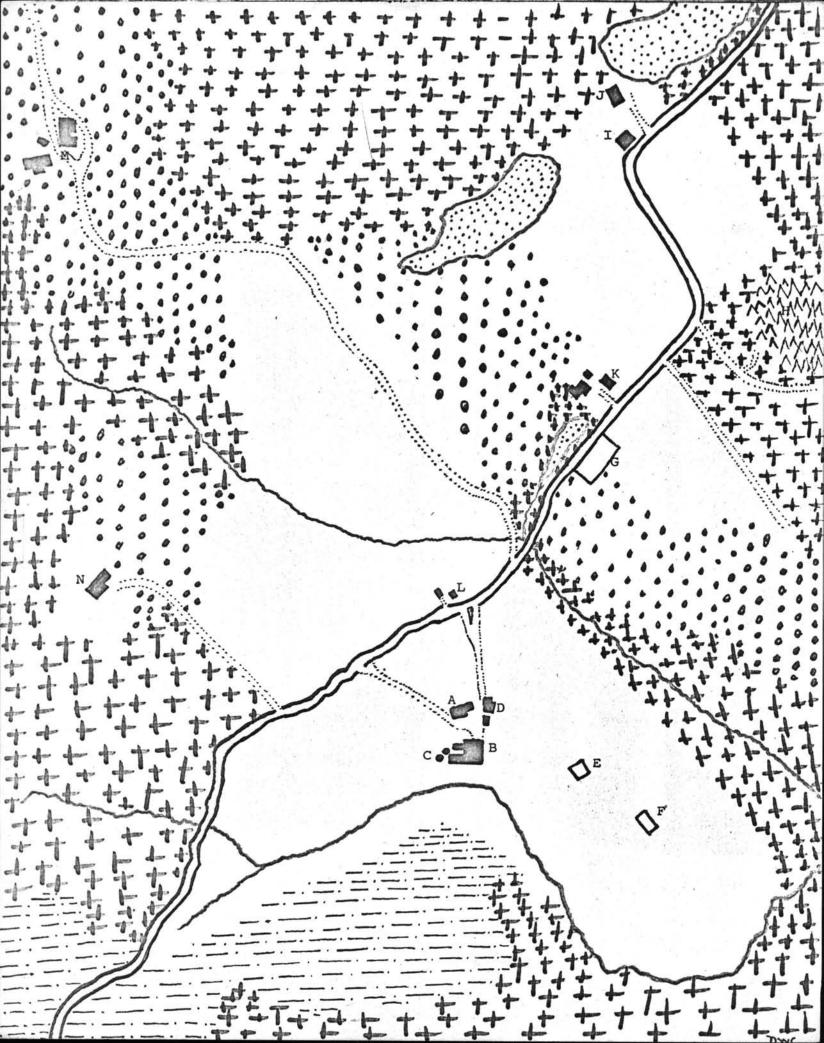


Cranberry Bog

Open Fields



- A. Dame farmhouse, c.1790
- B. Dame barn, 1910
- C. Dame silos, 1925
- D. Dame farm sheds, c.1790
- E. Dame-Steere cemetary
- F. Dame-Steere cemetary
- G. Waterman cemetary
- H. Snake Den Quarry
- I. Thomas Brown farmhouse, c.1790
- J. "ranch style" house, c.1965
- K. farmhouse and barns, late 19th century
- L. early 20th century bungalow
- M. Winsor farmhouse and barn, c.1790
- N. Cyrus Brown farmhouse, c. 1790





UNITED STATES DEPARTMENT OF THE INTERIOR NATIONAL PARK SERVICE

NATIONAL REGISTER OF HISTORIC PLACES PROPERTY PHOTOGRAPH FORM

(Type all entries - attach to or enclose with photograph)

1. NAME		
COMMON	AND/OR HISTORIC	NUMERIC CODE (Assigned by NPS)
Brown Avenue Historic D	istrict	
2. LOCATION		
STATE	COUNTY	TOWN
Rhode Island	Providence	Johnston
STREET AND NUMBER		Conniscon
Brown Avenue		
3. PHOTO REFERENCE		
	DATE	NEGATIVE TO THE PROPERTY OF TH
3. PHOTO REFERENCE	DATE	Regative filed at R.I. Historical Farm Corp.
3. PHOTO REFERENCE	July 1971	R.I. Historical Farm Corp. 29 Brown Avenue Johnston, R. I.

Dame Farm complex, looking south across market garden showing rear view of farmhouse (c.1790), sheds (c.1790), barn (1910) and silos (1925).



UNITED STATES DEPARTMENT OF THE INTERIOR NATIONAL PARK SERVICE

NATIONAL REGISTER OF HISTORIC PLACES PROPERTY PHOTOGRAPH FORM

(Type all entries - attach to or enclose with photograph)

1. NAME		
COMMON	AND/OR HISTORIC	NUMERIC CODE (Assigned by NPS)
Brown Avenue Historic D	istrict	
2. LOCATION		
STATE	COUNTY	TOWN
Rhode Island	Providence	Johnston
STREET AND NUMBER		
Brown Avenue		
Brown Avenue	DATE	R. I. Hist. Pres. Comm. 52 Power Street
Brown Avenue 3. PHOTO REFERENCE	January 1973	##

Cyrus Brown farmhouse (c.1790)
looking east across cornfield,
wood lot in background;
note "farmer's porch" on kitchen ell;
original main central and ell
chimneys removed.



UNITED STATES DEPARTMENT OF THE INTERIOR NATIONAL PARK SERVICE

NATIONAL REGISTER OF HISTORIC PLACES PROPERTY PHOTOGRAPH FORM

(Type all entries - attach to or enclose with photograph)

1. NAME			
COMMON	AND/OR HISTORIC	NUMERIC CODE (Assigned by NPS)	
Brown Avenue Historic	District		
2. LOCATION	Control of the Contro	Vigoria de la composición dela composición de la composición de la composición de la composición dela composición de la composición dela composición dela composición de la composición de la composición de la composición dela composición del composición dela composición	
STATE	COUNTY	TOWN	
Rhode Island	Providence	Johnston	
STREET AND NUMBER			
*			
Brown Avenue			
3. PHOTO REFERENCE			
PHOTO CREDIT	DATE	R.I. Hist. Pres. Comm.	
James Gibbs	January 1973	52 Power Street	
4. IDENTIFICATION		Providence, R. I.	

DESCRIBE VIEW, DIRECTION, ETC.

Thomas Brown farmhouse (c.1790)
west (main) elevation;
note original chimney,
monolithic granite foundation blocks and steps.



UNITED STATES DEPARTMENT OF THE INTERIOR NATIONAL PARK SERVICE

NATIONAL REGISTER OF HISTORIC PLACES PROPERTY PHOTOGRAPH FORM

(Type all entries - attach to or enclose with photograph)

1. NAME	Difference of the second secon		
COMMON	AND/OR HISTORIC NUMERIC CODE (Assigned by		
Brown Avenue Historic	District		
2. LOCATION	*		
STATE	COUNTY	TOWN	
Rhode Island	Providence	Johnston	
STREET AND NUMBER			
Brown Avenue			
3. PHOTO REFERENCE			
James Gibbs	January 1973	R. I. Hist. Pres. Comm. 52 Power Street	
4. IDENTIFICATION	Towns y 1270	Providence, R. I.	

DESCRIBE VIEW, DIRECTION, ETC.

Winsor farmhouse (c.1790) looking east across apple orchard; note original chimney, siding and some original sash.



UNITED STATES DEPARTMENT OF THE INTERIOR NATIONAL PARK SERVICE

NATIONAL REGISTER OF HISTORIC PLACES PROPERTY PHOTOGRAPH FORM

(Type all entries - attach to or en close with photograph)

1. NAME			4	
COMMON Brown Avenue Historic D	AND/OR HISTOR	ic	NUMERIC CODE (Assigned by NPS)	
2. LOCATION	ISCITCU			
STATE	COUNTY		TOWN	
Rhode Island	Providence		Johnston	
Brown Avenue				
3. PHOTO REFERENCE				
PHOTO CREDIT	DATE	1050	R. I. Hist. Pres. Comm. 52 Power Street	
James Gibbs 4. IDENTIFICATION	January	1973	Providence, R. I.	
DESCRIBE VIEW, DIRECTION, ETC		\		

Late nineteenth century farmhouse ("K" on site plan) looking east from Brown Avenue.



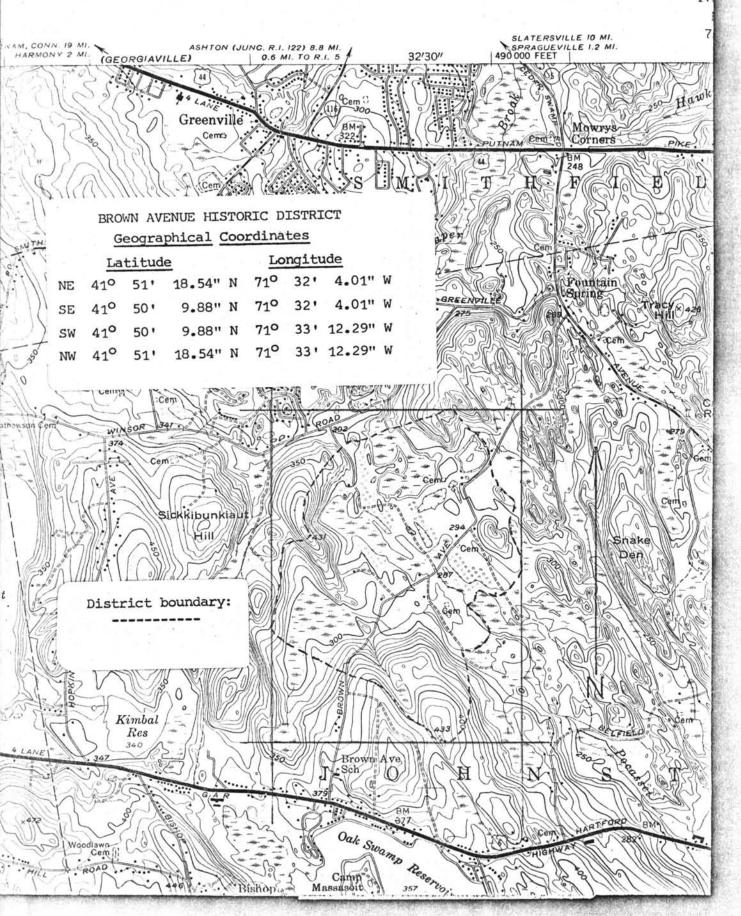
UNITED STATES DEPARTMENT OF THE INTERIOR NATIONAL PARK SERVICE

NATIONAL REGISTER OF HISTORIC PLACES PROPERTY PHOTOGRAPH FORM

(Type all entries - attach to or enclose with photograph)

1. NAME		
СОММОН	AND/OR HISTORIC	NUMERIC CODE (Assigned by NPS)
Brown Avenue Historic	District	
2. LOCATION		
STATE	COUNTY	TOWN
Rhode Island	Providence	Johnston
Brown Avenue		
3. PHOTO REFERENCE		
James Gibbs	January 1973	R. I. Hist. Pres. Comm. 52 Power Street
4. IDENTIFICATION	, Junearing April	Providence, R. I.
DESCRIBE VIEW, DIRECTION, ETC.		

Dame Farm complex, looking south across Brown Avenue showing farm house (c.1790), sheds (c. 1790), barn (1910) and silos (1925); cornfields around farm complex and wood lot on hillside.



Form No. 10-301 Rev. 7-72

 α

ш

UNITED STATES DEPARTMENT OF THE INTERIOR NATIONAL PARK SERVICE

NATIONAL REGISTER OF HISTORIC PLACES PROPERTY MAP FORM

(Type all entries - attach to or enclose with map)

Rhode Island	ı
COUNTY	
Providence	*
FOR NPS USE OF	NLY
ENTRY NUMBER	DATE

1. NAME		
common: Brown Avenue Histori	c District	
AND/OR HISTORIC:		
2. LOCATION		
STREET AND NUMBER:		1
Brown Avenue		
Johnston		
Rhode Island	44 COUNTY: Providence	007
3. MAP REFERENCE		
U.S. Geological Surv	rey	
scale: 1:24,000		
DATE: 1955		
4. REQUIREMENTS		
1. Property broundaries where require 2. North arrow. 3. Latitude and longitude reference.		