National Park Service

OMB No. 1024-0018

National Register of Historic Places Registration Form

This form is for use in nominating or requesting determinations for individual properties and districts. See instructions in National Register Bulletin, *How to Complete the National Register of Historic Places Registration Form.* If any item does not apply to the property being documented, enter "N/A" for "not applicable." For functions, architectural classification, materials, and areas of significance, enter only categories and subcategories from the instructions.

Other names/site number:Name of related multiple property listing: Historic a	
Edgewood Neighborhood, Cranston, Rhode Isla (Enter "N/A" if property is not part of a multip	
2. Location Street & number: _East Side of Narragansett Boulev Avenue_ City or town: _Cranston_ State:	
Not For Publication: Vicinity:	diCounty. <u>_11ovidence</u>
3. State/Federal Agency Certification	
As the designated authority under the National History	oric Preservation Act, as amended,
I hereby certify that this X nomination required the documentation standards for registering propertical Places and meets the procedural and professional reconstructions.	es in the National Register of Historic
In my opinion, the property <u>X</u> meets <u>does</u> I recommend that this property be considered significance:	
nationalstatewide <u>x_</u> lo	ral
Applicable National Register Criteria: x A B x C D	
Applicable National Register Criteria:	
Applicable National Register Criteria: x A B x C D Signature of certifying official/Title:	Date
Applicable National Register Criteria: x A B x C D Signature of certifying official/Title: RI Historical Preservation & Heritage Comm	Date hision_
Applicable National Register Criteria: x A B x C D Signature of certifying official/Title:	Date hision
Applicable National Register Criteria: x A B x C D Signature of certifying official/Title: RI Historical Preservation & Heritage Comm	Date nision vernment
Applicable National Register Criteria: x A B x C D Signature of certifying official/Title: RI Historical Preservation & Heritage Communication of State or Federal agency/bureau or Tribal Governments.	Date nision vernment

United States Department of the Interior National Park Service / National Register of Historic Places Registration Form NPS Form 10-900 OMB No. 1024-0018 Edgewood Historic District - Taft Estate Plat Providence Co., R.I. Amendment Name of Property County and State 4. National Park Service Certification I hereby certify that this property is: ___ entered in the National Register determined eligible for the National Register ___ determined not eligible for the National Register ___ removed from the National Register ___ other (explain:) _____ Signature of the Keeper Date of Action 5. Classification **Ownership of Property** (Check as many boxes as apply.) Private: Public - Local Public - State Public – Federal **Category of Property** (Check only **one** box.) Building(s)

District
Site
X

Structure

Object

gewood Historic District – Taft Estate Plat nendment		Providence Co., F
ne of Property		County and State
Number of Resources within Proper (Do not include previously listed resources) Contributing		buildings
		buildings
1		sites
		structures
		objects
1	0	Total
6. Function or Use Historic Functions (Enter categories from instructions.)		
LANDSCAPE/natural feature, park		
LANDSCAPE/natural feature, park		
Current Functions	onservation area	

Edgewood Historic District – Taft Estate Plat
Amendment
Name of Property

7. Description

Architectural Classification
(Enter categories from instructions.)

N/A

Materials: (enter categories from instructions.)

Narrative Description

United States Department of the Interior

National Park Service / National Register of Historic Places Registration Form

(Describe the historic and current physical appearance and condition of the property. Describe contributing and noncontributing resources if applicable. Begin with **a summary paragraph** that briefly describes the general characteristics of the property, such as its location, type, style, method of construction, setting, size, and significant features. Indicate whether the property has historic integrity.)

Principal exterior materials of the property: __EARTH; STONE; CONCRETE

Summary Paragraph

This amendment to the "Edgewood Historic District – Taft Estate Plat" extends the eastern boundary of the existing district across Narragansett Boulevard to the Providence River (upper Narragansett Bay), adding a 21,670 sq.ft. parcel of waterfront open space to the historic district. This parcel is part of a character-defining topographical feature in the Taft Estate Plat: Stillhouse Cove, which influenced the distinctive curvature of Narragansett Boulevard through the plat as well as the arrangement of house lots, all of which are west of Narragansett Boulevard with many having scenic views from the bluffs overlooking the cove. In 1915-1916 this natural open space became part of the Stillhouse Cove Reservation in the metropolitan park system, and it remains a public park today, now owned by the City of Cranston. The nominated parcel is the southernmost of two parcels that comprise this park.

NPS Form 10-900

OMB No. 1024-0018

Edgewood Historic District – Taft Estate Plat

Amendment

Providence Co., R.I.

County and State

Narrative Description

United States Department of the Interior

National Park Service / National Register of Historic Places Registration Form

Inventory

Name of Property

Contributing elements within the Edgewood Historic District – Taft Estate Plat are defined as those sites, buildings, structures, and objects that relate visually and historically to the district's areas of significance between ca. 1850 and 1941, the period in which both the Taft Estate Plat and the larger Edgewood neighborhood substantially achieved their present form.

Note: While only one of the two parcels in the Stillhouse Cove Reservation is the subject of the Amendment, both parcels together along with the adjacent section of Narragansett Boulevard present a unified landscape. This narrative describes that landscape as a whole, noting individual features that are specific to the nominated southern parcel. The northern parcel is anticipated to be nominated to the National Register as part of the Aberdeen Plat Historic District.

NARRAGANSETT BOULEVARD - STILLHOUSE COVE RESERVATION (SOUTHERN PARCEL)

The Stillhouse Cove Reservation lies on the east side of Narragansett Boulevard, bounded by Strathmore Place on the north and Ocean Avenue on the south. It is approximately 1,500 feet long, with a concave-curved shoreline. The cove lands are broadest at the northern end of the cove, about 365 feet wide abutting Strathmore Place, and gradually taper down to a narrow strip about 30 to 60 feet wide near Ocean Avenue. The land is mostly level adjacent to Narragansett Boulevard, and then slopes down toward the water.

The southern parcel of the Reservation occupies approximately half of its length, from roughly opposite Windsor Road to Ocean Avenue, and is about 100 feet wide at its widest point, where it abuts the northern parcel.

Stillhouse Cove is an intertidal zone, so the land area of the Reservation has historically consisted mostly of salt marsh and beach. The general contours of the shoreline have remained much the same, and while the landscape features have changed somewhat due to a combination of weather, plant life cycles, erosion, and other maintenance issues, the cove lands today are still consistent with their early 20th century appearance, as seen in historic photos (*Figures 1 and 2*).

In 2004, the City of Cranston (with multiple other stakeholders) began a restoration of the Stillhouse Cove Reservation that was continued in 2007 by the Edgewood Waterfront Preservation Association. The natural salt marsh was restored, and invasive vegetation was removed. Erosion control measures, including 850 linear feet of rip-rap wall and a new storm-water drainage system, were installed. Public access was also improved: a new concrete sidewalk with granite curbs was built along the street edge, and an area of green lawn, with

¹ Distances are approximate, measured on Google Maps. Widths were measured from the east line of Narragansett Boulevard to the water.

National Par NPS Form 10-	rk Service / National Register of Historic Places Registration 900 OMB No. 1024-0	
Edgewood	d Historic District – Taft Estate Plat ent	Providence Co., R.I.
Name of Pro		County and State
the south		to that sidewalk to protect the marsh and the beach. Ir opposite Circuit Drive (built sometime after 1962) is 2015.
Providendown in falong with descends Boulevard (which is Stillhouse	ce River, the last 0.3 mile section of road, front of the bluffs to sea level and curves and the sweeping and unobstructed waterfros to Stillhouse Cove, are unique and characted. Although the 1904 Taft Estate Plat map of the consistent width of its right-of-way for e Cove was originally built as a single-lane root.	along the top of a line of 30-foot bluffs overlooking the rom Sefton Drive southward to Ocean Avenue, slopes round Stillhouse Cove. This change in grade and curvature nt views that open up on the roadway's east side as it er-defining features of the southern end of Narragansett shows Narragansett Boulevard as being 80 feet wide its entire 1.3 mile length), the section that curves around road (Figures 1 and 2). It was widened in the 1940s as part me filling of the cove lands near Ocean Avenue. ³
8. St	tatement of Significance	
	cable National Register Criteria "x" in one or more boxes for the criteria qua "x".)	alifying the property for National Register
х	A. Property is associated with events that of our history.	t have made a significant contribution to the broad patterns
	B. Property is associated with the lives of	f persons significant in our past.
		racteristics of a type, period, or method of construction or ssesses high artistic values, or represents a significant and ents lack individual distinction.
	D. Property has yielded, or is likely to yie	eld, information important in prehistory or history.

United States Department of the Interior

² Cranston Planning Dept. files.

³ A 1905 plan to widen Narragansett Boulevard near Ocean Avenue would have taken some land from adjacent house lots on the west side of the boulevard. Whether this work was actually done is unknown.

dgewood Historic District – Taft Estate Plat mendment	Providence Co., R.I.
ame of Property	County and State
Criteria Considerations (Mark "x" in all the boxes that apply.)	
A. Owned by a religious institution or used for religious purposes	
B. Removed from its original location	
C. A birthplace or grave	
D. A cemetery	
E. A reconstructed building, object, or structure	
F. A commemorative property	
G. Less than 50 years old or achieving significance within the pas	t 50 years
Period of Significance	
Significant Dates 1904	
Significant Person (Complete only if Criterion B is marked above.) N/A	
Cultural Affiliation N/A	
Architect/Builder	

NPS Form 10-900	OMB No. 1024-0018	
Edgewood Historic District – Taft Estate Plat Amendment		Providence Co., R.I.

County and State

Statement of Significance Summary Paragraph (Provide a summary paragraph that includes level of significance, applicable criteria, justification for the period of significance, and any applicable criteria considerations.)

Waterfront open space has been an important visual characteristic of the Taft Estate since 1860, when Orray Taft purchased the 35-acre Brattle Farm in Edgewood as his rural retreat, and built his country home on the bluffs overlooking Stillhouse Cove. When the estate was platted for residential development in 1904, the house lots were all laid out on the west side of Narragansett Boulevard, leaving the cove lands to the east as natural open space, in keeping with the garden suburb precept of utilizing topographic features to provide scenic views. This not only enhanced the plat's marketability and rapid pace of development, but also set the stage for the Stillhouse Cove Reservation to be incorporated into the State of Rhode Island's metropolitan park system in 1915, highlighting its significance both to the plat and the larger Edgewood neighborhood. The portion of the Stillhouse Cove Reservation that was included in the original plat meets Criterion A for National Register listing for its associations with community planning, and still maintains integrity of location, setting, materials, feeling, and association. It contributes to the overall significance of the historic district at the local level.

Narrative Statement of Significance (Provide at least one paragraph for each area of significance.)

The history of the Taft Estate, within the context of Edgewood's development as a suburban residential neighborhood, is explained in the National Register nomination for the "Edgewood Historic District – Taft Estate Plat." This narrative expands briefly on the importance of Stillhouse Cove and Narragansett Boulevard to the development of the plat.

By the end of the 19th century, the Taft estate was bounded by what is now Massasoit Avenue on the north, Broad Street on the west, Ocean Avenue on the south, and the Providence River on the east. In 1896, Edward P. Taft deeded to the Town of Cranston, "for highway purposes," a strip of land running along the entire east side of his estate, 80 feet wide by about half a mile long, which curved at its southern end around the shoreline of Stillhouse Cove. 4 This may have been the first stretch of right-of-way acquired by the Town for the construction of Narragansett Boulevard (completed in 1906).

A year later, apparently anticipating an increased demand for new suburban housing in Edgewood, especially once Narragansett Boulevard was completed, Edward P. Taft began to subdivide his property for residential development. He started at the northern end of the estate (furthest away from his own home) with a plat depicting house lots on Massasoit Avenue and "Canonicus Avenue" (now Sefton Drive), recorded in 1897.5

United States Department of the Interior

Name of Property

National Park Service / National Register of Historic Places Registration Form

⁴ Deed Book 85, Page 331. As described in this deed, the highway right-of-way was bounded on the north by land owned by Lucy M. Hayward; her name is seen on Plat Card 107, "Plat of Canonicus Avenue" (1900) as the owner of land just north of Massasoit Avenue.

⁵ Plat Card 108 (see bibliography for full citation).

Edgewood Historic District – Taft Estate Plat	
Amendment	
Name of Property	

Providence Co., R.I.

County and State

After Taft died in 1899, the estate was essentially split in half, with each half subsequently sold to other owners and then platted multiple times. As a result, the cove lands, which had originally been a unified landscape when part of the Taft Estate, were likewise subdivided into two parcels. The northern portion of the Taft Estate, including about half of Stillhouse Cove, eventually became the Aberdeen Plat of 1901 (anticipated to be nominated to the National Register as a historic district).

When Stephen B. Brown purchased the southern half of the estate in July 1904, and a month later recorded the Taft Estate Plat, the natural topography of the land clearly influenced the design of the plat as a garden suburb, with a curvilinear layout of streets and an irregular division of lots. Stillhouse Cove's salt water marsh and beach were not well suited for housing construction, but they were a scenic and recreational amenity, and the tall bluffs rising above the cove were an ideal building site, elevated above the flood plain and offering extensive water views. As Orray Taft had done over half a century before, the Taft Estate Plat likewise capitalized on these unique features. The map of the plat, dated August 1904, shows the curving Narragansett Boulevard with the cove lands on its east side, consisting of broad "salt marsh land" on the north tapering to a very narrow strip on the south.

A few months after the Taft Estate Plat was recorded, in November 1904, the Rhode Island General Assembly enacted legislation to create the Metropolitan Park Commission (MPC), authorized to create a system of public parks, reservations, and parkways in eleven municipalities that lay within a 10 mile radius of the State Capitol in Providence. Within a year the MPC, in consultation with Frederick Law Olmsted, Jr., had identified a preliminary wish list of areas to be acquired as parks and public reservations, as well as connecting pathways, drives and boulevards.

The MPC cited Narragansett Boulevard as a model for a proposed parkway in Warwick on the west shore of Narragansett Bay from Pawtuxet south to Warwick Neck (later built as Narragansett Parkway). A 1906 map shows Narragansett Boulevard as part of the metropolitan park system, but that roadway has always remained in municipal ownership. Stillhouse Cove was not on the MPC's original wish list, but as a scenic natural landscape that was not well suited for building, it certainly fit the selection criteria, and in 1912 the MPC proposed to acquire Stillhouse Cove as a state reservation. The Edgewood Improvement Association heartily endorsed this proposal because it would allow the public to continue to enjoy and use Stillhouse Cove, and would also protect property values adjacent to the waterfront.⁶

As of 1912, 28 new houses had already been built in the Taft Estate Plat; five more were added over the next three years, so seventy-seven percent of the 43 contributing buildings in the historic district were standing by the time the Metropolitan Park Commission acquired Stillhouse Cove. About half of these houses, located near the east ends of Circuit Drive, Stratford Road, and Windsor Road as well as on Selkirk Road and Narragansett Boulevard itself, would have had water views, and Stillhouse Cove could be reached within a

⁶ Providence Journal, April 6, 1912, p. 5.

Edgewood Historic District – Taft Estate Plat	Providence Co., R.I.
Amendment	
Name of Property	County and State

five-minute walk of any location within the plat. That proximity must have been a major selling point for the homeowners who chose to buy in the Taft Estate Plat.

The Metropolitan Park Commission acquired the Stillhouse Cove Reservation (which included about 38 acres of water and about 5 acres of land) by eminent domain in 1915 (*Figure 3*). The MPC Annual Report of 1916 celebrated this accomplishment as "the most notable work during the past year," and the *Providence Journal* likewise endorsed this new state reservation, noting that it would "insure the protection of the lower end of the boulevard for all time against the erection of buildings of any character intended to mar the landscape."

The MPC's acquisition of Stillhouse Cove reunited the cove lands that had been divided by the Aberdeen Plat of 1901 and the Taft Estate Plat of 1904.

The Metropolitan Park Commission had chronic problems with a lack of funding, and dissolved in 1935. Oversight of the metropolitan (later, state) park system passed to several successive state agencies. About 20 acres of the Reservation, all under water, was sold to the R.I. Yacht Club in 1955. In 1978 a group of concerned neighbors formed the Edgewood Waterfront Preservation Association to address over a decade of neglect in the cove lands, organizing clean-ups and working with various government agencies to restore the marsh and the beach. The City of Cranston acquired the Stillhouse Cove Reservation in 1984, and since then has worked with the Edgewood Waterfront Preservation Association and other neighborhood groups to preserve and protect this beloved public park, which has historical roots in the original development of the Taft Estate Plat.

Deed Book 131/Page 95. This document, dated July 30, 1915, does not name the owner(s) of the cove lands at the time of condemnation, but it is referenced in the Grantor Index under the name of Stephen B. Brown, who had been the owner of all the land that was included in the Taft Estate Plat of 1904, including the southern portion of Stillhouse Cove. (Note that the condemnation legislation is also dated 1915, as is the plat map of the Stillhouse Cove condemnation. The chain of title card for Assessor's Plat 2-2, Lot 2174, indicates that the property was condemned by the Metropolitan Park Commission in 1916, but this is evidently an error. The acreage of the Reservation comes from an article in *Providence Magazine* (March 1919, p. 112), which also erroneously states that Stillhouse Cove was acquired in 1916 by a combination of condemnation and purchase. No evidence was found in Cranston deeds of the outright purchase of any portion of the cove lands in 1915, or of any land transfers in 1916.)

⁸ Providence Journal, May 28, 1915, p. 9.

⁹ R.I. Dept. of Agriculture & Conservation, Division of Forests, Parks & Parkways, 1935-1952; R.I. Dept. of Public Works, Division of Parks & Recreation, 1952-1965; R.I. Dept. of Natural Resources, Division of Parks & Recreation, 1965-1977; R.I. Department of Environmental Management, Division of Parks & Recreation, 1977-1984.

¹⁰ Deed Book 505/Page 149.

Edgewood Historic District – Taft Estate Plat	
Amendment	
Name of Property	

County and State

9. Major Bibliographical References

Bibliography (Cite the books, articles, and other sources used in preparing this form.)

PRIMARY SOURCES

MAPS

Beers, D.G. & Co. <u>Atlas of the State of Rhode Island and Providence Plantations</u>. Philadelphia, 1870.

Everts and Richards. <u>New Topographical Atlas of Surveys, Providence County, Rhode Island</u>. Philadelphia, 1895.

Hopkins, G.M. Atlas of the City of Providence and Environs. Philadelphia, 1882.

Richard's Map Company. <u>Richard's Standard Atlas of the Providence Metropolitan District</u>, <u>Vol. 2</u>. Springfield, Mass., 1917.

Sanborn Insurance Company. Map of Cranston, Providence Co., Rhode Island, Vol. 1. New York, 1921. Online at http://:sanborn/umi.com (pages 100, 102, and 104).

PUBLIC RECORDS

City of Cranston

Assessor's Office: Chain of Title Card and Assessor's Plat Maps

City Clerk's Office: Land Evidence Records – Deeds and Development Plat Maps, including:

Plat Card 107: "Plat of Canonicus Avenue, Cranston, R.I., which Avenue corresponds with 'Canonicus Avenue' as shown on the plat entitled, 'Plat of Land in Cranston, R.I. belonging to Edward P. Taft, by J.A. Latham,' by J.A. Latham, May 1900. [Shows a reconfiguration of the 1897 plat, as all of the land on the north side of Massasoit Avenue and most of the land on its south side now belonged to Emma L. Flint. "Canonicus Avenue" (now Sefton Drive), Broad Street, and Narragansett Boulevard are all shown; no house lots are depicted.]

Plat Card 108: "Plat of Land in Cranston, R.I. belonging to Edward P. Taft," by J.A. Latham, January 1897. [Shows numbered house lots on Massasoit Avenue and "Canonicus Avenue (now Sefton Drive) between Broad Street on the west and "Allens Avenue" (now Narragansett Boulevard) on the east. The cove lands east of "Allens Avenue" are not depicted.]

Edgewood Historic District – Taft Estate Plat	Providence Co., R.I.
Amendment	
Name of Property	County and State

Plat Card 160: "Plat of the Taft Estate," surveyed and platted by Elwyn M. Clark, August 1904. [Shows the area between Windsor Road on the north, Broad Street on the west, Ocean "Street" (now Avenue) on the south, and Narragansett Bay on the east, including part of Narragansett Boulevard and the "salt marsh land" east of it.]

Plat Card 218: "State of Rhode Island Metropolitan Park Commission, Plan of Land near Stillhouse Cove, Cranston, R.I., condemned by the Metropolitan Park Commission of Providence Plantations under the Provisions of Chapter 1248 of the Public Laws of 1915," May 1915.

Planning Department files, including:

"Map of the proposed widening of Narragansett Boulevard from Ocean Street northerly," by J.A. Latham, July 3, 1905.

"Narragansett Boulevard, City of Cranston Sanitary Sewers Preliminary Survey, Work Projects Administration," Plan No. 602-5 (between Massasoit Avenue and Windsor Road), July 3, 1940 and Plan No. 602-6 (between Windsor Road and Ocean Avenue), July 5, 1940.

State of Rhode Island and Providence Plantations

Maps (in chronological order)

"Map of the Metropolitan District of Providence Plantations, showing proposed System of Parks, Boulevards, and Public Reservations," 1906. [In 1906 Metropolitan Park Commission Annual Report.]

Metropolitan Park Commission. "Stillhouse Cove: Land Owned by M.P.C. in Cranston, R.I.," July 1929.

Dept. of Agriculture & Conservation, Division of Forests, Parks & Parkways. "Proposed Marine Park at Still House Cove [sic], Cranston, R.I.," April 6, 1936.

Other Records

Acts and Resolves Passed by the General Assembly of the State of Rhode Island and Providence Plantations at the January Session, A.D. 1915, Chapter 1248: "An Act to Condemn Certain Land by the State for Metropolitan Park Purposes." Providence, 1915. [Stillhouse Cove was Parcel Six in this acquisition.]

Edgewood Historic District – Taft Estate Plat	Providence Co., R.I.
Amendment	
Name of Property	County and State

Dept. of Agriculture & Conservation. <u>Annual Report for FY 1952-53.</u> Providence, 1953.

Digest of Annual Reports of State Agencies. Providence, 1963-64,1965-66, and 1977-78.

A Metropolitan Park System: Report upon a System of Public Reservations for the Metropolitan District of Providence Plantations: To the General Assembly at January Session 1905. Providence, 1905.

Annual Reports of the Board of the Metropolitan Park Commissioners. Providence, 1906-1912, 1923-1935. [Reports for some intervening years, including 1916, are available in the collection of the R.I. Historical Society Library, which was closed during the preparation of this Amendment.]

UNPUBLISHED SOURCES

Rhode Island Historical Preservation & Heritage Commission files, including:

Edgewood Waterfront Preservation Association. "Application for Hurricane Sandy Disaster Relief Funds for Historic Properties." Typescript, 2013.

Klyberg, Albert T. "A Wider View of the History of the Hundred Years of State Parks in Rhode Island: the "deeded out," diminished, or obsolete state parks of Rhode Island." Typescript, 2012.

PUBLISHED SOURCES

Ames, David L. and Linda Flint McClelland. <u>National Register Bulletin: Historic Residential Suburbs</u>. Washington, D.C., 2002.

Metropolitan Park Commission. <u>Guide Book to the Reservations of the Metropolitan Park</u> <u>System of Rhode Island</u> (Second Edition). Providence, 1926.

Providence Journal

"Edgewood Favors Park Bond Issue," April 6, 1912, p. 5.

"Plan Big Addition for Park System: Metropolitan Commission to add Eight More Parcels," May 28, 1915, p. 9 (front page of Section Two).

Providence Magazine: The Board of Trade Journal

Vol. 31, No. 3, March 1919, pp. 109-116: "Park Association has changed Visions into Realities."

Edgewood Historic District – Taft Estate Plat Amendment		Providence Co., R.I.
Name of Property		County and State
WEBSITES		
Google Maps: www.googlemaps.com.		
Rhode Island Yacht Club: www.riyach	tclub.org/aboutus/histo	ryoftheclub.html
Previous documentation on file (NPS	S):	
preliminary determination of ind previously listed in the National previously determined eligible by designated a National Historic Larecorded by Historic American Erecorded by Historic American Erecorded by Historic American I	Register y the National Register andmark Buildings Survey # Engineering Record #	
Primary location of additional data:		
x State Historic Preservation Offi	ce	
x Other State agency		
Federal agency		
Local government		
University		
Other		
Name of repository:		
Historic Resources Survey Number	(if assigned):	
10. Geographical Data		
Acreage of Property21,670 sq.ft	; including Narragansett	Blvd. roadway: approx. 2 acres. (Tot
acreage of historic district is now appr		
Use either the UTM system or latitude	/longitude coordinates	
Latitude/Longitude Coordinates Datum if other than WGS84:		
(enter coordinates to 6 decimal places)		
1. Latitude:	Longitude:	
2. Latitude:	Longitude:	
3. Latitude:	Longitude:	
4. Latitude:	Longitude:	
Or		
UTM References		
Datum (indicated on USGS map):		

endment e of Property	Estate Plat	_	Providence Co., R.I. County and State
e of Property			County and State
Note: These references in	clude the orig	ginal historic dis	strict plus the added land area.
× NAD 1929 or	NAD 1	983	
1. Zone: 19	Easting:	301100	Northing: 4626960
2. Zone: 19	Easting:	301440	Northing: 4627000
3. Zone: 19	Easting:	301400	Northing: 4626860
4. Zone: 19	Easting:	301560	Northing: 4626740
5. Zone: 19	Easting:	301200	Northing: 4626740
This Amendment extends	the eastern b	oundary of the	existing historic district eastward across
	the eastern b	oundary of the	existing historic district eastward across
This Amendment extends Narragansett Boulevard to Boundary Justification (I On the 1904 Taft Estate Pl of house lots on the north	the eastern be include all o Explain why to at map, the notice of Wind	ooundary of the f Lot 2174 in As the boundaries northern bound sor Road, straig	e existing historic district eastward across ssessor's Plat 2-2. were selected.) ary is a line that extends from the rear property ght across Narragansett Boulevard to the Provice
This Amendment extends Narragansett Boulevard to Boundary Justification () On the 1904 Taft Estate Pl of house lots on the north River/upper Narragansett	the eastern be include all o Explain why the nation of Wind Bay. This Am	ooundary of the f Lot 2174 in Asthe boundaries worthern bound sor Road, straigendment bring	e existing historic district eastward across ssessor's Plat 2-2. were selected.) ary is a line that extends from the rear property
This Amendment extends Narragansett Boulevard to Boundary Justification () On the 1904 Taft Estate Pl of house lots on the north River/upper Narragansett space that was originally p	the eastern be include all o Explain why the nation of Wind Bay. This Am	ooundary of the f Lot 2174 in Asthe boundaries worthern bound sor Road, straigendment bring	e existing historic district eastward across ssessor's Plat 2-2. were selected.) ary is a line that extends from the rear property ght across Narragansett Boulevard to the Provices into the historic district an area of natural opers
This Amendment extends Narragansett Boulevard to Boundary Justification () On the 1904 Taft Estate Pl of house lots on the north River/upper Narragansett space that was originally p	the eastern be include all of Explain why the name of Wind Bay. This Amount of the Taf	ooundary of the f Lot 2174 in As the boundaries northern bound sor Road, straig endment bring ft Estate and ha	e existing historic district eastward across seessor's Plat 2-2. were selected.) ary is a line that extends from the rear property ght across Narragansett Boulevard to the Provices into the historic district an area of natural opens been a public park since 1915-1916.
This Amendment extends Narragansett Boulevard to Boundary Justification (I On the 1904 Taft Estate Pl of house lots on the north River/upper Narragansett space that was originally p	the eastern be include all of include all of Explain why the nation of Wind Bay. This Ampart of the Tale	f Lot 2174 in Asthe boundaries of the boundaries of the boundaries of the boundaries of the bound sor Road, straigendment bring fit Estate and hardstresservation Cor	e existing historic district eastward across assessor's Plat 2-2. were selected.) ary is a line that extends from the rear property ght across Narragansett Boulevard to the Provices into the historic district an area of natural opens been a public park since 1915-1916.
This Amendment extends Narragansett Boulevard to Boundary Justification (I On the 1904 Taft Estate Pl of house lots on the north River/upper Narragansett space that was originally p 11. Form Prepared By name/title:Kathryn J. Corganization:	the eastern be include all of include all of Explain why the nate map, the nate of Wind Bay. This Ampart of the Tale Cavanaugh, Proceedings of the Cavanaugh, Procedure of	f Lot 2174 in Asthe boundaries of the boundaries of the boundaries of the bound sor Road, straigendment bring ft Estate and hardstress of the boundaries of	e existing historic district eastward across assessor's Plat 2-2. were selected.) ary is a line that extends from the rear property ght across Narragansett Boulevard to the Provices into the historic district an area of natural opens been a public park since 1915-1916.
This Amendment extends Narragansett Boulevard to Boundary Justification (I On the 1904 Taft Estate Pl of house lots on the north River/upper Narragansett space that was originally p 11. Form Prepared By name/title:Kathryn J. Corganization: street & number:82 L city or town:Provider	the eastern be include all of include all of Explain why the lat map, the notes of Wind Bay. This Ampart of the Tale Cavanaugh, Processive Street ince	reservation Cor	e existing historic district eastward across seessor's Plat 2-2. were selected.) ary is a line that extends from the rear property that across Narragansett Boulevard to the Provides into the historic district an area of natural opens been a public park since 1915-1916. assultant zip code: 02906
This Amendment extends Narragansett Boulevard to Boundary Justification () On the 1904 Taft Estate Pl of house lots on the north River/upper Narragansett space that was originally p 11. Form Prepared By name/title:Kathryn J. () organization: street & number:82 I city or town:Provider e-mailkathycavanaugh()	the eastern be include all of include all of Explain why the nate of Wind Bay. This Amorant of the Taff Cavanaugh, Processing Cox.net	f Lot 2174 in Asthe boundaries of the boundaries of the boundaries of the boundaries of the bound sor Road, straigendment bring fit Estate and has the boundaries of the bound	e existing historic district eastward across seessor's Plat 2-2. were selected.) ary is a line that extends from the rear property ght across Narragansett Boulevard to the Provious into the historic district an area of natural opens been a public park since 1915-1916. assultant zip code: 02906
This Amendment extends Narragansett Boulevard to Boundary Justification () On the 1904 Taft Estate Pl of house lots on the north River/upper Narragansett space that was originally p 11. Form Prepared By name/title:	the eastern be include all of include all of Explain why the residence of Winds art of the Tales arch Street of Ecox.net	the boundaries of the bound sor Road, straigendment bring of the Estate and hard of the boundaries of	e existing historic district eastward across seessor's Plat 2-2. were selected.) ary is a line that extends from the rear property ght across Narragansett Boulevard to the Provious into the historic district an area of natural opens been a public park since 1915-1916. assultant zip code: 02906

Edgewood Historic District – Taft Estate Plat	Providence Co., R.I.
Amendment	
Name of Property	County and State

Additional Documentation

Submit the following items with the completed form:

- Maps: A USGS map or equivalent (7.5 or 15 minute series) indicating the property's location.
- **Sketch map** for historic districts and properties having large acreage or numerous resources. Key all photographs to this map.
- Additional items: (Check with the SHPO, TPO, or FPO for any additional items.)

Photographs

Submit clear and descriptive photographs. The size of each image must be 1600x1200 pixels (minimum), 3000x2000 preferred, at 300 ppi (pixels per inch) or larger. Key all photographs to the sketch map. Each photograph must be numbered and that number must correspond to the photograph number on the photo log. For simplicity, the name of the photographer, photo date, etc. may be listed once on the photograph log and doesn't need to be labeled on every photograph.

Photo Log

Name of Property: Stillhouse Cove Reservation, Narragansett Boulevard (southern parcel)

City or Vicinity: Cranston

County: Providence State: RI

Photographer: Kathryn J. Cavanaugh

Date Photographed: April 23, 2014

Description of Photograph(s) and number, include description of view indicating direction of camera:

1 of 4. View from Narragansett Boulevard at Ocean Avenue, looking northeast over Stillhouse Cove and the public park.

- 2 of 4. View from within the public park near Ocean Avenue, looking northwest over Stillhouse Cove and Narragansett Boulevard.
- 3 of 4. View from within the public park, south of Windsor Road, looking northeast over Stillhouse Cove and Narragansett Boulevard (also seen is the northern parcel of the cove lands).
- 4 of 4. View from within the public park, roughly opposite Windsor Road, looking south over Stillhouse Cove and Narragansett Boulevard.

Edgewood Historic District – Taft Estate Plat Amendment

Name of Property

Providence Co., R.I.

County and State



Figure 1: Stillhouse Cove, looking northeast from the former Taft Estate and across Narragansett Boulevard, in 1919.




Figure 2: Stillhouse Cove, looking southeast from the former Taft Estate and across Narragansett Boulevard, in 1921.

Edgewood Historic District – Taft Estate Plat Amendment Name of Property Providence Co., R.I.

County and State

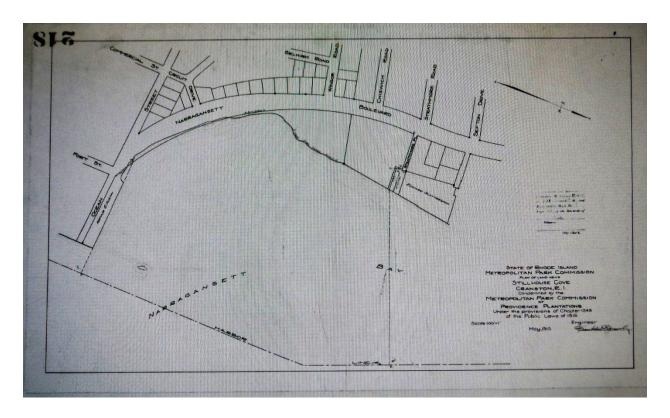
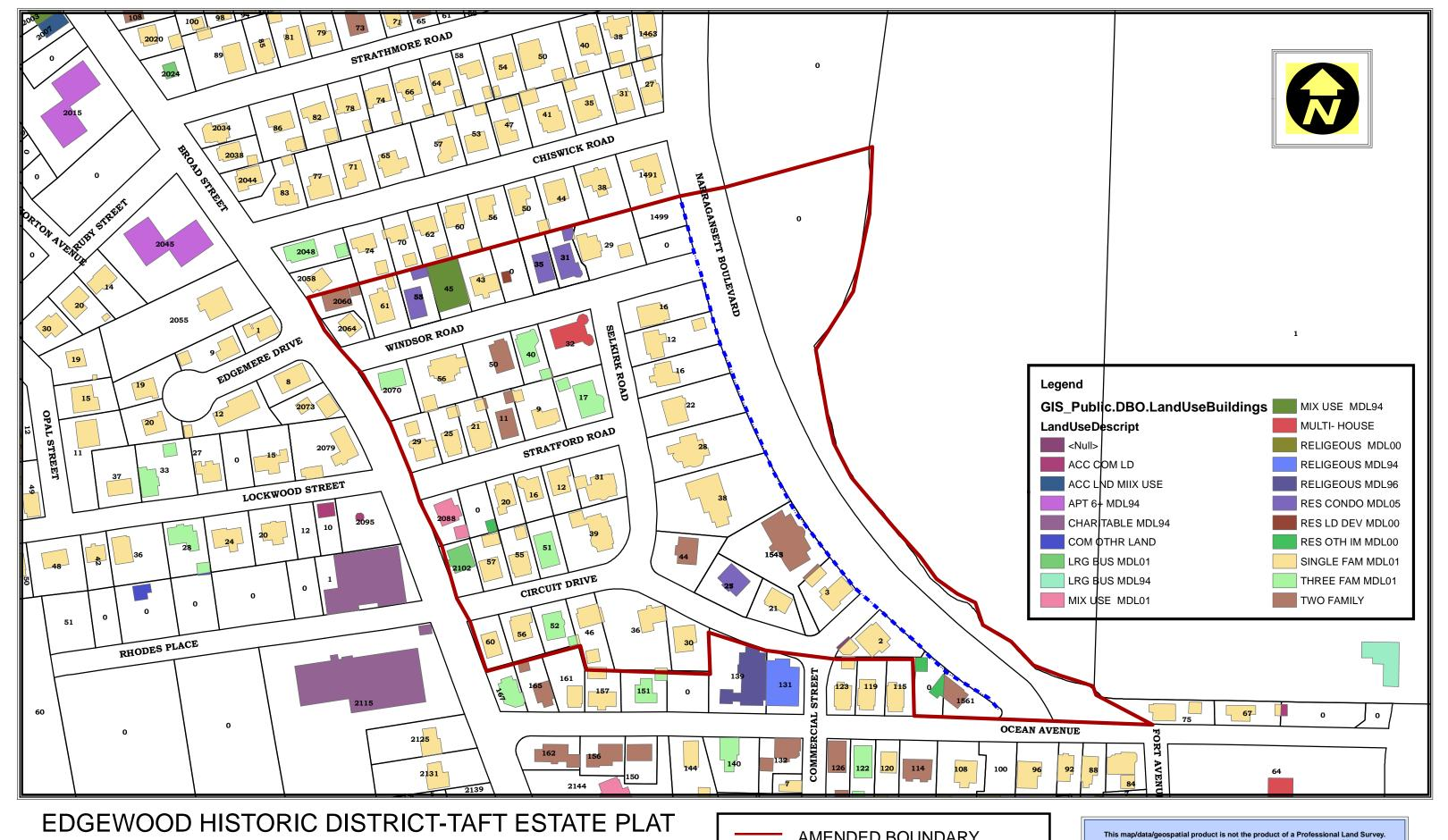


Figure 3: Stillhouse Cove Reservation, Metropolitan Park Commission Condemnation Plat, May 1915 (Cranston Plat Card 218).



EDGEWOOD HISTORIC DISTRICT-TAFT ESTATE PLAT JUNE 2014 BOUNDARY AMENDMENT CITY OF CRANSTON, RI

AMENDED BOUNDARY

EXISTING EAST BOUNDARY

This map/data/geospatial product is not the product of a Professional Land Survey. It was created for general reference, informational, planning and guidance use and is not a legally authoritative source as to location of natural or manmade features. Proper interpretation of this data may require the assistance of appropriate professiona I services. The City of Cranston makes no warrantee, expressed or implied related to the spatial accuracy, reliability, completeness or currentness of this map/data.

