Form 10-300 (July 1969)

UNITED STATES DEPARTMENT OF THE INTERIOR NATIONAL PARK SERVICE

NATIONAL REGISTER OF HISTORIC PLACES INVENTORY - NOMINATION FORM

Rhode Island		
Bristol		

FOR NPS USE ONLY

(Type all entries — complete applicable sections) 1. NAME COMMON: Bristol Historical and Preservation Society AND/OR HISTORIC: Bristol County Jail 2. LOCATION STREET AND NUMBER: 18 Court Street								
COMMON: Bristol Historical and Preservation Society AND/OR HISTORIC: Bristol County Jail 2. LOCATION STREET AND NUMBER: 18 Court Street								
Bristol Historical and Preservation Society AND/OR HISTORIC: Bristol County Jail LOCATION STREET AND NUMBER: 18 Court Street								
Bristol County Jail LOCATION STREET AND NUMBER: 18 Court Street								
ble Court Street								
48 Court Street	STREET AND NUMBER:							
18 Court Street CITY OR TOWN: Bristol								
								Rhode Island, 02809 count B
CLASSIFICATION								
CATEGORY OWNERSHIP (Check One)	STATUS	ACCESSIBLE TO THE PUBLIC						
District Building Public Public Acquisition: Occupied Site Structure Private In Process Unoccupied Object Both Being Considered Preservation work In progress In								
PRESENT USE (Check One or More as Appropriate)	·							
Entertainment Xi Museum Scientific library								
State House, 90 Smith Street								
· · · · · · · · · · · · · · · · · · ·	Rhode Island, 0290)3 CODE						
LOCATION OF LEGAL DESCRIPTION								
COURTHOUSE REGISTRY OF DEEDS ETC: Bristol Town Hall								
STREET AND NUMBER:								
10 Court Street								
	Rhode Island, 0280	09 44						
DEDDESSITION OF THE PROPERTY O	,							
REPRESENTATION IN EXISTING SURVEYS	The Arman State							
Statewide Survey of Historic Buildings								
	State County	Loca!						
DEPOSITORY FOR SURVEY RECORDS:								
Rhode Island Historical Preservation Commiss	ion	1						
Rhode Island Historical Preservation Commission John Brown House, 52 Power Street	ion							

	Ç	/	,	
	ſ	T	1	
•	Γ	1	1	
	-	_		
	2	Z	•	
	ι	/	,	
٦	-	-	ł	
	7			
,	Ç	-	•	
	(-)	
	-	-	1	
	-	-		
	C	-)	
	7	Z	-	•
	Ĺ	/	,	
			٠	

. DESCRIPTION					Sec. 600 84.24.
		(Che	ck_Ono)		•
CONDITION	Excellent . [X] Good	☐ Fair ☐ De	r 🔲 Deteriorated 🗀 Ruins 🔲 Unexposed	4,	
CONDITION	(Check	One)		(Check One) · .	•
,	Altered	▼ Unaltered	☐ Moved	. [X] Original Site	<u> </u>

The Bristol County Jail, a gable-roofed, two-and-a-half-storied, stone-walled structure, was built in 1828 to replace an earlier jail erected in 1792 on the same site. Its five-bay-wide front faces north on the sidewalk line of narrow Court Street and measures 36'-5" wide by 16'-1" deep. In 1859, a two-story addition to the rear, or south, and

slightly offset to the east side, was constructed; this is built of granite, measures 20'-0" wide by 43'-2" deep, and is capped by a flat

roof.

When the new jailhouse was built the strictest regard for economy was observed by those appointed by the General Assembly to supervise its construction, and it cost only \$3,700. The exterior of this rubble structure presents a severe appearance and is devoid of any detail or embellishment. Much of the material of the former 1792 jailhouse was re-used (for example, its old red cedar clapboards that were still in good condition were split and used as laths for the new building).

If the 1859 rear addition is today taken as an integral part of the fabric, one can say that exterior alterations have been of a minor nature. The appearance of the deeply-recessed Greek Revival front entrance has been changed, within the recess, and has newer doors and transom; a bracketed wooden Victorian hood has also been extended over the sidewalk. On the east side is the original kitchen entrance, a simple rectangular opening recessed into the 21"-tick stone wall. The rear entrance of the 1828 building is original; it has a fanlight and is also recessed. Excepting for one second-story window of the 1828 building, its original twelve-over-eight and twelve-over twelve sashes were changed (probably at the same time that the alteration to the front entrance was made) to those of two-over-two Victorian type. The east-renmost of the two original internal brick chimneys in the older portion of the building was removed to first-floor level during alterations by the Bristol Historical Society in 1959.

The basic floor plan exhibits a symmetrical, central-hall, three-room-deep arrangement with the two internal chimneys occurring at the centers of the divisions between front and middle rooms. The first-floor hall (like that above) originally ran from the front entrance to the rear door of the building. The stairway, with its moderately-sized turned newel and square balusters, was contained within this hall; the stair runs from the back to the front to reach the second floor and is placed close to the rear of the building. As the first floor was used as the jailer's living-quarters and offices and the cells were located upstairs, such an arrangement was perhaps deemed a better means of security, as prisoners could be received by means of the back entrance. The rear, kitchen, and cellar doors were all, and are still, protected by iron bars, while the front entrance, which probably once had Greek Revival sidelights, was probably felt to be less secure:

(See Continuation Sheet 1.)

10 minar

Form 10-300a (July 1969)

UNITED STATES DEPARTMENT OF THE INTERIOR NATIONAL PARK SERVICE

NATIONAL REGISTER OF HISTORIC PLACES INVENTORY - NOMINATION FORM

(Continuation Sheet)-1

STATE .	
Rhode Island	
COUNTY	
Bristol	• '
FOR NPS USE ONLY	
ENTRY NUMBER	DATE

(Number all entries)

7. Description.

The three rooms on the west side of the first floor are believed to have been used by the jailer and his family as their living-quarters—the front room serving as parlour, the center one as dining room, the rearmost as kitchen. These rooms were accessible to each other en suite, while both front parlour and dining room also had doorways opening into the hall. The present doorway between the kitchen and the foot of the stairway in the hall was installed in 1959. Both the front parlour, now used as a research room by the Bristol Historical and Preservation Society, and the dining room, now its library, retain their original fireplaces, closets, and pine-board floors. The front room exhibits its original run-moulded wainscot which at each window forms the sill nosing and about the sides of all the first-floor windows are splayed inward and plastered, the sash reing set at the outside face of the stone walls. A connecting passage between these two rooms has now been made a lavatory.

The three spaces on the east side of the first floor are believed to have been used by the jailer in his daily work. The front room—the largest on this floor—probably served as a public reception room, while the middle room was the jailer's private office. The back room was very narrow and was perhaps originally used for filing records or for storage. Both the public and private offices had fireplaces and wide—board floors; threast front room had a moulded wainscot identical to that in the front room on the opposite side of the hall. When the Bristol Historical Society moved into the building (after its abandonment as a jail by the State of Rhode Island in June, 1957) a meeting—space was required for its membership, and partitions which formerly separated the three east rooms from each other and from the central hall were removed to create one large area.

The second floor, as originally designed, served in part as a detention section, while the two front chambers, one to each side of the full-length central hall, are thought to have been bedrooms for the jailer and his family. The chamber to the west of the hall is the same size as the front parlour below, while the chamber opposite is only half the size of the former public reception room downstairs. The larger of these two rooms is quite elegant in its simplicity, with its original wainscot and cornice of run mouldings; to the left of its fireplace is a closet. All finished spaces on this floor exhibit beaded baseboards and wide-board floors.

The middle room on the west side of the second floor was probably a low-security cell area, as indicated by the two windows which are set flush with the inside face of the thick stone walls. Markings of the original exterior iron bars can be seen in the massive granite sills. As this

(See Continuation Sheet 2.)

Form 10-300a Guly 1969)

UNITED STATES DEPARTMENT OF THE INTERIOR NATIONAL PARK SERVICE

NATIONAL REGISTER OF HISTORIC PLACES INVENTORY - NOMINATION FORM

DATE
<u></u>

(Continuation Sheet) - 2 1997

(Number all entries)

7. Description.

room is now quite large (13'-2" wide by 20'-6" deep), it may originally have been subdivided into two cells. Located above the original dining room and a portion of the kitchen, this space contains a fireplace and closet and an access--probably not original--to a small hall to the rear of the building which contains the enclosed attic stair and which is also accessible by an original door from the main hall.

Because of an added partition between the east front bedroom and adjacent cell, there now exist four basic spaces on the east side of the second floor, rather than the typical three. The two middle rooms, bisected by the former chimney wall, were used as medium-security cells. A window in the northern of these two chambers retains its original twelve-over-eight-sash and hinged interior steel shutters as well as its original steel-reinforced door and simple mantel.

Maximum security was provided by a two-cell jail block located in the south-east corner of the second floor. Framed in wood, with the exception of the exterior stone walls and iron doors, these cells and their ante-hall exist today as built in 1828. There are no provisions for heat, light, water, or sanitary facilities; air is provided by a small narrow slit through the exterior masonry wall and a peephole in the iron door. Under the floor of the two cells are two courses of 8"x8" timbers. superimposed one upon the other, to prevent escape. These timbers, like some in the basement, are believed to be salvage from the 1792 jail, and their tweight is borne by a solid brick wall, two-feet-thick, at the first-floor level and additionally supported by a fieldstone wall in the cellar. (The brick wall which formerly separated the middle and rear spaces on this side of the first floor has since been removed and the weight above re-supported by steel beams.) While front and west exterior walls, including interior finish, are 21" in thickness, it is of note that the remaining two walls which help support these corner cells are a full four inches thicker. Embedded in the plaster walls of the cells is an iron grating, and fixtures for chains are attached to the floor. Excepting these cells, which are themselves an exhibit, the entire second floor is now used for display purposes.

The attic or third floor consists of a single, unpartitioned finished room which runs the full length of the huilding and was probably used for storage. In the cellar, within the west chimney foundation, are a fire-place and several ovens-one being a beehive oven; this cellar does not appear to have been partitioned except for the fieldstone wall needed to support the cells in the southeast corner above it.

(See Continuation Sheet 3.)

4		-	L
•	_	•	•
•	_	?	
•			
	_		
1	C		Į
			Ī
	H	-	
	,		,
	ι	_	į
	=		
	-	-	
			٠
	C	۲	,
	_	•	
	ŀ		
	•		
	L	•	
	-	2	,
	•	-	
	-	-	
	£	1	
	ı	•	
	L	-	
•	ŧ	J	,

5	IGNIFICANCE
••••	PERIOD (Check One or More as Appropriate) [Pre-Columbian 16th Contury 18th Century 20th Contury 15th Century 17th Century 19th
	SPECIFIC DATE(S) (II Applicable and Known) 1828, 1859
	AREAS OF SIGNIFICANCE (Check One or More as Appropriate) Aboriginal
	Architecture

STATEMENT OF SIGNIFICANCE

The building now occupied by the Bristol Historical and Preservation Society lies within the heart of the historic center of Bristol on a narrow lane (Court Street) which runs from Hope Street to High Street, two important and old thoroughfares. Facing the head of Court Street on the Town Common is the Bristol County Courthouse, a Federal-period building erected in 1817 and now entered on the National Register. Also within half-a-block of the old Bristol County Jail is the former Bristol Post Office and Customs house designed by Ammi B. Young in 1857, now owned by the local Y. M. C. A. and also entered on the National Register. The former jail is important to its immediate neighborhood and makes a significant contribution to the total environment: it is an unusual building-type in basically unaltered condition and now is accessible to the general public. One of a limited number of extant Bristol structures constructed of granite rubble and not stuccoed, the character of its walks is an outstanding feature.

In 1936, the Bristol Historical Society was formed and the first official meeting held in December, at the Pristol County Courthouse. In 1952, the first floor of the Rogers Free Library building was procured as a permanent meeting-place, but this building burned in July, 1957, causing damage to the society's possessions and papers. Not long afterwards the old Bristol County Jail was vacated, and the society was able to obtain from the State of Rhode Island a twenty-year lease of the building and grounds. The first meeting there was held on May 3, 1959, and subsequently help towards restoration and adaptation was given by many interested citizens—especially Norman Herreshoff, member of a family long rooted in the community.

The organization which is now called the Bristol Historical and Preservation Society has had to make functional alterations and repairs to its building, including the creation of a meeting-room, a reference library etc. The society is now interested in restoring the building to its original appearance as far as is feasible. Projects proposed include restoration of the Greek Revival front entrance with sidelights and transom; replacement of all sash to the twelve-over-eight and twelve-over-twelve original patterns; removal of an added brick chimney at the rear; repointing of stonework; and, finally, restoration of the fireplace and brick ovens in the basement.

(See Continuation Sheet 3.)

Form 10-300a (July 1969)

UNITED STATES DEPARTMENT OF THE INTERIOR NATIONAL PARK SERVICE

NATIONAL REGISTER OF HISTORIC PLACES INVENTORY - NOMINATION FORM

(Continuation Sheet)-3

Rhode Island	•			
COUNTY				
Bristol	4.5			
FOR NPS USE ONLY				
ENTRY NUMBER	DATE			

(Number all entries)

7. Description.

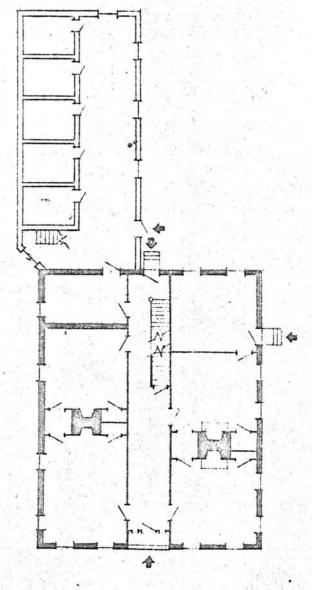
Constructed of massive cut-granite blocks, the 1859 rear addition has barred windows a full two stories in height. Within its space are contained two galleries of cells, five on each level. The cells on the upper level are reached by a cast-iron stair. Access here from the 1828 jail was gained by a solid steel door hung in the common wall joining older and newer structures, and there is an outside door in the new wing's west wall.

8. Significance.

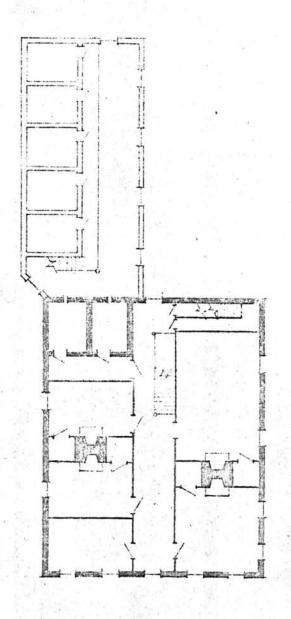
Because of the architectural quality of this edifice and its importance to its environment, because it is an unsual building-type in basically unaltered condition; and because it today serves an organization whose goals are to preserve—through its exhibits—elements from the past; to foster education and research through its historical library; and to encourage the restoration of local historic properties by making individual owners and the general public aware of what surrounds them, one advocates the former Bristol County Jail and the present Bristol Historical and Preservation Society as worthy of National Register status and protection.

		y, Alice B., ed. Historical and								
1		1962.					,	, ,	40.00	
					٠, ١		$V_{ij} = V_{ij}$	Spr. 13		
			Commence of the second		1		•		era menta Arriva	
			Ça*		• (`
				1						
.										
10	*CEOC	RAPHICAL DATA		1	8006			Sawanisi.		
10.		ATITUDE AND LONGITU	DE COORDINATE	5	\ <u>\\\\\\\\\\\\\\\\\\\\\\\\\\\\\\\\\\\\</u>	LATI	TUDE AND	LONGIT	TUDE COORDINA	TES
		ING A RECTANGLE LOCA		ERTY		DEFINIT			OINT OF A PRO	PERTY
	CORNER	LATITUDE	LONGITUE		R	LAT	TITUDE		LONGITU	DE
	Kini	Degrees Minutes Seconds	Degrees Minutes	Seconds		. *	inutes' Seco		Degrees Minutes	
	NW NE	0		, "		41.0	70 , TO 5	2 N	71 • 16 •	32.32 W
	SE	0	•			V / v /				
	SW	0								
Ì	APPROX	MATE ACREAGE OF NOM								
	LIST ALL	STATES AND COUNTIES	FOR PROPERTI	ES OVER	LAF	PPING STATE	E OR COUN	UOG YT	NDARIES	
	STATE:			CODE	۲ ا	OUNTY		,		CODE
	STATE:			CODE	۶	OUNTY:			j e, 1	CODE
				CODE	<u> </u>	OUNTY: /	<u> </u>			CODE
	STATE:			CODE	{ `	CONTY			\mathbf{r}^{i}	CODE
	STATE:	**	,	CODE	٥	OUNTY:	•	.,		CODE
			. ,	}				•		
1 1		PREPARED BY			700			-		
		hard John Pozzi,	Surveyor-F	esearo	nhe	יייב				
İ	ORGANI Z		04170,701						DATE	
	Rho	de Island Histor	ical Preser	vation	ر م	Commissi	on '	•	March 10	, 1973
İ		AND NUMBER:								
		n Brown House, 5	2 Power Str	eet	-,	. 125	· · · · · · · · · · · · · · · · · · ·			
-	CITY OR				s	TATE	7	0000		CODE
12		vidence	PELETONIAN			Rhode I:			SVEDIELO ETI	774.
14.	STA 1.E	LIAISON OFFICER CE	- Kalific Allion	· .		NAI.	TONALIKE	GISHER	RVERIFICATIO	714 · · · · · · · · · · · · · · · · · · ·
			• :		-			•		
		designated State Liaiso			:	I hereby ce	rtify that th	nis pron	erty is include	d in the
		Historic Preservation A			#:	National R	.,	· · · ·		
		 I hereby nominate this National Register and c 	and the second s							- ;
		national Register and cated according to the crit			·:					
		by the National Park Ser	•							<u>·</u>
		of significance of this n			1	Chief, Offi	ce of Arche	ology a	and Historic Pr	eservation
		ational State.						77 ·		性で強力
		_			. ∥ .	The second second		, te 4	to provide the second	
	\.			•		Date				
	Name	<u> </u>		-		ATTEST:	ن د ت			, , , , ,
		· · · · · · · · · · · · · · · · · · ·				•				
	Title	•				, i				
							Keeper of	The Nat	tional Register	
	Date					.Date				
•	Date -				_1_		* ***			

MAJOR BIBLIOGRAPHICAL REFERENCES

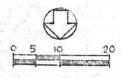


FIRST FLOOR PLAN



SECOND FLOOR PLAN

- ORIGINAL BUILDING OF 1828 - REAR ADDITION OF 1859



FORMER BRISTOL COUNTY JAIL

48 COURT STREET, BRISTOL, RHODE ISLAND

DRAWN BY LOMBARD JOHN POZZI 1973

FORM 10-301 A


UNITED STATES DEPARTMENT OF THE INTERIOR NATIONAL PARK SERVICE

NATIONAL REGISTER OF HISTORIC PLACES PROPERTY PHOTOGRAPH FORM

(Type all entries - attach to or en close with photograph)

(-76		
1. NAME	AND/OR HISTORIC	NUMERIC CODE (Assigned by NPS)
Pristol Historical and	Bristol County Jail	
Preservation Society		
2. LOCATION		
Mode Island	Bristol	Bristol
18 Court Street		
3. PHOTO REFERENCE		
PHOTO CREDIT	DATE	NEGATIVE FILED AT
4. IDENTIFICATION		
DESCRIBE VIEW, DIRECTION, ETC.		어느 수 있는데 그렇게 하는데 하는데 그 그 그 그리고 있습니다.

First- and second-floor plans of the jail, drawn by Lombard John Pozzi, 1973.



FORM 10-301 A (6/72)

UNITED STATES DEPARTMENT OF THE INTERIOR NATIONAL PARK SERVICE

NATIONAL REGISTER OF HISTORIC PLACES

PROPERTY PHOTOGRAPH FORM

(Type all entries - attach to or enclose with photograph)

1. NAME		
Bristol Historical and Preservation Society	Bristol County Jail	NUMERIC CODE (Assigned by NPS)
2. LOCATION		
Rhode Island	COUNTY Bristol	Bristol
18 Court Street 3. PHOTO REFERENCE		
PHOTO CREDIT Elizabeth S. Warren	March, 1973	Historical Presrvation Com- mission, John Brown House,
4. IDENTIFICATION		52. Power Street, Providence
DESCRIBE VIEW, DIRECTION, ETC.		Rhode Island, 02906

Exterior viewd from the northwest.



FORM 10-301 A

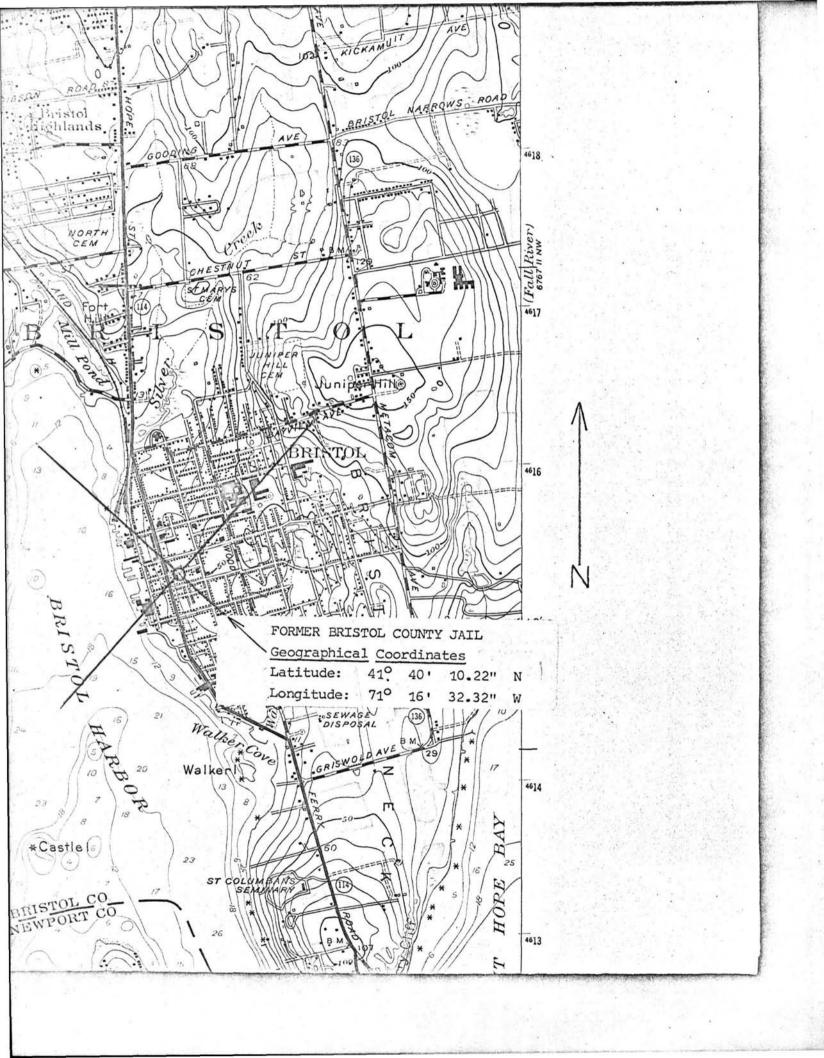
UNITED STATES DEPARTMENT OF THE INTERIOR NATIONAL PARK SERVICE

NATIONAL REGISTER OF HISTORIC PLACES PROPERTY PHOTOGRAPH FORM

(Type all entries - attach to or enclose with photograph)

1. NAME			
Pristol Historical and Preservation Society	Bristol County Jail	NUMERIC CODE (Assigned by NPS)	
2. LOCATION			
Rhode Island	Bristol .	Bristol	
18 Court Street			
3. PHOTO REFERENCE			
Clizabeth S. Warren March, 1973		Historical Preservation Commission, John Brown House,	
4. IDENTIFICATION		52 Power Street, Providence,	
DESCRIBE VIEW, DIRECTION, ETC.		Rhode Island, 02906	

Detail of fireplace wall in front parlour (northwest chamber of first floor).



|Form 10-301 (July 1969)

S


UNITED STATES DEPARTMENT OF THE INTERIOR NATIONAL PARK SERVICE

NATIONAL REGISTER OF HISTORIC PLACES PROPERTY MAP FORM

(Type all entries - attach to or enclose with map)

STATE	node Island	
COUNTY	ristol	
	FOR NPS USE ON	ILY
ENTRY NUMBER		DATE

AND/OR HISTORIC:	County Jail				
2. LOCATION					
STREET AND NUMBER:	Court Street				
CITY OR TOWN: Bris	stol				1 19
Rhode Island		044	COUNTY:	Bristol	001
3. MAP REFERENCE					
U.S. Geologica	al Survey				
SCALE: 1:24,000					
4. REQUIREMENTS					
1. Property broundaries v 2. North arrow. 3. Latitude and longitude	vhere required.				



FORM 10-301 A

UNITED STATES DEPARTMENT OF THE INTERIOR NATIONAL PARK SERVICE

NATIONAL REGISTER OF HISTORIC PLACES PROPERTY PHOTOGRAPH FORM

(Type all entries - attach to or enclose with photograph)

1. NAME		The second of th	
Bristol Historical and Preservation Society	Bristol County Jail	NUMERIC CODE (Assigned by NPS)	
2. LOCATION			
Rhode Island	Bristol	Bristol	
18 Court Street			
3. PHOTO REFERENCE			
Elizabeth S. Warren	March, 1973	Historical Preseravtion Com mission, John Brown House,	
4. IDENTIFICATION	52 Power Street, Providence		
DESCRIBE VIEW, DIRECTION, ETC.	Rhode Island, 02906		

Interior view if the 1859 cell block, showing planked corridor, original iron railing and tall windows and looking south.